#### **Lindsey Ozbolt**

From: Lindsey Ozbolt

Sent: Monday, January 23, 2017 8:38 AM

To: 'Ray Castor'

**Subject: RE: South Segment B comments** 

Dear Raymond and Chery,

Thank you for contacting the City of Sammamish regarding the current Shoreline Substantial Development Permit Application for East Lake Sammamish Trail Segment 2B (SSDP2016-00415).

Your comments have been received and will be included in the project record. At the close of the comment period, all comments will be compiled and provided to King County for review and response. You will be included in future notices the City issues for this proposal.

Regards,

#### **Lindsey Ozbolt**

Associate Planner | City of Sammamish | Department of Community Development 425.295.0527

From: Ray Castor [mailto:racastor@hotmail.com]

Sent: Sunday, January 22, 2017 8:18 PM

To: Lindsey Ozbolt <LOzbolt@sammamish.us>

Cc: Chery Castor <cherylouise@hotmail.com>; Jennie Johnson <jenniealita@hotmail.com>

**Subject:** South Segment B comments

#### Lindsey,

Attached are our comments and questions on the 60% design of south segment B lake Sammamish trail plan.

Please let me know that you have received.

Will there be feedback on our comments?

Thanks.

Raymond & Chery Castor

845 E Lake Sammamish Pkwy NE

# 60% South segment B Lake Sammamish trail plan questions and comments 1/23/2017

#### Raymond & Chery Castor – Property is between 449+ and 450+00 845 E Lake Sammamish Pkwy NE Home 425-868-1759 Cell 206-755-0761 email racastor@hotmail.com

- Reference the stream "unnamed #10". The new trail is not centered on the existing
  culvert which remains in the new design. The lakeside wall #33 is almost right on the
  lakeside end of the culvert which will lead to wall, fill and possible structure issues.
  Request the center of the trail move toward the highway (e.g. 1 ft.) to better center on
  the culvert.
- 2. Reference the home access stairs #72 & #72A page AL35:
  - a. Stairs must allow sufficient space for delivery access e. g. major appliance, furniture, hot tub, etc.
  - b. It looks like too many steps shown for the stair height for #72 and not enough for stair #72A.
  - c. How can stairs #72A be at a height of 48.76 at the top and 49.49 at the bottom?
  - d. I request an on-site review and discussion of alternative stair designs for this crossing with the trail crossing designer to ensure a mutual agreement on the design and discuss ways to minimize construction impact near the stream.
  - e. There is power for stair lights & power at the parking lot in the current condition which should be shown on the existing conditions plan. This power must be maintained as much as possible during construction and fully restored at construction completion. This is a safety issue.
  - f. We request an additional set of stairs from Stair # 72 upper landing going north for J. Johnson family access to their house on tax lot 3575300026, like shown for stair #73
- 3. Associated with item 2 above, reference wall #33 profile page WP8:
  - a. This profile appears wrong to me as I make measurements from the markers installed (PMX Point# 1925).
  - b. The profile of the culvert should be shown so it is clear the relationship to the wall profile. It appears the wall bottom is below the bottom of the culvert. The wall bottom must go over the top of the culvert.
  - c. Again as in item #2 I request a review to additionally discuss minimizing the impact of the wall & stairs and a mutual agreement on the design.
- 4. Explain drainage handling in our area:
  - a. How is it ensured no additional water draining onto our property (got worse with installation of interim trail). Need more explanation of the drainage plan in our area.

- b. Be aware there is a French drain along the lake side of the interim trail that drains into the stream. This must be maintained or replaced with a similar to control drainage onto our property. I do not see this drain in the existing conditions plan page EX19. It should be shown on the plan.
- c. I request to meet with someone at site to discuss options and to be sure designers understand the drainage issues.
- d. I share the concerns about drainage that Daniel Denton and Skip Buchanan have raised. They should be included in the discussion.
- 5. Shouldn't the cross section in our area (STA 448+90 to STA 451+65) be that shown on page CS-1 versus that shown on page CS-2?
- 6. Page Al 35, STA 450-451, reference the parking plan. We appreciate the effort implied in the plan to implement reasonable parking. Some questions are:
  - a. Will we have "Property Owners Only- NO Trail Access" parking signs?
  - b. We assume existing parking south of the new parking lot wall southern end remains as is, except for new asphalt CORRECT?
  - c. Where do garbage cans go? (5 sets with new neighbors will be 6)
  - d. We understand that our neighbors parking for the 5 homes now north of us is still in their existing parking area which we understand will lose some width due to the wider trail, Correct?
  - e. Why doesn't the clearing and grubbing line reflect the parking construction?
  - f. How is parking provided during construction?
  - g. Request that the streetlight on power pole in parking lot move from street side of pole to parking lot side, for safety and theft deterrence, (or added light on parking lot side).
- 7. We want to maintain our privacy by replacing the Arborvitae or similar behind our house lakeside of wall #33. How is that implemented? By a special use permit? I see our neighbors in the Redmond section have done this.
- 8. Will the telephone pole lakeside of the trail at about STA 450+30 be moved? If so we and our neighbors to the north (both J. Johnson and D. Johnson) would like to be involved in the new placement.

# **Lindsey Ozbolt**

From: Lindsey Ozbolt

Sent: Monday, January 23, 2017 8:42 AM

**To:** 'Peggy Michael Reddy'

**Subject:** RE: 170119 ELST South Samm B - Reddy - ROW

Dear Peggy,

Thank you for contacting the City of Sammamish regarding the current Shoreline Substantial Development Permit Application for East Lake Sammamish Trail Segment 2B (SSDP2016-00415).

Your comments have been received and will be included in the project record. At the close of the comment period, all comments will be compiled and provided to King County for review and response. You will be included in future notices the City issues for this proposal.

Regards,

#### **Lindsey Ozbolt**

Associate Planner | City of Sammamish | Department of Community Development 425.295.0527

From: Peggy Michael Reddy [mailto:reddy@benefits-consulting.com]

Sent: Sunday, January 22, 2017 5:33 PM

To: Lindsey Ozbolt <LOzbolt@sammamish.us>; 'ELST Master Plan' <ELST@kingcounty.gov>

Cc: 'Mike Schmidt' <MikeSch@msn.com>; Peggy Michael Reddy <reddy@benefits-consulting.com>

Subject: 170119 ELST South Samm B - Reddy - ROW

Dear Ms. Kelly Donahue and Ms. Lindsey Ozbolt: I had an opportunity today to review King County's "tree preservation plan" (page 12 of 28) and the 135-page 60% review plan (page 52). I'm truly mortified and deeply distressed that according to the County's "plan" the County plans to move the trail off the current "as built" trail further west to align from the true trail centerline which is virtually on the current split rail fence. This action is completely unnecessary and would take over and destroy literally thousands of dollars of landscaping and wildlife habitat for birds, eagles, animals, deer, ducks, bees, and much more! Come see the eagles in our neighborhood! This property has been maintained by me since 1997 – for 20 years. Twenty years! Some of the Rhododendrons and Azaleas were here before I purchased my home in August, 1997 and they are very grand and old. The plans indicate that the County is going to replace my landscaping and the fragile and rare wildlife habitat with "clearing and grubbing" based on the County's survey notes. What does this term mean? It is puzzling to me that the County would intentionally and deliberately destroy the beautiful landscaping and wildlife habitat that exists now when the County can easily stay on the currently "as built" current location or meander to the other side rather than swerving unnecessarily onto my 20-year old landscaping only to swerve back to the existing "as built" trail. This is an extremely wasteful move of property, landscaping, and the wildlife habitat. Can you consider another plan – like staying on the current "as built" location. I am otherwise fully supportive of the surfaced trail.

Further, I see that the County's plan is to put up a chain link fence. This is also alarming. There is nothing uglier and awful to look at then such a fence.

I am copying Mike Schmidt who is planning to discuss with you other concerns of our neighbors. Unfortunately, I am travelling and cannot meet to explain my concerns personally with you. Please help us and please consider the logic of keeping the trail in the "as built" location, the savings in expense to both the County and to me by avoiding destroying property and moving my utilities and attempting to relocate 20-year-old vegetation, and the saving of the wildlife habitat that I've spent 20 years nurturing! Thank you!

Respectfully, A very distressed Sammamish Homeowner! Peggy Reddy

Peggy Michael Reddy 929 East Lake Sammamish Shore Lane SE Sammamish, WA 98075

P. O. Box 2088 Issaquah, WA 98027 206.484.4845 RE: Trail concerns - Lindsey Ozbolt 2/10/17, 3:33 PM

# **RE: Trail concerns**

# **Lindsey Ozbolt**

Mon 1/23/2017 8:45 AM

To:adam anderson <emailadama@yahoo.com>;

#### Dear Adam,

Thank you for contacting the City of Sammamish regarding the current Shoreline Substantial Development Permit Application for East Lake Sammamish Trail Segment 2B (SSDP2016-00415).

Your comments have been received and will be included in the project record. At the close of the comment period, all comments will be compiled and provided to King County for review and response. You will be included in future notices the City issues for this proposal.

Regards,

# **Lindsey Ozbolt**

Associate Planner I City of Sammamish I Department of Community Development 425.295.0527

From: adam anderson [mailto:emailadama@yahoo.com]

**Sent:** Sunday, January 22, 2017 11:22 AM **To:** Lindsey Ozbolt <LOzbolt@sammamish.us>

Subject: Trail concerns

Hello Ms. Ozbolt,

Please find the attached letter, which I'm also mailing, requesting the City's comment on three ares of concern I have with respect to the trail improvement project.

Please feel free to contact me at this email, via my address in the letter, or by phone at 206-225-4570.

Regards,

Adam J. Anderson

January 22, 2017

Adam J. Anderson 19108 SE 26<sup>th</sup> St. Sammamish, WA 98075

Lindsey Ozbolt, Assoc. Planner Sammamish City Hall 801 228<sup>th</sup> Ave SE Sammamish, WA 98075

Dear Ms. Ozbolt and Sammamish City Council Trail Leaders,

Thank you for inviting feedback on the trail development plans. I have three main concerns about the plans for the construction portion (Segment 2B) that is adjacent to our lot on SE 26<sup>th</sup> St. (Lot # 0724069119).

- Construction and/or design of the trail work causing increased risk of erosion on our property. The current West bank on our property is a slope that leads to the trail site. I'd like to understand the geological/engineering analysis that was done to ensure that there is no significant risk of slide or property erosion as a result of the trail construction. Please send me a copy of report that shows the necessary due diligence was undertaken.
- 2. Please confirm that no construction vehicles will be using Se 26<sup>th</sup> St., which is a private road, to access the job site. I am concerned about damage to the road and property.
- 3. I am concerned about a significant increase of trespassers on our street attracted by the improved trail. Currently, we get a decent volume on trespassers who use our private road to access the trail, and based on reports from neighbors in parts of the trail that have already been completed, the volume of trespassers has increased significantly. Currently there is signage at the top of the street indicating "No trail access" and that this is a private road, but trespassing happens regularly nonetheless. What will the city do to further dissuade trespassers in light of the expected increased trespassing volume?

Thank you for your consideration.	. I look forward to your	response
-----------------------------------	--------------------------	----------

Regards,

Adam J. Anderson

# RECEIVED

January 22, 2017

FEB 03 2017

Adam J. Anderson 19108 SE 26<sup>th</sup> St. Sammamish, WA 98075 CITY OF SAMMAMISH

Lindsey Ozbolt, Assoc. Planner Sammamish City Hall 801 228<sup>th</sup> Ave SE Sammamish, WA 98075

Dear Ms. Ozbolt and Sammamish City Council Trail Leaders,

Thank you for inviting feedback on the trail development plans. I have three main concerns about the plans for the construction portion (Segment 2B) that is adjacent to our lot on SE  $26^{th}$  St. (Lot # 0724069119).

- 1. Construction and/or design of the trail work causing increased risk of erosion on our property. The current West bank on our property is a slope that leads to the trail site. I'd like to understand the geological/engineering analysis that was done to ensure that there is no significant risk of slide or property erosion as a result of the trail construction. Please send me a copy of report that shows the necessary due diligence was undertaken.
- 2. Please confirm that no construction vehicles will be using Se 26<sup>th</sup> St., which is a private road, to access the job site. I am concerned about damage to the road and property.
- 3. I am concerned about a significant increase of trespassers on our street attracted by the improved trail. Currently, we get a decent volume on trespassers who use our private road to access the trail, and based on reports from neighbors in parts of the trail that have already been completed, the volume of trespassers has increased significantly. Currently there is signage at the top of the street indicating "No trail access" and that this is a private road, but trespassing happens regularly nonetheless. What will the city do to further dissuade trespassers in light of the expected increased trespassing volume?

Thank you for your consideration. I look forward to your response.

Regards,

Adam/J. Anderson

# RE: Please Approve the Permit for Segment 2B of the ELST

# **Lindsey Ozbolt**

Mon 1/23/2017 8:39 AM

To:andy.steinmetz@comcast.net < andy.steinmetz@comcast.net >;

Dear Andy,

Thank you for contacting the City of Sammamish regarding the current Shoreline Substantial Development Permit Application for East Lake Sammamish Trail Segment 2B (SSDP2016-00415).

Your comments have been received and will be included in the project record. At the close of the comment period, all comments will be compiled and provided to King County for review and response. You will be included in future notices the City issues for this proposal.

Regards,

Lindsey Ozbolt
Associate Planner | City of Sammamish | Department of Community Development 425.295.0527

----Original Message----

From: Andy Steinmetz [mailto:andy.steinmetz@comcast.net]

Sent: Sunday, January 22, 2017 6:42 PM

To: Lindsey Ozbolt <LOzbolt@sammamish.us>

Subject: Please Approve the Permit for Segment 2B of the ELST

Dear

Dear city of Sammamish,

I'm writing to express my support for completing the ELST and approving permit SSDP2016-00415.

Please approve the permit, as submitted.

My family of four is using the trail for bike rides and even for commuting in the summer. The completion of the trail to meet standards would greatly improve our experience and safety.

Please approve the permit, as proposed, with expediency.

Sincerely,

Andy Steinmetzz

Andy Steinmetz 2239 224th Place NE Sammamish, WA 98074 425-898-8652

# RE: Please Approve the Permit for Segment 2B of the ELST

# **Lindsey Ozbolt**

Mon 1/23/2017 8:43 AM

To:Britinizer@comcast.net <Britinizer@comcast.net>;

Dear Brita,

Thank you for contacting the City of Sammamish regarding the current Shoreline Substantial Development Permit Application for East Lake Sammamish Trail Segment 2B (SSDP2016-00415).

Your comments have been received and will be included in the project record. At the close of the comment period, all comments will be compiled and provided to King County for review and response. You will be included in future notices the City issues for this proposal.

Regards,

Lindsey Ozbolt
Associate Planner | City of Sammamish | Department of Community Development
425.295.0527

----Original Message----

From: Brita Rood [mailto:Britinizer@comcast.net]

Sent: Sunday, January 22, 2017 3:14 PM

To: Lindsey Ozbolt <LOzbolt@sammamish.us>

Subject: Please Approve the Permit for Segment 2B of the ELST

Dear

Dear city of Sammamish,

I'm writing to express my support for completing the ELST and approving permit SSDP2016-00415.

Please approve the trail permit, as submitted, so that users of all ages and abilities can safely use the trail. A trail built to national standards (AASHTO), that is 12 ft, plus 2 ft gravel shoulders, will allow for safe use by a variety of different users, including people who walk and bike.

As proposed in the permit, priority at trail crossings should be given to the trail and trail users. Consistent crossing priority is intuitive and safe for users of both the trail and the driveways and roads that cross the trail.

When complete, the trail will be an even greater community amenity, and provide a safe option for people who bike to travel to and through Sammamish. Please complete the trail.

This is a wonderful trail for riding. It would be so nice to have the option of using this trail all the way around the lake. I have used parts of the trail for s few years riding with the cascade bicycle club. It would be an added benefit for folks that live in the area as well.

Sincerely,

Brita Rood 18209 se 246th st Covington, WA 98042 2067197309

# RE: King County Trail Project and impacts to my property on 333 E. Lake Sammamish Pky SE

# **Lindsey Ozbolt**

Mon 1/23/2017 8:37 AM

To:Cole Brodman <cole@brodmanfamily.com>;

Dear Cole,

Thank you for contacting the City of Sammamish regarding the current Shoreline Substantial Development Permit Application for East Lake Sammamish Trail Segment 2B (SSDP2016-00415).

Your comments have been received and will be included in the project record. At the close of the comment period, all comments will be compiled and provided to King County for review and response. You will be included in future notices the City issues for this proposal.

Regards,

# **Lindsey Ozbolt**

Associate Planner I City of Sammamish I Department of Community Development 425.295.0527

From: Cole Brodman [mailto:cole@brodmanfamily.com]

**Sent:** Sunday, January 22, 2017 8:51 PM

To: Lindsey Ozbolt <LOzbolt@sammamish.us>

Subject: King County Trail Project and impacts to my property on 333 E. Lake Sammamish Pky SE

Good day Ms. Ozbolt,

Attached in pdf form (and pasted below for convenience) please find my letter and comments that reflect my deep concerns about the King Country Sammamish Trail project, specifically section South Sammamish B, which is now in design -- where I live.

My hope is that the City of Sammamish can work with King County and the Sammamish homeowners and mitigate these issues. They severely effect the tax paying homeowners permanently -- both during and after construction.

Best,

Cole Brodman

Homeowner, 333 East Lake Sammamish Pky SE

(425) 829-0123

----- ATTACHMENT BELOW, TEXT FOLLOWS

January 22, 2017

Ms. Lindsey Ozbolt Associate Planner, City of Sammamish Sammamish City Hall 801 228th Avenue SE Sammamish, Washington 98075

Dear Ms. Ozbolt,

I am writing to register my deep concerns with the process, design, and permanent outcome of the King County Sammamish Trail, South Section B.

I am sure you are getting bombarded with trail concerns from homeowners, so I'll try to keep it brief. While my family and I have only lived on Lake Sammamish for approximately 4 years, we have paid well over \$120,000 in taxes to the county and city in my time. It's shocking to me that this process is being driven with no regard for the taxpayers and homeowners on the lake. Essentially, I think many residents feel like we are being case as the enemy, or an unwanted King County or Sammamish resident, despite the fact the County gladly cashes our property tax checks.

The core issue is that King County seems to believe that the trail is a public park, and that homeowners' rights and privacy don't matter. We love the trail, and are happy that it benefits homeowners and others that come to visit, exercise, and enjoy this beautiful area. However, it also is proximate to private residences and those rights should be respected. The planned trail improvement really only benefits one group – road biking citizens of the area. In all other cases – homeowners, walkers or runners, dog walkers, casual visitors – the current trail system works fine with crushed gravel.

My chief concerns and complaints are:

- In the case of my property at 333 East Lake Sammamish Parkway SE, King county in their 60% design has proposed to PERMANENTLY ELIMINATE the direct access to my house, and will ask my family (and neighbors) instead to use an access road to the south of us, and cross in front of several homes on a new planned easement road. I was shocked when I noticed this on the 60% plans from their site and again, I had no notice of this change, I had to read through dozens of detailed and cryptic plans to even learn what might change for my property access. They will have to create a new road through a neighboring property to access our (and neighbors) home at a significant wasted cost. This change creates several specific issues for me:
  - 1. **Precedence** I am not aware of King County's ability to make this change legally; the arrogance and lack of regard for daily homeowners on a change of this magnitude seems unprecedented.

- 2. **Loss of property value and drive up appeal** currently, as you turn off the parkway, my home is directly in front of the access, across the trail, with a nice drive up into our property and an access road to neighboring properties. In the future, if King County rules the day, we will need to access from another road, weave through several homes, and then turn into my driveway. The drive-up appeal and ease will be lost.
- 3. **Difficulty for mail and delivery trucks** this change will create a tight turn and turnaround for larger delivery trucks.
- 4. **Emergency services** the changes create more difficult access for emergency vehicles, perhaps shaving off precious minutes to access our property in the event of an emergency.
- 5. **Much more difficult to retrieve mail or take out trash to curb** this planned change creates much longer walks or rolling of carts for our trash services.
- 6. **Difficulty of parking boats or other watercraft** as a lake homeowner, we occasionally store watercraft in our driveway. Based on the planned changes and the loss of direct access, the resulting narrow turns/drive will make this very difficult if not impossible to store a boat.
- 7. **Likely loss of front property to create access road/turning area** taking away some of our parking and front buffer.
- They did not consult any of the homeowners or attempt at any point to work cooperatively with their taxpaying citizens. Their attitude and disregard for our rights are very cavalier. To illustrate this, one day a few weeks ago, we had 3 workers in our front yard pounding stakes into our landscaping beds with no notice, no knock the door, no apologies, nothing no care at all for our property rights.
- As noted above, the improved trail at great cost only benefits one group: the road biking enthusiasts. I've recreationally ridden my bike on this trail with my family for years, and even used it to access Redmond and other areas. However, road bikers will likely desire to travel at a faster pace on a paved surface, and the speed limit on the trail (posted at 15 MPH) will undoubtedly be regularly exceeded, making it more dangerous for families, slower riders, walkers, joggers, and those with their pets. Not to mention the increased likelihood of crossing collisions.
- In addition, King County via their landscape plans and desire to widen the trail, has planned to pull out several large, mature evergreens that provide privacy and add value to our home. I've noted approximately 5-6 large evergreens marked for removal from our front and bordering properties on these plans.
- Finally, the construction of the trail itself blocks access to residents for many months, perhaps over a year, to the trail itself from their properties. The trail is our neighborhood, we have no other available roads or access

out of our homes for walking with our families and dogs, taking a bike ride, running for exercise, or simply meandering around. This is a significant inconvenience.

My wife and I have lost hope that the trail plans will simply disappear and save the taxpayers millions and spare residents of the area the inconvenience and permanent harm. My hope now is that the City of Sammamish will support their residents and bring King County to the table in order to become a responsible party to work with the homeowners on the trail changes. In my case, I believe at a minimum my current access road should be maintained and mature landscape trees and shrubs preserved.

I appreciate your time and consideration on this matter.

Best,

Cole Brodman (425) 829-0123 cole@brodmanfamily.com 333 East Lake Sammamish Parkway SE Sammamish, WA 98074 Ms. Lindsey Ozbolt Associate Planner, City of Sammamish Sammamish City Hall 801 228th Avenue SE Sammamish, Washington 98075

Dear Ms. Ozbolt,

I am writing to register my deep concerns with the process, design, and permanent outcome of the King County Sammamish Trail, South Section B.

I am sure you are getting bombarded with trail concerns from homeowners, so I'll try to keep it brief. While my family and I have only lived on Lake Sammamish for approximately 4 years, we have paid well over \$120,000 in taxes to the county and city in my time. It's shocking to me that this process is being driven with no regard for the taxpayers and homeowners on the lake. Essentially, I think many residents feel like we are being case as the enemy, or an unwanted King County or Sammamish resident, despite the fact the County gladly cashes our property tax checks.

The core issue is that King County seems to believe that the trail is a public park, and that homeowners' rights and privacy don't matter. We love the trail, and are happy that it benefits homeowners and others that come to visit, exercise, and enjoy this beautiful area. However, it also is proximate to private residences and those rights should be respected. The planned trail improvement really only benefits one group – road biking citizens of the area. In all other cases – homeowners, walkers or runners, dog walkers, casual visitors – the current trail system works fine with crushed gravel.

My chief concerns and complaints are:

• In the case of my property at 333 East Lake Sammamish Parkway SE, King county in their 60% design has proposed to PERMANENTLY ELIMINATE the direct access to my house, and will ask my family (and neighbors) instead to use an access road to the south of us, and cross in front of several homes on a new planned easement road. I was shocked when I noticed this on the 60% plans from their site – and again, I had no notice of this change, I had to read through dozens of detailed and cryptic plans to even learn what might change for my property access. They will have to create a new road through a neighboring property to access our (and neighbors) home at a significant wasted cost. This change creates several specific issues for me:

- 1. **Precedence** I am not aware of King County's ability to make this change legally; the arrogance and lack of regard for daily homeowners on a change of this magnitude seems unprecedented.
- 2. Loss of property value and drive up appeal currently, as you turn off the parkway, my home is directly in front of the access, across the trail, with a nice drive up into our property and an access road to neighboring properties. In the future, if King County rules the day, we will need to access from another road, weave through several homes, and then turn into my driveway. The drive-up appeal and ease will be lost.
- 3. **Difficulty for mail and delivery trucks** this change will create a tight turn and turnaround for larger delivery trucks.
- 4. **Emergency services** the changes create more difficult access for emergency vehicles, perhaps shaving off precious minutes to access our property in the event of an emergency.
- 5. **Much more difficult to retrieve mail or take out trash to curb** this planned change creates much longer walks or rolling of carts for our trash services.
- 6. **Difficulty of parking boats or other watercraft** as a lake homeowner, we occasionally store watercraft in our driveway. Based on the planned changes and the loss of direct access, the resulting narrow turns/drive will make this very difficult if not impossible to store a boat.
- 7. **Likely loss of front property to create access road/turning area** taking away some of our parking and front buffer.
- They did not consult any of the homeowners or attempt at any point to work cooperatively with their taxpaying citizens. Their attitude and disregard for our rights are very cavalier. To illustrate this, one day a few weeks ago, we had 3 workers in our front yard pounding stakes into our landscaping beds – with no notice, no knock the door, no apologies, nothing – no care at all for our property rights.
- As noted above, the improved trail at great cost only benefits one group: the road biking enthusiasts. I've recreationally ridden my bike on this trail with my family for years, and even used it to access Redmond and other areas. However, road bikers will likely desire to travel at a faster pace on a paved surface, and the speed limit on the trail (posted at 15 MPH) will undoubtedly be regularly exceeded, making it more dangerous for families, slower riders, walkers, joggers, and those with their pets. Not to mention the increased likelihood of crossing collisions.
- In addition, King County via their landscape plans and desire to widen the trail, has planned to pull out several large, mature evergreens that provide privacy and add value to our home. I've noted approximately 5-6 large

evergreens marked for removal from our front and bordering properties on these plans.

• Finally, the construction of the trail itself blocks access to residents for many months, perhaps over a year, to the trail itself from their properties. The trail is our neighborhood, we have no other available roads or access out of our homes for walking with our families and dogs, taking a bike ride, running for exercise, or simply meandering around. This is a significant inconvenience.

My wife and I have lost hope that the trail plans will simply disappear and save the taxpayers millions and spare residents of the area the inconvenience and permanent harm. My hope now is that the City of Sammamish will support their residents and bring King County to the table in order to become a responsible party to work with the homeowners on the trail changes. In my case, I believe at a minimum my current access road should be maintained and mature landscape trees and shrubs preserved.

I appreciate your time and consideration on this matter.

Best.

Cole Brodman (425) 829-0123

cole@brodmanfamily.com

333 East Lake Sammamish Parkway SE

Sammamish, WA 98074

# RE: Please Approve the Permit for Segment 2B of the ELST

# **Lindsey Ozbolt**

Mon 1/23/2017 8:42 AM

To:david.baty@me.com <david.baty@me.com>;

Dear David,

Thank you for contacting the City of Sammamish regarding the current Shoreline Substantial Development Permit Application for East Lake Sammamish Trail Segment 2B (SSDP2016-00415).

Your comments have been received and will be included in the project record. At the close of the comment period, all comments will be compiled and provided to King County for review and response. You will be included in future notices the City issues for this proposal.

Regards,

Lindsey Ozbolt
Associate Planner | City of Sammamish | Department of Community Development 425.295.0527

----Original Message----

From: David Baty [mailto:david.baty@me.com]

Sent: Sunday, January 22, 2017 4:12 PM

To: Lindsey Ozbolt <LOzbolt@sammamish.us>

Subject: Please Approve the Permit for Segment 2B of the ELST

Dear

Dear city of Sammamish,

I'm writing to express my support for completing the ELST and approving permit SSDP2016-00415.

Please approve the permit, as submitted.

Approval of the permit will advance completion of the 44 mile regional trail system between Seattle and the foothills of the Cascades. The trail, as proposed in the permit, will provide a safe walking and biking route through Sammamish. Please support the proposed trail widths, which reflect industry standards (AASHTO).

A 12ft trail with 2ft shoulders will create a safe trail with space for the various different uses... from people running to people riding a bike. Please approve the permit, including the proposed width of the trail.

Ensuring crossing priority for the trail is an important safety issue. Giving priority to the trail when roads and driveways cross the

path will be intuitive for all users. The trail alignment, as proposed in the permit, provides sight lines for good visibility for people on the trail and people crossing the trail at trail intersections.

Please approve the permit, as proposed, with expediency.

Sincerely,

David Baty 1793 28th Ave. NE Issaquah, WA 98029 (425) 427-9749

# RE: Please Approve the Permit for Segment 2B of the ELST

# **Lindsey Ozbolt**

Mon 1/23/2017 8:42 AM

To:david.baty@me.com <david.baty@me.com>;

Dear David,

Thank you for contacting the City of Sammamish regarding the current Shoreline Substantial Development Permit Application for East Lake Sammamish Trail Segment 2B (SSDP2016-00415).

Your comments have been received and will be included in the project record. At the close of the comment period, all comments will be compiled and provided to King County for review and response. You will be included in future notices the City issues for this proposal.

Regards,

Lindsey Ozbolt
Associate Planner | City of Sammamish | Department of Community Development
425.295.0527

----Original Message----

From: David Baty [mailto:david.baty@me.com]

Sent: Sunday, January 22, 2017 4:17 PM

To: Lindsey Ozbolt <LOzbolt@sammamish.us>

Subject: Please Approve the Permit for Segment 2B of the ELST

Dear

Dear city of Sammamish,

I'm writing to express my support for completing the ELST and approving permit SSDP2016-00415.

Please approve the trail permit, as submitted, so that users of all ages and abilities can safely use the trail. A trail built to national standards (AASHTO), that is 12 ft, plus gravel shoulders, will allow for safe use by a variety of different users, including people who walk and bike.

As proposed in the permit, priority at trail crossings should be given to the trail and trail users. Consistent crossing priority is intuitive and safe for users of both the trail and the driveways and roads that cross the trail.

When complete, the trail will be an even greater community amenity than in it's interim state, and will provide a safe option for people who bike to travel to and through Sammamish. Please complete the trail.

It amazes me that people are so against public spaces. Trails like this, in populated areas, that connect, are so useful, why wouldn't you want it for the community. In the little advocating I have done, it occurs to me that as a whole, we get amazing homes, cars, military technology, what ever, but we have so little "amazing" public spaces. That is too bad, and by choice.

Sincerely,

David Baty 1793 28th Ave. NE Issaquah, WA 98029 (425) 427-9749

# RE: East Lake Sammamish Trail Comments

# **Lindsey Ozbolt**

Mon 1/23/2017 8:43 AM

To:Denise Fort <denisefort1@yahoo.com>;

Dear Denise and Chris.

Thank you for contacting the City of Sammamish regarding the current Shoreline Substantial Development Permit Application for East Lake Sammamish Trail Segment 2B (SSDP2016-00415).

Your comments have been received and will be included in the project record. At the close of the comment period, all comments will be compiled and provided to King County for review and response. You will be included in future notices the City issues for this proposal.

Regards,

# **Lindsey Ozbolt**

Associate Planner I City of Sammamish I Department of Community Development 425.295.0527

From: Denise Fort [mailto:denisefort1@yahoo.com]

Sent: Sunday, January 22, 2017 3:56 PM
To: Lindsey Ozbolt <LOzbolt@sammamish.us>
Cc: Denise Fort <denisefort1@yahoo.com>
Subject: East Lake Sammamish Trail Comments

Dear Lindsey Ozbolt,

Kelley from the East Lake Sammamish Trail Project suggested we convey our questions and concerns about trail construction, as regards our home

1155 E Lake Sammamish Pkwy NE, section 460+00 37, in light of the January 27 deadline concerning comments about the 60% design.

My wife, Denise Fort, met with Kelley and reviewed the design plans on Thursday, January 19. Kelley indicated we needed to include the following comments in our note to you.

- 1. We need vehicular access to our garage during and after trail construction. We have an EV and it needs to be charged every night in the garage.
- 2. We are concerned about drainage, and would like to be sure that run off is handled so that it does not pose a threat to our property.

- 3. We are concerned about preservation of planting, which serves to hold the soil and prevent erosion. Is it possible that the trail expansion, which we see on the drawings will extend into our trees, could be less wide, so that the trees would be preserved?
- 4. We would like to know when construction will begin in our section, and when will it end? How long do you anticipate construction vehicles and equipment

will be present in our driveway? Will they be there the entire period of construction or only for some shorter time?

- 5. Will vehicular access to our property at any time be blocked? If so, when, and for how long?
- 6. What time in the morning will construction begin and when in the afternoon will it end? We are doctors and have to get out in the morning reliably on schedule.
- 7. Will the construction remove the railroad tie retaining wall east of our parking area?
- 8. The plan indicates that you will use our driveway for construction equipment access. Will the paving be damaged by heavy equipment, and if so, will you re-pave the driveway from East Lake Sammamish Parkway to our property?

Thank you for your assistance.

Sincerely,

Chris Keats and Denise Fort 1155 E Lake Sammamish Pkwy NE Sammamish WA 98074

denisefort1@yahoo.com

Cell: 202.747.4085

# RE: Please Approve the Permit for Segment 2B of the ELST

# **Lindsey Ozbolt**

Mon 1/23/2017 8:44 AM

To:dawnapril9@yahoo.com <dawnapril9@yahoo.com>;

Dear Dawn,

Thank you for contacting the City of Sammamish regarding the current Shoreline Substantial Development Permit Application for East Lake Sammamish Trail Segment 2B (SSDP2016-00415).

Your comments have been received and will be included in the project record. At the close of the comment period, all comments will be compiled and provided to King County for review and response. You will be included in future notices the City issues for this proposal.

Regards,

Lindsey Ozbolt
Associate Planner | City of Sammamish | Department of Community Development 425.295.0527

----Original Message----

From: Dawn McGinty [mailto:dawnapril9@yahoo.com]

Sent: Sunday, January 22, 2017 11:36 AM To: Lindsey Ozbolt <LOzbolt@sammamish.us>

Subject: Please Approve the Permit for Segment 2B of the ELST

Dear

Dear city of Sammamish,

I'm writing to express my support for completing the ELST and approving permit SSDP2016-00415.

Please approve the permit, as submitted.

Approval of the permit will advance completion of the 44 mile regional trail system between Seattle and the foothills of the Cascades. The trail, as proposed in the permit, will provide a safe walking and biking route through Sammamish. Please support the proposed trail widths, which reflect industry standards (AASHTO).

A 12ft trail with 2ft shoulders will create a safe trail with space for the various different uses... from people running to people riding a bike. Please approve the permit, including the proposed width of the trail.

Ensuring crossing priority for the trail is an important safety issue. Giving priority to the trail when roads and driveways cross the

path will be intuitive for all users. The trail alignment, as proposed in the permit, provides sight lines for good visibility for people on the trail and people crossing the trail at trail intersections.

Personally, I have used this trail for many years, and as sections of it have become paved, I have seen for myself how much safer the trail has become for cyclists and pedestrians alike, with better drainage and visibility, and a more stable surface. It would be a true help to all types of people who actually use the trail as a place to exercise and socialize.

Please approve the permit, as proposed, with expediency.

Sincerely,

Dawn McGinty 8535 Avondale Rd. NE Redmond, WA 98052 206-678-3969

# RE: Sammamish Trail

# **Lindsey Ozbolt**

Mon 1/23/2017 8:36 AM

To:Howard Crow <howardcrow@hotmail.com>;

Dear Howard and Meg,

Thank you for contacting the City of Sammamish regarding the current Shoreline Substantial Development Permit Application for East Lake Sammamish Trail Segment 2B (SSDP2016-00415).

Your comments have been received and will be included in the project record. At the close of the comment period, all comments will be compiled and provided to King County for review and response. You will be included in future notices the City issues for this proposal.

Regards,

# **Lindsey Ozbolt**

Associate Planner I City of Sammamish I Department of Community Development 425.295.0527

From: Howard Crow [mailto:howardcrow@hotmail.com]

Sent: Sunday, January 22, 2017 9:04 PM

To: Lindsey Ozbolt <LOzbolt@sammamish.us>

Subject: Sammamish Trail

Hi Lindsay,

Here is our feedback for the 60% plan. We will follow up with a hardcopy as well.

If you need anything else, please don't hesitate to ask.

Howard & Meg

Lindsay Ozbolt
Associate Planner
Community Development
801 228<sup>th</sup> Ave SE
Sammamish, Wa 98075
lozbolt@sammamish.us

#### Lindsay,

We spent 30 minutes with King County reviewing the 60% Plans for the East Lake Trail. We discovered some issues that we think should be addressed before issuing any permits for work.

We appreciate your time in compiling these issues and hopefully getting a resolution that makes the trail great for everyone.

For Reference, our property is Located at Station 334. I should note that we have a King County Use Permit (SUPS14-0109) for our property, the staircases, dock, utilities, retaining wall, etc.. We have cooperated fully with the county in these matters, and we are expecting they will do the same in this process.

Our concern is that the current plan will unnecessarily destroy our property, remove access to our property and create an unsafe situation for our family and trail users.

- For the final trail, there is no fence specified for either side of the trail on our property (and no gates). This creates a hazard for trail users and makes it impossible to protect our property, possessions and family.
- We currently have a fence and a significant gate that are a part of the interim trail. These are scheduled to be removed, but there is no indication of what will be done with the gate.
- Staircase #39 has no notes. The clean and grub line goes through a small portion of this staircase. The staircase is a cantilevered system and removing a portion of the stairs would create 'domino effect'. A suggestion would be to move the clean and grub line a few feet just in this small area.
- During construction, there is fencing in place. We need access to our doc during this period, how
  will this be accomplished? Will there be temporary gates we can lock? Losing access to our
  property for an extended period seems unacceptable..
- Staircase #40 also has no notes, but falls within the clean and grub line. We would need these stairs to access our dock during construction. Can the stairs be left? They are naturally built into the slope.
- We have a very large concrete retaining wall that is noted on the plans. This wall holds our very steep slope up and keeps our house from sliding *down* the hill. The clean and grub line is right up against the retaining wall. How will the wall be protected from damage during construction given the large equipment that will be moving around?
- We have a permitted set of utilities that run under the trail. This includes water, electric and
  runoff water. We marked these on the plans at town hall during the meeting. The runoff water
  pipe in particular drains hundreds of gallons a second during a rainfall as it redirects all the
  water from our property and roof down the tube. If simply cut, it would cause a pretty severe

flood and erosion of the trail. This is part of a system that keeps our property safe from slides (along with the retaining wall.

I have attached some pictures as well, to help illustrate the issues a little better.

Again, thanks for looking into this and I sure hope we can find a resolution to these issues as they seem to be something we can work through.

Let's make a great trail.

Howard & Margaret Crow 2127 E Lake Sammamish PL SE Sammamish, WA 98075 425-241-4267

I som ange

Howard.crow@noblerush.com


Photographs:




Current gate a fence protecting family and property. Fence also protects trail users from steep slope and rocks. This 'disappears' in the 60% plan.



Top part of staircase #39. Elevated system from which a small portion would be impossible to remove safely. The current clear and grub line could be moved about 3 feet in a small area to preserve this.



Staircase #39 turns a corner and continues down to dock. Again – all interconnected and elevated from rocky embankment.




Staircase #40 descending hill. Utilities run along right side of picture. Clear and grubbing could preserve this and preserve our access to our property during construction with a gate in the fence.



Retaining Wall supporting house and property from collapsing during rains. This must be protected or our property will be at risk from a landslide – which also endangers the trail itself.









Series of pictures showing utilities coming down hill. These pipes contain drainage, potable water and electricity. Pipe carries all drainage from property through rainwater gathering system that comes from the entire property. Cutting this pipe will result in serious flooding and damage to trail. The pipe runs under the current trailbed and has existed for years.

#### **Lindsey Ozbolt**

Mon 1/23/2017 8:48 AM

To:haiqin.wang001@gmail.com <haiqin.wang001@gmail.com>;

Dear Haigin,

Thank you for contacting the City of Sammamish regarding the current Shoreline Substantial Development Permit Application for East Lake Sammamish Trail Segment 2B (SSDP2016-00415).

Your comments have been received and will be included in the project record. At the close of the comment period, all comments will be compiled and provided to King County for review and response. You will be included in future notices the City issues for this proposal.

Regards,

Lindsey Ozbolt
Associate Planner | City of Sammamish | Department of Community Development 425.295.0527

----Original Message----

From: Haiqin Wang [mailto:haiqin.wang001@gmail.com]

Sent: Sunday, January 22, 2017 12:24 AM To: Lindsey Ozbolt <LOzbolt@sammamish.us>

Subject: Please Approve the Permit for Segment 2B of the ELST

Dear

To Whom It May Concern,

I'm writing to fully support for completing the ELST and approving permit SSDP2016-00415.

As a bicycle sport lover, as a victim of unsafe biking condition of the East Lake Sammamish Trail, as a were-resident of Sammamish who hope the city to be safer and more people-minded, I want to share my personal story with you and urge the completion of paving the trail, the sooner, the better.

It happened in a summer evening of 2015. The sun was bright. The day was hot. I took out my bike for a loop riding around the Lake Sammamish after a long day of attending a conference in air conditioned hotel. I started from the Marymoor Park and planned to finish there too. All the trails from Redmond to Bellevue to Issaquah are riders friendly with good pavement conditions. The ride was so joyful, especially at the sunset when the beautiful reflection of black moutains and red clouds cast in the lake. It got dark soon enough after I got onto the ELST. Unfortunately, my bike's light got low battery power, I could not see too far. All of a sudden, I saw a fence was blocking the trail as the north section of the trail was closed for some construction

work. It was too close for me to stop in time before I hit the fence, so I chose to fall instead to avoid hitting the fence. Out of the luck, I fell badly and the gravels on the trail scratched my left arm and left knee mercilessly. Blood bleeding, I felt the deep pain in my body. I had no choice but leaving the trail and riding on the East Lake Sammamish Parkway all the way back to Marymoor Park, which was very dangerous in night with a low light on my bike, sharing the road with the running cars that whooshing passed me from the left side from time to time. It was totally dark by the time I got home, definitely after 10:00pm. It was the worst biking experience I've ever had. And it happened in my beloved city where I called home for more than eight years.

I have deep concern about the safety for bikers and runners who often appear on the trail. The gravel part of the trail needs to be paved to protect our people. There is no doubt people's safety should be the first consideration when a decision is to be made by the city. A paved trail dedicated to running, biking, jogging by the lake is many people's wish. I truely hope it gets completed without any deference.

Thank you very much for considering.

Haiqin Wang NE 60th CT Redmond, WA 98052 4258917631

#### **Lindsey Ozbolt**

Mon 1/23/2017 8:48 AM

To:jaredbopp@gmail.com <jaredbopp@gmail.com>;

Dear Jared,

Thank you for contacting the City of Sammamish regarding the current Shoreline Substantial Development Permit Application for East Lake Sammamish Trail Segment 2B (SSDP2016-00415).

Your comments have been received and will be included in the project record. At the close of the comment period, all comments will be compiled and provided to King County for review and response. You will be included in future notices the City issues for this proposal.

Regards,

Lindsey Ozbolt
Associate Planner | City of Sammamish | Department of Community Development
425.295.0527

----Original Message----

From: Jared Bopp [mailto:jaredbopp@gmail.com]

Sent: Sunday, January 22, 2017 12:44 AM To: Lindsey Ozbolt <LOzbolt@sammamish.us>

Subject: Please Approve the Permit for Segment 2B of the ELST

Dear

Dear city of Sammamish,

I'm writing to express my support for completing the ELST and approving permit SSDP2016-00415.

I live in Sammamish and use the East Lake Sammamish trail to ride to work on my bicycle. I love being able to ride safely away from traffic. I am a confident rider. But even I become afraid of cars who either do not see me, do not expect me to be there, or do not care to share the road with other types of vehicles. I have to extend the time that I ride alongside traffic for over two miles, making a dangerous left turn- vehicles often take the turn wide, entering the cyclist's lane. I then have to merge into traffic so that I can access the paved portion of the trail.

I work in a bike shop, and tell my customers to explore the world but I often hear would-be cyclists say how dangerous and scary it would be to ride in or even next to traffic. If you have ever driven a car, you know how frightening other drivers are. Imagine not having a steel cage to protect you from them. Sammamish is a beautiful city, and deserves to be explored safely. I see many other riders using the paved portion-even in the cold and damp winter- and most of us share waves and greetings that we are

unable to do while focusing on staying safe.

Please approve the trail permit, as submitted, so that users of all ages and abilities can safely use the trail. A trail built to national standards (AASHTO), that is 12 ft, plus 2 ft gravel shoulders, will allow for safe use by a variety of different users, including people who walk, rollerblade, and bike.

A community that has safe access to multi-use trails is a healthier and happier community. We need more reasons to stay and live in Sammamish, not just have a house here.

Sincerely, Jared Bopp 20+ year resident of Issaquah/Sammamish.

Jared Bopp 3632 255th Lane SE, #46 Issaquah, WA 98029 4259749074

### **Lindsey Ozbolt**

Mon 1/23/2017 8:46 AM

To:joni.griffis@gmail.com <joni.griffis@gmail.com>;

Dear Joni,

Thank you for contacting the City of Sammamish regarding the current Shoreline Substantial Development Permit Application for East Lake Sammamish Trail Segment 2B (SSDP2016-00415).

Your comments have been received and will be included in the project record. At the close of the comment period, all comments will be compiled and provided to King County for review and response. You will be included in future notices the City issues for this proposal.

Regards,

Lindsey Ozbolt
Associate Planner | City of Sammamish | Department of Community Development 425.295.0527

----Original Message----

From: Joni Griffis [mailto:joni.griffis@gmail.com]

Sent: Sunday, January 22, 2017 8:48 AM

To: Lindsey Ozbolt <LOzbolt@sammamish.us>

Subject: Please Approve the Permit for Segment 2B of the ELST

Dear

Dear city of Sammamish,

I'm writing to express my support for completing the ELST and approving permit SSDP2016-00415.

Please approve the trail permit, as submitted, so that users of all ages and abilities can safely use the trail. A trail built to national standards (AASHTO), that is 12 ft, plus gravel shoulders, will allow for safe use by a variety of different users, including people who walk and bike.

As proposed in the permit, priority at trail crossings should be given to the trail and trail users. Consistent crossing priority is intuitive and safe for users of both the trail and the driveways and roads that cross the trail.

When complete, the trail will be an even greater community amenity than in it's interim state, and will provide a safe option for people who bike to travel to and through Sammamish. Please complete the trail.

I believe that the trail allows all citizens, you and old, able and dis-abled, to experience nature - critical for health, physical and mental. Finishing the trail a critical responsibility of the Sammamish City Council. Please approve the permit(s) to complete the trail.

Sincerely,

Joni Griffis 18807 NE 165th St Woodinville, WA 98072 4257885551

### **Lindsey Ozbolt**

Mon 1/23/2017 8:48 AM

To:kirananumolu@gmail.com <kirananumolu@gmail.com>;

Dear Kiran,

Thank you for contacting the City of Sammamish regarding the current Shoreline Substantial Development Permit Application for East Lake Sammamish Trail Segment 2B (SSDP2016-00415).

Your comments have been received and will be included in the project record. At the close of the comment period, all comments will be compiled and provided to King County for review and response. You will be included in future notices the City issues for this proposal.

Regards,

Lindsey Ozbolt
Associate Planner | City of Sammamish | Department of Community Development 425.295.0527

----Original Message----

From: Kiran Anumolu [mailto:kirananumolu@gmail.com]

Sent: Sunday, January 22, 2017 6:53 AM

To: Lindsey Ozbolt <LOzbolt@sammamish.us>

Subject: Please Approve the Permit for Segment 2B of the ELST

Dear

Dear city of Sammamish,

I'm writing to express my support for completing the ELST and approving permit SSDP2016-00415.

Please approve the permit, as submitted.

Approval of the permit will advance completion of the 44 mile regional trail system between Seattle and the foothills of the Cascades. The trail, as proposed in the permit, will provide a safe walking and biking route through Sammamish. Please support the proposed trail widths, which reflect industry standards (AASHTO).

A 12ft trail with 2ft shoulders will create a safe trail with space for the various different uses of the trail... from running to riding a bike. Please approve the permit with the trail widths as proposed.

Ensuring crossing priority for the trail is an important safety issue. Giving priority to the trail when roads and driveways cross the

path will be intuitive for all users, whether in a vehicle, on foot, or on a bike. The trail alignment, as proposed in the permit, provides sight lines for good approach visibility for people on the trail and people crossing the trail.

Please approve the permit, as proposed, with expediency.

Kiran Anumolu 1043 240th Way SE Sammamish, WA 98075 2063993863

### **Lindsey Ozbolt**

Mon 1/23/2017 8:46 AM

To:Lorrainevstewart@hotmail.com <Lorrainevstewart@hotmail.com>;

Dear Lorraine.

Thank you for contacting the City of Sammamish regarding the current Shoreline Substantial Development Permit Application for East Lake Sammamish Trail Segment 2B (SSDP2016-00415).

Your comments have been received and will be included in the project record. At the close of the comment period, all comments will be compiled and provided to King County for review and response. You will be included in future notices the City issues for this proposal.

Regards,

Lindsey Ozbolt
Associate Planner | City of Sammamish | Department of Community Development 425.295.0527

----Original Message----

From: Lorraine Stewart [mailto:Lorrainevstewart@hotmail.com]

Sent: Sunday, January 22, 2017 9:18 AM

To: Lindsey Ozbolt <LOzbolt@sammamish.us>

Subject: Please Approve the Permit for Segment 2B of the ELST

Dear

Dear city of Sammamish,

I'm writing to express my support for completing the ELST and approving permit SSDP2016-00415.

Please approve the permit, as submitted.

Approval of the permit will advance completion of the 44 mile regional trail system between Seattle and the foothills of the Cascades. The trail, as proposed in the permit, will provide a safe walking and biking route through Sammamish. Please support the proposed trail widths, which reflect industry standards (AASHTO).

A 12ft trail with 2ft shoulders will create a safe trail with space for the various different uses... from people running to people riding a bike. Please approve the permit, including the proposed width of the trail.

Ensuring crossing priority for the trail is an important safety issue. Giving priority to the trail when roads and driveways cross the

path will be intuitive for all users. The trail alignment, as proposed in the permit, provides sight lines for good visibility for people on the trail and people crossing the trail at trail intersections.

I am a cyclist and runner who frequently uses the trail. I ride and run all year. When it's wet, the unfinished section of the trail becomes challenging and, in the case of cycling, dangerous.

The trail is an important alternative to riding on East Lake Sammamish Parkway. I was hit from behind by a car while I was riding in Bellevue in April 2016 and was hospitalized with serious injuries. My recovery took months. Some of my injuries are permanent. I have been able to return to riding and running on the road, but I have a deep appreciation for the fear some people have of being on the road on a bicycle. Completing the pavement of the trail will provide safe passage for walkers, runners, and cyclists, including families with children.

Please approve the permit, as proposed, with expediency.

Sincerely,

Lorraine Stewart 22152 SE 41st Lane Issaguah, WA 98029

Lorraine Stewart 22152 SE 41st Lane Issaquah, WA 98029 702-497-7761

### **Lindsey Ozbolt**

Mon 1/23/2017 8:44 AM

To:marizelsmiller@kmmiller.net <marizelsmiller@kmmiller.net>;

Dear Marizel,

Thank you for contacting the City of Sammamish regarding the current Shoreline Substantial Development Permit Application for East Lake Sammamish Trail Segment 2B (SSDP2016-00415).

Your comments have been received and will be included in the project record. At the close of the comment period, all comments will be compiled and provided to King County for review and response. You will be included in future notices the City issues for this proposal.

Regards,

Lindsey Ozbolt
Associate Planner | City of Sammamish | Department of Community Development 425.295.0527

----Original Message----

From: Marizel Miller [mailto:marizelsmiller@kmmiller.net]

Sent: Sunday, January 22, 2017 2:07 PM

To: Lindsey Ozbolt <LOzbolt@sammamish.us>

Subject: Please Approve the Permit for Segment 2B of the ELST

Dear

Dear city of Sammamish,

I'm writing to express my support for completing the ELST and approving permit SSDP2016-00415.

Please approve the permit, as submitted.

Approval of the permit will advance completion of the 44 mile regional trail system between Seattle and the foothills of the Cascades. The trail, as proposed in the permit, will provide a safe walking and biking route through Sammamish. Please support the proposed trail widths, which reflect industry standards (AASHTO).

A 12ft trail with 2ft shoulders will create a safe trail with space for the various different uses of the trail... from running to riding a bike. Please approve the permit with the trail widths as proposed.

Ensuring crossing priority for the trail is an important safety issue. Giving priority to the trail when roads and driveways cross the

path will be intuitive for all users, whether in a vehicle, on foot, or on a bike. The trail alignment, as proposed in the permit, provides sight lines for good approach visibility for people on the trail and people crossing the trail.

Please approve the permit, as proposed, with expediency.

I enjoy riding my bike at the East Lake Sammamish Trail because it's a safe trail and the views of Lake Sammamish are beautiful.

Sincerely,

Marizel S. Miller Ride Leader for Cascade Bicycle Club

Marizel Miller 18423 SE 286th St Kent, WA 98042 8185908167

### **Lindsey Ozbolt**

Mon 1/23/2017 8:34 AM

To:lonebear@ihmail.com <lonebear@ihmail.com>;

Dear Mr. Fowler,

Thank you for contacting the City of Sammamish regarding the current Shoreline Substantial Development Permit Application for East Lake Sammamish Trail Segment 2B (SSDP2016-00415).

Your comments have been received and will be included in the project record. At the close of the comment period, all comments will be compiled and provided to King County for review and response. You will be included in future notices the City issues for this proposal.

Regards,

Lindsey Ozbolt
Associate Planner | City of Sammamish | Department of Community Development
425.295.0527

----Original Message----

From: Rodney Fowler [mailto:lonebear@ihmail.com]

Sent: Sunday, January 22, 2017 9:21 PM

To: Lindsey Ozbolt <LOzbolt@sammamish.us>

Subject: Please Approve the Permit for Segment 2B of the ELST

Dear

Dear city of Sammamish,

I'm writing to express my support for completing the ELST and approving permit SSDP2016-00415.

Please approve the trail permit, as submitted, so that users of all ages and abilities can safely use the trail. A trail built to national standards (AASHTO), that is 12 ft, plus 2 ft gravel shoulders, will allow for safe use by a variety of different users, including people who walk and bike.

As proposed in the permit, priority at trail crossings should be given to the trail and trail users. Consistent crossing priority is intuitive and safe for users of both the trail and the driveways and roads that cross the trail.

As a frequent user of the trail, I'm convinced that finishing the unpaved section will be a great benefit to the community and encourage safe, healthy recreational activities for all. As things stand now, I need to divert to E Lk Sammamish Pkwy rather than navigate the unpaved sections on my road bike. As an expert cyclist, this is just an inconvenience for me. However for less experienced riders or families with children, it's a real threat to their safety. For inline skaters like my wife, unpaved sections are

not usable at all.

When complete, the trail will be an even greater community amenity, and provide a safe option for people who bike to travel to and through Sammamish. Please complete the trail.

Sincerely, Rodney Fowler

Rodney Fowler 3438 NE Marion Ln Issaquah, WA 98029 425-391-2183

### RE: Comments regarding 60% ELST Plan

### **Lindsey Ozbolt**

Mon 1/23/2017 8:36 AM

To:Shawn Huarte <shawn.huarte@gmail.com>;

Dear Shawn.

Thank you for contacting the City of Sammamish regarding the current Shoreline Substantial Development Permit Application for East Lake Sammamish Trail Segment 2B (SSDP2016-00415).

Your comments have been received and will be included in the project record. At the close of the comment period, all comments will be compiled and provided to King County for review and response. You will be included in future notices the City issues for this proposal.

Regards,

#### **Lindsey Ozbolt**

Associate Planner I City of Sammamish I Department of Community Development 425.295.0527

From: Shawn Huarte [mailto:shawn.huarte@gmail.com]

Sent: Sunday, January 22, 2017 8:55 PM

**To:** Lindsey Ozbolt <LOzbolt@sammamish.us> **Subject:** Comments regarding 60% ELST Plan

Hello Ms. Osbolt,

Please see my attached comments regarding the 60% ELST plan.

Thank you for your consideration!

Shawn Huarte

3003 E LK Sammamish PKWY SE Sammamish, WA 98075

January 22, 2017

Ms. Lindsey Ozbolt Assoc. Planner Sammamish City Hall 801 228<sup>th</sup> Ave SE Sammamish, WA 98075

Re: Comments re East Lake Sammamish Trail 60% Plan

Dear Ms. Ozbolt,

I took the opportunity on January 10th to meet with King County Parks staff at Sammamish City Hall to discuss the 60% plan for the ELST. The County representatives were very courteous, but it would have been more useful to have County people available who could discuss the plans for our property in detail. The two individuals present were incapable of answering most of the questions I had. As a result, I have the following additional comments for the City's consideration.

- 1. Addition of a parking lot The 60% plan details the addition of a parking lot on my beach property parcel. This parking lot is a result of the County eliminating access to my neighbors garage, thus the County's plan is to have my neighbors parking in front of my house on my beach parcel. This to me is unbelievable on many levels. Fundamentally eliminating my neighbor's garage access is inconceivable, but furthermore designing a large asphalt parking lot on my property shows the County's complete disregard for limiting the impact to my property. Creating a parking lot eyesore on my property is not the answer. There are many options available to accommodate my neighbor's garage access, so let's determine a collaborative solution instead of destroying the next door neighbor's property with a parking lot!
- 2. Eliminating the driveway to my beach The addition of the parking lot also eliminates my native surface driveway to my beach. This driveway has been in existence for over 42 years. The 60% plan has no accommodation for this pre-existing driveway.
- 3. Fencing The 60% plan shows the removal of the existing fencing, but no plan to replace such fence. When the County originally put the trail through they agreed that fencing in our section was justified for many reasons. As a result they paid for and installed fencing to protect the adjacent property owners. This is a huge liability issue for both the County and property owner. The existing fence needs to be replaced!
- **4. Underground conduit** The 60% plan has no detail regarding underground conduit that was approved by the County many years ago. In my case, I have water and electrical lines underground below the trail. Again, this was approved by the County when the trail was first put through. Let's be sure this will not be disturbed during the construction.

5. **Special Use Permit** - The County representatives at our meeting also raised the issue of Special Use Permits to cross the trail to access our property. It is absolutely ridiculous that I should be required to secure a SUP to utilize my own property. The removal of any requirement for an SUP for any Sammamish residents should be a minimum condition of the City's approval of the ELST plan.

Thank you for considering my comments. Please contact me any time to discuss the aforementioned comments at 425-677-4280.

Thank you,

Shawn Huarte 3003 E LK Sammamish PKWY SE Sammamish, WA 98075

### **Lindsey Ozbolt**

Mon 1/23/2017 8:37 AM

To:sandeep@kanaparthi.net <sandeep@kanaparthi.net>;

Dear Sandeep,

Thank you for contacting the City of Sammamish regarding the current Shoreline Substantial Development Permit Application for East Lake Sammamish Trail Segment 2B (SSDP2016-00415).

Your comments have been received and will be included in the project record. At the close of the comment period, all comments will be compiled and provided to King County for review and response. You will be included in future notices the City issues for this proposal.

Regards,

Lindsey Ozbolt
Associate Planner | City of Sammamish | Department of Community Development
425 295 0527

----Original Message----

From: Sandeep Kanaparthi [mailto:sandeep@kanaparthi.net]

Sent: Sunday, January 22, 2017 8:34 PM

To: Lindsey Ozbolt <LOzbolt@sammamish.us>

Subject: Please Approve the Permit for Segment 2B of the ELST

Dear

Dear city of Sammamish,

I am a recreational biker. I take my kids along with me on bike rides frequently. Currently, we bike on east lake Sammamish along with rest of the traffic on the road due to incomplete lake Sammamish trail. We missed couple of accidents due to sheer luck. One of my friend is injured badly trying to avoid a truck passing by vary closely. Completion of this trail will provide everyone a safe and pleasant trail for bikers and joggers.

I'm writing to express my support for completing the ELST and approving permit SSDP2016-00415.

Please approve the permit, as submitted.

Approval of the permit will advance completion of the 44 mile regional trail system between Seattle and the foothills of the Cascades. The trail, as proposed in the permit, will provide a safe walking and biking route through Sammamish. Please support the proposed trail widths, which reflect industry standards (AASHTO).

A 12ft trail with 2ft shoulders will create a safe trail with space for the various different uses... from people running to people riding a bike. Please approve the permit, including the proposed width of the trail.

Ensuring crossing priority for the trail is an important safety issue. Giving priority to the trail when roads and driveways cross the path will be intuitive for all users. The trail alignment, as proposed in the permit, provides sight lines for good visibility for people on the trail and people crossing the trail at trail intersections.

Please approve the permit, as proposed, with expediency.

Sincerely, Sandeep Kanaparthi

Sandeep Kanaparthi 1908 251st PL SE Sammamish, WA 98075 4258852715

#### **Lindsey Ozbolt**

Mon 1/23/2017 8:45 AM

To:steven.loper@hexion.com < steven.loper@hexion.com >;

Dear Steven,

Thank you for contacting the City of Sammamish regarding the current Shoreline Substantial Development Permit Application for East Lake Sammamish Trail Segment 2B (SSDP2016-00415).

Your comments have been received and will be included in the project record. At the close of the comment period, all comments will be compiled and provided to King County for review and response. You will be included in future notices the City issues for this proposal.

Regards,

Lindsey Ozbolt
Associate Planner | City of Sammamish | Department of Community Development 425.295.0527

----Original Message----

From: Steven Loper [mailto:steven.loper@hexion.com]

Sent: Sunday, January 22, 2017 11:09 AM To: Lindsey Ozbolt <LOzbolt@sammamish.us>

Subject: Please Approve the Permit for Segment 2B of the ELST

Dear

Dear City of Sammamish,

I'm writing to express my support for completing the ELST and approving permit SSDP2016-00415.

Please approve the trail permit, as submitted, so that users of all ages and abilities can safely use the trail. A trail built to national standards (AASHTO), that is 12 ft, plus 2 ft gravel shoulders, will allow for safe use by a variety of different users, including people who walk and bike.

I frequently ride my bicycle around Lake Sammamish, and have had many close calls with cars over the years, in particular cars entering the roadway from driveways and minor streets. The trail offers an excellent opportunity to improve safety for the growing number of health-conscious individuals that live in the vicinity and could take advantage of a completed trail.

While consistency of design approach is important, I am confident the engineers can work with individual homeowners with unique situations to create solutions that will meet the design intent without posing any hardships on those affected

homeowners. My belief is that the completed trail will only enhance home values by granting those homeowners adjacent to the trail immediate access to a tremendous public amenity.

As proposed in the permit, priority at trail crossings should be given to the trail and trail users wherever possible. Consistent crossing priority is intuitive and safe for users of both the trail and the driveways and roads that cross the trail.

When complete, the trail will be an even greater community amenity, and provide a safe option for people who bike to travel to and through Sammamish. Please complete the trail. Redmond and Issaquah have done their part, now let's finish the job!

Sincerely,

Steven Loper 19535 SE 51st ST Issaquah, WA 98027 425 531 0881

#### **Lindsey Ozbolt**

Mon 1/23/2017 8:46 AM

To:tnappen@comcast.net <tnappen@comcast.net>;

Dear Tim.

Thank you for contacting the City of Sammamish regarding the current Shoreline Substantial Development Permit Application for East Lake Sammamish Trail Segment 2B (SSDP2016-00415).

Your comments have been received and will be included in the project record. At the close of the comment period, all comments will be compiled and provided to King County for review and response. You will be included in future notices the City issues for this proposal.

Regards,

Lindsey Ozbolt
Associate Planner | City of Sammamish | Department of Community Development 425.295.0527

----Original Message----

From: Tim Nappen [mailto:tnappen@comcast.net]

Sent: Sunday, January 22, 2017 8:46 AM

To: Lindsey Ozbolt <LOzbolt@sammamish.us>

Subject: Please Approve the Permit for Segment 2B of the ELST

Dear

Dear city of Sammamish,

I use this trail weekly for training and commuting between Redmond and Issaquah and back as it provides a much safer way to bike versus using East Lake Sammamish Way.

I'm writing to express my support for completing the ELST and approving permit SSDP2016-00415.

Please approve the permit, as submitted.

Approval of the permit will advance completion of the 44 mile regional trail system between Seattle and the foothills of the Cascades. The trail, as proposed in the permit, will provide a safe walking and biking route through Sammamish. Please support the proposed trail widths, which reflect industry standards (AASHTO).

A 12ft trail with 2ft shoulders will create a safe trail with space for the various different uses... from people running to people

riding a bike. Please approve the permit, including the proposed width of the trail.

Ensuring crossing priority for the trail is an important safety issue. Giving priority to the trail when roads and driveways cross the path will be intuitive for all users. The trail alignment, as proposed in the permit, provides sight lines for good visibility for people on the trail and people crossing the trail at trail intersections.

Please approve the permit, as proposed, with expediency.

Sincerely,

Tim Nappen 10720 151st Ct NE Redmond, WA 98052

Tim Nappen 10720 151st Ct NE Redmond, WA 98052 425-885-3391

#### **Lindsey Ozbolt**

Mon 1/23/2017 8:47 AM

To:Windsorlewis@live.com <Windsorlewis@live.com>;

Dear Windsor.

Thank you for contacting the City of Sammamish regarding the current Shoreline Substantial Development Permit Application for East Lake Sammamish Trail Segment 2B (SSDP2016-00415).

Your comments have been received and will be included in the project record. At the close of the comment period, all comments will be compiled and provided to King County for review and response. You will be included in future notices the City issues for this proposal.

Regards,

Lindsey Ozbolt
Associate Planner | City of Sammamish | Department of Community Development
425 295 0527

----Original Message----

From: Windsor Lewis [mailto:Windsorlewis@live.com]

Sent: Sunday, January 22, 2017 8:17 AM

To: Lindsey Ozbolt <LOzbolt@sammamish.us>

Subject: Please Approve the Permit for Segment 2B of the ELST

Dear

Dear city of Sammamish,

I'm writing to express my support for completing the ELST and approving permit SSDP2016-00415.

Please approve the trail permit, as submitted, so that users of all ages and abilities can safely use the trail. A trail built to national standards (AASHTO), that is 12 ft, plus gravel shoulders, will allow for safe use by a variety of different users, including people who walk and bike.

As proposed in the permit, priority at trail crossings should be given to the trail and trail users. Consistent crossing priority is intuitive and safe for users of both the trail and the driveways and roads that cross the trail.

When complete, the trail will be an even greater community amenity than in it's interim state, and will provide a safe option for people who bike to travel to and through Sammamish. Please complete the trail.

Sincerely,

Windsor Lewis 4433 189th Place SE Issaquah, WA 98027 425-260-4362

### **Lindsey Ozbolt**

Mon 1/23/2017 8:41 AM

To:Xanderfiss@gmail.com <Xanderfiss@gmail.com>;

Dear Xander.

Thank you for contacting the City of Sammamish regarding the current Shoreline Substantial Development Permit Application for East Lake Sammamish Trail Segment 2B (SSDP2016-00415).

Your comments have been received and will be included in the project record. At the close of the comment period, all comments will be compiled and provided to King County for review and response. You will be included in future notices the City issues for this proposal.

Regards,

Lindsey Ozbolt
Associate Planner | City of Sammamish | Department of Community Development 425.295.0527

----Original Message----

From: Xander Fiss [mailto:Xanderfiss@gmail.com]

Sent: Sunday, January 22, 2017 4:32 PM

To: Lindsey Ozbolt <LOzbolt@sammamish.us>

Subject: Please Approve the Permit for Segment 2B of the ELST

Dear

Dear city of Sammamish,

The ELST is an amazing resource for the community. It encourages active lifestyles and provides amazing views of an amazing natural resource, Lake Sammamish.

I'm writing to express my support for completing the ELST and approving permit SSDP2016-00415.

Please approve the permit, as submitted.

Approval of the permit will advance completion of the 44 mile regional trail system between Seattle and the foothills of the Cascades. The trail, as proposed in the permit, will provide a safe walking and biking route through Sammamish. Please support the proposed trail widths, which reflect industry standards (AASHTO).

A 12ft trail with 2ft shoulders will create a safe trail with space for the various different uses of the trail... from running to riding a

bike. Please approve the permit with the trail widths as proposed.

Ensuring crossing priority for the trail is an important safety issue. Giving priority to the trail when roads and driveways cross the path will be intuitive for all users, whether in a vehicle, on foot, or on a bike. The trail alignment, as proposed in the permit, provides sight lines for good approach visibility for people on the trail and people crossing the trail.

Please approve the permit, as proposed, with expediency.

Xander Fiss 12317 NE 101st Lane Kirkland, WA 98033 8478042008

# RE: 60% plan review for the south Sammamish segment B of the ELST

### **Lindsey Ozbolt**

Fri 1/27/2017 3:43 PM

To:Matt Springer < MattSpringer8@hotmail.com >;

Dear Clive.

Thank you for contacting the City of Sammamish regarding the current Shoreline Substantial Development Permit Application for East Lake Sammamish Trail Segment 2B (SSDP2016-00415).

Your comments have been received and will be included in the project record. At the close of the comment period, all comments will be compiled and provided to King County for review and response. You will be included in future notices the City issues for this proposal.

You may also contact King County regarding specific design questions at 1-888-668-4886 or <a href="mailto:ELST@kingcounty.gov">ELST@kingcounty.gov</a> Your questions have been included in the project record for review by the City and County.

Regards,

#### **Lindsey Ozbolt**

Associate Planner I City of Sammamish I Department of Community Development 425.295.0527

From: Matt Springer [mailto:MattSpringer8@hotmail.com]

**Sent:** Monday, January 23, 2017 12:48 PM **To:** Lindsey Ozbolt <LOzbolt@sammamish.us>

Subject: 60% plan review for the south Sammamish segment B of the ELST

Lindsey, I have two questions on the 60% plan review for the south Sammamish segment B of the ELST.

For your reference both questions are about page 60 of ELST-SSB-HALF\_20161012.pdf

Question #1: The proposed plans include a rest area. What services or facilities are planned for this rest area?

Question #2: I don't see a fence in the plans on page 60. Am I reading that correctly?

#### **Thanks**

Clive Springr 135 East Lake Sammamish Shore Lane NE Sammamish, Wa 98074

#### Doru NICA <dorucn@hotmail.com>

Mon 1/23/2017 10:52 AM

To:Lindsey Ozbolt <LOzbolt@sammamish.us>;

Importance: Low

Thank you Lindsey.

----Original Message----

From: Lindsey Ozbolt [mailto:LOzbolt@sammamish.us]

Sent: Monday, January 23, 2017 8:39 AM

To: dorucn@hotmail.com

Subject: RE: Please Approve the Permit for Segment 2B of the ELST

Dear Dora,

Thank you for contacting the City of Sammamish regarding the current Shoreline Substantial Development Permit Application for East Lake Sammamish Trail Segment 2B (SSDP2016-00415).

Your comments have been received and will be included in the project record. At the close of the comment period, all comments will be compiled and provided to King County for review and response. You will be included in future notices the City issues for this proposal.

Regards,

Lindsey Ozbolt Associate Planner | City of Sammamish | Department of Community Development 425.295.0527

----Original Message----

From: doru nica [mailto:dorucn@hotmail.com] Sent: Sunday, January 22, 2017 7:53 PM

To: Lindsey Ozbolt <LOzbolt@sammamish.us>

Subject: Please Approve the Permit for Segment 2B of the ELST

Dear

Dear city of Sammamish,

I'm writing to express my support for completing the ELST and approving permit SSDP2016-00415.

Please approve the trail permit, as submitted, so that users of all ages and abilities can safely use the trail. A trail built to national standards (AASHTO), that is 12 ft, plus gravel shoulders, will allow for safe use by a variety of different users, including people who walk and bike.

As proposed in the permit, priority at trail crossings should be given to the trail and trail users. Consistent crossing priority is intuitive and safe for users of both the trail and the driveways and roads that cross the trail.

When complete, the trail will be an even greater community amenity than in it's interim state, and will provide a safe option for people who bike to travel to and through Sammamish. Please complete the trail.

I biked the entire Lake Sammamish trail and the gravel part is one of the worst trail section I ever saw. And that is not because of the gravel.

As I already witnessed over the last 20 years biking on Burk Gilman trail and Sammamish River trail building a substandard trail now is a bad idea both for trail users and for public budgets. Lots of people living on this area like to use the trails. Last summer even with the trail partially completed I saw plenty of use on Lake Sammamish trail. There will be a lot more when completed. They do like a paved trail. A narrow trail will quickly become overcrowded and unsafe on summer days especially in the weekends. I saw enough collisions and near misses on the older mentioned trails when they were at the old standards. So please approve an up to AASHTO standard built trail in our town.

I don't think you need more people to tell you how important the trail is if after so many years we are still advocating for it despite all the blocks thrown in its way.

Sincerely,

doru nica 22305 NE 28 ST Sammamish, WA 98074 4258981248

#### Christie Malchow

Sun 1/22/2017 8:08 PM

To:Nancy Lamb <nlamb@ramblinlamb.com>;

Cc:Lindsey Ozbolt <LOzbolt@sammamish.us>;

#### Nancy,

We also have a City staff person that is dealing with the trail specifically (as mentioned, the permitting is done by the City, not the County), and I've cc'd her here so you can correspond with her directly. There is also this page on our City's website that will give you some more information:

https://www.sammamish.us/government/departments/community-development/current-projects/east-lake-sammamish-trail-1/

The County does have a contact information as well:

Hotline: 1-888-668-4886 Email: <u>ELST@kingcounty.gov</u> <u>www.parksfeedback.com</u>

Christie Malchow Sammamish City Council cmalchow@sammamish.us 801 228<sup>th</sup> Ave SE I Sammamish, WA 98075



From: Nancy Lamb [mailto:nlamb@ramblinlamb.com]

Sent: Sunday, January 22, 2017 4:46 PM

To: Christie Malchow < CMalchow@sammamish.us>

Subject: Re: Please Approve the Permit for Segment 2B of the ELST

Hi Christie,

Is there a person to contact at the County level?

Thanks for all you do.

Nancy

#### **Christie Malchow**

January 22, 2017 at 4:00 PM

Thank you for reaching out to Council on the ELST. Like you, I'm an avid user of the trail.

The Council is not processing the applications on the trail, the City's staff has to process and deem them complete/approve permit applications for trail & all other permits in the City. The City did process one application (SSDP) for section 2B of the trail as compete, but it is the clear & grade permit that is the hiccup here. The ownership issue is between the County and homeowners, not the City. That is being worked through the courts and the City is not involved there and is not currently impeding the processing of the permit applications from the County.

Thank you again for your thoughts & desires regarding the trail. I hope that my information above helps to answer a few misconceptions on what's going on with the current segment, 2B. We hope that answers will be amicable for both trail-side homeowners as well as trail users alike!

Christie Malchow Sammamish City Council cmalchow@sammamish.us 425-301-6667 | www.Sammamish.us 801 228th Ave SE | Sammamish, WA 98075

----Original Message----

From: Nancy Lamb [mailto:nlamb@ramblinlamb.com]

Sent: Sunday, January 22, 2017 8:34 AM

To: City Council <a href="mailto:citycouncil@sammamish.us">citycouncil@sammamish.us</a>>

Subject: Please Approve the Permit for Segment 2B of the ELST

Dear city of Sammamish,

I'm writing to express my support for completing the ELST and approving permit SSDP2016-00415.

Please approve the permit, as submitted.

Approval of the permit will advance completion of the 44 mile regional trail system between Seattle and the foothills of the Cascades. The trail, as proposed in the permit, will provide a safe walking and biking route through Sammamish. Please support the proposed trail widths, which reflect industry standards (AASHTO).

My husband, a disabled veteran, has few places to safely ride a recumbent trike or use his motorized wheelchair just to get some fresh air and daylight. We use the trail to stay healthy and enjoy the outdoors. There are few options for safe outdoor time when in a wheelchair or using a recumbent trike. Finishing this trail gives him more ability to stay healthy, enjoy flat outdoor trails, and be out with other outdoor enthusiasts. Yes there are other places accessible for disabled, but many have blockades at the trail head that make it impossible for his wheelchair or trike to get through.

I too ride the trail. It's not always safe to ride on the unpaved portion. While I can, I am always at risk of rocks and mud. It just needs to be finished.

Please approve the permit with the trail widths as proposed.

Ensuring crossing priority for the trail is an important safety issue. Giving priority to the trail when roads and driveways cross the path will be intuitive for all users, whether in a vehicle, on foot, or on a bike. The trail alignment, as proposed in the permit, provides sight lines for good approach visibility for people on the trail and people crossing the trail.

Please approve the permit, as proposed, with expediency.

Nancy Lamb 35905 SE Boulder Court Snoqualmie, WA 98065 425-246-8685

From: Lindsey Ozbolt

Sent: Wednesday, January 25, 2017 9:28 AM

**To:** 'Emily Repperger'

**Subject:** RE: ELST Permit Comments

Dear Emily,

Thank you for contacting the City of Sammamish regarding the current Shoreline Substantial Development Permit Application for East Lake Sammamish Trail Segment 2B (SSDP2016-00415).

Your comments have been received and will be included in the project record. At the close of the comment period, all comments will be compiled and provided to King County for review and response. You will be included in future notices the City issues for this proposal.

Regards,

#### **Lindsey Ozbolt**

Associate Planner | City of Sammamish | Department of Community Development 425.295.0527

From: Emily Repperger [mailto:emilyk@msn.com]

**Sent:** Monday, January 23, 2017 2:12 PM **To:** Lindsey Ozbolt <LOzbolt@sammamish.us>

**Subject:** ELST Permit Comments

Please find attached a letter giving E. Lake Sammamish Trail section 2b comments as well as a picture to help understand some of the comments. This document will also be submitted in paper form.

Thank you, Emily Repperger

Michael and Emily Repperger 2609 E Lk Sammamish Shore Ln SE Sammamish, WA 98075

Lot Number: 0724069052 (Kruglick) Trail Marker: 318 (Sec 2B 60% plan)

Sunday, January 22, 2017

Lindsey Ozbolt, Associate Planner City of Sammamish City Hall 801 228th Avenue SE Sammamish, WA 98075

Dear Lindsey Ozbolt,

Thank you for requesting permit feedback for of the ELST section 2b 60% plans. Our property titled under Emily B. Kruglick (maiden name) shares its eastern property line with the trail corridor. We would like to provide feedback in 6 areas:

- 1) Concerns over drainage changes to existing ditches
- 2) Misrepresentation of current condition of property at our house
- 3) Clearer explanation of changes being proposed at our property
- 4) Clearer understanding if trail construction will impact drainage improvements at our property that exist within the right of way
- 5) Resolution to discrepancy between our property survey and the counties
- 6) Correction to the Tree Preservation plan that SE 26<sup>th</sup> is a private road

#### 1) Concerns over drainage changes to existing ditches

We are concerned about the drainage changes along the trail both directly east of our house and north of SE 26th along the corridor. Our house is at the lowest point of the neighborhood causing waters to flow down the pavement towards our house as well as underground water routes. We have done significant drainage work to protect our home and channel the water out to the lake.

North of SE 26th there are ditches (between 321-324), on both sides of the trail, gathering water from both above ground and below. The plan is that both sides of these ditches are to be filled in and an underground drain is to be established to the east of the new trail. We are concerned as to how this new drain will capture the same amount of water that the open ditches do. The open ditches are never without water, even in the summer. If the drain does not catch it, that water will naturally find is path downhill towards our home. It also concerns us that the "existing" plans show the water currently running north, in the eastern ditch, where it really is running south today. Thus the underground drain that will be going north is another change to the system that is currently working well today.

South of SE 26th there is one ditch (jurisdictional ditch 11A) to the east of the trail that is to be partially filled in and an underground drain is to carry water down past our property, at some points running along the part of the ditch that is to be left and into lake Sammamish a couple properties south of our property. We are also concerned as to whether this underground drain will maintain the same protection as the current ditch does for our house. We also questions the direction that the "existing" plans show where the northern most part of this ditch is shown to be flowing north, and then farther south it shows it running south. The whole ditch today flows south.

**Request:** The city to require the county to correct "existing" plans to show the flows of these ditches today. The city should also review the consequences of the removal of these ditches, changes in directional flow and replacement with underground drains so that homes do not end up flooded.

#### 2) Misrepresentation of current condition of property at our house

The "existing" plans for our house do not depict our property correctly and thus make it hard to fully understand how the trial will impact us. Our plans show a rock line running alongside our asphalt driveway but stopping where it turns to gravel. The rocks actually run the entire length of the property to the southern boundary. This omission is confusing because the 60% plan plans have the clearing area follow the rock line but then come out into the gravel once the rocks have stopped which they have not. The rock line is also confusing as it shows a single layer of rocks and that layer is outside of the clearing area on the 60% plan. The rocks are actually not a line, but boulders that are positioned over an 8 foot wide area along the entire eastern edge of our driveway. They work as a current retaining wall to hold back the hill to the current interim trail which is approx. 5 feet higher than our asphalt. Note we have notified the county about the incorrect drawing of the rocks.

**Request:** We would like the "existing" plans updated to clearly reflect the current state of the rocks so that all planning has an accurate place to start.

#### 3) Clearer explanation of changes being proposed at our property

The plan is to have a county built retaining wall between our property and the trail, however the plan shows the rocks being outside of the CG line, which we have been told means they will not be touched. This cannot be the case because the retaining wall is to be built in the same place they currently exist. This seems to be a side effect of the "existing" plan not showing how the rocks exist. Note we have notified the county about the plans not showing how the rocks would be affected.

**Request:** Once the rocks are correct on the "existing" plan we would like the 60% plan to show what they really plan to do with the rocks and retaining wall. Note we do understand and accept that the rock wall will need to go away, but would prefer that it be clear in the plans before it is permitted.

4) Clearer understanding if trail construction will impact drainage improvements at our property that exist within the right of way

Between the rocks and the asphalt/gravel there are 3 drainage basins that hook into our drainage around our house to capture the water coming off and under the trail. These were put in place due to water getting under the concrete driveway and making it float as well as being a risk to our houses foundation. They are not represented on the counties plans. Note we have sent a diagram to the county per their request showing them the drainage system issues at this site.


Request: We ask that before permitting the county add the existing drainage basins to the plans and show whether they will be removed or not. If they plan to remove them we also ask they explain how they will keep the water that the drains currently handle from damaging our property. Because these drains are important to the safety of our home and fun along the CG line, our hope is they be left alone and the CG line be drawn just to the east of them. This would mean the CG line that expands to the west at the asphalt gravel boundary, be kept in line with the drains until south of the last cleanout for the drain. It is important to us that both King County and we are very clear about what will happen with these drains as they do attach to our drainage around our house, so they cannot just be ripped out without possibly damaging the rest of our houses drainage system.

5) Resolution to discrepancy between our property survey and the counties

The ELST survey when staked in the fall did not match the survey we have on file with King County from 2002. The county has told us that it believes its survey is correct and we are awaiting further clarification from them to explain how our survey's definition of the trail corridor is incorrect. The discrepancy has the ELST western boundary approximately one foot west of where our original boundary survey had staked the boundary line.

**<u>Request:</u>** We would like clear agreement between us and ELST of the property boundary before the trail is permitted.

6) Correction to the Tree Preservation plan that SE 26 <sup>th</sup> is a private road
On the tree preservation plan, it notes SE 26th (Driveway 5) as a public driveway. On the 60% plans it is correctly marked as private. SE 26th is a private road and is not to be used for construction or trial access.
<b>Request:</b> We would like the tree preservation plan to correctly state that it is private not public.
Thank you for taking into account our concerns and issues,
Emily B. Repperger
Michael K. Repperger
Whender it hepperger



e- end of asphalt

Lot: 0724069052 Trail Marker: 318

From: Eric Roe <casparwhittey@gmail.com> Sent: Wednesday, January 25, 2017 10:13 AM To: **Lindsey Ozbolt** Re: Please Approve the Permit for Segment 2B of the ELST Subject: Great! Thanks Lindsey! Best, Eric Sent from my iPhone > On Jan 25, 2017, at 9:28 AM, Lindsey Ozbolt <LOzbolt@sammamish.us> wrote: > Dear Eric, > Thank you for contacting the City of Sammamish regarding the current Shoreline Substantial Development Permit Application for East Lake Sammamish Trail Segment 2B (SSDP2016-00415). > Your comments have been received and will be included in the project record. At the close of the comment period, all comments will be compiled and provided to King County for review and response. You will be included in future notices the City issues for this proposal. > Regards, > Lindsey Ozbolt > Associate Planner | City of Sammamish | Department of Community Development > 425.295.0527 > -----Original Message-----> From: Eric Roe [mailto:casparwhittey@gmail.com] > Sent: Monday, January 23, 2017 2:37 PM > To: Lindsey Ozbolt <LOzbolt@sammamish.us> > Subject: Please Approve the Permit for Segment 2B of the ELST > > > Dear > Dear city of Sammamish, > I'm writing to express my support for completing the ELST and approving permit SSDP2016-00415. > The pacific northwest is a beautiful place. Riding through the countryside outside the city is one of the things I love most about living in Seattle, and even though I am an experienced cyclist accustomed to riding roads in city traffic, trails such as these provide a safer option and are one of the very best features of the area. I work on the East side, commute frequently by bike as I am environmentally conscious (and athletically inclined), and any time I use the East Lake

Sammamish trail, it is a highlight of the day for me. I know I am not alone, as the email distro I have at work is frequently

used by folks to express their happiness with this trail. I would love to see the incredible opportunity for improving access to the wider community of outdoor recreationalists through the completion of the trail development.

> I also wanted to highlight that an extremely important part of this permit, which should be included intact, is that trail users be given priority at trail crossings. Cycling traffic on the trail is frequently operating above 10mph, and for athletic individuals similar to myself, closer to 20mph. Traffic utilizing driveway crossings of the trail is going much slower than this, and therefore has adequate time and space to yield right of way. I expect many trail users will expect this (as is the norm with many large trail systems), and could create an unsafe condition of implemented contrary to. Additionally, demanding cyclists stop and accelerate back up to speed frequently to yield at every drive along a stretch of trail greatly diminishes the enjoyment of the experience (which is the whole purpose of the trail)..

> Best regards, and greatly appreciate your work in support of providing access to enjoy our beautiful outdoors!!

- > > Best,
- > Eric
- / LIII
- >

>

- >
- > Sincerely,
- >
- > Eric Roe
- > 5430 SW California Ave
- > Seattle, WA 98136
- > 8082538570

From: Lindsey Ozbolt

Sent: Wednesday, January 25, 2017 9:49 AM

**To:** 'gerrya101p228@comcast.net'

**Subject:** RE: Please Approve the Permit for Segment 2B of the ELST

Dear Gerald,

Thank you for contacting the City of Sammamish regarding the current Shoreline Substantial Development Permit Application for East Lake Sammamish Trail Segment 2B (SSDP2016-00415).

Your comments have been received and will be included in the project record. At the close of the comment period, all comments will be compiled and provided to King County for review and response. You will be included in future notices the City issues for this proposal.

Regards,

Lindsey Ozbolt
Associate Planner | City of Sammamish | Department of Community Development 425.295.0527

----Original Message-----

From: Gerald Price [mailto:gerrya101p228@comcast.net]

Sent: Monday, January 23, 2017 10:42 PM To: Lindsey Ozbolt <LOzbolt@sammamish.us>

Subject: Please Approve the Permit for Segment 2B of the ELST

Dear

Dear city of Sammamish,

I ride on the completed East Lake Sammamish trial several times a month. At 80 years of age it provides me with a way to stay in shape near my home in Sammamish and along a very scenic trail. This trail is to important to not complete for the enjoyment of all the users of all ages.

Please do not stop the completion of the trail for a few home owners at the expense of hundreds if not thousands of trail users.

Sincerely, Gerald Price

Gerald Price 101 228th Ave SE Sammamish, WA 98074 425-392-7855

From: Ionut C Gradinaru <ionut@live.com>
Sent: Monday, January 23, 2017 1:34 PM

To: Donahue, Kelly; Lindsey Ozbolt; Auld, Gina; Jenny Bailey; Priya Singh; Samantha DeMars-

Hanson; rreyes@prrbiz.com

**Subject:** Re: Please Approve the Permit for Segment 2B of the ELST

Thanks for the fast response! Ionut

Sent from Outlook

From: Donahue, Kelly < Kelly. Donahue@kingcounty.gov>

Sent: Monday, January 23, 2017 12:15 PM

To: ionut@live.com; Lindsey Ozbolt; Auld, Gina; Jenny Bailey; Priya Singh; Samantha DeMars-Hanson;

rreyes@prrbiz.com

Subject: FW: Please Approve the Permit for Segment 2B of the ELST

Thank you for your email. I am forwarding your email to the city of Sammamish planner assigned to the project, Lindsey Ozbolt, so that it will be included in the comment record for the Substantial Shoreline Development Permit comment period for the ELST South Sammamish B Segment.

----Original Message-----

From: Ionut Gradinaru [mailto:ionut@live.com] Sent: Monday, January 23, 2017 12:04 PM

To: Donahue, Kelly

Subject: Please Approve the Permit for Segment 2B of the ELST

Dear

Dear city of Sammamish,

I'm writing to express my support for completing the ELST and approving permit SSDP2016-00415.

Please approve the trail permit, as submitted, so that users of all ages and abilities can safely use the trail. A trail built to national standards (AASHTO), that is 12 ft, plus 2 ft gravel shoulders, will allow for safe use by a variety of different users, including people who walk and bike.

As proposed in the permit, priority at trail crossings should be given to the trail and trail users. Consistent crossing priority is intuitive and safe for users of both the trail and the driveways and roads that cross the trail.

When complete, the trail will be an even greater community amenity, and provide a safe option for people who bike to travel to and through Sammamish. Please complete the trail.

I'm using this trail with my family to go from Marymoor to Issaquah, or from Sammamish Lake State Park to Marymoor and it would be a world of difference to have the whole trail completed.

Sincerely, lonut

Ionut Gradinaru 22119 NE 13Th PI Sammamish, WA 98074 425 283 6249

From: Lindsey Ozbolt

Sent: Monday, January 23, 2017 1:03 PM

**To:** 'jasonb@voicebox.com'

**Subject:** RE: Please Approve the Permit for Segment 2B of the ELST

Dear Jason,

Thank you for contacting the City of Sammamish regarding the current Shoreline Substantial Development Permit Application for East Lake Sammamish Trail Segment 2B (SSDP2016-00415).

Your comments have been received and will be included in the project record. At the close of the comment period, all comments will be compiled and provided to King County for review and response. You will be included in future notices the City issues for this proposal.

Regards,

Lindsey Ozbolt
Associate Planner | City of Sammamish | Department of Community Development 425.295.0527

----Original Message-----

From: Jason Black [mailto:jasonb@voicebox.com] Sent: Monday, January 23, 2017 12:19 PM To: Lindsey Ozbolt <LOzbolt@sammamish.us>

Subject: Please Approve the Permit for Segment 2B of the ELST

Dear

Dear city of Sammamish,

I'm writing to express my support for completing the ELST and approving permit SSDP2016-00415.

This trail extension will provide a much-needed, paved and SAFE route between Redmond and Issaquah, alleviating vehicle traffic along East Lake Sammamish parkway.

The recent trail improvements southward from Marymoor park are much welcome. However, the packed gravel surface from there onward is much less conducive to bike commuting, as it is less comfortable to ride, slower, and imposes more wear on bicycles. Completing trail paving all the way to Issaquah will make this a much more appealing commute option than driving.

Please approve the work to complete this important trail segment.

Jason Black, Redmond

Jason Black

16638 NE 48th Ct Redmond, WA 98052 425-558-9656

From: Lindsey Ozbolt

Sent: Wednesday, January 25, 2017 9:03 AM

**To:** 'jdecuir@uw.edu'

**Subject:** RE: Please Approve the Permit for Segment 2B of the ELST

Dear Joseph,

Thank you for contacting the City of Sammamish regarding the current Shoreline Substantial Development Permit Application for East Lake Sammamish Trail Segment 2B (SSDP2016-00415).

Your comments have been received and will be included in the project record. At the close of the comment period, all comments will be compiled and provided to King County for review and response. You will be included in future notices the City issues for this proposal.

Regards,

Lindsey Ozbolt
Associate Planner | City of Sammamish | Department of Community Development 425.295.0527

----Original Message-----

From: Joseph Decuir [mailto:jdecuir@uw.edu] Sent: Monday, January 23, 2017 1:51 PM To: Lindsey Ozbolt <LOzbolt@sammamish.us>

Subject: Please Approve the Permit for Segment 2B of the ELST

Dear

Dear city of Sammamish,

I live in Issaquah, your neighboring city.

I am also active in the Issaquah Citizen Corp. Every year, I help train people from the Sammamish Citizen Corp in CERT skills.

I'm writing to express my support for completing the ELST and approving permit SSDP2016-00415.

I have cycled and walked on this trail repeatedly. When done, it will be part of my commute to UW Bothell, where I teach engineering.

Please approve the trail permit, as submitted, so that users of all ages and abilities can safely use the trail.

As proposed in the permit, priority at trail crossings should be given to the trail and trail users.

When complete, the trail will be an even greater community amenity, and provide a safe option for people who bike to travel to and through Sammamish. Please complete the trail.

thanks.

Joseph Decuir 18814 SE 42nd St Issaquah, WA 98027 425-985-1562

# RE: Please Approve the Permit for Segment 2B of the ELST

# Julie P. B. Fuerstenberg <julie@fhaus5.net>

Mon 1/23/2017 9:55 AM

To:Lindsey Ozbolt <LOzbolt@sammamish.us>;

Thanks very much!

----Original Message----

From: Lindsey Ozbolt [mailto:LOzbolt@sammamish.us]

Sent: Monday, January 23, 2017 9:02 AM

To: julie@fhaus5.net

Subject: RE: Please Approve the Permit for Segment 2B of the ELST

Dear Julie,

Thank you for contacting the City of Sammamish regarding the current Shoreline Substantial Development Permit Application for East Lake Sammamish Trail Segment 2B (SSDP2016-00415).

Your comments have been received and will be included in the project record. At the close of the comment period, all comments will be compiled and provided to King County for review and response. You will be included in future notices the City issues for this proposal.

Regards,

Lindsey Ozbolt Associate Planner | City of Sammamish | Department of Community Development 425.295.0527

----Original Message----

From: Julie Fuerstenberg [mailto:julie@fhaus5.net]

Sent: Saturday, January 21, 2017 9:19 AM

To: Lindsey Ozbolt <LOzbolt@sammamish.us>

Subject: Please Approve the Permit for Segment 2B of the ELST

Dear

Dear city of Sammamish,

I'm writing to express my support for completing the ELST and approving permit SSDP2016-00415.

Please approve the permit, as submitted.

It is such a wonderful asset to our community and makes a safe place for entire families and pets to enjoy! In the long term it will be an even more treasured asset I imagine and is a safe place for bike commuters and pedestrians as well, as opposed to biking or walking along East Lake Sammamish Parkway.

Please approve the permit, as proposed, with expediency.

Sincerely, Julie P.B. Fuerstenberg

Julie Fuerstenberg 1819 203rd Ave SE Sammamish, WA 98075 4255031359

# RE: 60% Lake Sammamish Trail Plan

# **Lindsey Ozbolt**

Mon 1/23/2017 11:42 AM

To:jill, jill hendel, hendel <jillanddr@yahoo.com>;

Dear Jill and Douglas,

Thank you for contacting the City of Sammamish regarding the current Shoreline Substantial Development Permit Application for East Lake Sammamish Trail Segment 2B (SSDP2016-00415).

Your comments have been received and will be included in the project record. At the close of the comment period, all comments will be compiled and provided to King County for review and response. You will be included in future notices the City issues for this proposal.

Regards,

Lindsey Ozbolt
Associate Planner | City of Sammamish | Department of Community Development
425 295 0527

----Original Message----

From: jill, jill hendel, hendel [mailto:jillanddr@yahoo.com]

Sent: Monday, January 23, 2017 10:30 AM To: Lindsey Ozbolt <LOzbolt@sammamish.us> Subject: 60% Lake Sammamish Trail Plan

To: Lindsey Ozbolt,

I am writing today to express my concerns over some of the elements proposed in the 60% plans recently released for public comment, regarding the East Lake Sammamish Master Plan Trail South Sammamish Segment B. I am an adjacent homeowner in an area designated by stake #427 on the Master Plan. The overall impact of this proposal, if implemented as currently designed, will not have a significant impact on my property or lifestyle. In fact, I use the trail almost daily for exercise.

My concern lies more in two issues. Does the design as proposed, serve any real purpose, as related to moving the trail to the west, removal of several trees, creating a dispersion area and placement of fill? Or, is this just an exercise by King County to exert their will, and spend needless dollars to continue their assault on property rights, and appease trail proponents?

Let me state again, I am not opposed to the trail, nor to the great majority of the designs on the proposal, which I see and walk by daily. I applaud the efforts to improve fish habitat to Zacuse Creek (3 homes south of me), and others.

My specific concerns with the 60% plan are three:

1. I would ask that somebody justify the need for the Dispersion Areas shown on Diagram AL30, in which my property lies. Wetland Area 26A

is directly adjacent, and could easily be utilized by simply grading the trail with an Eastern slope. This would completely eliminate the

need for the Dispersion area, saving tens of thousands of taxpayer dollars in installation and maintenance. This Dispersion Area, and the fill

area just south of it, serve no discernable purpose, other than to eliminate a basketball hoop, eliminate parking and turn around areas, cause

removal of two small memorial gardens, and aggravate property owners. Maybe that is the intention.

2. My second concern is the removal of dozens of trees called for in the plans, that will do nothing to open up the view of the trail in this

particular section. What it will allow is better views into the houses, garages and driveways of the neighborhood. Trees also act as an effec-

tive 'Dispersion Device'. I noticed while walking the south end of the northern section of the trail (north of Inglewood Hill), that several proper-

ties seem to have been spared some of this unnecessary intervention and was left to wonder how this consideration was achieved.

3. Other than the needless creation of a Dispersion Area and the purposeless removal of several trees, my third concern is the fencing specified

on the Plan and Profile Diagram AL30. The area of great concern to me is west of survey stake #426, almost directly behind my home. The

fencing specifics show a split rail fence all along the eastern side of the trail, a split rail segment east of Wetland 26B (2 lots south of me), and

a chain link fence beginning in the middle of my area where the Dispersion Area is proposed to start. As I read the plans, no fence is shown

approximately 75 feet between the end of the split rail south and the start of the chain link fence. If I am reading the plan incorrectly, I apolo-

gize, but If the plan is incomplete in this instance, it needs to be addressed. If the County's intention is to have an open pathway from the trail

to my yard, that is going to create a real issue for me and all of my neighbors.

My late father used to tell me, "if you don't vote, you can't complain about the results". This letter, my first ever to any government official, is me exercising my vote on the 60% plan as proposed. I just received the 'propaganda' mailing from King County touting all of the wonderful facets of the trail, and it's positive impacts for trail users. I agree with most of those points. That mailing was from King County Parks "Your Big Backyard'.

My issue is that King County wants to take some of my small back yard, to increase their back yard, when doing so is unnecessary, and serves no substantive purpose.

Sincerely, Douglas R. and Jill Hendel 227 E Lk Sammamish Shore Lane NE Sammamish, WA 98074

From: Lindsey Ozbolt

Sent: Wednesday, January 25, 2017 9:48 AM

**To:** 'Juliehigh@live.com'

**Subject:** RE: Please Approve the Permit for Segment 2B of the ELST

Dear Lindsey,

Thank you for contacting the City of Sammamish regarding the current Shoreline Substantial Development Permit Application for East Lake Sammamish Trail Segment 2B (SSDP2016-00415).

Your comments have been received and will be included in the project record. At the close of the comment period, all comments will be compiled and provided to King County for review and response. You will be included in future notices the City issues for this proposal.

Regards,

Lindsey Ozbolt
Associate Planner | City of Sammamish | Department of Community Development 425.295.0527

----Original Message-----

From: Julie High [mailto:Juliehigh@live.com] Sent: Monday, January 23, 2017 8:15 PM To: Lindsey Ozbolt <LOzbolt@sammamish.us>

Subject: Please Approve the Permit for Segment 2B of the ELST

Dear

Dear city of Sammamish,

I love the Lake Sammamish trail! What an excellent route along a scenic route that is challenging but not exhausting. The only peril is competing against so much traffic. Will you please complete the missing segment? Thanks so much in advance!

I'm writing to express my support for completing the ELST and approving permit SSDP2016-00415.

Please approve the trail permit, as submitted, so that users of all ages and abilities can safely use the trail. A trail built to national standards (AASHTO), that is 12 ft, plus 2 ft gravel shoulders, will allow for safe use by a variety of different users, including people who walk and bike.

As proposed in the permit, priority at trail crossings should be given to the trail and trail users. Consistent crossing priority is intuitive and safe for users of both the trail and the driveways and roads that cross the trail.

When complete, the trail will be an even greater community amenity, and provide a safe option for people who bike to travel to and through Sammamish. Please complete the trail.

Sincerely,

Julie High 11638 SE 46th St Bellevue, WA 98006 2539518483 From: Lindsey Ozbolt

To: "Jennie Johnson"

**Subject:** RE: South Segment B comments

**Date:** Wednesday, January 25, 2017 9:39:41 AM

Dear Justin and Jennie,

Thank you for contacting the City of Sammamish regarding the current Shoreline Substantial Development Permit Application for East Lake Sammamish Trail Segment 2B (SSDP2016-00415).

Your comments have been received and will be included in the project record. At the close of the comment period, all comments will be compiled and provided to King County for review and response. You will be included in future notices the City issues for this proposal.

Regards,

#### Lindsey Ozbolt

Associate Planner | City of Sammamish | Department of Community Development 425.295.0527

**From:** Jennie Johnson [mailto:jenniealita@hotmail.com]

**Sent:** Monday, January 23, 2017 5:13 PM **To:** Lindsey Ozbolt <LOzbolt@sammamish.us>

Cc: Justin Johnson < justinj@wapartners.com>; Ray Castor < racastor@hotmail.com>

**Subject:** South Segment B comments

Hi Lindsey!

Attached are our comments/questions for the Lake Sammamish trail 60% design plan.

Let us know you got these and if you have any questions!

Justin and Jennie Johnson 897 E Lake Sammamish Pkwy NE (house in progress of construction) 206-940-5063

Jennie Johnson

## 60% South segment B Lake Sammamish trail plan questions and comments

Given by, Justin and Jennie Johnson 897 E Lake Sammamish Pkwy NE (cell:206-940-5063 email: jenniealita@hotmail.com Property between: 450 and 451

(current empty lot with permits to build a family home beginning early 2017)

#### • Drainage (High Priority)

- a. We have just gone through rigorous permitting for the new construction of our home we are extremely aware of the designated wetland areas surrounding our property. I have lived on this property my whole life (next door) and know drainage was a HUGE issue during installation of the existing trail. How will drainage be handled properly for our property to eliminate ANY additional wetness and create proper drainage?
- Page AL35 reference to stairs #72 and #72A
  - a. Request our own stairway to access our home. These stairs can share the same landing as #72 but should run north for proper access to our home (much like the staircase #73)
  - b. There is currently electric powered lights along existing staircase #72 and #72A. This electricity should be maintained over the course of construction and be restored following construction. This is a safety issue as the pathway would not be visible in the dark.
  - c. The current design for new staircase #72 and #72A does not make sense in relation to the steep grade of the hillside. We (along with our neighbor who shares the access Ray Castor) request to review this design with a representative or architect.
- Page AL35, STA 450-451 reference parking plan
  - a. There is no driveway or additional parking for the Ray Castor's property and our own except for this area. Request a "Property Owners Only" and/or "No Trail Access, Violators Will Be Towed" signage in the parking lot.
  - b. What is the parking plan for Ray Castors home and our own during construction?
  - c. There is NOT ample lighting for safety at this time for the parking lot.

    Request an additional light on the street lamp that shines into the driveway.
  - d. Our 3 small children catch the bus at this driveway for school, will there be access up to the parking lot during construction? Note: we can work with the school district if needed to adjust their pickup location during construction if needed. Would appreciate a plan prior to the start of construction?

#### Power Pole location

- a. There is currently a power pole near staircase #72A. This power pole is currently inside of the "CG" line. It services power to 3 (soon to be 4) houses. Will the power pole be moved and if so the owners of those homes would like to be involved in the new placement?
- b. Is running the powerlines underground an option?

From: Lindsey Ozbolt

**Sent:** Monday, January 23, 2017 12:49 PM

**To:** 'midnitespirit65@gmail.com'

**Subject:** RE: Please Approve the Permit for Segment 2B of the ELST

Dear Jackie,

Thank you for contacting the City of Sammamish regarding the current Shoreline Substantial Development Permit Application for East Lake Sammamish Trail Segment 2B (SSDP2016-00415).

Your comments have been received and will be included in the project record. At the close of the comment period, all comments will be compiled and provided to King County for review and response. You will be included in future notices the City issues for this proposal.

Regards,

Lindsey Ozbolt
Associate Planner | City of Sammamish | Department of Community Development 425.295.0527

----Original Message-----

From: Jackie Klakken [mailto:midnitespirit65@gmail.com]

Sent: Monday, January 23, 2017 12:10 PM To: Lindsey Ozbolt <LOzbolt@sammamish.us>

Subject: Please Approve the Permit for Segment 2B of the ELST

Dear

Dear city of Sammamish,

I'm writing to express my support for completing the ELST and approving permit SSDP2016-00415. I have never ridden on this trail and would love to experience it after its complete and safe!!

Please approve the permit, as submitted.

Approval of the permit will advance completion of the 44 mile regional trail system between Seattle and the foothills of the Cascades. The trail, as proposed in the permit, will provide a safe walking and biking route through Sammamish. Please support the proposed trail widths, which reflect industry standards (AASHTO).

A 12ft trail with 2ft shoulders will create a safe trail with space for the various different uses of the trail... from running to riding a bike. Please approve the permit with the trail widths as proposed.

Ensuring crossing priority for the trail is an important safety issue. Giving priority to the trail when roads and driveways cross the path will be intuitive for all users, whether in a vehicle, on foot, or on a bike. The trail alignment, as proposed in the permit, provides sight lines for good approach visibility for people on the trail and people crossing the trail.

Please approve the permit, as proposed, with expediency.

Jackie Klakken PO Box 2404 Auburn, WA 98071 206-371-0063

From: Lindsey Ozbolt

Sent: Wednesday, January 25, 2017 9:47 AM

**To:** 'ka\_deegan@yahoo.com'

**Subject:** RE: Please Approve the Permit for Segment 2B of the ELST

Dear Kathryn,

Thank you for contacting the City of Sammamish regarding the current Shoreline Substantial Development Permit Application for East Lake Sammamish Trail Segment 2B (SSDP2016-00415).

Your comments have been received and will be included in the project record. At the close of the comment period, all comments will be compiled and provided to King County for review and response. You will be included in future notices the City issues for this proposal.

Regards,

Lindsey Ozbolt
Associate Planner | City of Sammamish | Department of Community Development
425,295,0527

----Original Message-----

From: Kathryn Deegan [mailto:ka\_deegan@yahoo.com]

Sent: Monday, January 23, 2017 5:42 PM To: Lindsey Ozbolt <LOzbolt@sammamish.us>

Subject: Please Approve the Permit for Segment 2B of the ELST

Dear

Dear city of Sammamish,

I'm writing to express my support for completing the ELST and approving permit SSDP2016-00415.

Please approve the trail permit, as submitted, so that users of all ages and abilities can safely use the trail. A trail built to national standards (AASHTO), that is 12 ft, plus 2 ft gravel shoulders, will allow for safe use by a variety of different users, including people who walk and bike.

As proposed in the permit, priority at trail crossings should be given to the trail and trail users. Consistent crossing priority is intuitive and safe for users of both the trail and the driveways and roads that cross the trail.

Our area already suffers from poor non-automobile transportation options. It's imperative that we complete projects such as this trail that provide additional ways to navigate our increasingly congested area. Please complete the trail.

Sincerely,

Kathryn Deegan 511 7th Avene #306 Kirkland, WA 98033 4344854234



To the City of Sammamish,

I am stunned and very troubled by the 60% plan proposal for the East Lake Sammamish Trail as shown in the documents produced by Parametrix for King County. King County is being tyrannical to the homeowners who live along the railbed, many who have be told by the Federal Claims court judge on Aug. 5, 2012 that the railroad had a surface easement over their land and therefore that is all that was given to the Land Conservancy and consequently King County. In some areas the railroad didn't even have an easement. There we no legal claim to the land over which the tracks were laid.

As I have walked the trail in my area, I noticed that my 76 year old neighbor will lose over 70 percent of her landscaping shrubs and trees near the trail because there is a wetland on the other side of the trail. And her yard will be taken for a dispersion area. Yet 50 yards south of where the trail crosses Pine Lake Creek, the trail is actrually moved into the wetland and the property owner gets to keep all his landscaping which is considerable. Why is this discrepency happening? I strongly believe that the City of Sammamish should not issue a Shoreline Substantial Development Permit to King County until the response to the issues raised regarding the 60% design can be evaluated in the 90% plan and the public has a chance to review the 90% plan.

Please remember you represent your citizenry. Do not let King County run over your citizens in such a bullying manner.

Thankl You,

Kathy Schroeder 477 East Lake Sammamish Pkwy SE

1/24/17

KLCFSCHROEDER Egmail.com

From: Donahue, Kelly <Kelly.Donahue@kingcounty.gov>

Sent: Monday, January 23, 2017 2:28 PM

To: anne-gigi.chan@outlook.com; Lindsey Ozbolt; Auld, Gina; Jenny Bailey; Priya Singh;

Samantha DeMars-Hanson; rreyes@prrbiz.com

**Subject:** FW: Please Approve the Permit for Segment 2B of the ELST

Thank you for your email. I am forwarding this email to the city of Sammamish planner assigned to the project, Lindsey Ozbolt, so it will be included in the comment record for the Substantial Shoreline Development Permit comment period for the ELST South Sammamish B Segment.

----Original Message-----

From: Anne-Gigi Chan [mailto:anne-gigi.chan@outlook.com]

Sent: Saturday, January 21, 2017 8:25 AM

To: Donahue, Kelly

Subject: Please Approve the Permit for Segment 2B of the ELST

Dear

Dear City of Sammamish,

I'm writing as a resident of the City of Sammamish to express my support for completing the ELST and approving permit SSDP2016-00415.

Please approve the trail permit, as submitted, so that users of all ages and abilities can safely use the trail. A trail built to national standards (AASHTO), that is 12 ft, plus 2 ft gravel shoulders, will allow for safe use by a variety of different users, including people who walk and bike.

As proposed in the permit, priority at trail crossings should be given to the trail and trail users. Consistent crossing priority is intuitive and safe for users of both the trail and the driveways and roads that cross the trail.

When complete, the trail will be an even greater community amenity, and provide a safe option for people who bike to travel to and through Sammamish. Please complete the trail and make my city an even a better place to live in.

Sincerely,

Anne-Gigi Chan 2904 222nd Pl SE Sammamish, WA 98075 425-281-2663

From: Donahue, Kelly <Kelly.Donahue@kingcounty.gov>

Sent: Monday, January 23, 2017 1:52 PM

To: Andy.loats@gmail.com; Lindsey Ozbolt; Auld, Gina; Jenny Bailey; Priya Singh; Samantha

DeMars-Hanson; rreyes@prrbiz.com

**Subject:** FW: Please Approve the Permit for Segment 2B of the ELST

Thank you for your email. I am forwarding your email to the city of Sammamish planner assigned to the project, Lindsey Ozbolt, to be included in the comment record for the Substantial Shoreline Development Permit comment period for the ELST South Sammamish B Segment.

----Original Message-----

From: Andrew Loats [mailto:Andy.loats@gmail.com]

Sent: Saturday, January 21, 2017 6:23 AM

To: Donahue, Kelly

Subject: Please Approve the Permit for Segment 2B of the ELST

Dear

Dear city of Sammamish,

I'm writing to express my support for completing the ELST and approving permit SSDP2016-00415.

This trail provides a crucial link between Redmond and issaquah creating the backbone for our growing community. There's nothing else like it.

Please approve the permit, as submitted.

Approval of the permit will advance completion of the 44 mile regional trail system between Seattle and the foothills of the Cascades. The trail, as proposed in the permit, will provide a safe walking and biking route through Sammamish. Please support the proposed trail widths, which reflect industry standards (AASHTO).

A 12ft trail with 2ft shoulders will create a safe trail with space for the various different uses of the trail... from running to riding a bike. Please approve the permit with the trail widths as proposed.

Ensuring crossing priority for the trail is an important safety issue. Giving priority to the trail when roads and driveways cross the path will be intuitive for all users, whether in a vehicle, on foot, or on a bike. The trail alignment, as proposed in the permit, provides sight lines for good approach visibility for people on the trail and people crossing the trail.

Please approve the permit, as proposed, with expediency.

Andrew Loats 1008 244th Court SE Sammamish, WA 98075 4252815845

From: Donahue, Kelly <Kelly.Donahue@kingcounty.gov>

**Sent:** Monday, January 23, 2017 12:23 PM

To: andy.steinmetz@comcast.net; Lindsey Ozbolt; Auld, Gina; Jenny Bailey; Priya Singh;

Samantha DeMars-Hanson; rreyes@prrbiz.com

**Subject:** FW: Please Approve the Permit for Segment 2B of the ELST

Thank you for your email. I am forwarding your email to the city of Sammamish planner assigned to the project, Lindsey Ozbolt, so that it will be included in the comment record for the Substantial Shoreline Development Permit comment period for the ELST South Sammamish B Segment.

----Original Message-----

From: Andy Steinmetz [mailto:andy.steinmetz@comcast.net]

Sent: Sunday, January 22, 2017 6:42 PM

To: Donahue, Kelly

Subject: Please Approve the Permit for Segment 2B of the ELST

Dear

Dear city of Sammamish,

I'm writing to express my support for completing the ELST and approving permit SSDP2016-00415.

Please approve the permit, as submitted.

My family of four is using the trail for bike rides and even for commuting in the summer. The completion of the trail to meet standards would greatly improve our experience and safety.

Please approve the permit, as proposed, with expediency.

Sincerely,

Andy Steinmetzz

Andy Steinmetz 2239 224th Place NE Sammamish, WA 98074 425-898-8652

From: Donahue, Kelly <Kelly.Donahue@kingcounty.gov>

Sent: Monday, January 23, 2017 3:09 PM

To: Alexa.volwiler@gmail.com; Lindsey Ozbolt; Auld, Gina; Jenny Bailey; Priya Singh;

Samantha DeMars-Hanson; rreyes@prrbiz.com

**Subject:** FW: Please Approve the Permit for Segment 2B of the ELST

Thank you for your email. I am forwarding this email to the city of Sammamish planner assigned to the project, Lindsey Ozbolt, so it will be included in the comment record for the Substantial Shoreline Development Permit comment period for the ELST South Sammamish B Segment.

----Original Message-----

From: Alexa Volwiler [mailto:Alexa.volwiler@gmail.com]

Sent: Saturday, January 21, 2017 9:56 AM

To: Donahue, Kelly

Subject: Please Approve the Permit for Segment 2B of the ELST

Dear

Dear city of Sammamish,

I'm writing to express my support for completing the ELST and approving permit SSDP2016-00415.

Please approve the permit, as submitted.

Approval of the permit will advance completion of the 44 mile regional trail system between Seattle and the foothills of the Cascades. The trail, as proposed in the permit, will provide a safe walking and biking route through Sammamish. Please support the proposed trail widths, which reflect industry standards (AASHTO).

A 12ft trail with 2ft shoulders will create a safe trail with space for the various different uses of the trail... from running to riding a bike. Please approve the permit with the trail widths as proposed.

Ensuring crossing priority for the trail is an important safety issue. Giving priority to the trail when roads and driveways cross the path will be intuitive for all users, whether in a vehicle, on foot, or on a bike. The trail alignment, as proposed in the permit, provides sight lines for good approach visibility for people on the trail and people crossing the trail.

Please approve the permit, as proposed, with expediency.

Alexa Volwiler 11434 176th PL NE Redmond, WA 98052 3603030526

From: Donahue, Kelly <Kelly.Donahue@kingcounty.gov>

**Sent:** Monday, January 23, 2017 2:11 PM

To: Bike@fruitfly.info; Lindsey Ozbolt; Auld, Gina; Jenny Bailey; Priya Singh; Samantha

DeMars-Hanson; rreyes@prrbiz.com

**Subject:** FW: Please Approve the Permit for Segment 2B of the ELST

Thank you for your email. I am forwarding this email to the city of Sammamish planner assigned to the project, Lindsey Ozbolt, so it will be included in the comment record for the Substantial Shoreline Development Permit comment period for the ELST South Sammamish B Segment.

----Original Message-----

From: Aaron Weller [mailto:Bike@fruitfly.info] Sent: Saturday, January 21, 2017 7:34 AM

To: Donahue, Kelly

Subject: Please Approve the Permit for Segment 2B of the ELST

Dear

Dear city of Sammamish,

I'm writing to express my support for completing the ELST and approving permit SSDP2016-00415. It's a trail that I enjoy biking and which provides recreational options for local residents in a car free environment. The route around lake Sammamish is relatively flat and suitable for people who don't bike very much - or introducing my kids to the sport.

Please approve the trail permit, as submitted, so that users of all ages and abilities can safely use the trail. A trail built to national standards (AASHTO), that is 12 ft, plus 2 ft gravel shoulders, will allow for safe use by a variety of different users, including people who walk and bike.

As proposed in the permit, priority at trail crossings should be given to the trail and trail users. Consistent crossing priority would be intuitive and safe for users of both the trail and the driveways and roads that cross the trail.

When complete, the trail will be an even greater community amenity, and provide a safe option for people who bike to travel to and through Sammamish. Please complete the trail.

Sincerely,

Aaron Weller 177th place NE Redmond, WA 98052 2063318534

From: Donahue, Kelly <Kelly.Donahue@kingcounty.gov>

Sent: Monday, January 23, 2017 2:13 PM

To: bill@fhaus5.net; Lindsey Ozbolt; Auld, Gina; Jenny Bailey; Priya Singh; Samantha

DeMars-Hanson; rreyes@prrbiz.com

**Subject:** FW: Please Approve the Permit for Segment 2B of the ELST

Thank you for your email. I am forwarding this email to the city of Sammamish planner assigned to the project, Lindsey Ozbolt, so it will be included in the comment record for the Substantial Shoreline Development Permit comment period for the ELST South Sammamish B Segment.

----Original Message-----

From: Bill Fuerstenberg [mailto:bill@fhaus5.net] Sent: Saturday, January 21, 2017 7:45 AM

To: Donahue, Kelly

Subject: Please Approve the Permit for Segment 2B of the ELST

Dear

Dear city of Sammamish,

I'm writing to express my support for completing the ELST and approving permit SSDP2016-00415. Please support the proposed trail widths, which reflect industry standards (AASHTO).

I have lived in Sammamish since 1995 with my wife raising our 3 kids. I wish this would have been finished sooner but better late than never! I bike commute to work full time to Microsoft using the trail and run the trail on weekends.

Please approve the permit, as submitted. The completed portions are the safest and most enjoyable trails I've ever ridden on -- and I've ridden almost every possibly trail around here including Sammamish River and Burke Gilman (since UW days).

I believe the home owners on the trail are being selfish and the fact is this is a Right of Way. That was clear in any property documents. Homeowners claim concerns of environmental impact or disturbing their RoW encroaching/non-permitted modifications; these do not seem genuine to me seeing first hand the lawns and chemicals, all the trees cut down for the buildings, firepits, docks, etc. This will only IMPROVE the situation in every way.

In my opinion, this would be an EPIC FAIL of any urban planning or government planning to compromise on this little section of trail for a few special interests. This is a LONG TERM investment for everyone to enjoy for generations to come.

A 12ft trail with 2ft shoulders will create a safe trail with space for the various different uses... from people running to people riding a bike. Please approve the permit, including the proposed width of the trail.

Ensuring crossing priority for the trail is an important safety issue. Giving priority to the trail when roads and driveways cross the path will be intuitive for all users. The trail alignment, as proposed in the permit, provides sight lines for good visibility for people on the trail and people crossing the trail at trail intersections.

Please approve the permit, as proposed, with expediency.

# Sincerely,

Bill Fuerstenberg
Sammamish Resident since '95 and Trail User since it opened - Let's get this done so everyone can enjoy safely!
bill@fhaus5.net

Bill Fuerstenberg 1819 203rd Ave SE Sammamish, WA 98075 4255031358

From: Donahue, Kelly <Kelly.Donahue@kingcounty.gov>

Sent: Monday, January 23, 2017 5:40 PM

To: Betsy MacInnes; Lindsey Ozbolt; Auld, Gina; Jenny Bailey; Priya Singh; Samantha

DeMars-Hanson; rreyes@prrbiz.com

**Subject:** FW: Please Approve the Permit for Segment 2B of the ELST

Thank you for your email. I am forwarding this email to the city of Sammamish planner assigned to the project, Lindsey Ozbolt, so it will be included in the comment record for the Substantial Shoreline Development Permit comment period for the ELST South Sammamish B Segment.

----Original Message-----

From: Betsy MacInnes [mailto:Betsymacinnes@comcast.net]

Sent: Saturday, January 21, 2017 6:21 PM

To: Donahue, Kelly

Subject: Please Approve the Permit for Segment 2B of the ELST

Dear

Dear city of Sammamish,

I'm writing to express my support for completing the ELST and approving permit SSDP2016-00415.

Please approve the permit, as submitted.

I rode the trail (from Issaquah to Bothell) several times this fall. It is a beautiful asset for our community and should be completed as quickly as possible. As it becomes more known, I believe this trail can bring \$\$ to our communities. I look forward to the day I can make safe loops around our Seattle and eastside area on my bike. It is time to stop all the delays and complete the trail.

Approval of the permit will advance completion of the 44 mile regional trail system between Seattle and the foothills of the Cascades. The trail, as proposed in the permit, will provide a safe walking and biking route through Sammamish. Please support the proposed trail widths, which reflect industry standards (AASHTO).

A 12ft trail with 2ft shoulders will create a safe trail with space for the various different uses of the trail... from running to riding a bike. Please approve the permit with the trail widths as proposed.

Ensuring crossing priority for the trail is an important safety issue. Giving priority to the trail when roads and driveways cross the path will be intuitive for all users, whether in a vehicle, on foot, or on a bike. The trail alignment, as proposed in the permit, provides sight lines for good approach visibility for people on the trail and people crossing the trail.

Please approve the permit, as proposed, with expediency.

Betsy MacInnes 4220 - 243rd Place SE Issaquah, WA 98029 4253912363

From: Donahue, Kelly <Kelly.Donahue@kingcounty.gov>

Sent: Monday, January 23, 2017 5:42 PM

**To:** brianreed528@gmail.com; Lindsey Ozbolt; Auld, Gina; Jenny Bailey; Priya Singh;

Samantha DeMars-Hanson; rreyes@prrbiz.com

**Subject:** FW: Please Approve the Permit for Segment 2B of the ELST

Thank you for your email. I am forwarding this email to the city of Sammamish planner assigned to the project, Lindsey Ozbolt, so it will be included in the comment record for the Substantial Shoreline Development Permit comment period for the ELST South Sammamish B Segment.

----Original Message-----

From: BRIAN REED [mailto:brianreed528@gmail.com]

Sent: Saturday, January 21, 2017 7:15 PM

To: Donahue, Kelly

Subject: Please Approve the Permit for Segment 2B of the ELST

Dear

Dear city of Sammamish,

I'm writing to express my support for completing the ELST and approving permit SSDP2016-00415.

As for the dissenters along the former railway, how about instead of a trail for families and other non-threatening fitness enthusiasts, we get the former freight trains running again. Show some perspective and get over yourselves, promote community and not selfishness. Lake Sammamish and its perimeter is not owned by you, you only own the land to the end of your driveway.

Sincerely, Brian from Redmond.

BRIAN REED 5501 161ST PL NE REDMOND, WA 98052 4258833134

From: Donahue, Kelly <Kelly.Donahue@kingcounty.gov>

**Sent:** Monday, January 23, 2017 1:32 PM

To: Britinizer@comcast.net; Lindsey Ozbolt; Auld, Gina; Priya Singh; Jenny Bailey;

rreyes@prrbiz.com; Samantha DeMars-Hanson

**Subject:** FW: Please Approve the Permit for Segment 2B of the ELST

Thank you for your email. I am forwarding your email to the city of Sammamish planner assigned to the project, Lindsey Ozbolt, so that it will be included in the comment record for the Substantial Shoreline Development Permit comment period for the ELST South Sammamish B Segment.

----Original Message-----

From: Brita Rood [mailto:Britinizer@comcast.net]

Sent: Sunday, January 22, 2017 3:14 PM

To: Donahue, Kelly

Subject: Please Approve the Permit for Segment 2B of the ELST

Dear

Dear city of Sammamish,

I'm writing to express my support for completing the ELST and approving permit SSDP2016-00415.

Please approve the trail permit, as submitted, so that users of all ages and abilities can safely use the trail. A trail built to national standards (AASHTO), that is 12 ft, plus 2 ft gravel shoulders, will allow for safe use by a variety of different users, including people who walk and bike.

As proposed in the permit, priority at trail crossings should be given to the trail and trail users. Consistent crossing priority is intuitive and safe for users of both the trail and the driveways and roads that cross the trail.

When complete, the trail will be an even greater community amenity, and provide a safe option for people who bike to travel to and through Sammamish. Please complete the trail.

This is a wonderful trail for riding. It would be so nice to have the option of using this trail all the way around the lake. I have used parts of the trail for s few years riding with the cascade bicycle club. It would be an added benefit for folks that live in the area as well.

Sincerely,

Brita Rood 18209 se 246th st Covington, WA 98042 2067197309

From: Donahue, Kelly <Kelly.Donahue@kingcounty.gov>

**Sent:** Monday, January 23, 2017 5:17 PM

To: cheagle007@gmail.com; Lindsey Ozbolt; Auld, Gina; Jenny Bailey; Priya Singh; Samantha

DeMars-Hanson; rreyes@prrbiz.com

**Subject:** FW: Please Approve the Permit for Segment 2B of the ELST

Thank you for your email. I am forwarding this email to the city of Sammamish planner assigned to the project, Lindsey Ozbolt, so it will be included in the comment record for the Substantial Shoreline Development Permit comment period for the ELST South Sammamish B Segment.

----Original Message-----

From: Christine Heagle [mailto:cheagle007@gmail.com]

Sent: Saturday, January 21, 2017 2:49 PM

To: Donahue, Kelly

Subject: Please Approve the Permit for Segment 2B of the ELST

Dear

Dear city of Sammamish,

I'm writing to express my support for completing the ELST and approving permit SSDP2016-00415.

Please approve the permit, as submitted.

Since moving to Sammamish we have been so happy to have access to such a wonderful, well maintained trail. We look forward to using it more for biking once all the paving has been completed.

Thanks for giving residents of Sammamish this fabulous gift.

**Christine Heagle** 

Christine Heagle 1802 203rd Ave SE Sammamish, WA 98075 2063179089

From: Donahue, Kelly <Kelly.Donahue@kingcounty.gov>

Sent: Monday, January 23, 2017 3:21 PM

To: evernal@gmail.com; Lindsey Ozbolt; Auld, Gina; Jenny Bailey; Samantha DeMars-

Hanson; Priya Singh; rreyes@prrbiz.com

**Subject:** FW: Please Approve the Permit for Segment 2B of the ELST

Thank you for your email. I am forwarding this email to the city of Sammamish planner assigned to the project, Lindsey Ozbolt, so it will be included in the comment record for the Substantial Shoreline Development Permit comment period for the ELST South Sammamish B Segment.

----Original Message-----

From: Chang Kawaguchi [mailto:evernal@gmail.com]

Sent: Saturday, January 21, 2017 12:09 PM

To: Donahue, Kelly

Subject: Please Approve the Permit for Segment 2B of the ELST

Dear

Dear city of Sammamish,

I'm writing to express my support for completing the ELST and approving permit SSDP2016-00415.

Please approve the trail permit, as submitted, so that users of all ages and abilities can safely use the trail. A trail built to national standards (AASHTO), that is 12 ft, plus 2 ft gravel shoulders, will allow for safe use by a variety of different users, including people who walk and bike.

As proposed in the permit, priority at trail crossings should be given to the trail and trail users. Consistent crossing priority is intuitive and safe for users of both the trail and the driveways and roads that cross the trail.

When complete, the trail will be an even greater community amenity, and provide a safe option for people who bike to travel to and through Sammamish. Please complete the trail.

Sincerely,

Chang Kawaguchi

Chang Kawaguchi 9156 162nd PL NE Redmond, WA 98052 4257026398

From: Donahue, Kelly <Kelly.Donahue@kingcounty.gov>

**Sent:** Monday, January 23, 2017 5:55 PM

To: craig@kerwien.com; Lindsey Ozbolt; Auld, Gina; Jenny Bailey; Priya Singh; Samantha

DeMars-Hanson; rreyes@prrbiz.com

**Subject:** FW: Please Approve the Permit for Segment 2B of the ELST

Thank you for your email. I am forwarding this email to the city of Sammamish planner assigned to the project, Lindsey Ozbolt, so it will be included in the comment record for the Substantial Shoreline Development Permit comment period for the ELST South Sammamish B Segment.

----Original Message-----

From: Craig Kerwien [mailto:craig@kerwien.com] Sent: Saturday, January 21, 2017 10:05 PM

To: Donahue, Kelly

Subject: Please Approve the Permit for Segment 2B of the ELST

Dear

Dear City of Sammamish and King County,

I'm writing to express my support for completing the ELST and approving permit SSDP2016-00415.

Please approve the permit, as submitted.

I live directly across the street from the ELST at the northern tip of Issaquah, having recently moved here after 15 great years in Sammamish. I work in Redmond, and plan on commuting the entire length of ELST when it is completed. The trail is far safer than the parkway, particularly at night, where I have had several near collisions with inattentive drivers while riding home at night. I have also had one construction truck purposely come close to me while in motion on the Parkway, just to harass me on the bike. While most drivers are indeed courteous and mindful, the inattentive or harassing drivers are simply not safe.

I already use the northern section of the trail, and have to migrate to the road at the gravel section, as the grit and dirt grime corrode my bike faster than the paved parkway. I'd love to see the remainder of the trail paved, and not sure why this last step is taking so long.

Thanks for listening, hope this permit stage get approved so we can finish off this fantastic trail.

Sincerely,

Craig Kerwien

Craig Kerwien 4256 213th PL SE Issaquah, WA 98029 425-591-9394

From: Donahue, Kelly <Kelly.Donahue@kingcounty.gov>

Sent: Monday, January 23, 2017 1:40 PM

To: Com.liang@gmail.com; Lindsey Ozbolt; Auld, Gina; Jenny Bailey; Priya Singh; Samantha

DeMars-Hanson; rreyes@prrbiz.com

**Subject:** FW: Please Approve the Permit for Segment 2B of the ELST

Thank you for your email. I am forwarding your email to the city of Sammamish planner assigned to the project, Lindsey Ozbolt, so that it will be included in the comment record for the Substantial Shoreline Development Permit comment period for the ELST South Sammamish B Segment.

----Original Message-----

From: Chengkai Liang [mailto:Com.liang@gmail.com]

Sent: Saturday, January 21, 2017 5:32 AM

To: Donahue, Kelly

Subject: Please Approve the Permit for Segment 2B of the ELST

Dear

Dear city of Sammamish,

I'm writing to express my support for completing the ELST and approving permit SSDP2016-00415.

Please approve the permit, as submitted.

Approval of the permit will advance completion of the 44 mile regional trail system between Seattle and the foothills of the Cascades. The trail, as proposed in the permit, will provide a safe walking and biking route through Sammamish. Please support the proposed trail widths, which reflect industry standards (AASHTO).

A 12ft trail with 2ft shoulders will create a safe trail with space for the various different uses... from people running to people riding a bike. Please approve the permit, including the proposed width of the trail.

Ensuring crossing priority for the trail is an important safety issue. Giving priority to the trail when roads and driveways cross the path will be intuitive for all users. The trail alignment, as proposed in the permit, provides sight lines for good visibility for people on the trail and people crossing the trail at trail intersections.

Please approve the permit, as proposed, with expediency.

Sincerely,

Chengkai Liang 1059 10th Ave Ne Issaquah, WA 98029 2067925786

From: Donahue, Kelly <Kelly.Donahue@kingcounty.gov>

Sent: Monday, January 23, 2017 5:37 PM

To: Charity Lovitt; Lindsey Ozbolt; Auld, Gina; Jenny Bailey; Priya Singh; Samantha DeMars-

Hanson; rreyes@prrbiz.com

**Subject:** FW: Please Approve the Permit for Segment 2B of the ELST

Thank you for your email. I am forwarding this email to the city of Sammamish planner assigned to the project, Lindsey Ozbolt, so it will be included in the comment record for the Substantial Shoreline Development Permit comment period for the ELST South Sammamish B Segment.

----Original Message-----

From: Charity Lovitt [mailto:chariteach@gmail.com]

Sent: Saturday, January 21, 2017 4:39 PM

To: Donahue, Kelly

Subject: Please Approve the Permit for Segment 2B of the ELST

Dear

Dear city of Sammamish,

I'm writing to express my support for completing the ELST and approving permit SSDP2016-00415.

A safe trail is important for providing safe reliable forms of alternative transportation in the city. I use trails like this to get to and from work safely, even late at night. Extending the East Lake Sammamish trail will help provide a safe option for travel between Sammamish, and help deal with traffic on the busy roads along the trail.

Please approve the permit, as submitted.

Approval of the permit will advance completion of the 44 mile regional trail system between Seattle and the foothills of the Cascades. The trail, as proposed in the permit, will provide a safe walking and biking route through Sammamish. Please support the proposed trail widths, which reflect industry standards (AASHTO).

A 12ft trail with 2ft shoulders will create a safe trail with space for the various different uses of the trail... from running to riding a bike. Please approve the permit with the trail widths as proposed.

Ensuring crossing priority for the trail is an important safety issue. Giving priority to the trail when roads and driveways cross the path will be intuitive for all users, whether in a vehicle, on foot, or on a bike. The trail alignment, as proposed in the permit, provides sight lines for good approach visibility for people on the trail and people crossing the trail.

Please approve the permit, as proposed, with expediency.

Charity Lovitt 8935 160th Ave NE Redmond, WA 98052 2178981569

From: Donahue, Kelly <Kelly.Donahue@kingcounty.gov>

Sent: Monday, January 23, 2017 5:52 PM

**To:** carrieschwitters@hotmail.com; Lindsey Ozbolt; Auld, Gina; Jenny Bailey; Priya Singh;

rreyes@prrbiz.com; Samantha DeMars-Hanson

**Subject:** FW: Please Approve the Permit for Segment 2B of the ELST

Thank you for your email. I am forwarding this email to the city of Sammamish planner assigned to the project, Lindsey Ozbolt, so it will be included in the comment record for the Substantial Shoreline Development Permit comment period for the ELST South Sammamish B Segment.

----Original Message-----

From: Carrie Schwitters [mailto:carrieschwitters@hotmail.com]

Sent: Saturday, January 21, 2017 9:03 PM

To: Donahue, Kelly

Subject: Please Approve the Permit for Segment 2B of the ELST

Dear

Dear city of Sammamish,

I'm writing to express my support for completing the ELST and approving permit SSDP2016-00415.

Please approve the trail permit, as submitted, so that users of all ages and abilities can safely use the trail. A trail built to national standards (AASHTO), that is 12 ft, plus 2 ft gravel shoulders, will allow for safe use by a variety of different users, including people who walk and bike.

As proposed in the permit, priority at trail crossings should be given to the trail and trail users. Consistent crossing priority is intuitive and safe for users of both the trail and the driveways and roads that cross the trail.

When complete, the trail will be an even greater community amenity, and provide a safe option for people who bike to travel to and through Sammamish. Please complete the trail.

As a bicycle commuter I would greatly appreciate the chance to ride on a paved trail that is separated from cars. The winter bike I use has fenders which collect a build-up of the fine sand and dirt from the trail, causing the tires to stop moving. I then have to find a stick to get rid of the grit in order to continue. Paving the trail would end this difficulty. Since I chose to ride on the shoulder instead of the unpaved trail, I have to cross onto East Lake Sammamish at the traffic circle. This is an incredibly unsafe crossing! Many cars do not stop for bicyclists waiting to cross since cars are simply looking to their left for their chance to enter the circle, not right for bikes or pedestrians trying to cross. In biking to my destination, I am removing one car from the traffic congestion, reducing pollution and staying fit.

Sincerely, Carrie Schwitters

Carrie Schwitters 1783 Harrison Ct NE Issaquah, WA 98029 

From: Donahue, Kelly <Kelly.Donahue@kingcounty.gov>

Sent: Monday, January 23, 2017 3:08 PM

To: clwatkins@me.com; Lindsey Ozbolt; Auld, Gina; Jenny Bailey; Priya Singh; Samantha

DeMars-Hanson; rreyes@prrbiz.com

**Subject:** FW: Please Approve the Permit for Segment 2B of the ELST

Thank you for your email. I am forwarding this email to the city of Sammamish planner assigned to the project, Lindsey Ozbolt, so it will be included in the comment record for the Substantial Shoreline Development Permit comment period for the ELST South Sammamish B Segment.

----Original Message-----

From: Cathy Watkins [mailto:clwatkins@me.com]

Sent: Saturday, January 21, 2017 9:51 AM

To: Donahue, Kelly

Subject: Please Approve the Permit for Segment 2B of the ELST

Dear

Dear city of Sammamish,

I'm writing to express my support for completing the ELST and approving permit SSDP2016-00415.

Please approve the permit, as submitted.

Approval of the permit will advance completion of the 44 mile regional trail system between Seattle and the foothills of the Cascades. The trail, as proposed in the permit, will provide a safe walking and biking route through Sammamish. Please support the proposed trail widths, which reflect industry standards (AASHTO).

A 12ft trail with 2ft shoulders will create a safe trail with space for the various different uses of the trail... from running to riding a bike. Please approve the permit with the trail widths as proposed.

Ensuring crossing priority for the trail is an important safety issue. Giving priority to the trail when roads and driveways cross the path will be intuitive for all users, whether in a vehicle, on foot, or on a bike. The trail alignment, as proposed in the permit, provides sight lines for good approach visibility for people on the trail and people crossing the trail.

Please approve the permit, as proposed, with expediency.

Cathy Watkins 15866 NE 93rd Way Redmond, WA 98052 209-604-0655

From: Donahue, Kelly <Kelly.Donahue@kingcounty.gov>

Sent: Monday, January 23, 2017 1:12 PM

To: david.baty@me.com; Lindsey Ozbolt; Auld, Gina; Jenny Bailey; Priya Singh; Samantha

DeMars-Hanson; rreyes@prrbiz.com

**Subject:** FW: Please Approve the Permit for Segment 2B of the ELST

Thank you for your email. I am forwarding your email to the city of Sammamish planner assigned to the project, Lindsey Ozbolt, so that it will be included in the comment record for the Substantial Shoreline Development Permit comment period for the ELST South Sammamish B Segment.

----Original Message-----

From: David Baty [mailto:david.baty@me.com] Sent: Sunday, January 22, 2017 4:17 PM

To: Donahue, Kelly

Subject: Please Approve the Permit for Segment 2B of the ELST

Dear

Dear city of Sammamish,

I'm writing to express my support for completing the ELST and approving permit SSDP2016-00415.

Please approve the trail permit, as submitted, so that users of all ages and abilities can safely use the trail. A trail built to national standards (AASHTO), that is 12 ft, plus gravel shoulders, will allow for safe use by a variety of different users, including people who walk and bike.

As proposed in the permit, priority at trail crossings should be given to the trail and trail users. Consistent crossing priority is intuitive and safe for users of both the trail and the driveways and roads that cross the trail.

When complete, the trail will be an even greater community amenity than in it's interim state, and will provide a safe option for people who bike to travel to and through Sammamish. Please complete the trail.

It amazes me that people are so against public spaces. Trails like this, in populated areas, that connect, are so useful, why wouldn't you want it for the community. In the little advocating I have done, it occurs to me that as a whole, we get amazing homes, cars, military technology, what ever, but we have so little "amazing" public spaces. That is too bad, and by choice.

Sincerely,

David Baty 1793 28th Ave. NE Issaquah, WA 98029 (425) 427-9749

From: Donahue, Kelly <Kelly.Donahue@kingcounty.gov>

Sent: Monday, January 23, 2017 5:14 PM

To: dennis.benjamin@frontier.com; Lindsey Ozbolt; Auld, Gina; Jenny Bailey; Priya Singh;

Samantha DeMars-Hanson; rreyes@prrbiz.com

**Subject:** FW: Please Approve the Permit for Segment 2B of the ELST

Thank you for your email. I am forwarding this email to the city of Sammamish planner assigned to the project, Lindsey Ozbolt, so it will be included in the comment record for the Substantial Shoreline Development Permit comment period for the ELST South Sammamish B Segment.

----Original Message-----

From: Dennis Benjamin [mailto:dennis.benjamin@frontier.com]

Sent: Saturday, January 21, 2017 12:54 PM

To: Donahue, Kelly

Subject: Please Approve the Permit for Segment 2B of the ELST

Dear

Dear City of Sammamish,

I'm writing to express my support for completing the ELST and approving permit SSDP2016-00415.

Please approve the trail permit, as submitted, so that users of all ages and abilities can safely use the trail.

The trail is a jewel of the Eastside, and my family and I regularly walk and bike on the trail all the way from Woodinville to Issaquah. Leaving this last segment unpaved would be a huge mistake, this is a rare opportunity to create a wonderful resource that will benefit vastly more people than it will inconvenience.

Sincerely, Dennis Benjamin

Dennis Benjamin 18109 NE 101st court Redmond, WA 98052 4255569035

From: Donahue, Kelly <Kelly.Donahue@kingcounty.gov>

**Sent:** Monday, January 23, 2017 12:06 PM

To: deichel@terrapower.com; Lindsey Ozbolt; Auld, Gina; Jenny Bailey; Priya Singh;

Samantha DeMars-Hanson; rreyes@prrbiz.com

**Subject:** FW: Please Approve the Permit for Segment 2B of the ELST

Thank you for your email. I am forwarding your email to the city of Sammamish planner assigned to the project, Lindsey Ozbolt, so that it will be included in the comment record for the Substantial Shoreline Development Permit comment period for the ELST South Sammamish B Segment.

----Original Message-----

From: Daniel Eichel [mailto:deichel@terrapower.com]

Sent: Monday, January 23, 2017 9:14 AM

To: Donahue, Kelly

Subject: Please Approve the Permit for Segment 2B of the ELST

Dear

Dear city of Sammamish,

As a citizen who strongly supports the development of alternative, green transportation infrastructure, I'm writing to express my support for completing the ELST and approving permit SSDP2016-00415.

I use this trail daily, together with many of my coworkers, for my commute by bicycle to and from my workplace. It is very important to me personally, and I believe it is a great asset to the community.

Please approve the trail permit, as submitted, so that users of all ages and abilities can safely use the trail. A trail built to national standards (AASHTO), that is 12 ft, plus gravel shoulders, will allow for safe use by a variety of different users, including people who walk and bike.

As proposed in the permit, priority at trail crossings should be given to the trail and trail users. Consistent crossing priority is intuitive and safe for users of both the trail and the driveways and roads that cross the trail.

When complete, the trail will be an even greater community amenity than in it's interim state, and will provide a safe option for people who bike to travel to and through Sammamish. Please complete the trail.

Sincerely, Daniel Eichel

Daniel Eichel 15911 NE 41st St Redmond, WA 98052 5054809195

From: Donahue, Kelly <Kelly.Donahue@kingcounty.gov>

Sent: Monday, January 23, 2017 2:05 PM

**To:** Dennish@huskyden.com; Lindsey Ozbolt; Auld, Gina; Jenny Bailey; Priya Singh;

Samantha DeMars-Hanson; rreyes@prrbiz.com

**Subject:** FW: Please Approve the Permit for Segment 2B of the ELST

Thank you for your email. I am forwarding this email to the city of Sammamish planner assigned to the project, Lindsey Ozbolt, so it will be included in the comment record for the Substantial Shoreline Development Permit comment period for the ELST South Sammamish B Segment.

----Original Message-----

From: Denis Huang [mailto:Dennish@huskyden.com]

Sent: Saturday, January 21, 2017 7:27 AM

To: Donahue, Kelly

Subject: Please Approve the Permit for Segment 2B of the ELST

Dear

Dear city of Sammamish,

I'm writing to express my support for completing the ELST and approving permit SSDP2016-00415.

Please approve the permit, as submitted.

Approval of the permit will advance completion of the 44 mile regional trail system between Seattle and the foothills of the Cascades. The trail, as proposed in the permit, will provide a safe walking and biking route through Sammamish. Please support the proposed trail widths, which reflect industry standards (AASHTO).

A 12ft trail with 2ft shoulders will create a safe trail with space for the various different uses of the trail... from running to riding a bike. Please approve the permit with the trail widths as proposed.

Ensuring crossing priority for the trail is an important safety issue. Giving priority to the trail when roads and driveways cross the path will be intuitive for all users, whether in a vehicle, on foot, or on a bike. The trail alignment, as proposed in the permit, provides sight lines for good approach visibility for people on the trail and people crossing the trail.

Please approve the permit, as proposed, with expediency.

Denis Huang 24473 SE 46th PL Sammamish, WA 98029 425-961-6168

From: Donahue, Kelly <Kelly.Donahue@kingcounty.gov>

Sent: Monday, January 23, 2017 2:18 PM

To: D\_kogan@hotmail.com; Lindsey Ozbolt; Auld, Gina; Jenny Bailey; Priya Singh; Samantha

DeMars-Hanson; rreyes@prrbiz.com

**Subject:** FW: Please Approve the Permit for Segment 2B of the ELST

Thank you for your email. I am forwarding this email to the city of Sammamish planner assigned to the project, Lindsey Ozbolt, so it will be included in the comment record for the Substantial Shoreline Development Permit comment period for the ELST South Sammamish B Segment.

----Original Message-----

From: Daniel Kogan [mailto:D kogan@hotmail.com]

Sent: Saturday, January 21, 2017 8:18 AM

To: Donahue, Kelly

Subject: Please Approve the Permit for Segment 2B of the ELST

Dear

Dear city of Sammamish,

I'm writing to express my support for completing the ELST and approving permit SSDP2016-00415.

Please approve the permit, as submitted.

Approval of the permit will advance completion of the 44 mile regional trail system between Seattle and the foothills of the Cascades. The trail, as proposed in the permit, will provide a safe walking and biking route through Sammamish. Please support the proposed trail widths, which reflect industry standards (AASHTO).

A 12ft trail with 2ft shoulders will create a safe trail with space for the various different uses of the trail... from running to riding a bike. Please approve the permit with the trail widths as proposed.

Ensuring crossing priority for the trail is an important safety issue. Giving priority to the trail when roads and driveways cross the path will be intuitive for all users, whether in a vehicle, on foot, or on a bike. The trail alignment, as proposed in the permit, provides sight lines for good approach visibility for people on the trail and people crossing the trail.

Please approve the permit, as proposed, with expediency.

Daniel Kogan 2904 222nd PI SE Sammamish, WA 98075 4254436307

From: Donahue, Kelly < Kelly.Donahue@kingcounty.gov>

Sent: Monday, January 23, 2017 2:54 PM

To: D\_kogan@hotmail.com; Lindsey Ozbolt; Auld, Gina; Jenny Bailey; Priya Singh; Samantha

DeMars-Hanson; rreyes@prrbiz.com

**Subject:** FW: Please Approve the Permit for Segment 2B of the ELST

Thank you for your email. I am forwarding this email to the city of Sammamish planner assigned to the project, Lindsey Ozbolt, so it will be included in the comment record for the Substantial Shoreline Development Permit comment period for the ELST South Sammamish B Segment.

----Original Message-----

From: Daniel Kogan [mailto:D kogan@hotmail.com]

Sent: Saturday, January 21, 2017 8:31 AM

To: Donahue, Kelly

Subject: Please Approve the Permit for Segment 2B of the ELST

Dear

Dear city of Sammamish,

As a resident of Sammamish and frequent user of the trail, both for recreation as well as my work commute, I want urge you to finish the rest of the trail and so I'm writing to express my support for completing the ELST and approving permit SSDP2016-00415.

Please approve the trail permit, as submitted, so that users of all ages and abilities can safely use the trail. A trail built to national standards (AASHTO), that is 12 ft, plus gravel shoulders, will allow for safe use by a variety of different users, including people who walk and bike.

As proposed in the permit, priority at trail crossings should be given to the trail and trail users. Consistent crossing priority is intuitive and safe for users of both the trail and the driveways and roads that cross the trail.

When complete, the trail will be an even greater community amenity than in it's interim state, and will provide a safe option for people who bike to travel to and through Sammamish. Please complete the trail.

Sincerely,

Daniel Kogan 2904 222nd PI SE Sammamish, WA 98075 4254436307

From: Donahue, Kelly <Kelly.Donahue@kingcounty.gov>

**Sent:** Monday, January 23, 2017 12:21 PM

To: dorucn@hotmail.com; Lindsey Ozbolt; Auld, Gina; Jenny Bailey; Priya Singh; Samantha

DeMars-Hanson; rreyes@prrbiz.com

**Subject:** FW: Please Approve the Permit for Segment 2B of the ELST

Thank you for your email. I am forwarding your email to the city of Sammamish planner assigned to the project, Lindsey Ozbolt, so that it will be included in the comment record for the Substantial Shoreline Development Permit comment period for the ELST South Sammamish B Segment.

----Original Message-----

From: doru nica [mailto:dorucn@hotmail.com] Sent: Sunday, January 22, 2017 7:54 PM

To: Donahue, Kelly

Subject: Please Approve the Permit for Segment 2B of the ELST

Dear

Dear city of Sammamish,

I'm writing to express my support for completing the ELST and approving permit SSDP2016-00415.

Please approve the trail permit, as submitted, so that users of all ages and abilities can safely use the trail. A trail built to national standards (AASHTO), that is 12 ft, plus gravel shoulders, will allow for safe use by a variety of different users, including people who walk and bike.

As proposed in the permit, priority at trail crossings should be given to the trail and trail users. Consistent crossing priority is intuitive and safe for users of both the trail and the driveways and roads that cross the trail.

When complete, the trail will be an even greater community amenity than in it's interim state, and will provide a safe option for people who bike to travel to and through Sammamish. Please complete the trail.

I biked the entire Lake Sammamish trail and the gravel part is one of the worst trail section I ever saw. And that is not because of the gravel.

As I already witnessed over the last 20 years biking on Burk Gilman trail and Sammamish River trail building a substandard trail now is a bad idea both for trail users and for public budgets. Lots of people living on this area like to use the trails. Last summer even with the trail partially completed I saw plenty of use on Lake Sammamish trail. There will be a lot more when completed. They do like a paved trail. A narrow trail will quickly become overcrowded and unsafe on summer days especially in the weekends. I saw enough collisions and near misses on the older mentioned trails when they were at the old standards. So please approve an up to AASHTO standard built trail in our town.

I don't think you need more people to tell you how important the trail is if after so many years we are still advocating for it despite all the blocks thrown in its way.

Sincerely,

doru nica 22305 NE 28 ST Sammamish, WA 98074 4258981248

From: Sent:

Sincerely,

	casparwhittey@gmail.com; Lindsey Ozbolt; Auld, Gina; Jenny Bailey; Priya Singh; Samantha DeMars-Hanson; rreyes@prrbiz.com
	FW: Please Approve the Permit for Segment 2B of the ELST
•	warding this email to the city of Sammamish planner assigned to the project, Lindsey e comment record for the Substantial Shoreline Development Permit comment period segment.
Original Message From: Eric Roe [mailto:casparwhitt Sent: Monday, January 23, 2017 2: To: Donahue, Kelly Subject: Please Approve the Permi	37 PM
Dear	
Dear city of Sammamish,	
I'm writing to express my support	for completing the ELST and approving permit SSDP2016-00415.
The pacific northwest is a beautiful place. Riding through the countryside outside the city is one of the things I love most about living in Seattle, and even though I am an experienced cyclist accustomed to riding roads in city traffic, trails such as these provide a safer option and are one of the very best features of the area. I work on the East side, commute frequently by bike as I am environmentally conscious (and athletically inclined), and any time I use the East Lake Sammamish trail, it is a highlight of the day for me. I know I am not alone, as the email distro I have at work is frequently used by folks to express their happiness with this trail. I would love to see the incredible opportunity for improving access to the wider community of outdoor recreationalists through the completion of the trail development.	
I also wanted to highlight that an extremely important part of this permit, which should be included intact, is that trail users be given priority at trail crossings. Cycling traffic on the trail is frequently operating above 10mph, and for athletic individuals similar to myself, closer to 20mph. Traffic utilizing driveway crossings of the trail is going much slower than this, and therefore has adequate time and space to yield right of way. I expect many trail users will expect this (as is the norm with many large trail systems), and could create an unsafe condition of implemented contrary to. Additionally, demanding cyclists stop and accelerate back up to speed frequently to yield at every drive along a stretch of trail greatly diminishes the enjoyment of the experience (which is the whole purpose of the trail)	
Best regards, and greatly appreciate your work in support of providing access to enjoy our beautiful outdoors!!	
Best, Eric	

Donahue, Kelly < Kelly. Donahue@kingcounty.gov>

Monday, January 23, 2017 5:48 PM

Eric Roe 5430 SW California Ave Seattle, WA 98136 8082538570

From: Donahue, Kelly <Kelly.Donahue@kingcounty.gov>

Sent: Monday, January 23, 2017 5:41 PM

To: etellman@pobox.com; Lindsey Ozbolt; Auld, Gina; Jenny Bailey; Priya Singh; Samantha

DeMars-Hanson; rreyes@prrbiz.com

**Subject:** FW: Please Approve the Permit for Segment 2B of the ELST

Thank you for your email. I am forwarding this email to the city of Sammamish planner assigned to the project, Lindsey Ozbolt, so it will be included in the comment record for the Substantial Shoreline Development Permit comment period for the ELST South Sammamish B Segment.

----Original Message-----

From: Edwin Tellman [mailto:etellman@pobox.com]

Sent: Saturday, January 21, 2017 6:47 PM

To: Donahue, Kelly

Subject: Please Approve the Permit for Segment 2B of the ELST

Dear

Dear city of Sammamish,

I'm writing to express my support for completing the ELST and approving permit SSDP2016-00415.

Please approve the permit, as submitted.

I regularly bike around Lake Sammamish and would be thrilled to be able to continue on the trail instead of having to switch to the road.

Please approve the permit, as proposed, with expediency.

Edwin Tellman 1746 25th Ave. NE Issaquah, WA 98029 425-372-6750

From:

Sent:	Monday, January 23, 2017 2:03 PM
То:	George.holroyd1@gmail.com; Lindsey Ozbolt; Auld, Gina; Jenny Bailey; Priya Singh;

Donahue, Kelly < Kelly. Donahue@kingcounty.gov>

Samantha DeMars-Hanson; rreyes@prrbiz.com

**Subject:** FW: Please Approve the Permit for Segment 2B of the ELST

Thank you for your email. I am forwarding the email to the city of Sammamish planner assigned to the project, Lindsey Ozbolt, so it will be included in the comment record for the Substantial Shoreline Development Permit comment period for the ELST South Sammamish B Segment.

----Original Message-----

From: George Holroyd [mailto:George.holroyd1@gmail.com]

Sent: Saturday, January 21, 2017 7:20 AM

To: Donahue, Kelly

Subject: Please Approve the Permit for Segment 2B of the ELST

Dear

Dear city of Sammamish,

I'm writing to express my support for completing the ELST and approving permit SSDP2016-00415.

I am a retired Project Engineer. I ride this section of the trail 4 times a week. The city did a great job on the newly paved sections of the trail. I look forward to the completion of the final 3.6 mile section. It will be much safer than the existing gravel. I currently ride my mountain bike due to the gravel. I'd prefer to ride my road bike which has thinner tires. I've had a few close calls in this section due to local home owners not giving me the right of way. Even when there is a stop sign they often drive through it with out stopping. I'm glad I have good brakes. There is an abundance of no trespassing signs here. The locals are obviously not in support of the trail. They prefer to enjoy the Lake but not share it with their Redmond neighbors.

Please approve the trail permit, as submitted, so that users of all ages and abilities can safely use the trail. A trail built to national standards (AASHTO), that is 12 ft, plus gravel shoulders, will allow for safe use by a variety of different users, including people who walk and bike.

As proposed in the permit, priority at trail crossings should be given to the trail and trail users. Consistent crossing priority is intuitive and safe for users of both the trail and the driveways and roads that cross the trail.

When complete, the trail will be an even greater community amenity than in it's interim state, and will provide a safe option for people who bike to travel to and through Sammamish. Please complete the trail.

Sincerely,

George Holroyd 18127 NE 101st ct Redmond, WA, WA 98052 

From: Donahue, Kelly <Kelly.Donahue@kingcounty.gov>

Sent: Monday, January 23, 2017 4:59 PM

To: greg@gregorykipp.com; Lindsey Ozbolt; Auld, Gina; Jenny Bailey; Priya Singh; Samantha

DeMars-Hanson; rreyes@prrbiz.com

**Subject:** FW: Please Approve the Permit for Segment 2B of the ELST

Thank you for your email. I am forwarding this email to the city of Sammamish planner assigned to the project, Lindsey Ozbolt, so it will be included in the comment record for the Substantial Shoreline Development Permit comment period for the ELST South Sammamish B Segment.

----Original Message-----

From: gregory kipp [mailto:greg@gregorykipp.com]

Sent: Saturday, January 21, 2017 12:25 PM

To: Donahue, Kelly

Subject: Please Approve the Permit for Segment 2B of the ELST

Dear

Dear city of Sammamish,

I'm writing to express my support for completing the ELST and approving permit SSDP2016-00415.

Please approve the permit, as submitted.

Completion of the trail is critical to providing a safe way to stay healthy by walking and bike riding without the concern of cars and trucks.

Please approve the permit, as proposed, with expediency.

Sincerely,

Greg Kipp 206-769-2775 greg@gregorykipp.com

gregory kipp 211th Ave Ne Sammamish,, WA 98074 206-769-2775

From: Donahue, Kelly <Kelly.Donahue@kingcounty.gov>

Sent: Monday, January 23, 2017 5:16 PM

**To:** gwineland@gmail.com; Lindsey Ozbolt; Auld, Gina; Priya Singh; Jenny Bailey; Samantha

DeMars-Hanson; rreyes@prrbiz.com

**Subject:** FW: Please Approve the Permit for Segment 2B of the ELST

Thank you for your email. I am forwarding this email to the city of Sammamish planner assigned to the project, Lindsey Ozbolt, so it will be included in the comment record for the Substantial Shoreline Development Permit comment period for the ELST South Sammamish B Segment.

----Original Message-----

From: Greg Wineland [mailto:gwineland@gmail.com]

Sent: Saturday, January 21, 2017 1:34 PM

To: Donahue, Kelly

Subject: Please Approve the Permit for Segment 2B of the ELST

Dear

Dear city of Sammamish,

I'm writing to express my support for completing the ELST and approving permit SSDP2016-00415.

Please approve the trail permit, as submitted, so that users of all ages and abilities can safely use the trail. A trail built to national standards (AASHTO), that is 12 ft, plus gravel shoulders, will allow for safe use by a variety of different users, including people who walk and bike.

As proposed in the permit, priority at trail crossings should be given to the trail and trail users. Consistent crossing priority is intuitive and safe for users of both the trail and the driveways and roads that cross the trail.

When complete, the trail will be an even greater community amenity than in it's interim state, and will provide a safe option for people who bike to travel to and through Sammamish. Please complete the trail.

I often use this trail to get to Redmond, Woodinville and Bothell because we are a one car and my wife is handicapped and must use a car. In the last couple of years the road way shoulder has gotten more dangerous because people are in a hurry and often past a turning car on the shoulder. This trail works well for me and is easy access to other cities. My wife and I often walk the trail for exercise, its peaceful and relaxing.

Sincerely, Greg Wineland

Greg Wineland 275 E. Sunset Way #2A Issaquah, WA 98027 4252813386

From: Donahue, Kelly <Kelly.Donahue@kingcounty.gov>

Sent: Monday, January 23, 2017 1:52 PM

**To:** haigin.wang001@gmail.com; Lindsey Ozbolt; Auld, Gina; Jenny Bailey; Priya Singh;

Samantha DeMars-Hanson; rreyes@prrbiz.com

**Subject:** FW: Please Approve the Permit for Segment 2B of the ELST

Thank you for your email. I am forwarding your email to the city of Sammamish planner assigned to the project, Lindsey Ozbolt, to be included in the comment record for the Substantial Shoreline Development Permit comment period for the ELST South Sammamish B Segment.

----Original Message-----

From: Haiqin Wang [mailto:haiqin.wang001@gmail.com]

Sent: Sunday, January 22, 2017 12:24 AM

To: Donahue, Kelly

Subject: Please Approve the Permit for Segment 2B of the ELST

Dear

To Whom It May Concern,

I'm writing to fully support for completing the ELST and approving permit SSDP2016-00415.

As a bicycle sport lover, as a victim of unsafe biking condition of the East Lake Sammamish Trail, as a were-resident of Sammamish who hope the city to be safer and more people-minded, I want to share my personal story with you and urge the completion of paving the trail, the sooner, the better.

It happened in a summer evening of 2015. The sun was bright. The day was hot. I took out my bike for a loop riding around the Lake Sammamish after a long day of attending a conference in air conditioned hotel. I started from the Marymoor Park and planned to finish there too. All the trails from Redmond to Bellevue to Issaquah are riders friendly with good pavement conditions. The ride was so joyful, especially at the sunset when the beautiful reflection of black moutains and red clouds cast in the lake. It got dark soon enough after I got onto the ELST. Unfortunately, my bike's light got low battery power, I could not see too far. All of a sudden, I saw a fence was blocking the trail as the north section of the trail was closed for some construction work. It was too close for me to stop in time before I hit the fence, so I chose to fall instead to avoid hitting the fence. Out of the luck, I fell badly and the gravels on the trail scratched my left arm and left knee mercilessly. Blood bleeding, I felt the deep pain in my body. I had no choice but leaving the trail and riding on the East Lake Sammamish Parkway all the way back to Marymoor Park, which was very dangerous in night with a low light on my bike, sharing the road with the running cars that whooshing passed me from the left side from time to time. It was totally dark by the time I got home, definitely after 10:00pm. It was the worst biking experience I've ever had. And it happened in my beloved city where I called home for more than eight years.

I have deep concern about the safety for bikers and runners who often appear on the trail. The gravel part of the trail needs to be paved to protect our people. There is no doubt people's safety should be the first consideration when a decision is to be made by the city. A paved trail dedicated to running, biking, jogging by the lake is many people's wish. I truely hope it gets completed without any deference.

Thank you very much for considering.

Haiqin Wang NE 60th CT Redmond, WA 98052 4258917631

From: Donahue, Kelly <Kelly.Donahue@kingcounty.gov>

Sent: Monday, January 23, 2017 5:56 PM

To: hzhuang@gmail.com; Lindsey Ozbolt; Auld, Gina; Jenny Bailey; Priya Singh; Samantha

DeMars-Hanson; rreyes@prrbiz.com

**Subject:** FW: Please Approve the Permit for Segment 2B of the ELST

Thank you for your email. I am forwarding this email to the city of Sammamish planner assigned to the project, Lindsey Ozbolt, so it will be included in the comment record for the Substantial Shoreline Development Permit comment period for the ELST South Sammamish B Segment.

----Original Message-----

From: Hao Zhuang [mailto:hzhuang@gmail.com] Sent: Saturday, January 21, 2017 10:47 PM

To: Donahue, Kelly

Subject: Please Approve the Permit for Segment 2B of the ELST

Dear

Dear City of Sammamish,

I'm writing to express my support for completing the ELST and approving permit SSDP2016-00415.

I use ELST frequently for biking and running. The unpaved section btw Inglewood & SE 43rd makes it especially hard for my sports. I know I could ride on the shouders of the PKWY, but riding alongside the busy vehicle traffic is a lot more dangerous than the closed trail. For running the similar story. When it rains the unpaved trail becomes muddy and slippery. I sprained my ankle once there, tripped when trying to avoid a mud puddle.

Sammamish's hilly terrain makes it notoriously hard to find a easy route for kids to practice biking long distance. ELST could be a perfect choice close by to we residents. I've also seen handicapped people had to turn away from the unpaved trail, where they could have enjoyed more, but instead left helpless.

Therefore I urge the city to approve the permit to complete ELST and move forward the long-due work.

Sincerely,

Hao Zhuang 23505 NE 10th PL Sammamish, WA 98074 4259858688

From: Donahue, Kelly <Kelly.Donahue@kingcounty.gov>

**Sent:** Monday, January 23, 2017 12:15 PM

To: ionut@live.com; Lindsey Ozbolt; Auld, Gina; Jenny Bailey; Priya Singh; Samantha

DeMars-Hanson; rreyes@prrbiz.com

**Subject:** FW: Please Approve the Permit for Segment 2B of the ELST

Thank you for your email. I am forwarding your email to the city of Sammamish planner assigned to the project, Lindsey Ozbolt, so that it will be included in the comment record for the Substantial Shoreline Development Permit comment period for the ELST South Sammamish B Segment.

----Original Message-----

From: Ionut Gradinaru [mailto:ionut@live.com] Sent: Monday, January 23, 2017 12:04 PM

To: Donahue, Kelly

Subject: Please Approve the Permit for Segment 2B of the ELST

Dear

Dear city of Sammamish,

I'm writing to express my support for completing the ELST and approving permit SSDP2016-00415.

Please approve the trail permit, as submitted, so that users of all ages and abilities can safely use the trail. A trail built to national standards (AASHTO), that is 12 ft, plus 2 ft gravel shoulders, will allow for safe use by a variety of different users, including people who walk and bike.

As proposed in the permit, priority at trail crossings should be given to the trail and trail users. Consistent crossing priority is intuitive and safe for users of both the trail and the driveways and roads that cross the trail.

When complete, the trail will be an even greater community amenity, and provide a safe option for people who bike to travel to and through Sammamish. Please complete the trail.

I'm using this trail with my family to go from Marymoor to Issaquah, or from Sammamish Lake State Park to Marymoor and it would be a world of difference to have the whole trail completed.

Sincerely, lonut

Ionut Gradinaru 22119 NE 13Th PI Sammamish, WA 98074 425 283 6249

From: Donahue, Kelly <Kelly.Donahue@kingcounty.gov>

Sent: Monday, January 23, 2017 1:59 PM

**To:** ianmarriott@outlook.com; Lindsey Ozbolt; Auld, Gina; Jenny Bailey; Priya Singh;

Samantha DeMars-Hanson; rreyes@prrbiz.com

**Subject:** FW: Please Approve the Permit for Segment 2B of the ELST

Thank you for your email. I am forwarding the email to the city of Sammamish planner assigned to the project, Lindsey Ozbolt, so it will be included in the comment record for the Substantial Shoreline Development Permit comment period for the ELST South Sammamish B Segment.

----Original Message-----

From: Ian Marriott [mailto:ianmarriott@outlook.com]

Sent: Saturday, January 21, 2017 7:11 AM

To: Donahue, Kelly

Subject: Please Approve the Permit for Segment 2B of the ELST

Dear

Dear city of Sammamish,

I'm writing to express my support for completing the ELST and approving permit SSDP2016-00415.

Please approve the trail permit, as submitted, so that users of all ages and abilities can safely use the trail. A trail built to national standards (AASHTO), that is 12 ft, plus gravel shoulders, will allow for safe use by a variety of different users, including people who walk and bike.

As proposed in the permit, priority at trail crossings should be given to the trail and trail users. Consistent crossing priority is intuitive and safe for users of both the trail and the driveways and roads that cross the trail.

When complete, the trail will be an even greater community amenity than in it's interim state, and will provide a safe option for people who bike to travel to and through Sammamish. Please complete the trail.

Sincerely, Ian Marriott

Ian Marriott 123 259th Place NE Sammamish, WA 98074 4258306568

From: Donahue, Kelly <Kelly.Donahue@kingcounty.gov>

Sent: Monday, January 23, 2017 3:05 PM

**To:** imccowan@gmail.com; Lindsey Ozbolt; Auld, Gina; Jenny Bailey; Priya Singh; Samantha

DeMars-Hanson; rreyes@prrbiz.com

**Subject:** FW: Please Approve the Permit for Segment 2B of the ELST

Thank you for your email. I am forwarding this email to the city of Sammamish planner assigned to the project, Lindsey Ozbolt, so it will be included in the comment record for the Substantial Shoreline Development Permit comment period for the ELST South Sammamish B Segment.

----Original Message-----

From: Ian McCowan [mailto:imccowan@gmail.com]

Sent: Saturday, January 21, 2017 9:19 AM

To: Donahue, Kelly

Subject: Please Approve the Permit for Segment 2B of the ELST

Dear

Dear city of Sammamish,

I'm writing to express my support for completing the ELST and approving permit SSDP2016-00415.

My partner and I both used the ELST many times for the six years we lived in Redmond and the missing segment of the trail was always a hindrance: it made the trip to Sammamish and Issaquah much less pleasant for me and prevented my partner, who's unused to riding in traffic and doesn't have a bike suitable for soft surfaces, from being comfortable crossing that segment at all. I saw the trail improve from a minimally-usable patchwork to the wonderful thing it is today and it would be a shame for it to be left in its incomplete state now after how far it's come.

Sincerely, Ian McCowan

Ian McCowan 3815 Woodland Park Ave N, Apt 503 Seattle, WA 98103 425-503-8243

From: Donahue, Kelly <Kelly.Donahue@kingcounty.gov>

Sent: Monday, January 23, 2017 1:29 PM

To: Jason Black; Lindsey Ozbolt; Auld, Gina; Jenny Bailey; Priya Singh; Samantha DeMars-

Hanson; rreyes@prrbiz.com

**Subject:** FW: Please Approve the Permit for Segment 2B of the ELST

Thank you for your email. I am forwarding your email to the city of Sammamish planner assigned to the project, Lindsey Ozbolt, so that it will be included in the comment record for the Substantial Shoreline Development Permit comment period for the ELST South Sammamish B Segment.

----Original Message-----

From: Jason Black [mailto:jasonb@voicebox.com]

Sent: Monday, January 23, 2017 12:19 PM

To: Donahue, Kelly

Subject: Please Approve the Permit for Segment 2B of the ELST

Dear

Dear city of Sammamish,

I'm writing to express my support for completing the ELST and approving permit SSDP2016-00415.

This trail extension will provide a much-needed, paved and SAFE route between Redmond and Issaquah, alleviating vehicle traffic along East Lake Sammamish parkway.

The recent trail improvements southward from Marymoor park are much welcome. However, the packed gravel surface from there onward is much less conducive to bike commuting, as it is less comfortable to ride, slower, and imposes more wear on bicycles. Completing trail paving all the way to Issaquah will make this a much more appealing commute option than driving.

Please approve the work to complete this important trail segment.

Jason Black, Redmond

Jason Black 16638 NE 48th Ct Redmond, WA 98052 425-558-9656

From: Donahue, Kelly <Kelly.Donahue@kingcounty.gov>

Sent: Monday, January 23, 2017 1:48 PM

To: jaredbopp@gmail.com; Lindsey Ozbolt; Auld, Gina; Jenny Bailey; Priya Singh; Samantha

DeMars-Hanson; rreyes@prrbiz.com

**Subject:** FW: Please Approve the Permit for Segment 2B of the ELST

Thank you for your email. I am forwarding your email to the city of Sammamish planner assigned to the project, Lindsey Ozbolt, to be included in the comment record for the Substantial Shoreline Development Permit comment period for the ELST South Sammamish B Segment.

----Original Message-----

From: Jared Bopp [mailto:jaredbopp@gmail.com]

Sent: Sunday, January 22, 2017 12:44 AM

To: Donahue, Kelly

Subject: Please Approve the Permit for Segment 2B of the ELST

Dear

Dear city of Sammamish,

I'm writing to express my support for completing the ELST and approving permit SSDP2016-00415.

I live in Sammamish and use the East Lake Sammamish trail to ride to work on my bicycle. I love being able to ride safely away from traffic. I am a confident rider. But even I become afraid of cars who either do not see me, do not expect me to be there, or do not care to share the road with other types of vehicles. I have to extend the time that I ride alongside traffic for over two miles, making a dangerous left turn- vehicles often take the turn wide, entering the cyclist's lane. I then have to merge into traffic so that I can access the paved portion of the trail.

I work in a bike shop, and tell my customers to explore the world but I often hear would-be cyclists say how dangerous and scary it would be to ride in or even next to traffic. If you have ever driven a car, you know how frightening other drivers are. Imagine not having a steel cage to protect you from them. Sammamish is a beautiful city, and deserves to be explored safely. I see many other riders using the paved portion-even in the cold and damp winter- and most of us share waves and greetings that we are unable to do while focusing on staying safe.

Please approve the trail permit, as submitted, so that users of all ages and abilities can safely use the trail. A trail built to national standards (AASHTO), that is 12 ft, plus 2 ft gravel shoulders, will allow for safe use by a variety of different users, including people who walk, rollerblade, and bike.

A community that has safe access to multi-use trails is a healthier and happier community. We need more reasons to stay and live in Sammamish, not just have a house here.

Sincerely,
Jared Bopp
20+ year resident of Issaquah/Sammamish.

Jared Bopp 3632 255th Lane SE, #46 Issaquah, WA 98029 

From:

Sent:

To:

Samantha DeMars-Hanson; rreyes@prrbiz.com **Subject:** FW: Please Approve the Permit for Segment 2B of the ELST Thank you for your email. I am forwarding this email to the city of Sammamish planner assigned to the project, Lindsey Ozbolt, so it will be included in the comment record for the Substantial Shoreline Development Permit comment period for the ELST South Sammamish B Segment. ----Original Message-----From: Jerry Bunce [mailto:superduper100@comcast.net] Sent: Saturday, January 21, 2017 10:44 AM To: Donahue, Kelly Subject: Please Approve the Permit for Segment 2B of the ELST Dear Dear city of Sammamish, I live up on the plateau in Sammamish. I am also a bicycle rider. I am a road biker meaning that I ride only on asphalt or concrete. My narrow tires do not ride well on gravel and the rough ride is jarring to my hands and wrists. I can't ride on the gravel path with my road bike. One of my favorite rides is around Lake Sammamish. I love riding on the East Lake Sammamish path from Inglewood road up to Redmond and the completed path in Issaquah. It's peaceful, beautiful and safe. I am really looking forward to the completed East Lake Sammamish path so that I can ride the whole east side of the lake on that path. When I am training for the Seattle to Portland ride in July I do ride on the East Lake Sammamish path to Marymoor to the Sammamish Trail to the Burke Gilman trail back to I-90. It's such a great way to train and commute. Before I retired I used to bike commute to various Boeing locations. Our regional trail systems allow us bikers to ride more safely for us and for drivers throughout the region. The East Lake Sammamish trail is something that I and all of us in Sammamish can and will enjoy when it's completed. Please complete the trail and represent all the people who live here in Sammamish. Thank you

Donahue, Kelly < Kelly. Donahue@kingcounty.gov>

superduper100@comcast.net; Lindsey Ozbolt; Auld, Gina; Jenny Bailey; Priya Singh;

Monday, January 23, 2017 3:18 PM

Sammamish, WA 98074 425-495-0294

23116 NE 8th Place

Jerry Bunce

Jerry Bunce

From:

Sent:

To:

Samantha DeMars-Hanson; rreyes@prrbiz.com **Subject:** FW: Please Approve the Permit for Segment 2B of the ELST Thank you for your email. I am forwarding this email to the city of Sammamish planner assigned to the project, Lindsey Ozbolt, so it will be included in the comment record for the Substantial Shoreline Development Permit comment period for the ELST South Sammamish B Segment. ----Original Message-----From: Jerry Bunce [mailto:superduper100@comcast.net] Sent: Saturday, January 21, 2017 10:44 AM To: Donahue, Kelly Subject: Please Approve the Permit for Segment 2B of the ELST Dear Dear city of Sammamish, I live up on the plateau in Sammamish. I am also a bicycle rider. I am a road biker meaning that I ride only on asphalt or concrete. My narrow tires do not ride well on gravel and the rough ride is jarring to my hands and wrists. I can't ride on the gravel path with my road bike. One of my favorite rides is around Lake Sammamish. I love riding on the East Lake Sammamish path from Inglewood road up to Redmond and the completed path in Issaquah. It's peaceful, beautiful and safe. I am really looking forward to the completed East Lake Sammamish path so that I can ride the whole east side of the lake on that path. When I am training for the Seattle to Portland ride in July I do ride on the East Lake Sammamish path to Marymoor to the Sammamish Trail to the Burke Gilman trail back to I-90. It's such a great way to train and commute. Before I retired I used to bike commute to various Boeing locations. Our regional trail systems allow us bikers to ride more safely for us and for drivers throughout the region. The East Lake Sammamish trail is something that I and all of us in Sammamish can and will enjoy when it's completed. Please complete the trail and represent all the people who live here in Sammamish. Thank you

Donahue, Kelly < Kelly. Donahue@kingcounty.gov>

superduper100@comcast.net; Lindsey Ozbolt; Auld, Gina; Jenny Bailey; Priya Singh;

Monday, January 23, 2017 3:36 PM

425-495-0294

Jerry Bunce

Jerry Bunce

23116 NE 8th Place Sammamish, WA 98074

From: Donahue, Kelly <Kelly.Donahue@kingcounty.gov>

Sent: Monday, January 23, 2017 1:56 PM

To: cobb.jason@gmail.com; Lindsey Ozbolt; Auld, Gina; Jenny Bailey; Priya Singh; Samantha

DeMars-Hanson; rreyes@prrbiz.com

**Subject:** FW: Please Approve the Permit for Segment 2B of the ELST

Thank you for your email. I am forwarding the email to the city of Sammamish planner assigned to the project, Lindsey Ozbolt, so that it will be included in the comment record for the Substantial Shoreline Development Permit comment period for the ELST South Sammamish B Segment.

----Original Message-----

From: Jason Cobb [mailto:cobb.jason@gmail.com]

Sent: Saturday, January 21, 2017 5:25 AM

To: Donahue, Kelly

Subject: Please Approve the Permit for Segment 2B of the ELST

Dear

Dear city of Sammamish,

I'm writing to express my support for completing the ELST and approving permit SSDP2016-00415.

Please approve the trail permit, as submitted, so that users of all ages and abilities can safely use the trail. A trail built to national standards (AASHTO), that is 12 ft, plus gravel shoulders, will allow for safe use by a variety of different users, including people who walk and bike.

As proposed in the permit, priority at trail crossings should be given to the trail and trail users. Consistent crossing priority is intuitive and safe for users of both the trail and the driveways and roads that cross the trail.

As a Sammamish resident, the completed trail would allow safer commuting and recreational riding for me and my family. I urge you to please complete the trail.

Sincerely,

Jason Cobb 2218 223rd PL NE Sammamish, WA 98074 4258944006

From: Donahue, Kelly <Kelly.Donahue@kingcounty.gov>

Sent: Monday, January 23, 2017 5:50 PM

To: jdecuir@uw.edu; Lindsey Ozbolt; Auld, Gina; Jenny Bailey; Priya Singh; Samantha

DeMars-Hanson; rreyes@prrbiz.com

**Subject:** FW: Please Approve the Permit for Segment 2B of the ELST

Thank you for your email. I am forwarding this email to the city of Sammamish planner assigned to the project, Lindsey Ozbolt, so it will be included in the comment record for the Substantial Shoreline Development Permit comment period for the ELST South Sammamish B Segment.

----Original Message-----

From: Joseph Decuir [mailto:jdecuir@uw.edu] Sent: Monday, January 23, 2017 1:51 PM

To: Donahue, Kelly

Subject: Please Approve the Permit for Segment 2B of the ELST

Dear

Dear city of Sammamish,

I live in Issaquah, your neighboring city.

I am also active in the Issaquah Citizen Corp. Every year, I help train people from the Sammamish Citizen Corp in CERT skills.

I'm writing to express my support for completing the ELST and approving permit SSDP2016-00415.

I have cycled and walked on this trail repeatedly. When done, it will be part of my commute to UW Bothell, where I teach engineering.

Please approve the trail permit, as submitted, so that users of all ages and abilities can safely use the trail.

As proposed in the permit, priority at trail crossings should be given to the trail and trail users.

When complete, the trail will be an even greater community amenity, and provide a safe option for people who bike to travel to and through Sammamish. Please complete the trail.

thanks,

Joseph Decuir 18814 SE 42nd St Issaquah, WA 98027 425-985-1562

From: Donahue, Kelly <Kelly.Donahue@kingcounty.gov>

Sent: Monday, January 23, 2017 3:04 PM

To: julie@fhaus5.net; Lindsey Ozbolt; Auld, Gina; Jenny Bailey; Priya Singh; Samantha

DeMars-Hanson; rreyes@prrbiz.com

**Subject:** FW: Please Approve the Permit for Segment 2B of the ELST

Thank you for your email. I am forwarding this email to the city of Sammamish planner assigned to the project, Lindsey Ozbolt, so it will be included in the comment record for the Substantial Shoreline Development Permit comment period for the ELST South Sammamish B Segment.

----Original Message-----

From: Julie Fuerstenberg [mailto:julie@fhaus5.net]

Sent: Saturday, January 21, 2017 9:19 AM

To: Donahue, Kelly

Subject: Please Approve the Permit for Segment 2B of the ELST

Dear

Dear city of Sammamish,

I'm writing to express my support for completing the ELST and approving permit SSDP2016-00415.

Please approve the permit, as submitted.

It is such a wonderful asset to our community and makes a safe place for entire families and pets to enjoy! In the long term it will be an even more treasured asset I imagine and is a safe place for bike commuters and pedestrians as well, as opposed to biking or walking along East Lake Sammamish Parkway.

Please approve the permit, as proposed, with expediency.

Sincerely, Julie P.B. Fuerstenberg

Julie Fuerstenberg 1819 203rd Ave SE Sammamish, WA 98075 4255031359

From: Donahue, Kelly <Kelly.Donahue@kingcounty.gov>

Sent: Monday, January 23, 2017 1:41 PM

To: joni.griffis@gmail.com; Lindsey Ozbolt; Auld, Gina; Jenny Bailey; Priya Singh; Samantha

DeMars-Hanson; rreyes@prrbiz.com

**Subject:** FW: Please Approve the Permit for Segment 2B of the ELST

Thank you for your email. I am forwarding your email to the city of Sammamish planner assigned to the project, Lindsey Ozbolt, so that it will be included in the comment record for the Substantial Shoreline Development Permit comment period for the ELST South Sammamish B Segment.

----Original Message-----

From: Joni Griffis [mailto:joni.griffis@gmail.com]

Sent: Sunday, January 22, 2017 8:48 AM

To: Donahue, Kelly

Subject: Please Approve the Permit for Segment 2B of the ELST

Dear

Dear city of Sammamish,

I'm writing to express my support for completing the ELST and approving permit SSDP2016-00415.

Please approve the trail permit, as submitted, so that users of all ages and abilities can safely use the trail. A trail built to national standards (AASHTO), that is 12 ft, plus gravel shoulders, will allow for safe use by a variety of different users, including people who walk and bike.

As proposed in the permit, priority at trail crossings should be given to the trail and trail users. Consistent crossing priority is intuitive and safe for users of both the trail and the driveways and roads that cross the trail.

When complete, the trail will be an even greater community amenity than in it's interim state, and will provide a safe option for people who bike to travel to and through Sammamish. Please complete the trail.

I believe that the trail allows all citizens, you and old, able and dis-abled, to experience nature - critical for health, physical and mental. Finishing the trail a critical responsibility of the Sammamish City Council. Please approve the permit(s) to complete the trail.

Sincerely,

Joni Griffis 18807 NE 165th St Woodinville, WA 98072 4257885551

From: Donahue, Kelly <Kelly.Donahue@kingcounty.gov>

**Sent:** Monday, January 23, 2017 12:14 PM

To: midnitespirit65@gmail.com; Lindsey Ozbolt; Priya Singh; Jenny Bailey; Auld, Gina;

Samantha DeMars-Hanson; rreyes@prrbiz.com

**Subject:** FW: Please Approve the Permit for Segment 2B of the ELST

Thank you for your email. I am forwarding your email to the city of Sammamish planner assigned to the project, Lindsey Ozbolt, so that it will be included in the comment record for the Substantial Shoreline Development Permit comment period for the ELST South Sammamish B Segment.

----Original Message-----

From: Jackie Klakken [mailto:midnitespirit65@gmail.com]

Sent: Monday, January 23, 2017 12:10 PM

To: Donahue, Kelly

Subject: Please Approve the Permit for Segment 2B of the ELST

Dear

Dear city of Sammamish,

I'm writing to express my support for completing the ELST and approving permit SSDP2016-00415. I have never ridden on this trail and would love to experience it after its complete and safe!!

Please approve the permit, as submitted.

Approval of the permit will advance completion of the 44 mile regional trail system between Seattle and the foothills of the Cascades. The trail, as proposed in the permit, will provide a safe walking and biking route through Sammamish. Please support the proposed trail widths, which reflect industry standards (AASHTO).

A 12ft trail with 2ft shoulders will create a safe trail with space for the various different uses of the trail... from running to riding a bike. Please approve the permit with the trail widths as proposed.

Ensuring crossing priority for the trail is an important safety issue. Giving priority to the trail when roads and driveways cross the path will be intuitive for all users, whether in a vehicle, on foot, or on a bike. The trail alignment, as proposed in the permit, provides sight lines for good approach visibility for people on the trail and people crossing the trail.

Please approve the permit, as proposed, with expediency.

Jackie Klakken PO Box 2404 Auburn, WA 98071 206-371-0063

From: Donahue, Kelly <Kelly.Donahue@kingcounty.gov>

Sent: Monday, January 23, 2017 1:47 PM

**To:** kirananumolu@gmail.com; Lindsey Ozbolt; Auld, Gina; Jenny Bailey; Priya Singh;

Samantha DeMars-Hanson; rreyes@prrbiz.com

**Subject:** FW: Please Approve the Permit for Segment 2B of the ELST

Thank you for your email. I am forwarding your email to the city of Sammamish planner assigned to the project, Lindsey Ozbolt, to be included in the comment record for the Substantial Shoreline Development Permit comment period for the ELST South Sammamish B Segment.

----Original Message-----

From: Kiran Anumolu [mailto:kirananumolu@gmail.com]

Sent: Sunday, January 22, 2017 6:53 AM

To: Donahue, Kelly

Subject: Please Approve the Permit for Segment 2B of the ELST

Dear

Dear city of Sammamish,

I'm writing to express my support for completing the ELST and approving permit SSDP2016-00415.

Please approve the permit, as submitted.

Approval of the permit will advance completion of the 44 mile regional trail system between Seattle and the foothills of the Cascades. The trail, as proposed in the permit, will provide a safe walking and biking route through Sammamish. Please support the proposed trail widths, which reflect industry standards (AASHTO).

A 12ft trail with 2ft shoulders will create a safe trail with space for the various different uses of the trail... from running to riding a bike. Please approve the permit with the trail widths as proposed.

Ensuring crossing priority for the trail is an important safety issue. Giving priority to the trail when roads and driveways cross the path will be intuitive for all users, whether in a vehicle, on foot, or on a bike. The trail alignment, as proposed in the permit, provides sight lines for good approach visibility for people on the trail and people crossing the trail.

Please approve the permit, as proposed, with expediency.

Kiran Anumolu 1043 240th Way SE Sammamish, WA 98075 2063993863

From: Donahue, Kelly <Kelly.Donahue@kingcounty.gov>

Sent: Monday, January 23, 2017 3:19 PM

**To:** jkmilne@mac.com; Lindsey Ozbolt; Auld, Gina; Jenny Bailey; Samantha DeMars-Hanson;

rreyes@prrbiz.com

**Subject:** FW: Please Approve the Permit for Segment 2B of the ELST

Thank you for your email. I am forwarding this email to the city of Sammamish planner assigned to the project, Lindsey Ozbolt, so it will be included in the comment record for the Substantial Shoreline Development Permit comment period for the ELST South Sammamish B Segment.

----Original Message-----

From: Katie Milne [mailto:jkmilne@mac.com] Sent: Saturday, January 21, 2017 11:05 AM

To: Donahue, Kelly

Subject: Please Approve the Permit for Segment 2B of the ELST

Dear

Dear city of Sammamish,

I'm writing to express my support for completing the ELST and approving permit SSDP2016-00415.

I ride the Lake Sammamish loop throughout the year and would love my kids and friends to join me but worry about our safety on the roadway. I grew up riding the Burke-Gilman trail and have fond memories of riding to the University Village or North to Bothell. Enjoying the outdoors is the best part of living in the Northwest. It is a responsibility of our community to provide safe ways to do so. It will also encourage healthy living through exercise in the great outdoors, which can have a far greater affect on our health as a community. Great progress has been made. It would be foolish to abandon it now! PLEASE finish the trail! It will be a great asset to the community for generations to come!

Please approve the trail permit, as submitted, so that users of all ages and abilities can safely use the trail. A trail built to national standards (AASHTO), that is 12 ft, plus gravel shoulders, will allow for safe use by a variety of different users, including people who walk and bike.

As proposed in the permit, priority at trail crossings should be given to the trail and trail users. Consistent crossing priority is intuitive and safe for users of both the trail and the driveways and roads that cross the trail.

When complete, the trail will be an even greater community amenity than in it's interim state, and will provide a safe option for people who bike to travel to and through Sammamish. Please complete the trail.

I ride the Lake Sammamish loop frequently in the summer and would love my kids and friends to join me but worry about our safety on the roadway. I grew up riding the Burke-Gilman trail and have fond memories of riding to the University Village or North to Bothell. It is such a great asset to the community for generations to come. Great progress has been made. It would be foolish to abandon it now! PLEASE finish the trail!

Sincerely, Katie Milne Katie Milne 530 Wilderness Issaquah, WA 98027 425-233-9205

From: Donahue, Kelly <Kelly.Donahue@kingcounty.gov>

Sent: Monday, January 23, 2017 5:41 PM

**To:** etellman@pobox.com; Lindsey Ozbolt; Auld, Gina; Jenny Bailey; Priya Singh;

rreyes@prrbiz.com; Samantha DeMars-Hanson

**Subject:** FW: Please Approve the Permit for Segment 2B of the ELST

Thank you for your email. I am forwarding this email to the city of Sammamish planner assigned to the project, Lindsey Ozbolt, so it will be included in the comment record for the Substantial Shoreline Development Permit comment period for the ELST South Sammamish B Segment.

----Original Message-----

From: Kathleen Swanson [mailto:ironmomma@gmail.com]

Sent: Saturday, January 21, 2017 6:55 PM

To: Donahue, Kelly

Subject: Please Approve the Permit for Segment 2B of the ELST

Dear

Dear city of Sammamish,

I'm writing to express my support for completing the ELST and approving permit SSDP2016-00415.

Please approve the permit, as submitted.

Approval of the permit will advance completion of the 44 mile regional trail system between Seattle and the foothills of the Cascades. The trail, as proposed in the permit, will provide a safe walking and biking route through Sammamish. Please support the proposed trail widths, which reflect industry standards (AASHTO).

A 12ft trail with 2ft shoulders will create a safe trail with space for the various different uses of the trail... from running to riding a bike. Please approve the permit with the trail widths as proposed.

Ensuring crossing priority for the trail is an important safety issue. Giving priority to the trail when roads and driveways cross the path will be intuitive for all users, whether in a vehicle, on foot, or on a bike. The trail alignment, as proposed in the permit, provides sight lines for good approach visibility for people on the trail and people crossing the trail.

I live across the street from the trail. I am disabled and would be able to use the trail when improved for access to all. Please approve the permit, as proposed, with expediency.

Kathleen Swanson 3500 E Lake Sammamish Parkway SE Unit 3-201 Sammamish, WA 98075 4254435942

From: Donahue, Kelly <Kelly.Donahue@kingcounty.gov>

Sent: Monday, January 23, 2017 3:06 PM

To: prattk993@earthlink.net; Lindsey Ozbolt; Auld, Gina; Jenny Bailey; Priya Singh; Samantha

DeMars-Hanson; rreyes@prrbiz.com

**Subject:** FW: Please Approve the Permit for Segment 2B of the ELST

Thank you for your email. I am forwarding this email to the city of Sammamish planner assigned to the project, Lindsey Ozbolt, so it will be included in the comment record for the Substantial Shoreline Development Permit comment period for the ELST South Sammamish B Segment.

----Original Message-----

From: Ken Pratt [mailto:prattk993@earthlink.net]

Sent: Saturday, January 21, 2017 9:31 AM

To: Donahue, Kelly

Subject: Please Approve the Permit for Segment 2B of the ELST

Dear

Dear city of Sammamish,

I'm writing to express my support for completing the ELST and approving permit SSDP2016-00415.

We've been waiting years for this path along east Lake Sammamish to be completed to improve safety and usability for everyone, including the lakeshore landowners.

I wish those landowners would realize that a nice, relatively quiet trail is a much better outcome than the city or county deciding that if they cannot build a public trail, maybe they should run light rail on that corridor. I bet given that choice, this trail would be approved in an instant

Please approve the permit, as submitted.

Approval of the permit will advance completion of the 44 mile regional trail system between Seattle and the foothills of the Cascades. The trail, as proposed in the permit, will provide a safe walking and biking route through Sammamish. Please support the proposed trail widths, which reflect industry standards (AASHTO).

A 12ft trail with 2ft shoulders will create a safe trail with space for the various different uses... from people running to people riding a bike. Please approve the permit, including the proposed width of the trail.

Ensuring crossing priority for the trail is an important safety issue. Giving priority to the trail when roads and driveways cross the path will be intuitive for all users. The trail alignment, as proposed in the permit, provides sight lines for good visibility for people on the trail and people crossing the trail at trail intersections.

Please approve the permit, as proposed, with expediency.

Sincerely,

Ken Pratt 4125 187th Ave SE Issaquah, WA 98027 2066597048

From:	Donahue, Kelly < Kelly. Donahue@kingcounty.gov>
-------	---

Sent: Monday, January 23, 2017 5:44 PM

To: ljallasia@gmail.com; Lindsey Ozbolt; Auld, Gina; Jenny Bailey; Priya Singh; Samantha

DeMars-Hanson; rreyes@prrbiz.com

**Subject:** FW: Please Approve the Permit for Segment 2B of the ELST

Thank you for your email. I am forwarding this email to the city of Sammamish planner assigned to the project, Lindsey Ozbolt, so it will be included in the comment record for the Substantial Shoreline Development Permit comment period for the ELST South Sammamish B Segment.

----Original Message-----

From: Linda Allasia [mailto:ljallasia@gmail.com]

Sent: Monday, January 23, 2017 5:03 PM

To: Donahue, Kelly

Subject: Please Approve the Permit for Segment 2B of the ELST

Dear

Dear city of Sammamish,

I'm writing to express my support for completing the ELST and approving permit SSDP2016-00415.

If I'm remembering correctly, this area used to be railroad tracks. When the railway was no longer used, it became a trail for walkers. Eventually, it became paved and perfect for walkers & bike riders of all ages. It promotes healthy habits we so desperately need. Having the natural areas on each side adds to the calm and peacefulness of this trail.

Please approve the trail permit, as submitted, so that users of all ages and abilities can safely use the trail. A trail built to national standards (AASHTO), that is 12 ft, plus gravel shoulders, will allow for safe use by a variety of different users, including people who walk and bike.

As proposed in the permit, priority at trail crossings should be given to the trail and trail users. Consistent crossing priority is intuitive and safe for users of both the trail and the driveways and roads that cross the trail.

When complete, the trail will be an even greater community amenity than in it's interim state, and will provide a safe option for people who bike to travel to and through Sammamish. Please complete the trail.

Sincerely,

Linda Allasia 10503 165th PI NE Redmond, WA 98052 4258851026

for the ELST South Sammamish B Segment.

From:

Sent:

**Subject:** 

Sincerely,

Leo Smale

15515 NE 60th Street

To:

Original Message From: Leo Smale [mailto:leosmale@hotmail.com] Sent: Monday, January 23, 2017 1:57 PM To: Donahue, Kelly Subject: Please Approve the Permit for Segment 2B of the ELST
Dear
Dear city of Sammamish,
I'm writing to express my support for completing the ELST and approving permit SSDP2016-00415.
About eight years ago, at the age of 62, my lifetime running career was brought to an end by a hip injury. I was determined NOT to spend the rest of my life "resting" and entered the STP, fully conscious of all the training commitments required.
Three times round Lake Sammamish plus the distance to and from my home is almost precisely 50 miles, the most convenient route for my training. But also the most dangerous. I rode it between fifteen and twenty times over a period of three months and came close to being a traffic accident statistic half a dozen times.
Please approve the trail permit, as submitted, so that users of all ages and abilities can safely use the trail. A trail built to national standards (AASHTO), that is 12 ft, plus gravel shoulders, will allow for safe use by a variety of different users, including people who walk and bike.
As proposed in the permit, priority at trail crossings should be given to the trail and trail users. Consistent crossing priority is intuitive and safe for users of both the trail and the driveways and roads that cross the trail.
When complete, the trail will be an even greater community amenity than in it's interim state, and will provide a safe option for people who bike to travel to and through Sammamish. Please complete the trail.

Donahue, Kelly < Kelly. Donahue@kingcounty.gov>

Thank you for your email. I am forwarding this email to the city of Sammamish planner assigned to the project, Lindsey Ozbolt, so it will be included in the comment record for the Substantial Shoreline Development Permit comment period

FW: Please Approve the Permit for Segment 2B of the ELST

leosmale@hotmail.com; Lindsey Ozbolt; Auld, Gina; Jenny Bailey; Priya Singh; Samantha

Monday, January 23, 2017 5:49 PM

DeMars-Hanson; rreyes@prrbiz.com

Redmond, WA 98052 

From: Donahue, Kelly <Kelly.Donahue@kingcounty.gov>

**Sent:** Monday, January 23, 2017 1:38 PM

To: Lorrainevstewart@hotmail.com; Lindsey Ozbolt; Auld, Gina; Jenny Bailey; Priya Singh;

Samantha DeMars-Hanson; rreyes@prrbiz.com

**Subject:** FW: Please Approve the Permit for Segment 2B of the ELST

Thank you for your email. I am forwarding your email to the city of Sammamish planner assigned to the project, Lindsey Ozbolt, so that it will be included in the comment record for the Substantial Shoreline Development Permit comment period for the ELST South Sammamish B Segment.

----Original Message-----

From: Lorraine Stewart [mailto:Lorrainevstewart@hotmail.com]

Sent: Sunday, January 22, 2017 9:18 AM

To: Donahue, Kelly

Subject: Please Approve the Permit for Segment 2B of the ELST

Dear

Dear city of Sammamish,

I'm writing to express my support for completing the ELST and approving permit SSDP2016-00415.

Please approve the permit, as submitted.

Approval of the permit will advance completion of the 44 mile regional trail system between Seattle and the foothills of the Cascades. The trail, as proposed in the permit, will provide a safe walking and biking route through Sammamish. Please support the proposed trail widths, which reflect industry standards (AASHTO).

A 12ft trail with 2ft shoulders will create a safe trail with space for the various different uses... from people running to people riding a bike. Please approve the permit, including the proposed width of the trail.

Ensuring crossing priority for the trail is an important safety issue. Giving priority to the trail when roads and driveways cross the path will be intuitive for all users. The trail alignment, as proposed in the permit, provides sight lines for good visibility for people on the trail and people crossing the trail at trail intersections.

I am a cyclist and runner who frequently uses the trail. I ride and run all year. When it's wet, the unfinished section of the trail becomes challenging and, in the case of cycling, dangerous.

The trail is an important alternative to riding on East Lake Sammamish Parkway. I was hit from behind by a car while I was riding in Bellevue in April 2016 and was hospitalized with serious injuries. My recovery took months. Some of my injuries are permanent. I have been able to return to riding and running on the road, but I have a deep appreciation for the fear some people have of being on the road on a bicycle. Completing the pavement of the trail will provide safe passage for walkers, runners, and cyclists, including families with children.

Please approve the permit, as proposed, with expediency.

Sincerely,

Lorraine Stewart 22152 SE 41st Lane Issaquah, WA 98029

Lorraine Stewart 22152 SE 41st Lane Issaquah, WA 98029 702-497-7761

From: Donahue, Kelly <Kelly.Donahue@kingcounty.gov>

Sent: Monday, January 23, 2017 5:38 PM

To: Lawrence Williams; Lindsey Ozbolt; Auld, Gina; Jenny Bailey; Priya Singh; Samantha

DeMars-Hanson; rreyes@prrbiz.com

**Subject:** FW: Please Approve the Permit for Segment 2B of the ELST

Thank you for your email. I am forwarding this email to the city of Sammamish planner assigned to the project, Lindsey Ozbolt, so it will be included in the comment record for the Substantial Shoreline Development Permit comment period for the ELST South Sammamish B Segment.

----Original Message-----

From: Lawrence Williams [mailto:larry.williams@otis.com]

Sent: Saturday, January 21, 2017 5:20 PM

To: Donahue, Kelly

Subject: Please Approve the Permit for Segment 2B of the ELST

Dear

Dear city of Sammamish,

I'm writing to express my support for completing the ELST and approving permit SSDP2016-00415.

Please approve the permit, as submitted.

Approval of the permit will advance completion of the 44 mile regional trail system between Seattle and the foothills of the Cascades. The trail, as proposed in the permit, will provide a safe walking and biking route through Sammamish. Please support the proposed trail widths, which reflect industry standards (AASHTO).

A 12ft trail with 2ft shoulders will create a safe trail with space for the various different uses of the trail... from running to riding a bike. Please approve the permit with the trail widths as proposed.

Ensuring crossing priority for the trail is an important safety issue. Giving priority to the trail when roads and driveways cross the path will be intuitive for all users, whether in a vehicle, on foot, or on a bike. The trail alignment, as proposed in the permit, provides sight lines for good approach visibility for people on the trail and people crossing the trail.

Please approve the permit, as proposed, with expediency.

Lawrence Williams 3160 233rd Place SE Sammamish, WA 98075 2063911115

From: Donahue, Kelly <Kelly.Donahue@kingcounty.gov>

Sent: Monday, January 23, 2017 5:39 PM

To: Lawrence Williams; Lindsey Ozbolt; Auld, Gina; Jenny Bailey; Priya Singh; Samantha

DeMars-Hanson; rreyes@prrbiz.com

**Subject:** FW: Please Approve the Permit for Segment 2B of the ELST

Thank you for your email. I am forwarding this email to the city of Sammamish planner assigned to the project, Lindsey Ozbolt, so it will be included in the comment record for the Substantial Shoreline Development Permit comment period for the ELST South Sammamish B Segment.

----Original Message-----

From: Lawrence Williams [mailto:larry.williams@otis.com]

Sent: Saturday, January 21, 2017 5:21 PM

To: Donahue, Kelly

Subject: Please Approve the Permit for Segment 2B of the ELST

Dear

Dear city of Sammamish,

I'm writing to express my support for completing the ELST and approving permit SSDP2016-00415.

Please approve the trail permit, as submitted, so that users of all ages and abilities can safely use the trail. A trail built to national standards (AASHTO), that is 12 ft, plus gravel shoulders, will allow for safe use by a variety of different users, including people who walk and bike.

As proposed in the permit, priority at trail crossings should be given to the trail and trail users. Consistent crossing priority is intuitive and safe for users of both the trail and the driveways and roads that cross the trail.

When complete, the trail will be an even greater community amenity than in it's interim state, and will provide a safe option for people who bike to travel to and through Sammamish. Please complete the trail.

Sincerely,

Lawrence Williams 3160 233rd Place SE Sammamish, WA 98075 2063911115

Lawrence Williams

From: Sent: To:	Donahue, Kelly <kelly.donahue@kingcounty.gov> Monday, January 23, 2017 5:39 PM Lawrence Williams; Lindsey Ozbolt; Auld, Gina; Jenny Bailey; Priya Singh; Samantha DeMars-Hanson; rreyes@prrbiz.com</kelly.donahue@kingcounty.gov>
Subject:	FW: Please Approve the Permit for Segment 2B of the ELST
	rwarding this email to the city of Sammamish planner assigned to the project, Lindsey ne comment record for the Substantial Shoreline Development Permit comment period Segment.
Original Message From: Lawrence Williams [mailto: Sent: Saturday, January 21, 2017 To: Donahue, Kelly	5:38 PM
Subject: Please Approve the Perm	lit for Segment 2B of the ELST
Dear	
Dear city of Sammamish,	
My name is Larry Williams, I'm wi 00415.	riting to express my support for completing the ELST and approving permit SSDP2016-
Please approve the trail permit, as submitted, so that users of all ages and abilities can safely use the trail. A trail built to national standards (AASHTO), that is 12 ft, plus gravel shoulders, will allow for safe use by a variety of different users, including people who walk and bike.	
This point regarding the safety of a designated trail and one which provides a buffer between an ever distracted driving public is very personal for me. In mid 2016 I was riding my bike coming home from Marymoor park heading back towards Thompson hill, I experience an accident that could have ended my life. To summarize the event, I had transitioned from the paved trial section to the roadway adjacent to the automobile traffic, as I traveled along within the painted area on the side of the road, I made contact with a hubcap that fell off a vehicle as it traveled by. I was fortunate that when the resulting crash occurred I hit a guardrail and flipped off the side of the road out traffic. I sustained 3 broken ribs and damage to my neck, the latter of which remains a daily pain I still endure.	
As proposed in the permit, priority at trail crossings should be given to the trail and trail users. Consistent crossing priority is intuitive and safe for users of both the trail and the driveways and roads that cross the trail.	
When complete, the trail will be an even greater community amenity than in it's interim state, and will provide a safe option for people who bike to travel to and through Sammamish. Please complete the trail.	
Sincerely,	

3160 233rd Place SE Sammamish, WA 98075 2063911115

From: Donahue, Kelly <Kelly.Donahue@kingcounty.gov>

**Sent:** Monday, January 23, 2017 12:02 PM

To: Lindsey Ozbolt; Auld, Gina; Jenny Bailey; Priya Singh; Samantha DeMars-Hanson;

rreyes@prrbiz.com; mark\_coleman@charter.net

**Subject:** FW: Please Approve the Permit for Segment 2B of the ELST

Thank you for your email. I am forwarding your email to the city of Sammamish planner assigned to the project, Lindsey Ozbolt, so that it will be included in the comment record for the Substantial Shoreline Development Permit comment period for the ELST South Sammamish B Segment.

----Original Message-----

From: Mark Coleman [mailto:mark coleman@charter.net]

Sent: Monday, January 23, 2017 10:13 AM

To: Donahue, Kelly

Subject: Please Approve the Permit for Segment 2B of the ELST

Dear

Dear City of Sammamish,

I'm writing to express my support for completing the ELST and approving permit SSDP2016-00415.

Please approve the permit, as submitted.

Approval of the permit will advance completion of the 44 mile regional trail system between Seattle and the foothills of the Cascades. The trail, as proposed in the permit, will provide a safe walking and biking route through Sammamish. Please support the proposed trail widths, which reflect industry standards (AASHTO).

A 12ft trail with 2ft shoulders will create a safe trail with space for the various different uses of the trail... from running to riding a bike. Please approve the permit with the trail widths as proposed.

Ensuring crossing priority for the trail is an important safety issue. Giving priority to the trail when roads and driveways cross the path will be intuitive for all users, whether in a vehicle, on foot, or on a bike. The trail alignment, as proposed in the permit, provides sight lines for good approach visibility for people on the trail and people crossing the trail.

I ride along East Lake Sammamish Blvd regularly where there is no trail. This portion of the roadway has narrow shoulders and frequently has motorists exceeding the speed limit. This makes using the roadway unsafe. A completed trail will make bicycle and auto safety paramount.

Please approve the permit, as proposed, with expediency.

Kindest Regards,

Mark Coleman

Mark Coleman 4260 Crestwood PL Mercer island, WA 98040 6103165868

From: Donahue, Kelly <Kelly.Donahue@kingcounty.gov>

Sent: Monday, January 23, 2017 5:34 PM

To: mentin@hotmail.com; Lindsey Ozbolt; Auld, Gina; Jenny Bailey; Priya Singh; Samantha

DeMars-Hanson; rreyes@prrbiz.com

**Subject:** FW: Please Approve the Permit for Segment 2B of the ELST

Thank you for your email. I am forwarding this email to the city of Sammamish planner assigned to the project, Lindsey Ozbolt, so it will be included in the comment record for the Substantial Shoreline Development Permit comment period for the ELST South Sammamish B Segment.

----Original Message-----

From: Michael Entin [mailto:mentin@hotmail.com]

Sent: Saturday, January 21, 2017 4:34 PM

To: Donahue, Kelly

Subject: Please Approve the Permit for Segment 2B of the ELST

Dear

Dear city of Sammamish,

I'm writing to express my support for completing the ELST and approving permit SSDP2016-00415.

Please approve the permit, as submitted.

I use the trail for roller skating and bicycling. Having the trail finished and connected increases the usability of the trail and attractiveness of the Sammamish City, so I'll likely spend more time and money in Sammamish if the trail is completed full. Having the full width trail is very important too, as it provides safety for different kinds of activities. I can personally attest this by being both roller skater and cyclist. If the trail is completed as submitted, I'll likely be there with my baby's stroller as well.

Approval of the permit will advance completion of the 44 mile regional trail system between Seattle and the foothills of the Cascades. The trail, as proposed in the permit, will provide a safe walking and biking route through Sammamish. Please support the proposed trail widths, which reflect industry standards (AASHTO).

A 12ft trail with 2ft shoulders will create a safe trail with space for the various different uses of the trail... from running to riding a bike. Please approve the permit with the trail widths as proposed.

Ensuring crossing priority for the trail is an important safety issue. Giving priority to the trail when roads and driveways cross the path will be intuitive for all users, whether in a vehicle, on foot, or on a bike. The trail alignment, as proposed in the permit, provides sight lines for good approach visibility for people on the trail and people crossing the trail.

Please approve the permit, as proposed, with expediency.

Michael Entin 16236 NE 98th ST Redmond, WA 98052 4255222871

From: Donahue, Kelly <Kelly.Donahue@kingcounty.gov>

Sent: Monday, January 23, 2017 3:05 PM

To: mamalia@gmail.com; Lindsey Ozbolt; Auld, Gina; Jenny Bailey; Priya Singh; Samantha

DeMars-Hanson; rreyes@prrbiz.com

**Subject:** FW: Please Approve the Permit for Segment 2B of the ELST

Thank you for your email. I am forwarding this email to the city of Sammamish planner assigned to the project, Lindsey Ozbolt, so it will be included in the comment record for the Substantial Shoreline Development Permit comment period for the ELST South Sammamish B Segment.

----Original Message-----

From: Malia Kawaguchi [mailto:mamalia@gmail.com]

Sent: Saturday, January 21, 2017 9:29 AM

To: Donahue, Kelly

Subject: Please Approve the Permit for Segment 2B of the ELST

Dear

Dear city of Sammamish,

Please, please, please approve completing the ELST and permit SSDP2016-00415.

My family and I live in Redmond, and I work in Klahanie, so I know this area of East Lake Sam well. A completed trail would allow us to traverse the entire east coast of the lake on our bikes, putting us right in the area of local businesses when hungry, thirsty, and tired. :)

I understand that the voices of the NIMBYs can be very loud and very angry. But this trail is important to far more people than the 20 something homeowners impacted. This trail can be the lifeblood of the entire eastside. The ability to ride safely from deep Issaquah to Seattle would be amazing! Thinking into the future, this would be an incredible bow on the wonderful present that is our east of the lake community.

Now to the standard boring factual info....

\*\*\*

Please approve the trail permit, as submitted, so that users of all ages and abilities can safely use the trail. A trail built to national standards (AASHTO), that is 12 ft, plus 2 ft gravel shoulders, will allow for safe use by a variety of different users, including people who walk and bike.

As proposed in the permit, priority at trail crossings should be given to the trail and trail users. Consistent crossing priority is intuitive and safe for users of both the trail and the driveways and roads that cross the trail.

When complete, the trail will be an even greater community amenity, and provide a safe option for people who bike to travel to and through Sammamish. Please complete the trail.

\*\*\*\*

Thank you again for your time and consideration,

Malia Kawaguchi

mamalia@gmail.com

Malia Kawaguchi 9156 162nd Place NE Redmond, WA 98052 425-702-6398

From: Donahue, Kelly <Kelly.Donahue@kingcounty.gov>

Sent: Monday, January 23, 2017 2:22 PM

To: makelsey@comcast.net; Lindsey Ozbolt; Auld, Gina; Priya Singh; Samantha DeMars-

Hanson; rreyes@prrbiz.com

**Subject:** FW: Sammamish Taxpayer Support for the Permit for Segment 2B of the ELST

Thank you for your email. I am forwarding this email to the city of Sammamish planner assigned to the project, Lindsey Ozbolt, so it will be included in the comment record for the Substantial Shoreline Development Permit comment period for the ELST South Sammamish B Segment.

----Original Message-----

From: Melanie Kelsey [mailto:makelsey@comcast.net]

Sent: Saturday, January 21, 2017 8:20 AM

To: Donahue, Kelly

Subject: Sammamish Taxpayer Support for the Permit for Segment 2B of the ELST

Dear

Dear City of Sammamish Council members & Staff,

I am a Sammamish resident, home owner and taxpayer and I am writing to express my support for completing the ELST and approving permit SSDP2016-00415.

I use the trail for recreational group biking and it is an excellent way to be active while staying off the very busy East Lk Sammamish Parkway. Families are strong users of this trail as it gives a great way for everyone to enjoy OUR resources. And this is OUR resource, it does not belong exclusively to any one group of people (i.e. homeowners).

Approval of the permit will advance completion of the 44 mile regional trail system between Seattle and the foothills of the Cascades. The trail, as proposed in the permit, will provide a safe walking and biking route through Sammamish and support industry standards (AASHTO). A 12ft trail with 2ft shoulders will create a safe trail with space for all if the various different uses... from people running to people riding a bike.

Ensuring crossing priority for the trail is an important safety issue. Giving priority to the trail when roads and driveways cross the path will be intuitive for all users. The trail alignment, as proposed in the permit, provides sight lines for good visibility for people on the trail and people crossing the trail at trail intersections.

Please approve the permit, as proposed, with expediency.

Sincerely,

Melanie Kelsey 4325 Issaquah Pine Lk Rd SE #703 Sammamish, WA 98075 2064193209

From: Donahue, Kelly <Kelly.Donahue@kingcounty.gov>

Sent: Monday, January 23, 2017 1:40 PM

To: mkradin@gmail.com; Lindsey Ozbolt; Auld, Gina; Jenny Bailey; Priya Singh; Samantha

DeMars-Hanson; rreyes@prrbiz.com

**Subject:** FW: Please Approve the Permit for Segment 2B of the ELST

Thank you for your email. I am forwarding your email to the city of Sammamish planner assigned to the project, Lindsey Ozbolt, so that it will be included in the comment record for the Substantial Shoreline Development Permit comment period for the ELST South Sammamish B Segment.

----Original Message-----

From: Martin Kradin [mailto:mkradin@gmail.com]

Sent: Saturday, January 21, 2017 6:15 AM

To: Donahue, Kelly

Subject: Please Approve the Permit for Segment 2B of the ELST

Dear

Dear city of Sammamish,

I'm writing to express my support for completing the ELST and approving permit SSDP2016-00415.

I'm a retired resident who loves to ride my bike around Lake Sammamish and use the trail where available for safety reasons.

I also like to trailer my inflatable SUP behind my bike to get to the new Lake Sammamish Landing. That section of the trail from Inglewood Hill Rd. to the Landing is not finished forcing me to use the street which is a safety concern during high traffic times.

We all need to get together and overcome whatever is preventing the competition of the Lake Trail.

Please approve the permit, as submitted.

Approval of the permit will advance completion of the 44 mile regional trail system between Seattle and the foothills of the Cascades. The trail, as proposed in the permit, will provide a safe walking and biking route through Sammamish. Please support the proposed trail widths, which reflect industry standards (AASHTO).

A 12ft trail with 2ft shoulders will create a safe trail with space for the various different uses of the trail... from running to riding a bike. Please approve the permit with the trail widths as proposed.

Ensuring crossing priority for the trail is an important safety issue. Giving priority to the trail when roads and driveways cross the path will be intuitive for all users, whether in a vehicle, on foot, or on a bike. The trail alignment, as proposed in the permit, provides sight lines for good approach visibility for people on the trail and people crossing the trail.

Please approve the permit, as proposed, with expediency.

Martin Kradin 23131 NE 8th Pl Sammamish, WA 98074 2062258888

From: Donahue, Kelly <Kelly.Donahue@kingcounty.gov>

Sent: Monday, January 23, 2017 1:34 PM

**To:** marizelsmiller@kmmiller.net; Lindsey Ozbolt; Auld, Gina; Jenny Bailey; Priya Singh;

Samantha DeMars-Hanson; rreyes@prrbiz.com

**Subject:** FW: Please Approve the Permit for Segment 2B of the ELST

Thank you for your email. I am forwarding your email to the city of Sammamish planner assigned to the project, Lindsey Ozbolt, so that it will be included in the comment record for the Substantial Shoreline Development Permit comment period for the ELST South Sammamish B Segment.

----Original Message-----

From: Marizel Miller [mailto:marizelsmiller@kmmiller.net]

Sent: Sunday, January 22, 2017 2:07 PM

To: Donahue, Kelly

Subject: Please Approve the Permit for Segment 2B of the ELST

Dear

Dear city of Sammamish,

I'm writing to express my support for completing the ELST and approving permit SSDP2016-00415.

Please approve the permit, as submitted.

Approval of the permit will advance completion of the 44 mile regional trail system between Seattle and the foothills of the Cascades. The trail, as proposed in the permit, will provide a safe walking and biking route through Sammamish. Please support the proposed trail widths, which reflect industry standards (AASHTO).

A 12ft trail with 2ft shoulders will create a safe trail with space for the various different uses of the trail... from running to riding a bike. Please approve the permit with the trail widths as proposed.

Ensuring crossing priority for the trail is an important safety issue. Giving priority to the trail when roads and driveways cross the path will be intuitive for all users, whether in a vehicle, on foot, or on a bike. The trail alignment, as proposed in the permit, provides sight lines for good approach visibility for people on the trail and people crossing the trail.

Please approve the permit, as proposed, with expediency.

I enjoy riding my bike at the East Lake Sammamish Trail because it's a safe trail and the views of Lake Sammamish are beautiful.

Sincerely,

Marizel S. Miller Ride Leader for Cascade Bicycle Club

Marizel Miller 18423 SE 286th St Kent, WA 98042 

From: Donahue, Kelly <Kelly.Donahue@kingcounty.gov>

Sent: Monday, January 23, 2017 3:02 PM

To: mark@paleyhome.com; Lindsey Ozbolt; Auld, Gina; Jenny Bailey; Priya Singh; Samantha

DeMars-Hanson; rreyes@prrbiz.com

**Subject:** FW: Please Approve the Permit for Segment 2B of the ELST

Thank you for your email. I am forwarding this email to the city of Sammamish planner assigned to the project, Lindsey Ozbolt, so it will be included in the comment record for the Substantial Shoreline Development Permit comment period for the ELST South Sammamish B Segment.

----Original Message-----

From: Mark Paley [mailto:mark@paleyhome.com]

Sent: Saturday, January 21, 2017 9:00 AM

To: Donahue, Kelly

Subject: Please Approve the Permit for Segment 2B of the ELST

Dear

Dear city of Sammamish,

I'm writing to express my support for completing the ELST and approving permit SSDP2016-00415.

I bicycle around Lake Sammamish quite frequently and am hesitant to take my family on that trail due the lack of trail that this Segment would provide. Completing this area would bring immense value and safety to this rea.

Please approve the permit, as submitted. Please approve the permit, as proposed, with expediency.

Mark Paley 18112 NE 31st St. Redmond, WA 98052 mark@paleyhome.com

From: Donahue, Kelly <Kelly.Donahue@kingcounty.gov>

Sent: Monday, January 23, 2017 1:37 PM

To: mscherting@comcast.net; Lindsey Ozbolt; Auld, Gina; Jenny Bailey; Priya Singh;

Samantha DeMars-Hanson

**Subject:** FW: Please Approve the Permit for Segment 2B of the ELST

Thank you for your email. I am forwarding your email to the city of Sammamish planner assigned to the project, Lindsey Ozbolt, so that it will be included in the comment record for the Substantial Shoreline Development Permit comment period for the ELST South Sammamish B Segment.

----Original Message-----

From: Melody Scherting [mailto:mscherting@comcast.net]

Sent: Sunday, January 22, 2017 10:16 AM

To: Donahue, Kelly

Subject: Please Approve the Permit for Segment 2B of the ELST

Dear

Dear City of Sammamish,

I'm writing to express my support for completing the ELST and approving permit SSDP2016-00415.

My husband and I have lived in this area for 28 years. I spend plenty of money up in Sammamish. I have ridden my mountain bike many times around the lake but the worst place is in Sammamish where the trail turns to gravel. It is loose gravel in places and I always fear that I may fall. It is also narrow in several places and I have to take care not to be scratched by overhanging bushes. I have also walked that area and wish that it was paved.

My husband and I have waterfront property in Entiat, WA along the Columbia River. A paved trail was put in a few years ago and flows out onto our private road so people keep on walking or cycling. All of us on our street were worried about all the people who might be invading "our territory." Guess what? Our fears were unfounded. I don't even notice them as they walk or cycle by. I feel a little embarrassed for the City of Sammamish for not completing this "jewel" of a trail. Please don't be the obstacle to a wonderful amenity.

Please approve the trail permit, as submitted, so that users of all ages and abilities can safely use the trail. A trail built to national standards (AASHTO), that is 12 ft, plus gravel shoulders, will allow for safe use by a variety of different users, including people who walk and bike.

The signs on the trail are so old and faded now that I stopped checking for updates. How great would it be to finish this wonderful trail!

Sincerely,

Melody Scherting 5022 W Lk Sammamish Pkwy SE Issaquah, WA 98027 Melody Scherting 5022 W Lk Samm. Pkwy SE Issaquah, WA 98027 4259850807

From: Donahue, Kelly <Kelly.Donahue@kingcounty.gov>

Sent: Monday, January 23, 2017 1:44 PM

**To:** nlamb@ramblinlamb.com; Lindsey Ozbolt; Auld, Gina; Jenny Bailey; Priya Singh;

Samantha DeMars-Hanson

**Subject:** FW: Please Approve the Permit for Segment 2B of the ELST

Thank you for your email. I am forwarding your email to the city of Sammamish planner assigned to the project, Lindsey Ozbolt, to be included in the comment record for the Substantial Shoreline Development Permit comment period for the ELST South Sammamish B Segment.

----Original Message-----

From: Nancy Lamb [mailto:nlamb@ramblinlamb.com]

Sent: Sunday, January 22, 2017 8:34 AM

To: Donahue, Kelly

Subject: Please Approve the Permit for Segment 2B of the ELST

Dear

Dear city of Sammamish,

I'm writing to express my support for completing the ELST and approving permit SSDP2016-00415.

Please approve the permit, as submitted.

Approval of the permit will advance completion of the 44 mile regional trail system between Seattle and the foothills of the Cascades. The trail, as proposed in the permit, will provide a safe walking and biking route through Sammamish. Please support the proposed trail widths, which reflect industry standards (AASHTO).

My husband, a disabled veteran, has few places to safely ride a recumbent trike or use his motorized wheelchair just to get some fresh air and daylight. We use the trail to stay healthy and enjoy the outdoors. There are few options for safe outdoor time when in a wheelchair or using a recumbent trike. Finishing this trail gives him more ability to stay healthy, enjoy flat outdoor trails, and be out with other outdoor enthusiasts. Yes there are other places accessible for disabled, but many have blockades at the trail head that make it impossible for his wheelchair or trike to get through.

I too ride the trail. It's not always safe to ride on the unpaved portion. While I can, I am always at risk of rocks and mud. It just needs to be finished.

Please approve the permit with the trail widths as proposed.

Ensuring crossing priority for the trail is an important safety issue. Giving priority to the trail when roads and driveways cross the path will be intuitive for all users, whether in a vehicle, on foot, or on a bike. The trail alignment, as proposed in the permit, provides sight lines for good approach visibility for people on the trail and people crossing the trail.

Please approve the permit, as proposed, with expediency.

Nancy Lamb 35905 SE Boulder Court Snoqualmie, WA 98065 425-246-8685

From: Donahue, Kelly <Kelly.Donahue@kingcounty.gov>

**Sent:** Monday, January 23, 2017 12:34 PM

To: nancy@ipcrew.com; Lindsey Ozbolt; Auld, Gina; Jenny Bailey; Priya Singh; Samantha

DeMars-Hanson; rreyes@prrbiz.com

**Subject:** FW: Please Approve the Permit for Segment 2B of the ELST

Thank you for your email. I am forwarding your email to the city of Sammamish planner assigned to the project, Lindsey Ozbolt, so that it will be included in the comment record for the Substantial Shoreline Development Permit comment period for the ELST South Sammamish B Segment.

----Original Message-----

From: Nancy Schoeggl [mailto:nancy@ipcrew.com]

Sent: Sunday, January 22, 2017 5:57 PM

To: Donahue, Kelly

Subject: Please Approve the Permit for Segment 2B of the ELST

Dear

Dear city of Sammamish,

I'm writing to express my support for completing the ELST and approving permit SSDP2016-00415.

Please approve the permit, as submitted.

Approval of the permit will advance completion of the 44 mile regional trail system between Seattle and the foothills of the Cascades. The trail, as proposed in the permit, will provide a safe walking and biking route through Sammamish. Please support the proposed trail widths, which reflect industry standards (AASHTO).

A 12ft trail with 2ft shoulders will create a safe trail with space for the various different uses of the trail... from running to riding a bike. Please approve the permit with the trail widths as proposed.

Ensuring crossing priority for the trail is an important safety issue. Giving priority to the trail when roads and driveways cross the path will be intuitive for all users, whether in a vehicle, on foot, or on a bike. The trail alignment, as proposed in the permit, provides sight lines for good approach visibility for people on the trail and people crossing the trail.

Please approve the permit, as proposed, with expediency.

Nancy Schoeggl 3830 112th Ave NE Bellevue, WA 98004 2064591477

From: Donahue, Kelly <Kelly.Donahue@kingcounty.gov>

**Sent:** Monday, January 23, 2017 1:33 PM

To: gpq2714@gmail.com; Lindsey Ozbolt; Auld, Gina; Jenny Bailey; Priya Singh; Samantha

DeMars-Hanson; rreyes@prrbiz.com

**Subject:** FW: Please Approve the Permit for Segment 2B of the ELST

Thank you for your email. I am forwarding your email to the city of Sammamish planner assigned to the project, Lindsey Ozbolt, so that it will be included in the comment record for the Substantial Shoreline Development Permit comment period for the ELST South Sammamish B Segment.

----Original Message-----

From: Paul Quinn [mailto:gpq2714@gmail.com]

Sent: Sunday, January 22, 2017 2:08 PM

To: Donahue, Kelly

Subject: Please Approve the Permit for Segment 2B of the ELST

Dear

Dear city of Sammamish,

I'm writing to express my support for completing the ELST and approving permit SSDP2016-00415.

I plan to use this often as a bike rider and my family and friends will use it as well.

Sincerely,

Paul Quinn

Paul Quinn 2714 232nd PL SE Sammamish, WA 98075 2065159165

From: Donahue, Kelly <Kelly.Donahue@kingcounty.gov>

Sent: Monday, January 23, 2017 1:45 PM

To: prurton2@comcast.net; Lindsey Ozbolt; Auld, Gina; Jenny Bailey; Priya Singh; Samantha

DeMars-Hanson; rreyes@prrbiz.com

**Subject:** FW: Please Approve the Permit for Segment 2B of the ELST

Thank you for your email. I am forwarding your email to the city of Sammamish planner assigned to the project, Lindsey Ozbolt, to be included in the comment record for the Substantial Shoreline Development Permit comment period for the ELST South Sammamish B Segment.

----Original Message-----

From: Patricia Urton [mailto:prurton2@comcast.net]

Sent: Sunday, January 22, 2017 8:27 AM

To: Donahue, Kelly

Subject: Please Approve the Permit for Segment 2B of the ELST

Dear

Dear city of Sammamish,

I'm writing to express my support for completing the ELST and approving permit SSDP2016-00415.

Please approve the permit, as submitted.

Approval of the permit will advance completion of the 44 mile regional trail system between Seattle and the foothills of the Cascades. The trail, as proposed in the permit, will provide a safe walking and biking route through Sammamish. Please support the proposed trail widths, which reflect industry standards (AASHTO).

A 12ft trail with 2ft shoulders will create a safe trail with space for the various different uses... from people running to people riding a bike. Please approve the permit, including the proposed width of the trail.

Ensuring crossing priority for the trail is an important safety issue. Giving priority to the trail when roads and driveways cross the path will be intuitive for all users. The trail alignment, as proposed in the permit, provides sight lines for good visibility for people on the trail and people crossing the trail at trail intersections.

Please approve the permit, as proposed, with expediency.

Sincerely,

Patricia Urton 17004 West hill Dr. East Bonney lake, WA 98391 2536771509

From: Donahue, Kelly < Kelly.Donahue@kingcounty.gov>

**Sent:** Monday, January 23, 2017 5:17 PM

To: pww6@comcast.net; Lindsey Ozbolt; Auld, Gina; Jenny Bailey; Priya Singh; Samantha

DeMars-Hanson; rreyes@prrbiz.com

**Subject:** FW: Please Approve the Permit for Segment 2B of the ELST

Thank you for your email. I am forwarding this email to the city of Sammamish planner assigned to the project, Lindsey Ozbolt, so it will be included in the comment record for the Substantial Shoreline Development Permit comment period for the ELST South Sammamish B Segment.

----Original Message-----

From: patrick williams [mailto:pww6@comcast.net]

Sent: Saturday, January 21, 2017 3:08 PM

To: Donahue, Kelly

Subject: Please Approve the Permit for Segment 2B of the ELST

Dear

Dear city of Sammamish,

I'm writing to express my support for completing the ELST and approving permit SSDP2016-00415.

Please approve the trail permit, as submitted, so that users of all ages and abilities can safely use the trail. A trail built to national standards (AASHTO), that is 12 ft, plus gravel shoulders, will allow for safe use by a variety of different users, including people who walk and bike.

As proposed in the permit, priority at trail crossings should be given to the trail and trail users. Consistent crossing priority is intuitive and safe for users of both the trail and the driveways and roads that cross the trail.

When complete, the trail will be an even greater community amenity than in it's interim state, and will provide a safe option for people who bike to travel to and through Sammamish. Please complete the trail.

Sincerely,

patrick williams 520 kalmia pl nw issaquah, WA 98027 4253913613

From: Donahue, Kelly <Kelly.Donahue@kingcounty.gov>

Sent: Monday, January 23, 2017 2:56 PM

To: Paramr@gmail.com; Lindsey Ozbolt; Auld, Gina; Jenny Bailey; Priya Singh; Samantha

DeMars-Hanson; rreyes@prrbiz.com

**Subject:** FW: Please Approve the Permit for Segment 2B of the ELST

Thank you for your email. I am forwarding this email to the city of Sammamish planner assigned to the project, Lindsey Ozbolt, so it will be included in the comment record for the Substantial Shoreline Development Permit comment period for the ELST South Sammamish B Segment.

----Original Message-----

From: Param Reddy [mailto:Paramr@gmail.com]

Sent: Saturday, January 21, 2017 8:34 AM

To: Donahue, Kelly

Subject: Please Approve the Permit for Segment 2B of the ELST

Dear

Dear city of Sammamish,

I'm writing to express my support for completing the ELST and approving permit SSDP2016-00415.

Please approve the permit, as submitted.

Approval of the permit will advance completion of the 44 mile regional trail system between Seattle and the foothills of the Cascades. The trail, as proposed in the permit, will provide a safe walking and biking route through Sammamish. Please support the proposed trail widths, which reflect industry standards (AASHTO).

A 12ft trail with 2ft shoulders will create a safe trail with space for the various different uses... from people running to people riding a bike. Please approve the permit, including the proposed width of the trail.

Ensuring crossing priority for the trail is an important safety issue. Giving priority to the trail when roads and driveways cross the path will be intuitive for all users. The trail alignment, as proposed in the permit, provides sight lines for good visibility for people on the trail and people crossing the trail at trail intersections.

Please approve the permit, as proposed, with expediency.

Sincerely,

Param Reddy 11055 183rd Pl NE Redmond, WA 98052 425-499-1229

From: Donahue, Kelly <Kelly.Donahue@kingcounty.gov>

**Sent:** Monday, January 23, 2017 12:18 PM

To: lonebear@ihmail.com; Lindsey Ozbolt; Auld, Gina; Jenny Bailey; Priya Singh; Samantha

DeMars-Hanson; rreyes@prrbiz.com

**Subject:** FW: Please Approve the Permit for Segment 2B of the ELST

Thank you for your email. I am forwarding your email to the city of Sammamish planner assigned to the project, Lindsey Ozbolt, so that it will be included in the comment record for the Substantial Shoreline Development Permit comment period for the ELST South Sammamish B Segment.

----Original Message-----

From: Rodney Fowler [mailto:lonebear@ihmail.com]

Sent: Sunday, January 22, 2017 9:21 PM

To: Donahue, Kelly

Subject: Please Approve the Permit for Segment 2B of the ELST

Dear

Dear city of Sammamish,

I'm writing to express my support for completing the ELST and approving permit SSDP2016-00415.

Please approve the trail permit, as submitted, so that users of all ages and abilities can safely use the trail. A trail built to national standards (AASHTO), that is 12 ft, plus 2 ft gravel shoulders, will allow for safe use by a variety of different users, including people who walk and bike.

As proposed in the permit, priority at trail crossings should be given to the trail and trail users. Consistent crossing priority is intuitive and safe for users of both the trail and the driveways and roads that cross the trail.

As a frequent user of the trail, I'm convinced that finishing the unpaved section will be a great benefit to the community and encourage safe, healthy recreational activities for all. As things stand now, I need to divert to E Lk Sammamish Pkwy rather than navigate the unpaved sections on my road bike. As an expert cyclist, this is just an inconvenience for me. However for less experienced riders or families with children, it's a real threat to their safety. For inline skaters like my wife, unpaved sections are not usable at all.

When complete, the trail will be an even greater community amenity, and provide a safe option for people who bike to travel to and through Sammamish. Please complete the trail.

Sincerely, Rodney Fowler

Rodney Fowler 3438 NE Marion Ln Issaquah, WA 98029 425-391-2183

From: Donahue, Kelly <Kelly.Donahue@kingcounty.gov>

Sent: Monday, January 23, 2017 3:20 PM

**To:** rpohara@msn.com; Lindsey Ozbolt; Auld, Gina; Jenny Bailey; Samantha DeMars-Hanson;

Priya Singh; rreyes@prrbiz.com

**Subject:** FW: Please Approve the Permit for Segment 2B of the ELST

Thank you for your email. I am forwarding this email to the city of Sammamish planner assigned to the project, Lindsey Ozbolt, so it will be included in the comment record for the Substantial Shoreline Development Permit comment period for the ELST South Sammamish B Segment.

----Original Message-----

From: Robert O'Hara [mailto:rpohara@msn.com] Sent: Saturday, January 21, 2017 12:05 PM

To: Donahue, Kelly

Subject: Please Approve the Permit for Segment 2B of the ELST

Dear

Dear city of Sammamish,

I'm writing to express my support for completing the ELST and approving permit SSDP2016-00415.

Please approve the permit, as submitted.

I am a regular user of the trail, but when I ride our tandem bicycle with my wife, we cannot use this portion of the trail, as the long-wheelbase tandem does not do well on the gravel surface.

Approval of the permit will advance completion of the 44 mile regional trail system between Seattle and the foothills of the Cascades. The trail, as proposed in the permit, will provide a safe walking and biking route through Sammamish. Please support the proposed trail widths, which reflect industry standards (AASHTO).

A 12ft trail with 2ft shoulders will create a safe trail with space for the various different uses... from people running to people riding a bike. Please approve the permit, including the proposed width of the trail.

Ensuring crossing priority for the trail is an important safety issue. Giving priority to the trail when roads and driveways cross the path will be intuitive for all users. The trail alignment, as proposed in the permit, provides sight lines for good visibility for people on the trail and people crossing the trail at trail intersections.

Please approve the permit, as proposed, with expediency.

Sincerely,

Robert O'Hara 16514 NE 44th Way Redmond, WA 98052 4258813280

From: Donahue, Kelly <Kelly.Donahue@kingcounty.gov>

**Sent:** Monday, January 23, 2017 11:55 AM

To: Lindsey Ozbolt; Auld, Gina; Samantha DeMars-Hanson; rreyes@prrbiz.com; Priya Singh;

Jenny Bailey

**Subject:** FW: Please Approve the Permit for Segment 2B of the ELST

Thank you for your email. I am forwarding your email the city of Sammamish planner assigned to the project, Lindsey Ozbolt, so that it will be included in the comment record for the Substantial Shoreline Development Permit comment period for the ELST South Sammamish B Segment.

----Original Message-----

From: Robert Sympson [mailto:robertsympson@hotmail.com]

Sent: Monday, January 23, 2017 11:19 AM

To: Donahue, Kelly

Subject: Please Approve the Permit for Segment 2B of the ELST

Dear

Dear city of Sammamish,

I'm writing to express my support for completing the ELST and approving permit SSDP2016-00415.

Please approve the permit, as submitted.

This segment is essential to providing a safe commute option for those coming from the north into the Sammamish/Issaquah area.

Approval of the permit will advance completion of the 44 mile regional trail system between Seattle and the foothills of the Cascades. The trail, as proposed in the permit, will provide a safe walking and biking route through Sammamish. Please support the proposed trail widths, which reflect industry standards (AASHTO).

A 12ft trail with 2ft shoulders will create a safe trail with space for the various different uses... from people running to people riding a bike. Please approve the permit, including the proposed width of the trail.

Ensuring crossing priority for the trail is an important safety issue. Giving priority to the trail when roads and driveways cross the path will be intuitive for all users. The trail alignment, as proposed in the permit, provides sight lines for good visibility for people on the trail and people crossing the trail at trail intersections.

Please approve the permit, as proposed, with expediency.

Sincerely,

Robert Sympson 2532 182nd St. SE Bothell, WA 98012 4254890382

From: Donahue, Kelly <Kelly.Donahue@kingcounty.gov>

**Sent:** Monday, January 23, 2017 11:57 AM

To: Lindsey Ozbolt; Auld, Gina; robertsympson@hotmail.com; Priya Singh; Samantha

DeMars-Hanson; rreyes@prrbiz.com; Jenny Bailey

**Subject:** FW: Please Approve the Permit for Segment 2B of the ELST

Apologies Mr. Sympson, I failed to include you in the original forward.

----Original Message-----From: Donahue, Kelly

Sent: Monday, January 23, 2017 11:55 AM

To: 'Lindsey Ozbolt'; Auld, Gina; 'Samantha DeMars-Hanson'; rreyes@prrbiz.com; Priya Singh; 'Jenny Bailey'

Subject: FW: Please Approve the Permit for Segment 2B of the ELST

Thank you for your email. I am forwarding your email the city of Sammamish planner assigned to the project, Lindsey Ozbolt, so that it will be included in the comment record for the Substantial Shoreline Development Permit comment period for the ELST South Sammamish B Segment.

----Original Message-----

From: Robert Sympson [mailto:robertsympson@hotmail.com]

Sent: Monday, January 23, 2017 11:19 AM

To: Donahue, Kelly

Subject: Please Approve the Permit for Segment 2B of the ELST

Dear

Dear city of Sammamish,

I'm writing to express my support for completing the ELST and approving permit SSDP2016-00415.

Please approve the permit, as submitted.

This segment is essential to providing a safe commute option for those coming from the north into the Sammamish/Issaquah area.

Approval of the permit will advance completion of the 44 mile regional trail system between Seattle and the foothills of the Cascades. The trail, as proposed in the permit, will provide a safe walking and biking route through Sammamish. Please support the proposed trail widths, which reflect industry standards (AASHTO).

A 12ft trail with 2ft shoulders will create a safe trail with space for the various different uses... from people running to people riding a bike. Please approve the permit, including the proposed width of the trail.

Ensuring crossing priority for the trail is an important safety issue. Giving priority to the trail when roads and driveways cross the path will be intuitive for all users. The trail alignment, as proposed in the permit, provides sight lines for good visibility for people on the trail and people crossing the trail at trail intersections.

Please approve the permit, as proposed, with expediency.

Sincerely,

Robert Sympson 2532 182nd St. SE Bothell, WA 98012 4254890382

From: Donahue, Kelly <Kelly.Donahue@kingcounty.gov>

Sent: Monday, January 23, 2017 2:01 PM

To: robvelez@gmail.com; Lindsey Ozbolt; Auld, Gina; Jenny Bailey; Priya Singh; Samantha

DeMars-Hanson; rreyes@prrbiz.com

**Subject:** FW: Please Approve the Permit for Segment 2B of the ELST

Thank you for your email. I am forwarding the email to the city of Sammamish planner assigned to the project, Lindsey Ozbolt, so it will be included in the comment record for the Substantial Shoreline Development Permit comment period for the ELST South Sammamish B Segment.

----Original Message-----

From: Robert Velez [mailto:robvelez@gmail.com]

Sent: Saturday, January 21, 2017 7:18 AM

To: Donahue, Kelly

Subject: Please Approve the Permit for Segment 2B of the ELST

Dear

Dear city of Sammamish,

I'm writing to express my support for completing the ELST and approving permit SSDP2016-00415.

Please approve the permit, as submitted.

Approval of the permit will advance completion of the 44 mile regional trail system between Seattle and the foothills of the Cascades. The trail, as proposed in the permit, will provide a safe walking and biking route through Sammamish. Please support the proposed trail widths, which reflect industry standards (AASHTO).

A 12ft trail with 2ft shoulders will create a safe trail with space for the various different uses of the trail... from running to riding a bike. Please approve the permit with the trail widths as proposed.

Ensuring crossing priority for the trail is an important safety issue. Giving priority to the trail when roads and driveways cross the path will be intuitive for all users, whether in a vehicle, on foot, or on a bike. The trail alignment, as proposed in the permit, provides sight lines for good approach visibility for people on the trail and people crossing the trail.

As a resident of Issaquah, this trail is vital to both my commuting to surrounding areas, but also when we use our bikes for recreation. My family enjoys having this trail which would be very helpful to keeping us happy and will one of the many reasons why we chose to live here.

Please approve the permit, as proposed, with expediency.

Thank you, Robert Velez Issaquah, WA

Robert Velez 340 W Sunset Way Issaquah, WA 98027 206.604.5809

From: Donahue, Kelly <Kelly.Donahue@kingcounty.gov>

Sent: Monday, January 23, 2017 5:54 PM

To: rs-vincent@comcast.net; Lindsey Ozbolt; Auld, Gina; Jenny Bailey; Priya Singh; Samantha

DeMars-Hanson; rreyes@prrbiz.com

**Subject:** FW: Please Approve the Permit for Segment 2B of the ELST

Thank you for your email. I am forwarding this email to the city of Sammamish planner assigned to the project, Lindsey Ozbolt, so it will be included in the comment record for the Substantial Shoreline Development Permit comment period for the ELST South Sammamish B Segment.

----Original Message-----

From: Robert Vincent [mailto:rs-vincent@comcast.net]

Sent: Saturday, January 21, 2017 9:13 PM

To: Donahue, Kelly

Subject: Please Approve the Permit for Segment 2B of the ELST

Dear

Dear City of Sammamish,

I'm writing to express my support for completing the ELST and approving permit SSDP2016-00415.

Please approve the permit, as submitted.

Approval of the permit will advance completion of the 44 mile regional trail system between Seattle and the foothills of the Cascades. The trail, as proposed in the permit, will provide a safe walking and biking route through Sammamish. Please support the proposed trail widths, which reflect industry standards (AASHTO).

A 12ft trail with 2ft shoulders will create a safe trail with space for the various different uses... from people running to people riding a bike. Please approve the permit, including the proposed width of the trail.

Ensuring crossing priority for the trail is an important safety issue. Giving priority to the trail when roads and driveways cross the path will be intuitive for all users. The trail alignment, as proposed in the permit, provides sight lines for good visibility for people on the trail and people crossing the trail at trail intersections.

My friends and I bike along the current trail and East Lake Sammamish Parkway often. Having a safe place to ride off ELSP all the way along the lake is important for our community and our families. It promotes being outdoors, exercise and healthy activity. All values we share and want to enhance in our City.

Please approve the permit, as proposed, with expediency.

Sincerely,

Robert Vincent 25500 SE 27th St Sammamish, WA 98075 4255579629

From: Donahue, Kelly <Kelly.Donahue@kingcounty.gov>

Sent: Monday, January 23, 2017 5:11 PM

To: Lindsey Ozbolt; Auld, Gina; Jenny Bailey; Priya Singh; Samantha DeMars-Hanson; Priya

Singh; rreyes@prrbiz.com

**Subject:** FW: Sammamish Trail Segment B

Lindsey,

Please include the comment received (below) with the comment record for the Substantial Shoreline Development Permit comment period for the ELST South Sammamish B Segment.

Thanks,

Kelly Donahue King County Parks 206.477.5585

From: ELST Master Plan

Sent: Thursday, January 19, 2017 1:35 PM

To: Donahue, Kelly; Auld, Gina; Leers, Monica; Nunnenkamp, Robert; llabissoniere@prrbiz.com; psingh@prrbiz.com;

rreyes@prrbiz.com; Bull, Trishah; sdemars-hanson@prrbiz.com

Subject: FW: Sammamish Trail Segment B

From: Rochelle

Sent: Thursday, January 19, 2017 1:35:05 PM (UTC-08:00) Pacific Time (US & Canada)

To: ELST Master Plan

Subject: Sammamish Trail Segment B

I do not live ON the trail, but I use it every day for walking. I am very concerned about the paving that is planned.

I would prefer this part of the trail NOT be paved as it will increase the risk of mishaps and injury to walkers and joggers like me in at least two ways:

- 1. Black ice. The paved parts of the trail can and do get icy in winter, with black ice a particular danger. On the unpaved trail, any ice that forms can be clearly seen and avoided. What will be done to ensure the paved portions of the trail are safe from black ice?
- 2. Bike speeds. Bikers have gotten faster in the last few years, even on the unpaved portions. While most of the casual bikers, who are generally slower, are good about warning with their voices or bells, many "hard core" bikers do not extend this courtesy and fly by, posing a danger to those of us walking alone and even more to those who are with unpredictable dogs even on leash.

<u>Suggestion</u>. I would like to see a clear distinction made between where pedestrians walk and where bikes are allowed to ride. Ideally, there would be a boundary, but at a minimum, I would like to see a line painted the length of the trail similar to what has been done at Green Lake in Seattle, indicating which lane is for bikes and which for those on foot.

I know accessibility and safety are a shared concern. I hope the trail will continue to be accessible to and safe for those of us who walk and run as well as to those riding bikes.

-rochelle

Rochelle Wyatt (206) 551-9219 Sammamish, WA 98075

From: Donahue, Kelly <Kelly.Donahue@kingcounty.gov>

Sent: Monday, January 23, 2017 3:11 PM

To: shiv.k.agarwal@gmail.com; Lindsey Ozbolt; Auld, Gina; Jenny Bailey; Priya Singh;

Samantha DeMars-Hanson; rreyes@prrbiz.com

**Subject:** FW: Please Approve the Permit for Segment 2B of the ELST

Thank you for your email. I am forwarding this email to the city of Sammamish planner assigned to the project, Lindsey Ozbolt, so it will be included in the comment record for the Substantial Shoreline Development Permit comment period for the ELST South Sammamish B Segment.

----Original Message-----

From: Shiv Agarwal [mailto:shiv.k.agarwal@gmail.com]

Sent: Saturday, January 21, 2017 10:39 AM

To: Donahue, Kelly

Subject: Please Approve the Permit for Segment 2B of the ELST

Dear

Dear city of Sammamish,

I'm writing to express my support for completing the ELST and approving permit SSDP2016-00415.

Please approve the permit, as submitted.

Approval of the permit will advance completion of the 44 mile regional trail system between Seattle and the foothills of the Cascades. The trail, as proposed in the permit, will provide a safe walking and biking route through Sammamish. Please support the proposed trail widths, which reflect industry standards (AASHTO).

A 12ft trail with 2ft shoulders will create a safe trail with space for the various different uses of the trail... from running to riding a bike. Please approve the permit with the trail widths as proposed.

Ensuring crossing priority for the trail is an important safety issue. Giving priority to the trail when roads and driveways cross the path will be intuitive for all users, whether in a vehicle, on foot, or on a bike. The trail alignment, as proposed in the permit, provides sight lines for good approach visibility for people on the trail and people crossing the trail.

Please approve the permit, as proposed, with expediency.

Shiv Agarwal 24026 se 13th pl sammamish, WA 98075 4258807999

From: Donahue, Kelly <Kelly.Donahue@kingcounty.gov>

Sent: Monday, January 23, 2017 5:09 PM

**To:** susan\_betts@outlook.com; Lindsey Ozbolt; Auld, Gina; Jenny Bailey; Priya Singh;

Samantha DeMars-Hanson; rreyes@prrbiz.com

**Subject:** FW: Please Approve the Permit for Segment 2B of the ELST

Thank you for your email. I am forwarding this email to the city of Sammamish planner assigned to the project, Lindsey Ozbolt, so it will be included in the comment record for the Substantial Shoreline Development Permit comment period for the ELST South Sammamish B Segment.

----Original Message-----

From: Susan Betts [mailto:susan betts@outlook.com]

Sent: Saturday, January 21, 2017 12:44 PM

To: Donahue, Kelly

Subject: Please Approve the Permit for Segment 2B of the ELST

Dear

Dear city of Sammamish,

I'm writing to express my support for completing the ELST and approving permit SSDP2016-00415.

Please approve the permit, as submitted.

In 2013, I fell off my bike in Bellevue and had to have stitches on my chin. Since then I have biked less, and only in safe roads and trails that I know will present fewer obstacles, bumps, and view blockers. I am an avid biker of the Sammamish River Trail and I use it to bike between my Redmond home and town center for shopping and the like. I also use the trail on weekends for leisure. I have only gone around the whole lake once before my accident, but would love to do it again one day under safe conditions!

Please approve the permit, as proposed, with expediency.

Susan Betts 17404 NE 40th Place Redmond, WA 98052 4255169293

From: Donahue, Kelly <Kelly.Donahue@kingcounty.gov>

Sent: Monday, January 23, 2017 5:53 PM

To: suehi@live.com; Lindsey Ozbolt; Auld, Gina; Jenny Bailey; Priya Singh; Samantha

DeMars-Hanson; rreyes@prrbiz.com

**Subject:** FW: Please Approve the Permit for Segment 2B of the ELST

Thank you for your email. I am forwarding this email to the city of Sammamish planner assigned to the project, Lindsey Ozbolt, so it will be included in the comment record for the Substantial Shoreline Development Permit comment period for the ELST South Sammamish B Segment.

----Original Message-----

From: Sue Grinius -Hill [mailto:suehi@live.com] Sent: Saturday, January 21, 2017 7:48 PM

To: Donahue, Kelly

Subject: Please Approve the Permit for Segment 2B of the ELST

Dear

Dear city of Sammamish,

I'm writing to express my support for completing the ELST and approving permit SSDP2016-00415.

Please approve the trail permit. Our family enjoys getting out on the trail for both biking and walking. We're not alone! Lots of families and individuals are out using the trail daily. But it can be tricky transitioning between areas where less developed sections exist with all sorts of patrons of varying skills and abilities. With the continued paving and widening proposed, we will all fit and be able to navigate easily.

We are so blessed to have this beautiful area to share. Let's make it safe, consistent in structural design and enable continued use by the growing number of people in our community.

Sincerely,

Sue Grinius -Hill 19706 SE 17th St Sammamish, WA 98075 4258907572

From: Donahue, Kelly <Kelly.Donahue@kingcounty.gov>

Sent: Monday, January 23, 2017 2:02 PM

To: scot.hale@gmail.com; Lindsey Ozbolt; Auld, Gina; Jenny Bailey; Priya Singh; Samantha

DeMars-Hanson; rreyes@prrbiz.com

**Subject:** FW: Please Approve the Permit for Segment 2B of the ELST

Thank you for your email. I am forwarding the email to the city of Sammamish planner assigned to the project, Lindsey Ozbolt, so it will be included in the comment record for the Substantial Shoreline Development Permit comment period for the ELST South Sammamish B Segment.

----Original Message-----

From: Scot Hale [mailto:scot.hale@gmail.com] Sent: Saturday, January 21, 2017 7:19 AM

To: Donahue, Kelly

Subject: Please Approve the Permit for Segment 2B of the ELST

Dear

Dear city of Sammamish,

I'm writing to express my support for completing the ELST and approving permit SSDP2016-00415.

Please approve the trail permit, as submitted, so that users of all ages and abilities can safely use the trail. A trail built to national standards (AASHTO), that is 12 ft, plus 2 ft gravel shoulders, will allow for safe use by a variety of different users, including people who walk and bike.

As proposed in the permit, priority at trail crossings should be given to the trail and trail users. Consistent crossing priority is intuitive and safe for users of both the trail and the driveways and roads that cross the trail.

When complete, the trail will be an even greater community amenity, and provide a safe option for people who bike to travel to and through Sammamish. Please complete the trail.

Sincerely,

Scot Hale 16713 NE 91st Street Redmond, WA 98052 3133550336

From: Donahue, Kelly <Kelly.Donahue@kingcounty.gov>

**Sent:** Monday, January 23, 2017 12:20 PM

**To:** sandeep@kanaparthi.net; Lindsey Ozbolt; Auld, Gina; Jenny Bailey; Priya Singh;

Samantha DeMars-Hanson; rreyes@prrbiz.com

**Subject:** FW: Please Approve the Permit for Segment 2B of the ELST

Thank you for your email. I am forwarding your email to the city of Sammamish planner assigned to the project, Lindsey Ozbolt, so that it will be included in the comment record for the Substantial Shoreline Development Permit comment period for the ELST South Sammamish B Segment.

----Original Message-----

From: Sandeep Kanaparthi [mailto:sandeep@kanaparthi.net]

Sent: Sunday, January 22, 2017 8:34 PM

To: Donahue, Kelly

Subject: Please Approve the Permit for Segment 2B of the ELST

Dear

Dear city of Sammamish,

I am a recreational biker. I take my kids along with me on bike rides frequently. Currently, we bike on east lake Sammamish along with rest of the traffic on the road due to incomplete lake Sammamish trail. We missed couple of accidents due to sheer luck. One of my friend is injured badly trying to avoid a truck passing by vary closely. Completion of this trail will provide everyone a safe and pleasant trail for bikers and joggers.

I'm writing to express my support for completing the ELST and approving permit SSDP2016-00415.

Please approve the permit, as submitted.

Approval of the permit will advance completion of the 44 mile regional trail system between Seattle and the foothills of the Cascades. The trail, as proposed in the permit, will provide a safe walking and biking route through Sammamish. Please support the proposed trail widths, which reflect industry standards (AASHTO).

A 12ft trail with 2ft shoulders will create a safe trail with space for the various different uses... from people running to people riding a bike. Please approve the permit, including the proposed width of the trail.

Ensuring crossing priority for the trail is an important safety issue. Giving priority to the trail when roads and driveways cross the path will be intuitive for all users. The trail alignment, as proposed in the permit, provides sight lines for good visibility for people on the trail and people crossing the trail at trail intersections.

Please approve the permit, as proposed, with expediency.

Sincerely, Sandeep Kanaparthi

Sandeep Kanaparthi

1908 251st PL SE Sammamish, WA 98075 4258852715

From: Donahue, Kelly <Kelly.Donahue@kingcounty.gov>

Sent: Monday, January 23, 2017 1:35 PM

**To:** steven.loper@hexion.com; Lindsey Ozbolt; Auld, Gina; Jenny Bailey; Priya Singh;

Samantha DeMars-Hanson; rreyes@prrbiz.com

**Subject:** FW: Please Approve the Permit for Segment 2B of the ELST

Thank you for your email. I am forwarding your email to the city of Sammamish planner assigned to the project, Lindsey Ozbolt, so that it will be included in the comment record for the Substantial Shoreline Development Permit comment period for the ELST South Sammamish B Segment.

----Original Message-----

From: Steven Loper [mailto:steven.loper@hexion.com]

Sent: Sunday, January 22, 2017 11:09 AM

To: Donahue, Kelly

Subject: Please Approve the Permit for Segment 2B of the ELST

Dear

Dear City of Sammamish,

I'm writing to express my support for completing the ELST and approving permit SSDP2016-00415.

Please approve the trail permit, as submitted, so that users of all ages and abilities can safely use the trail. A trail built to national standards (AASHTO), that is 12 ft, plus 2 ft gravel shoulders, will allow for safe use by a variety of different users, including people who walk and bike.

I frequently ride my bicycle around Lake Sammamish, and have had many close calls with cars over the years, in particular cars entering the roadway from driveways and minor streets. The trail offers an excellent opportunity to improve safety for the growing number of health-conscious individuals that live in the vicinity and could take advantage of a completed trail.

While consistency of design approach is important, I am confident the engineers can work with individual homeowners with unique situations to create solutions that will meet the design intent without posing any hardships on those affected homeowners. My belief is that the completed trail will only enhance home values by granting those homeowners adjacent to the trail immediate access to a tremendous public amenity.

As proposed in the permit, priority at trail crossings should be given to the trail and trail users wherever possible. Consistent crossing priority is intuitive and safe for users of both the trail and the driveways and roads that cross the trail.

When complete, the trail will be an even greater community amenity, and provide a safe option for people who bike to travel to and through Sammamish. Please complete the trail. Redmond and Issaquah have done their part, now let's finish the job!

Sincerely,

Steven Loper 19535 SE 51st ST Issaquah, WA 98027 425 531 0881

From: Donahue, Kelly <Kelly.Donahue@kingcounty.gov>

Sent: Monday, January 23, 2017 3:03 PM

To: Senthiln@live.com; Lindsey Ozbolt; Auld, Gina; Jenny Bailey; Priya Singh; Samantha

DeMars-Hanson; rreyes@prrbiz.com

**Subject:** FW: Please Approve the Permit for Segment 2B of the ELST

Thank you for your email. I am forwarding this email to the city of Sammamish planner assigned to the project, Lindsey Ozbolt, so it will be included in the comment record for the Substantial Shoreline Development Permit comment period for the ELST South Sammamish B Segment.

----Original Message-----

From: Senthil Nallasamy [mailto:Senthiln@live.com]

Sent: Saturday, January 21, 2017 9:13 AM

To: Donahue, Kelly

Subject: Please Approve the Permit for Segment 2B of the ELST

Dear

Dear city of Sammamish,

I'm writing to express my support for completing the ELST and approving permit SSDP2016-00415.

I work in Factoria and NEED a safe bike route to ride my bike to work. Without this trial I have to ride the road which is very unsafe with the cars.

Please approve the permit, as submitted.

Approval of the permit will advance completion of the 44 mile regional trail system between Seattle and the foothills of the Cascades. The trail, as proposed in the permit, will provide a safe walking and biking route through Sammamish. Please support the proposed trail widths, which reflect industry standards (AASHTO).

A 12ft trail with 2ft shoulders will create a safe trail with space for the various different uses of the trail... from running to riding a bike. Please approve the permit with the trail widths as proposed.

Ensuring crossing priority for the trail is an important safety issue. Giving priority to the trail when roads and driveways cross the path will be intuitive for all users, whether in a vehicle, on foot, or on a bike. The trail alignment, as proposed in the permit, provides sight lines for good approach visibility for people on the trail and people crossing the trail.

Please approve the permit, as proposed, with expediency.

Senthil Nallasamy 21530 NE 9th Pl Sammamish, WA 97074 4258361957

From: Donahue, Kelly <Kelly.Donahue@kingcounty.gov>

Sent: Monday, January 23, 2017 2:14 PM

**To:** sreenivas\_s@hotmail.com; Lindsey Ozbolt; Auld, Gina; Jenny Bailey; Priya Singh;

Samantha DeMars-Hanson; rreyes@prrbiz.com

**Subject:** FW: Please Approve the Permit for Segment 2B of the ELST

Thank you for your email. I am forwarding this email to the city of Sammamish planner assigned to the project, Lindsey Ozbolt, so it will be included in the comment record for the Substantial Shoreline Development Permit comment period for the ELST South Sammamish B Segment.

----Original Message-----

From: Sreenivas Simhadri [mailto:sreenivas s@hotmail.com]

Sent: Saturday, January 21, 2017 7:49 AM

To: Donahue, Kelly

Subject: Please Approve the Permit for Segment 2B of the ELST

Dear

Dear city of Sammamish,

I'm writing to express my support for completing the ELST and approving permit SSDP2016-00415.

Please approve the trail permit, as submitted, so that users of all ages and abilities can safely use the trail. A trail built to national standards (AASHTO), that is 12 ft, plus gravel shoulders, will allow for safe use by a variety of different users, including people who walk and bike.

As proposed in the permit, priority at trail crossings should be given to the trail and trail users. Consistent crossing priority is intuitive and safe for users of both the trail and the driveways and roads that cross the trail.

When complete, the trail will be an even greater community amenity than in it's interim state, and will provide a safe option for people who bike to travel to and through Sammamish. Please complete the trail.

Sincerely,

Sreenivas Simhadri 11504 174th CT NE Redmond, WA 98052 4254358430

From: Donahue, Kelly <Kelly.Donahue@kingcounty.gov>

**Sent:** Monday, January 23, 2017 11:54 AM

To: Lindsey Ozbolt; Auld, Gina; Jenny Bailey; Priya Singh; Samantha DeMars-Hanson;

momtomnw@comcast.net; rreyes@prrbiz.com

**Subject:** FW: Please Approve the Permit for Segment 2B of the ELST

Thank you for your email. I am forwarding your email the city of Sammamish planner assigned to the project, Lindsey Ozbolt, so that it will be included in the comment record for the Substantial Shoreline Development Permit comment period for the ELST South Sammamish B Segment.

----Original Message-----

From: Susi Tom [mailto:momtomnw@comcast.net]

Sent: Monday, January 23, 2017 11:27 AM

To: Donahue, Kelly

Subject: Please Approve the Permit for Segment 2B of the ELST

Dear

Dear city of Sammamish,

I am a 57 yr old female cyclist who thoroughly enjoys cycling the trail and avoiding the heavy car traffic on the main thoroughfare. I am a member of the Lakemont Ladies Cycling club (totally recreational) and we use the trail at least 3 days a week because one of our regular routes is from Meerwood Park to Marymoor Park, which is 25 miles round trip. We always observe the speed limit and try to be friendly and courteous to other users. We all appreciate this beautiful public space which I consider to be a GEM in our community and are so happy to see people of all ages out exercising, and enjoying nature in a safe way! It is so nice to see young children learning to ride their bikes and having plenty of width to do so. Also, it is so nice to have an uninterrupted, long trail with worthwhile destinations on both ends (shopping and restaurants in Redmond and Issaquah) and public beaches along the way. Families, commuters, and others should be able to safely walk or bike to these destinations and not have to drive a car. I think it would be ridiculous to not complete the trail! So much has been completed so far, why not just complete the whole thing? Our cycling club has to go to trouble of switching to the main road, which is disruptive and putting us back out onto the dangerous road. People will be so thankful for this lovely public space now and in years to come! I'm writing to express my support for completing the ELST and approving permit SSDP2016-00415.

Please approve the permit, as submitted.

Approval of the permit will advance completion of the 44 mile regional trail system between Seattle and the foothills of the Cascades. The trail, as proposed in the permit, will provide a safe walking and biking route through Sammamish. Please support the proposed trail widths, which reflect industry standards (AASHTO).

A 12ft trail with 2ft shoulders will create a safe trail with space for the various different uses... from people running to people riding a bike. Please approve the permit, including the proposed width of the trail.

Ensuring crossing priority for the trail is an important safety issue. Giving priority to the trail when roads and driveways cross the path will be intuitive for all users. The trail alignment, as proposed in the permit, provides sight lines for good visibility for people on the trail and people crossing the trail at trail intersections.

Please approve the permit, as proposed, with expediency.

Sincerely,

Susi Tom 4436 192nd PL SE Issaquah, WA 98027 425 503 9041

From: Donahue, Kelly <Kelly.Donahue@kingcounty.gov>

Sent: Monday, January 23, 2017 2:16 PM

**To:** goldendogy@gmail.com; Lindsey Ozbolt; Auld, Gina; Jenny Bailey; Priya Singh;

Samantha DeMars-Hanson

**Subject:** FW: Please Approve the Permit for Segment 2B of the ELST

Thank you for your email. I am forwarding this email to the city of Sammamish planner assigned to the project, Lindsey Ozbolt, so it will be included in the comment record for the Substantial Shoreline Development Permit comment period for the ELST South Sammamish B Segment.

----Original Message-----

From: Tina Anderson [mailto:goldendogy@gmail.com]

Sent: Saturday, January 21, 2017 7:58 AM

To: Donahue, Kelly

Subject: Please Approve the Permit for Segment 2B of the ELST

Dear

Dear city of Sammamish,

I'm writing to express my support for completing the ELST and approving permit SSDP2016-00415.

Please approve the permit, as submitted.

Approval of the permit will advance completion of the 44 mile regional trail system between Seattle and the foothills of the Cascades. The trail, as proposed in the permit, will provide a safe walking and biking route through Sammamish. Please support the proposed trail widths, which reflect industry standards (AASHTO).

I run and bike on this trail almost weekly. Having the trail paved would make it more accessible for those in wheelchairs and baby strollers. I value accessibility for all.

A 12ft trail with 2ft shoulders will create a safe trail with space for the various different uses of the trail... from running to riding a bike. Please approve the permit with the trail widths as proposed.

Ensuring crossing priority for the trail is an important safety issue. Giving priority to the trail when roads and driveways cross the path will be intuitive for all users, whether in a vehicle, on foot, or on a bike. The trail alignment, as proposed in the permit, provides sight lines for good approach visibility for people on the trail and people crossing the trail.

Please approve the permit, as proposed, with expediency.

Tina Anderson 837 Front St. S Issaquah, WA 98027 4253928150

From: Donahue, Kelly <Kelly.Donahue@kingcounty.gov>

Sent: Monday, January 23, 2017 1:54 PM

To: txomin@comcast.net; Lindsey Ozbolt; Auld, Gina; Jenny Bailey; Priya Singh; Samantha

DeMars-Hanson; rreyes@prrbiz.com

**Subject:** FW: Please Approve the Permit for Segment 2B of the ELST

Thank you for your email. I am forwarding your email to the city of Sammamish planner assigned to the project, Lindsey Ozbolt, to be included in the comment record for the Substantial Shoreline Development Permit comment period for the ELST South Sammamish B Segment.

----Original Message-----

From: Txomin Barturen [mailto:txomin@comcast.net]

Sent: Saturday, January 21, 2017 5:08 AM

To: Donahue, Kelly

Subject: Please Approve the Permit for Segment 2B of the ELST

Dear

Dear city of Sammamish,

I'm writing to express my support for completing the ELST and approving permit SSDP2016-00415.

I am a long time resident of Issaquah and use the ELST regularly as a pedestrian and cyclist. Having an option to not have to deal with the traffic conditions on East Lake Sammamish Parkway will improve safety for all users. I urge you to consider the needs and safety of the many over the few.

Please approve the permit, as submitted.

Approval of the permit will advance completion of the 44 mile regional trail system between Seattle and the foothills of the Cascades. The trail, as proposed in the permit, will provide a safe walking and biking route through Sammamish. Please support the proposed trail widths, which reflect industry standards (AASHTO).

A 12ft trail with 2ft shoulders will create a safe trail with space for the various different uses of the trail... from running to riding a bike. Please approve the permit with the trail widths as proposed.

Ensuring crossing priority for the trail is an important safety issue. Giving priority to the trail when roads and driveways cross the path will be intuitive for all users, whether in a vehicle, on foot, or on a bike. The trail alignment, as proposed in the permit, provides sight lines for good approach visibility for people on the trail and people crossing the trail.

Please approve the permit, as proposed, with expediency.

Txomin Barturen 68 Sunset Ct NW Issaquah, WA 98027 425-427-8846

From: Donahue, Kelly <Kelly.Donahue@kingcounty.gov>

Sent: Monday, January 23, 2017 1:57 PM

To: txomin@comcast.net; Lindsey Ozbolt; Auld, Gina; Jenny Bailey; Priya Singh; Samantha

DeMars-Hanson; rreyes@prrbiz.com

**Subject:** FW: Please Approve the Permit for Segment 2B of the ELST

Thank you for your email. I am forwarding the to the city of Sammamish planner assigned to the project, Lindsey Ozbolt, so it will be included in the comment record for the Substantial Shoreline Development Permit comment period for the ELST South Sammamish B Segment.

----Original Message-----

From: Txomin Barturen [mailto:txomin@comcast.net]

Sent: Saturday, January 21, 2017 5:08 AM

To: Donahue, Kelly

Subject: Please Approve the Permit for Segment 2B of the ELST

Dear

Dear city of Sammamish,

I'm writing to express my support for completing the ELST and approving permit SSDP2016-00415.

I am a long time resident of Issaquah and use the ELST regularly as a pedestrian and cyclist. Having an option to not have to deal with the traffic conditions on East Lake Sammamish Parkway will improve safety for all users. I urge you to consider the needs and safety of the many over the few.

Please approve the permit, as submitted.

Approval of the permit will advance completion of the 44 mile regional trail system between Seattle and the foothills of the Cascades. The trail, as proposed in the permit, will provide a safe walking and biking route through Sammamish. Please support the proposed trail widths, which reflect industry standards (AASHTO).

A 12ft trail with 2ft shoulders will create a safe trail with space for the various different uses of the trail... from running to riding a bike. Please approve the permit with the trail widths as proposed.

Ensuring crossing priority for the trail is an important safety issue. Giving priority to the trail when roads and driveways cross the path will be intuitive for all users, whether in a vehicle, on foot, or on a bike. The trail alignment, as proposed in the permit, provides sight lines for good approach visibility for people on the trail and people crossing the trail.

Please approve the permit, as proposed, with expediency.

Txomin Barturen 68 Sunset Ct NW Issaquah, WA 98027 425-427-8846

From: Donahue, Kelly <Kelly.Donahue@kingcounty.gov>

**Sent:** Monday, January 23, 2017 1:43 PM

To: tnappen@comcast.net; Lindsey Ozbolt; Auld, Gina; Jenny Bailey; Priya Singh; Samantha

DeMars-Hanson; rreyes@prrbiz.com

**Subject:** FW: Please Approve the Permit for Segment 2B of the ELST

Thank you for your email. I am forwarding your email to the city of Sammamish planner assigned to the project, Lindsey Ozbolt, to be included in the comment record for the Substantial Shoreline Development Permit comment period for the ELST South Sammamish B Segment.

----Original Message-----

From: Tim Nappen [mailto:tnappen@comcast.net]

Sent: Sunday, January 22, 2017 8:46 AM

To: Donahue, Kelly

Subject: Please Approve the Permit for Segment 2B of the ELST

Dear

Dear city of Sammamish,

I use this trail weekly for training and commuting between Redmond and Issaquah and back as it provides a much safer way to bike versus using East Lake Sammamish Way.

I'm writing to express my support for completing the ELST and approving permit SSDP2016-00415.

Please approve the permit, as submitted.

Approval of the permit will advance completion of the 44 mile regional trail system between Seattle and the foothills of the Cascades. The trail, as proposed in the permit, will provide a safe walking and biking route through Sammamish. Please support the proposed trail widths, which reflect industry standards (AASHTO).

A 12ft trail with 2ft shoulders will create a safe trail with space for the various different uses... from people running to people riding a bike. Please approve the permit, including the proposed width of the trail.

Ensuring crossing priority for the trail is an important safety issue. Giving priority to the trail when roads and driveways cross the path will be intuitive for all users. The trail alignment, as proposed in the permit, provides sight lines for good visibility for people on the trail and people crossing the trail at trail intersections.

Please approve the permit, as proposed, with expediency.

Sincerely,

Tim Nappen 10720 151st Ct NE Redmond, WA 98052

Tim Nappen

10720 151st Ct NE Redmond, WA 98052 425-885-3391

From: Donahue, Kelly <Kelly.Donahue@kingcounty.gov>

Sent: Monday, January 23, 2017 3:09 PM

To: tqruns@att.net; Lindsey Ozbolt; Auld, Gina; Jenny Bailey; Priya Singh; Samantha DeMars-

Hanson; rreyes@prrbiz.com

**Subject:** FW: Please Approve the Permit for Segment 2B of the ELST

Thank you for your email. I am forwarding this email to the city of Sammamish planner assigned to the project, Lindsey Ozbolt, so it will be included in the comment record for the Substantial Shoreline Development Permit comment period for the ELST South Sammamish B Segment.

----Original Message-----

From: Timothy Quinn [mailto:tqruns@att.net] Sent: Saturday, January 21, 2017 9:58 AM

To: Donahue, Kelly

Subject: Please Approve the Permit for Segment 2B of the ELST

Dear

Dear city of Sammamish,

I'm writing to express my support for completing the ELST and approving permit SSDP2016-00415.

Please approve the trail permit, as submitted, so that users of all ages and abilities can safely use the trail. A trail built to national standards (AASHTO), that is 12 ft, plus gravel shoulders, will allow for safe use by a variety of different users, including people who walk and bike.

As proposed in the permit, priority at trail crossings should be given to the trail and trail users. Consistent crossing priority is intuitive and safe for users of both the trail and the driveways and roads that cross the trail.

When complete, the trail will be an even greater community amenity than in it's interim state, and will provide a safe option for people who bike to travel to and through Sammamish. Please complete the trail.

My wife and I ride our bikes and walk on the trail. When we ride, we have to put on the road. We feel much safer on the trail. We would like to take our grandchildren biking with us but we won't take them on the highway.

Sincerely,

Timothy Quinn 15866 NE 93rd Way Redmond, WA 98052 209-606-6324

From: Donahue, Kelly <Kelly.Donahue@kingcounty.gov>

**Sent:** Monday, January 23, 2017 3:19 PM

To: bicycle@kwailan.com; Lindsey Ozbolt; Auld, Gina; Priya Singh; Samantha DeMars-

Hanson; rreyes@prrbiz.com

**Subject:** FW: Approve the Sammamish East Lake Trail Permit

Thank you for your email. I am forwarding this email to the city of Sammamish planner assigned to the project, Lindsey Ozbolt, so it will be included in the comment record for the Substantial Shoreline Development Permit comment period for the ELST South Sammamish B Segment.

----Original Message-----

From: Thomas Wissler [mailto:bicycle@kwailan.com]

Sent: Saturday, January 21, 2017 10:52 AM

To: Donahue, Kelly

Subject: Approve the Sammamish East Lake Trail Permit

Dear

Dear Sammamish City Council,

Please approve the permit to complete the East Lake Sammamish trail. My family and I have enjoyed the completed portions and appreciate the safety they provide. Without the completion we are forced to ride on the road segments and are exposed to much greater risks and hazards.

Please approve the permit, as submitted, for the greater good of the community.

Sincerely,

**Thomas Wissler** 

Thomas Wissler 1922 202nd PL SE Sammamish, WA 98075 425-369-9701

From: Donahue, Kelly <Kelly.Donahue@kingcounty.gov>

Sent: Monday, January 23, 2017 3:10 PM

**To:** taozengwa@hotmail.com; Lindsey Ozbolt; Auld, Gina; Jenny Bailey; Priya Singh;

Samantha DeMars-Hanson; rreyes@prrbiz.com

**Subject:** FW: Please Approve the Permit for Segment 2B of the ELST

Thank you for your email. I am forwarding this email to the city of Sammamish planner assigned to the project, Lindsey Ozbolt, so it will be included in the comment record for the Substantial Shoreline Development Permit comment period for the ELST South Sammamish B Segment.

----Original Message-----

From: Tao Zeng [mailto:taozengwa@hotmail.com]

Sent: Saturday, January 21, 2017 10:10 AM

To: Donahue, Kelly

Subject: Please Approve the Permit for Segment 2B of the ELST

Dear

Dear city of Sammamish,

I'm writing to express my support for completing the ELST and approving permit SSDP2016-00415.

As a long time resisdent of Sammamish, I am doing my daily commute on my bicycle between the plateau and Bellevue (as the wheather permitted). Most of my ride are along the ELS Parkway. I cannot wait to see someday that I can ride the bicycle on the new beautiful ELST without fighting with the cars.

Please approve the permit, as submitted.

Approval of the permit will advance completion of the 44 mile regional trail system between Seattle and the foothills of the Cascades. The trail, as proposed in the permit, will provide a safe walking and biking route through Sammamish. Please support the proposed trail widths, which reflect industry standards (AASHTO).

A 12ft trail with 2ft shoulders will create a safe trail with space for the various different uses of the trail... from running to riding a bike. Please approve the permit with the trail widths as proposed.

Ensuring crossing priority for the trail is an important safety issue. Giving priority to the trail when roads and driveways cross the path will be intuitive for all users, whether in a vehicle, on foot, or on a bike. The trail alignment, as proposed in the permit, provides sight lines for good approach visibility for people on the trail and people crossing the trail.

Please approve the permit, as proposed, with expediency.

Tao Zeng 2673 231 ST AVE SE Sammamish, WA 98075 4253911285

From: Donahue, Kelly <Kelly.Donahue@kingcounty.gov>

**Sent:** Monday, January 23, 2017 12:05 PM

To: joggerbill43@gmail.com; Lindsey Ozbolt; Auld, Gina; Jenny Bailey; Samantha DeMars-

Hanson; Priya Singh; rreyes@prrbiz.com

**Subject:** FW: Please Approve the Permit for Segment 2B of the ELST

Thank you for your email. I am forwarding your email to the city of Sammamish planner assigned to the project, Lindsey Ozbolt, so that it will be included in the comment record for the Substantial Shoreline Development Permit comment period for the ELST South Sammamish B Segment.

----Original Message-----

From: William Hanna [mailto:joggerbill43@gmail.com]

Sent: Monday, January 23, 2017 9:15 AM

To: Donahue, Kelly

Subject: Please Approve the Permit for Segment 2B of the ELST

Dear

Dear City of Sammamish,

I'm writing to express my support for completing the ELST and approving permit SSDP2016-00415.

My family and I use this trail for family outings and would love nothing more than to be able to bicycle from Marymoor to Issaquah on a smooth paved trail. Currently we have to turn back around Inglewood Hill Road due to the fact the trail has not been completely paved. We enjoy biking the trail as it helps us avoid having to ride on East Lake Sammamish Parkway where there are cars and trucks. Please expedite the completion of this project to we and other families like ours can enjoy a traffic free bike ride from Marymoor and points north to Issaquah.

Please approve the permit, as submitted.

Approval of the permit will advance completion of the 44 mile regional trail system between Seattle and the foothills of the Cascades. The trail, as proposed in the permit, will provide a safe walking and biking route through Sammamish. Please support the proposed trail widths, which reflect industry standards (AASHTO).

A 12ft trail with 2ft shoulders will create a safe trail with space for the various different uses of the trail... from running to riding a bike. Please approve the permit with the trail widths as proposed.

Ensuring crossing priority for the trail is an important safety issue. Giving priority to the trail when roads and driveways cross the path will be intuitive for all users, whether in a vehicle, on foot, or on a bike. The trail alignment, as proposed in the permit, provides sight lines for good approach visibility for people on the trail and people crossing the trail.

Please approve the permit, as proposed, with expediency.

William Hanna 14215 NE 84th Court Redmond, WA 98052 4252089408

From: Donahue, Kelly <Kelly.Donahue@kingcounty.gov>

Sent: Monday, January 23, 2017 1:45 PM

To: Windsorlewis@live.com; Lindsey Ozbolt; Auld, Gina; Jenny Bailey; Priya Singh; Samantha

DeMars-Hanson; rreyes@prrbiz.com

**Subject:** FW: Please Approve the Permit for Segment 2B of the ELST

Thank you for your email. I am forwarding your email to the city of Sammamish planner assigned to the project, Lindsey Ozbolt, to be included in the comment record for the Substantial Shoreline Development Permit comment period for the ELST South Sammamish B Segment.

----Original Message-----

From: Windsor Lewis [mailto:Windsorlewis@live.com]

Sent: Sunday, January 22, 2017 8:17 AM

To: Donahue, Kelly

Subject: Please Approve the Permit for Segment 2B of the ELST

Dear

Dear city of Sammamish,

I'm writing to express my support for completing the ELST and approving permit SSDP2016-00415.

Please approve the trail permit, as submitted, so that users of all ages and abilities can safely use the trail. A trail built to national standards (AASHTO), that is 12 ft, plus gravel shoulders, will allow for safe use by a variety of different users, including people who walk and bike.

As proposed in the permit, priority at trail crossings should be given to the trail and trail users. Consistent crossing priority is intuitive and safe for users of both the trail and the driveways and roads that cross the trail.

When complete, the trail will be an even greater community amenity than in it's interim state, and will provide a safe option for people who bike to travel to and through Sammamish. Please complete the trail.

Sincerely,

Windsor Lewis 4433 189th Place SE Issaquah, WA 98027 425-260-4362

From: Donahue, Kelly <Kelly.Donahue@kingcounty.gov>

Sent: Monday, January 23, 2017 1:04 PM

To: Xanderfiss@gmail.com; Lindsey Ozbolt; Auld, Gina; Jenny Bailey; Priya Singh; Samantha

DeMars-Hanson; rreyes@prrbiz.com

**Subject:** FW: Please Approve the Permit for Segment 2B of the ELST

Thank you for your email. I am forwarding your email to the city of Sammamish planner assigned to the project, Lindsey Ozbolt, so that it will be included in the comment record for the Substantial Shoreline Development Permit comment period for the ELST South Sammamish B Segment.

----Original Message-----

From: Xander Fiss [mailto:Xanderfiss@gmail.com]

Sent: Sunday, January 22, 2017 4:33 PM

To: Donahue, Kelly

Subject: Please Approve the Permit for Segment 2B of the ELST

Dear

Dear city of Sammamish,

The ELST is an amazing resource for the community. It encourages active lifestyles and provides amazing views of an amazing natural resource, Lake Sammamish.

I'm writing to express my support for completing the ELST and approving permit SSDP2016-00415.

Please approve the permit, as submitted.

Approval of the permit will advance completion of the 44 mile regional trail system between Seattle and the foothills of the Cascades. The trail, as proposed in the permit, will provide a safe walking and biking route through Sammamish. Please support the proposed trail widths, which reflect industry standards (AASHTO).

A 12ft trail with 2ft shoulders will create a safe trail with space for the various different uses of the trail... from running to riding a bike. Please approve the permit with the trail widths as proposed.

Ensuring crossing priority for the trail is an important safety issue. Giving priority to the trail when roads and driveways cross the path will be intuitive for all users, whether in a vehicle, on foot, or on a bike. The trail alignment, as proposed in the permit, provides sight lines for good approach visibility for people on the trail and people crossing the trail.

Please approve the permit, as proposed, with expediency.

Xander Fiss 12317 NE 101st Lane Kirkland, WA 98033 8478042008

From: Donahue, Kelly <Kelly.Donahue@kingcounty.gov>

Sent: Monday, January 23, 2017 3:11 PM

**To:** Zhang\_ying@msn.com; Lindsey Ozbolt; Auld, Gina; Jenny Bailey; Priya Singh; Samantha

DeMars-Hanson; rreyes@prrbiz.com

**Subject:** FW: Please Approve the Permit for Segment 2B of the ELST

Thank you for your email. I am forwarding this email to the city of Sammamish planner assigned to the project, Lindsey Ozbolt, so it will be included in the comment record for the Substantial Shoreline Development Permit comment period for the ELST South Sammamish B Segment.

----Original Message-----

From: Ying Zhang [mailto:Zhang\_ying@msn.com] Sent: Saturday, January 21, 2017 10:32 AM

To: Donahue, Kelly

Subject: Please Approve the Permit for Segment 2B of the ELST

Dear

Dear city of Sammamish,

I'm writing to express my support for completing the ELST and approving permit SSDP2016-00415.

Please approve the trail permit, as submitted, so that users of all ages and abilities can safely use the trail. A trail built to national standards (AASHTO), that is 12 ft, plus 2 ft gravel shoulders, will allow for safe use by a variety of different users, including people who walk and bike.

As proposed in the permit, priority at trail crossings should be given to the trail and trail users. Consistent crossing priority is intuitive and safe for users of both the trail and the driveways and roads that cross the trail.

When complete, the trail will be an even greater community amenity, and provide a safe option for people who bike to travel to and through Sammamish. Please complete the trail.

Sincerely,

Ying Zhang 207 238th Ave se Sammamish, WA 98074 4252832561

From: Donahue, Kelly <Kelly.Donahue@kingcounty.gov>

**Sent:** Monday, January 23, 2017 11:59 AM

To: Lindsey Ozbolt; Auld, Gina; Jenny Bailey; Priya Singh; Samantha DeMars-Hanson;

rreyes@prrbiz.com; Scott.z.wu@gmail.com

**Subject:** FW: Please Approve the Permit for Segment 2B of the ELST

Thank you for your email. I am forwarding your email the city of Sammamish planner assigned to the project, Lindsey Ozbolt, so that it will be included in the comment record for the Substantial Shoreline Development Permit comment period for the ELST South Sammamish B Segment.

----Original Message-----

From: Zhixiong Wu [mailto:Scott.z.wu@gmail.com]

Sent: Monday, January 23, 2017 10:59 AM

To: Donahue, Kelly

Subject: Please Approve the Permit for Segment 2B of the ELST

Dear

Dear city of Sammamish,

I'm writing to express my support for completing the ELST and approving permit SSDP2016-00415.

Please approve the trail permit, as submitted, so that users of all ages and abilities can safely use the trail. A trail built to national standards (AASHTO), that is 12 ft, plus gravel shoulders, will allow for safe use by a variety of different users, including people who walk and bike.

As proposed in the permit, priority at trail crossings should be given to the trail and trail users. Consistent crossing priority is intuitive and safe for users of both the trail and the driveways and roads that cross the trail.

When complete, the trail will be an even greater community amenity than in it's interim state, and will provide a safe option for people who bike to travel to and through Sammamish. Please complete the trail.

Sincerely,

Zhixiong Wu 24022 SE 10th ST Sammamish, WA 98075 4255166911

From: Donahue, Kelly <Kelly.Donahue@kingcounty.gov>

**Sent:** Monday, January 23, 2017 11:55 AM

To: Lindsey Ozbolt; Auld, Gina; Jenny Bailey; Priya Singh; rreyes@prrbiz.com; Samantha

DeMars-Hanson; sethoglesby@gmail.com

**Subject:** FW: Approve Permit for Segment 2B of the ELST

Thank you for your email. I am forwarding your email the city of Sammamish planner assigned to the project, Lindsey Ozbolt, so that it will be included in the comment record for the Substantial Shoreline Development Permit comment period for the ELST South Sammamish B Segment.

----Original Message-----

From: Seth Oglesby [mailto:sethoglesby@gmail.com]

Sent: Monday, January 23, 2017 11:16 AM

To: Donahue, Kelly

Subject: Approve Permit for Segment 2B of the ELST

Dear

Dear city of Sammamish,

Please complete the ELST and approve permit SSDP2016-00415.

I cycle commute and train on East Lake Sammamish Prkwy throughout the year. I cannot count the number of close calls I have had with inattentive motorists.

We need a safe trail that is fully separate from motorized vehicles!

Please approve permit SSDP2016-00415 as submitted!

Sincerely,

Seth Oglesby 20008 Cypress Way Lynnwood, WA 98036 206-397-7315

From: Lindsey Ozbolt

Sent: Wednesday, January 25, 2017 9:30 AM

To: 'ljallasia@gmail.com'

**Subject:** RE: Please Approve the Permit for Segment 2B of the ELST

Dear Linda,

Thank you for contacting the City of Sammamish regarding the current Shoreline Substantial Development Permit Application for East Lake Sammamish Trail Segment 2B (SSDP2016-00415).

Your comments have been received and will be included in the project record. At the close of the comment period, all comments will be compiled and provided to King County for review and response. You will be included in future notices the City issues for this proposal.

Regards,

Lindsey Ozbolt
Associate Planner | City of Sammamish | Department of Community Development 425.295.0527

----Original Message-----

From: Linda Allasia [mailto:ljallasia@gmail.com] Sent: Monday, January 23, 2017 5:03 PM To: Lindsey Ozbolt <LOzbolt@sammamish.us>

Subject: Please Approve the Permit for Segment 2B of the ELST

Dear

Dear city of Sammamish,

I'm writing to express my support for completing the ELST and approving permit SSDP2016-00415.

If I'm remembering correctly, this area used to be railroad tracks. When the railway was no longer used, it became a trail for walkers. Eventually, it became paved and perfect for walkers & bike riders of all ages. It promotes healthy habits we so desperately need. Having the natural areas on each side adds to the calm and peacefulness of this trail.

Please approve the trail permit, as submitted, so that users of all ages and abilities can safely use the trail. A trail built to national standards (AASHTO), that is 12 ft, plus gravel shoulders, will allow for safe use by a variety of different users, including people who walk and bike.

As proposed in the permit, priority at trail crossings should be given to the trail and trail users. Consistent crossing priority is intuitive and safe for users of both the trail and the driveways and roads that cross the trail.

When complete, the trail will be an even greater community amenity than in it's interim state, and will provide a safe option for people who bike to travel to and through Sammamish. Please complete the trail.

Sincerely,

Linda Allasia 10503 165th Pl NE Redmond, WA 98052 4258851026

From: Lindsey Ozbolt

Sent: Wednesday, January 25, 2017 9:27 AM

To: 'leosmale@hotmail.com'

**Subject:** RE: Please Approve the Permit for Segment 2B of the ELST

Dear Leo,

Thank you for contacting the City of Sammamish regarding the current Shoreline Substantial Development Permit Application for East Lake Sammamish Trail Segment 2B (SSDP2016-00415).

Your comments have been received and will be included in the project record. At the close of the comment period, all comments will be compiled and provided to King County for review and response. You will be included in future notices the City issues for this proposal.

Regards,

Lindsey Ozbolt
Associate Planner | City of Sammamish | Department of Community Development 425.295.0527

----Original Message-----

From: Leo Smale [mailto:leosmale@hotmail.com]

Sent: Monday, January 23, 2017 1:57 PM To: Lindsey Ozbolt <LOzbolt@sammamish.us>

Subject: Please Approve the Permit for Segment 2B of the ELST

Dear

Dear city of Sammamish,

I'm writing to express my support for completing the ELST and approving permit SSDP2016-00415.

About eight years ago, at the age of 62, my lifetime running career was brought to an end by a hip injury. I was determined NOT to spend the rest of my life "resting" and entered the STP, fully conscious of all the training commitments required.

Three times round Lake Sammamish plus the distance to and from my home is almost precisely 50 miles, the most convenient route for my training. But also the most dangerous. I rode it between fifteen and twenty times over a period of three months and came close to being a traffic accident statistic half a dozen times.

Please approve the trail permit, as submitted, so that users of all ages and abilities can safely use the trail. A trail built to national standards (AASHTO), that is 12 ft, plus gravel shoulders, will allow for safe use by a variety of different users, including people who walk and bike.

As proposed in the permit, priority at trail crossings should be given to the trail and trail users. Consistent crossing priority is intuitive and safe for users of both the trail and the driveways and roads that cross the trail.

When complete, the trail will be an even greater community amenity than in it's interim state, and will provide a sa	fe
option for people who bike to travel to and through Sammamish. Please complete the trail.	

Sincerely,

Leo Smale 15515 NE 60th Street Redmond, WA 98052 4257859970

# RE: Please Approve the Permit for Segment 2B of the ELST

# **Lindsey Ozbolt**

Mon 1/23/2017 11:34 AM

To:mark\_coleman@charter.net <mark\_coleman@charter.net>;

Dear Mark,

Thank you for contacting the City of Sammamish regarding the current Shoreline Substantial Development Permit Application for East Lake Sammamish Trail Segment 2B (SSDP2016-00415).

Your comments have been received and will be included in the project record. At the close of the comment period, all comments will be compiled and provided to King County for review and response. You will be included in future notices the City issues for this proposal.

Regards,

Lindsey Ozbolt
Associate Planner | City of Sammamish | Department of Community Development 425.295.0527

----Original Message----

From: Mark Coleman [mailto:mark\_coleman@charter.net]

Sent: Monday, January 23, 2017 10:13 AM To: Lindsey Ozbolt <LOzbolt@sammamish.us>

Subject: Please Approve the Permit for Segment 2B of the ELST

Dear

Dear City of Sammamish,

I'm writing to express my support for completing the ELST and approving permit SSDP2016-00415.

Please approve the permit, as submitted.

Approval of the permit will advance completion of the 44 mile regional trail system between Seattle and the foothills of the Cascades. The trail, as proposed in the permit, will provide a safe walking and biking route through Sammamish. Please support the proposed trail widths, which reflect industry standards (AASHTO).

A 12ft trail with 2ft shoulders will create a safe trail with space for the various different uses of the trail... from running to riding a bike. Please approve the permit with the trail widths as proposed.

Ensuring crossing priority for the trail is an important safety issue. Giving priority to the trail when roads and driveways cross the

path will be intuitive for all users, whether in a vehicle, on foot, or on a bike. The trail alignment, as proposed in the permit, provides sight lines for good approach visibility for people on the trail and people crossing the trail.

I ride along East Lake Sammamish Blvd regularly where there is no trail. This portion of the roadway has narrow shoulders and frequently has motorists exceeding the speed limit. This makes using the roadway unsafe. A completed trail will make bicycle and auto safety paramount.

Please approve the permit, as proposed, with expediency.

Kindest Regards,

Mark Coleman

Mark Coleman 4260 Crestwood PL Mercer island, WA 98040 6103165868

# RE: Concern for inglewood beach club

# **Lindsey Ozbolt**

Wed 1/25/2017 4:17 PM

To:Michelle Hollomon <mhollomon@yahoo.com>;

#### Michelle,

This comment will also be added to and reviewed in SSDP2016-00414 East Lake Sammamish Trail Inglewood Parking Lot Shoreline Substantial Development Permit file.

Best.

## Lindsey Ozbolt

Associate Planner I City of Sammamish I Department of Community Development 425.295.0527

From: Michelle Hollomon [mailto:mhollomon@yahoo.com]

**Sent:** Wednesday, January 25, 2017 12:49 PM **To:** Lindsey Ozbolt <LOzbolt@sammamish.us> **Subject:** Re: Concern for inglewood beach club

Hello Lyndsey, this is the message that should have been included in the email. Thank you. Hello, I would like to leave a comment regarding the inglewood beach club access from the Sammamish lake trail. I understand it will be under construction beginning 2018. What assurances can we have that you will provide access to the inglewood beach club for members during construction? Thank you,

Michelle Hollomon, MA, LMHC
PLEASE KEEP CONTENTS CONFIDENTIAL
www.michellehollomon.com
Sent from my iPhone

On Jan 25, 2017, at 11:34 AM, Lindsey Ozbolt < LOzbolt@sammamish.us > wrote:

Michelle, No attachment was found.

## Lindsey Ozbolt

Associate Planner I City of Sammamish I Department of Community Development 425.295.0527

From: Michelle Hollomon [mailto:mhollomon@yahoo.com]

Sent: Monday, January 23, 2017 1:06 PM
To: Lindsey Ozbolt <<u>LOzbolt@sammamish.us</u>>
Subject: Concern for inglewood beach club

To Lyndsey Ozbolt -Please review and respond- thank you.

Michelle Hollomon, MA, LMHC
PLEASE KEEP CONTENTS CONFIDENTIAL
www.michellehollomon.com
Sent from my iPhone

Begin forwarded message:

From: Michelle Hollomon < mhollomon@yahoo.com >

Date: January 20, 2017 at 2:24:32 PM PST

To: slee@sammamish.us

Subject: Concern for inglewood beach club

regarding

# RE: ELST Trail 60% plan feedback

# **Lindsey Ozbolt**

Mon 1/23/2017 1:02 PM

To:Mike Pallot <mikepal@microsoft.com>;

Dear Mr. Pallot.

Thank you for contacting the City of Sammamish regarding the current Shoreline Substantial Development Permit Application for East Lake Sammamish Trail Segment 2B (SSDP2016-00415).

Your comments have been received and will be included in the project record. At the close of the comment period, all comments will be compiled and provided to King County for review and response. You will be included in future notices the City issues for this proposal.

Regards,

#### **Lindsey Ozbolt**

Associate Planner I City of Sammamish I Department of Community Development 425.295.0527

**From:** Mike Pallot [mailto:mikepal@microsoft.com]

**Sent:** Monday, January 23, 2017 12:17 PM **To:** Lindsey Ozbolt <LOzbolt@sammamish.us>

Subject: ELST Trail 60% plan feedback

Hi Lindsey,

Hope you are having a great Monday! I am submitting this feedback per the solicitation request by the ELST trail leaders. I have sent it by letter also.

Look forward to hearing the feedback by cell phone at 425 516 9869 or letter to the address enclosed.

#### Regards

Mike Pallot

Worldwide Services - Field & Customer Solutions team Director, Global Sales Leader Strategic Engagement

Services is recruiting for Specialist Sellers in the field including Large Deal Specialists - talk to me if you want to know more

Head to: <a href="http://aka.ms/wwset">http://aka.ms/wwset</a> for all the latest SET information

Got a Deal Blocker? Head to <a href="http://aka.ms/servicessaleswinroom">http://aka.ms/servicessaleswinroom</a> and activate the HQ Corp Sales Team through our Onelist Roadblock Removal tool

Microsoft

Michael and Sasha Pallot 2511 191<sup>st</sup> Ct se Sammamish 98075

Saturday, January 21, 2017

To: City of Sammamish, East Lake Sammamish Trail Leadership Lot Number: 0724069101

Trail Marker 323 on page 14 of 135 of Trail 2b 60% stage plans

Dear Sammamish City Council Trail Leaders,

I want to thank you for inviting feedback on the East Lake Sammamish trail 60% plans and want to provide the following feedback and questions on the trail design as it borders my property.

1) Drainage and impact to soil/slope on southern property line – my property line has a slope adjacent to the trail and as the drainage is changed, large vehicles used on the trail and surrounding vegetation altered/removed I would like to understand what impact this will have on the stability of the soil/slope on my property line. Can the City/County please share the geotech survey for this? I understand the plans regarding underground drainage, given the volume of water sloping off the land, the proposed redirection of water flow I am very concerned as are my neighbors at the potential for flooding and land slippage.

**Proposal**: Build a retaining wall along the bank alongside property lot numbers: 0724069101, 0724069094 and 0724069118 as shown in the picture below:



2) Construction traffic using SE26th – As SE26th is a private street the responsibility for maintenance is with the homeowners and not the City. The vegetation plans incorrectly state it is a public road. I would like to confirm our understanding that SE 26<sup>th</sup> will not be used by trail vehicles. If any do so and cause damage or wear and tear the City will make good the road surface

**Proposal**: City to confirm in writing SE26th is a private road and will not be used for any construction traffic

3) Access to/from the trail from SE26th – SE26th is a private street and there should be no access to/from the trail by foot, cycle or other types of transportation. When the trail opened the City positioned a single sign at the top of SE26th ST. This has not had an impact on trespassing down SE 26<sup>th</sup> to the trail. I would like to understand what the City/County are proposing to eliminate access under the proposed plans

Thank you for the consideration, we look forward to hearing from you.

Michael and Sasha Pallot

Michael and Emily Repperger 2609 E Lk Sammamish Shore Ln SE Sammamish, WA 98075

Lot Number: 0724069052 (Kruglick) Trail Marker: 318 (Sec 2B 60% plan)

Sunday, January 22, 2017

RECEIVED

JAN 232017

CITY OF SAMMAMISH

Lindsey Ozbolt, Associate Planner City of Sammamish City Hall 801 228th Avenue SE Sammamish, WA 98075

Dear Lindsey Ozbolt,

Thank you for requesting permit feedback for of the ELST section 2b 60% plans. Our property titled under Emily B. Kruglick (maiden name) shares its eastern property line with the trail corridor. We would like to provide feedback in 6 areas:

- 1) Concerns over drainage changes to existing ditches
- 2) Misrepresentation of current condition of property at our house
- 3) Clearer explanation of changes being proposed at our property
- 4) Clearer understanding if trail construction will impact drainage improvements at our property that exist within the right of way
- 5) Resolution to discrepancy between our property survey and the counties
- 6) Correction to the Tree Preservation plan that SE 26<sup>th</sup> is a private road

#### 1) Concerns over drainage changes to existing ditches

We are concerned about the drainage changes along the trail both directly east of our house and north of SE 26th along the corridor. Our house is at the lowest point of the neighborhood causing waters to flow down the pavement towards our house as well as underground water routes. We have done significant drainage work to protect our home and channel the water out to the lake.

North of SE 26th there are ditches (between 321-324), on both sides of the trail, gathering water from both above ground and below. The plan is that both sides of these ditches are to be filled in and an underground drain is to be established to the east of the new trail. We are concerned as to how this new drain will capture the same amount of water that the open ditches do. The open ditches are never without water, even in the summer. If the drain does not catch it, that water will naturally find is path downhill towards our home. It also concerns us that the "existing" plans show the water currently running north, in the eastern ditch, where it really is running south today. Thus the underground drain that will be going north is another change to the system that is currently working well today.

South of SE 26th there is one ditch (jurisdictional ditch 11A) to the east of the trail that is to be partially filled in and an underground drain is to carry water down past our property, at some points running along the part of the ditch that is to be left and into lake Sammamish a couple properties south of our property. We are also concerned as to whether this underground drain will maintain the same protection as the current ditch does for our house. We also questions the direction that the "existing" plans show where the northern most part of this ditch is shown to be flowing north, and then farther south it shows it running south. The whole ditch today flows south.

<u>Request:</u> The city to require the county to correct "existing" plans to show the flows of these ditches today. The city should also review the consequences of the removal of these ditches, changes in directional flow and replacement with underground drains so that homes do not end up flooded.

### 2) Misrepresentation of current condition of property at our house

The "existing" plans for our house do not depict our property correctly and thus make it hard to fully understand how the trial will impact us. Our plans show a rock line running alongside our asphalt driveway but stopping where it turns to gravel. The rocks actually run the entire length of the property to the southern boundary. This omission is confusing because the 60% plan plans have the clearing area follow the rock line but then come out into the gravel once the rocks have stopped which they have not. The rock line is also confusing as it shows a single layer of rocks and that layer is outside of the clearing area on the 60% plan. The rocks are actually not a line, but boulders that are positioned over an 8 foot wide area along the entire eastern edge of our driveway. They work as a current retaining wall to hold back the hill to the current interim trail which is approx. 5 feet higher than our asphalt. Note we have notified the county about the incorrect drawing of the rocks.

**<u>Request:</u>** We would like the "existing" plans updated to clearly reflect the current state of the rocks so that all planning has an accurate place to start.

### 3) Clearer explanation of changes being proposed at our property

The plan is to have a county built retaining wall between our property and the trail, however the plan shows the rocks being outside of the CG line, which we have been told means they will not be touched. This cannot be the case because the retaining wall is to be built in the same place they currently exist. This seems to be a side effect of the "existing" plan not showing how the rocks exist. Note we have notified the county about the plans not showing how the rocks would be affected.

<u>Request:</u> Once the rocks are correct on the "existing" plan we would like the 60% plan to show what they really plan to do with the rocks and retaining wall. Note we do understand and accept that the rock wall will need to go away, but would prefer that it be clear in the plans before it is permitted.

4) Clearer understanding if trail construction will impact drainage improvements at our property that exist within the right of way

Between the rocks and the asphalt/gravel there are 3 drainage basins that hook into our drainage around our house to capture the water coming off and under the trail. These were put in place due to water getting under the concrete driveway and making it float as well as being a risk to our houses foundation. They are not represented on the counties plans. Note we have sent a diagram to the county per their request showing them the drainage system issues at this site.

Request: We ask that before permitting the county add the existing drainage basins to the plans and show whether they will be removed or not. If they plan to remove them we also ask they explain how they will keep the water that the drains currently handle from damaging our property. Because these drains are important to the safety of our home and fun along the CG line, our hope is they be left alone and the CG line be drawn just to the east of them. This would mean the CG line that expands to the west at the asphalt gravel boundary, be kept in line with the drains until south of the last cleanout for the drain. It is important to us that both King County and we are very clear about what will happen with these drains as they do attach to our drainage around our house, so they cannot just be ripped out without possibly damaging the rest of our houses drainage system.

5) Resolution to discrepancy between our property survey and the counties

The ELST survey when staked in the fall did not match the survey we have on file with King County from 2002. The county has told us that it believes its survey is correct and we are awaiting further clarification from them to explain how our survey's definition of the trail corridor is incorrect. The discrepancy has the ELST western boundary approximately one foot west of where our original boundary survey had staked the boundary line.

**<u>Request:</u>** We would like clear agreement between us and ELST of the property boundary before the trail is permitted.

6) Correction to the Tree Preservation plan that SE 26<sup>th</sup> is a private road

On the tree preservation plan, it notes SE 26th (Driveway 5) as a public driveway. On the 60% plans it is correctly marked as private. SE 26th is a private road and is not to be used for construction or trial access.

**Request:** We would like the tree preservation plan to correctly state that it is private not public.


Thank you for taking into account our concerns and issues,

Emily B. Repperger

Michael K. Repperger

(see included photo)

Lot. 0724069052 The marker: 318



# RE: Please Approve the Permit for Segment 2B of the ELST

## **Lindsey Ozbolt**

Mon 1/23/2017 11:31 AM

To:mark\_r\_werner@yahoo.com <mark\_r\_werner@yahoo.com>;

Dear Mark,

Thank you for contacting the City of Sammamish regarding the current Shoreline Substantial Development Permit Application for East Lake Sammamish Trail Segment 2B (SSDP2016-00415).

Your comments have been received and will be included in the project record. At the close of the comment period, all comments will be compiled and provided to King County for review and response. You will be included in future notices the City issues for this proposal.

Regards,

Lindsey Ozbolt
Associate Planner | City of Sammamish | Department of Community Development 425.295.0527

----Original Message----

From: Mark Werner [mailto:mark r werner@yahoo.com]

Sent: Monday, January 23, 2017 9:16 AM

To: Lindsey Ozbolt <LOzbolt@sammamish.us>

Subject: Please Approve the Permit for Segment 2B of the ELST

Dear

Dear city of Sammamish,

I'm writing to express my support for completing the ELST and approving permit SSDP2016-00415.

Please approve the permit, as submitted.

Approval of the permit will advance completion of the 44 mile regional trail system between Seattle and the foothills of the Cascades. The trail, as proposed in the permit, will provide a safe walking and biking route through Sammamish. Please support the proposed trail widths, which reflect industry standards (AASHTO).

I use the trail on a weekly basis and completing it is important to me.

Thank you and Please approve the permit, as proposed, with expediency.

Mark Werner 215 163rd PL SE Bellevue, WA 98008 5183015389

# RE: Please Approve the Permit for Segment 2B of the ELST

## **Lindsey Ozbolt**

Mon 1/23/2017 11:44 AM

To:robertsympson@hotmail.com <robertsympson@hotmail.com>;

Dear Robert,

Thank you for contacting the City of Sammamish regarding the current Shoreline Substantial Development Permit Application for East Lake Sammamish Trail Segment 2B (SSDP2016-00415).

Your comments have been received and will be included in the project record. At the close of the comment period, all comments will be compiled and provided to King County for review and response. You will be included in future notices the City issues for this proposal.

Regards,

Lindsey Ozbolt
Associate Planner | City of Sammamish | Department of Community Development 425.295.0527

----Original Message----

From: Robert Sympson [mailto:robertsympson@hotmail.com]

Sent: Monday, January 23, 2017 11:19 AM To: Lindsey Ozbolt <LOzbolt@sammamish.us>

Subject: Please Approve the Permit for Segment 2B of the ELST

Dear

Dear city of Sammamish,

I'm writing to express my support for completing the ELST and approving permit SSDP2016-00415.

Please approve the permit, as submitted.

This segment is essential to providing a safe commute option for those coming from the north into the Sammamish/Issaquah area.

Approval of the permit will advance completion of the 44 mile regional trail system between Seattle and the foothills of the Cascades. The trail, as proposed in the permit, will provide a safe walking and biking route through Sammamish. Please support the proposed trail widths, which reflect industry standards (AASHTO).

A 12ft trail with 2ft shoulders will create a safe trail with space for the various different uses... from people running to people

riding a bike. Please approve the permit, including the proposed width of the trail.

Ensuring crossing priority for the trail is an important safety issue. Giving priority to the trail when roads and driveways cross the path will be intuitive for all users. The trail alignment, as proposed in the permit, provides sight lines for good visibility for people on the trail and people crossing the trail at trail intersections.

Please approve the permit, as proposed, with expediency.

Sincerely,

Robert Sympson 2532 182nd St. SE Bothell, WA 98012 4254890382 Ms. Lindsey Ozbolt Associate Planner City of Sammamish

Skip Buchanan 813 E. Lake Sammamish Shln. N.E. Sammamish, WA. 98074 RECEIVED

JAN 232017

CITY OF SAMMAMISH

Re: 3755300004. Trail segment 2B, STATION 446 ELST, 60% Plan, Comments and Concerns

I will try to keep this brief:

- 1. The ELST 60% plan calls for my rockery to remain. Thank you. That will save King County a great deal of money and promote an esthetic front for my home.
- 2. At the top of the rockery at station 446.00, the center marker of the trail measures 10 feet to my fence, west, and 11.5 feet east to a ditch. I ask for a little *flexibility* on the part of ELST should it need another 12 inches, one way or the other, to keep my fence. I will be happy to help ELST with any additional resources needed to do this.
- 3. "Wetland 28E is a ditch. It is dry on one end of its 75- foot length and runs into an unmaintained broken pipe on the other end. If area 28E could be correctly used with drainage pipe placed back in service, it could connect with pipe plans for areas 447.00 and 448.00 and take the combined drainage down to a cabin property at 833 East Lake Sammamish N.E. that I own, and into Lake Sammamish.

#### Comment:

I have been meeting and requesting a little flexibility on the development of the 125 feet of trail that runs behind my home for over a year. It should be noted that every King County and Parametrix employee I have met has been exceptionally professional and kind, especially Kelly Donahue.

Thank you,

Skip Buchanan

skipbuc@gmail.com

From: Lindsey Ozbolt

**Sent:** Monday, January 23, 2017 11:44 AM

**To:** 'sethoglesby@gmail.com'

**Subject:** RE: Approve Permit for Segment 2B of the ELST

Dear Seth,

Thank you for contacting the City of Sammamish regarding the current Shoreline Substantial Development Permit Application for East Lake Sammamish Trail Segment 2B (SSDP2016-00415).

Your comments have been received and will be included in the project record. At the close of the comment period, all comments will be compiled and provided to King County for review and response. You will be included in future notices the City issues for this proposal.

Regards,

Lindsey Ozbolt
Associate Planner | City of Sammamish | Department of Community Development
425,295,0527

----Original Message-----

From: Seth Oglesby [mailto:sethoglesby@gmail.com]

Sent: Monday, January 23, 2017 11:16 AM
To: Lindsey Ozbolt <LOzbolt@sammamish.us>
Subject: Approve Permit for Segment 2B of the ELST

Dear

Dear city of Sammamish,

Please complete the ELST and approve permit SSDP2016-00415.

I cycle commute and train on East Lake Sammamish Prkwy throughout the year. I cannot count the number of close calls I have had with inattentive motorists.

We need a safe trail that is fully separate from motorized vehicles!

Please approve permit SSDP2016-00415 as submitted!

Sincerely,

Seth Oglesby 20008 Cypress Way Lynnwood, WA 98036 206-397-7315

# RE: Please Approve the Permit for Segment 2B of the ELST

## **Lindsey Ozbolt**

Mon 1/23/2017 11:44 AM

To:momtomnw@comcast.net < momtomnw@comcast.net >;

Dear Susi,

Thank you for contacting the City of Sammamish regarding the current Shoreline Substantial Development Permit Application for East Lake Sammamish Trail Segment 2B (SSDP2016-00415).

Your comments have been received and will be included in the project record. At the close of the comment period, all comments will be compiled and provided to King County for review and response. You will be included in future notices the City issues for this proposal.

Regards,

Lindsey Ozbolt
Associate Planner | City of Sammamish | Department of Community Development 425.295.0527

----Original Message----

From: Susi Tom [mailto:momtomnw@comcast.net]

Sent: Monday, January 23, 2017 11:27 AM To: Lindsey Ozbolt <LOzbolt@sammamish.us>

Subject: Please Approve the Permit for Segment 2B of the ELST

Dear

Dear city of Sammamish,

I am a 57 yr old female cyclist who thoroughly enjoys cycling the trail and avoiding the heavy car traffic on the main thoroughfare. I am a member of the Lakemont Ladies Cycling club (totally recreational) and we use the trail at least 3 days a week because one of our regular routes is from Meerwood Park to Marymoor Park, which is 25 miles round trip. We always observe the speed limit and try to be friendly and courteous to other users. We all appreciate this beautiful public space which I consider to be a GEM in our community and are so happy to see people of all ages out exercising, and enjoying nature in a safe way! It is so nice to see young children learning to ride their bikes and having plenty of width to do so. Also, it is so nice to have an uninterrupted, long trail with worthwhile destinations on both ends (shopping and restaurants in Redmond and Issaquah) and public beaches along the way. Families, commuters, and others should be able to safely walk or bike to these destinations and not have to drive a car. I think it would be ridiculous to not complete the trail! So much has been completed so far, why not just complete the whole thing? Our cycling club has to go to trouble of switching to the main road, which is disruptive and putting us back out onto the dangerous road. People will be so thankful for this lovely public space now and in years to come! I'm writing to express my support for completing the ELST and approving permit SSDP2016-00415.

Please approve the permit, as submitted.

Approval of the permit will advance completion of the 44 mile regional trail system between Seattle and the foothills of the Cascades. The trail, as proposed in the permit, will provide a safe walking and biking route through Sammamish. Please support the proposed trail widths, which reflect industry standards (AASHTO).

A 12ft trail with 2ft shoulders will create a safe trail with space for the various different uses... from people running to people riding a bike. Please approve the permit, including the proposed width of the trail.

Ensuring crossing priority for the trail is an important safety issue. Giving priority to the trail when roads and driveways cross the path will be intuitive for all users. The trail alignment, as proposed in the permit, provides sight lines for good visibility for people on the trail and people crossing the trail at trail intersections.

Please approve the permit, as proposed, with expediency.

Sincerely,

Susi Tom 4436 192nd PL SE Issaquah, WA 98027 425 503 9041

# RE: Please Approve the Permit for Segment 2B of the ELST

## **Lindsey Ozbolt**

Mon 1/23/2017 11:31 AM

To:joggerbill43@gmail.com <joggerbill43@gmail.com>;

Dear William,

Thank you for contacting the City of Sammamish regarding the current Shoreline Substantial Development Permit Application for East Lake Sammamish Trail Segment 2B (SSDP2016-00415).

Your comments have been received and will be included in the project record. At the close of the comment period, all comments will be compiled and provided to King County for review and response. You will be included in future notices the City issues for this proposal.

Regards,

Lindsey Ozbolt
Associate Planner | City of Sammamish | Department of Community Development 425.295.0527

----Original Message----

From: William Hanna [mailto:joggerbill43@gmail.com]

Sent: Monday, January 23, 2017 9:15 AM

To: Lindsey Ozbolt <LOzbolt@sammamish.us>

Subject: Please Approve the Permit for Segment 2B of the ELST

Dear

Dear City of Sammamish,

I'm writing to express my support for completing the ELST and approving permit SSDP2016-00415.

My family and I use this trail for family outings and would love nothing more than to be able to bicycle from Marymoor to Issaquah on a smooth paved trail. Currently we have to turn back around Inglewood Hill Road due to the fact the trail has not been completely paved. We enjoy biking the trail as it helps us avoid having to ride on East Lake Sammamish Parkway where there are cars and trucks. Please expedite the completion of this project to we and other families like ours can enjoy a traffic free bike ride from Marymoor and points north to Issaquah.

Please approve the permit, as submitted.

Approval of the permit will advance completion of the 44 mile regional trail system between Seattle and the foothills of the Cascades. The trail, as proposed in the permit, will provide a safe walking and biking route through Sammamish. Please support

the proposed trail widths, which reflect industry standards (AASHTO).

A 12ft trail with 2ft shoulders will create a safe trail with space for the various different uses of the trail... from running to riding a bike. Please approve the permit with the trail widths as proposed.

Ensuring crossing priority for the trail is an important safety issue. Giving priority to the trail when roads and driveways cross the path will be intuitive for all users, whether in a vehicle, on foot, or on a bike. The trail alignment, as proposed in the permit, provides sight lines for good approach visibility for people on the trail and people crossing the trail.

Please approve the permit, as proposed, with expediency.

William Hanna 14215 NE 84th Court Redmond, WA 98052 4252089408

# WILLIAM VAL ROBINS 2905 EAST LAKE SAMMAMISH PARKWAY SE SAMMAMISH, WA 98075

Tel 425.392.4211 Fax 425.677.8129 Email valrobins@comcast. net

January 20, 2017

RECEIVED

JAN 23 2017

Lindsey Ozbolt, Associate Planner Community Development - City of Sammamish 801 228th Avenue SE Sammamish, WA 98075

CITY OF SAMMAMISH

RE: Comments on ELST, Segment 2B

Dear Ms. Ozbolt:

Our property, on the 60% review submittal, is located between station points 307 and 308. It is shown on Sheet 38 of 135 AL6 on the plan and profile. We have several comments, questions and observations for your consideration:

- 1. Access to the cabin and recreational lot temporary and permanent. There appears to be no provision for access during the construction period. We use the cabin and dock extensively all year.
- 2. Chain link fence on top of new wall. How tall will the proposed chain link fence be? Will we be able to put wooden slats on the fence to maintain our privacy as we have with the current chain link fence? There is no provision on the plan for a sliding gate, similar to what is currently installed, to gain access to our property. We have a sliding gate that provides privacy and can be locked so strangers do not enter our property. Retaining a gate for privacy and security is mandatory.
- 3. Entry to cabin and recreational lot area. The proposed plan shows a landing with steps going down to a second landing. Our current entry from the gravel trail is a ramp, not a stairway. We designed and built a ramp when we constructed our home for a number of important reasons. We have friends and family who visit us and the steps will be a hazard. Many visitors carry items to our beach when they visit us, and steps are an impediment. We also have to clean the beach and bring garbage and yard waste up to the road for disposal. We use hand trucks, wheelbarrows and movable waste containers for this purpose. Steps are not a practical alternative and create a lot of extra work.

With regard to item 2 above, the gate placement in the chain link fence may need to be moved to provide proper access to a new ramp and landing. The current ramp structure is built with large rocks. We would prefer to retain our rocks as part of any new ramp.

4. <u>Type 1 rest area</u>. There is a proposed type 1 rest area shown on the drawing. The plans do not show a drawing of such rest area. We would like to know what you are proposing. In this regard, we believe that this rest area is not needed and should be removed. The rest area is less that 1/2 mile from the 7-11 store, which is a major access point to the trail. We understand that restrooms and other amenities including parking will be in that area.

If the rest area cannot be eliminated, then it should be centered between B-Line Station 306+09.55 and 307+00 as it is a more appropriate area based on current utilities and drainage.

Although there is an open recreational lot in front of the proposed rest area, that will not be permanent. We designed and planned for the building of a new home that would be connected to the present cabin.

5. The CG (Cut and Grub) and C Line (cut line) area proposed near the Type 1 rest area and other CG areas. There is a very large area proposed for this work. When we built our home, we put our electrical, gas, water, sewer, telephone, and cable utilities for the cabin underground in this area. In addition, there is a large underground storm drainage pipe crossing the entire area.

During our construction process, great care was taken in locating and installing all utilities and drainage components. The County will have to exercise extreme care and precaution within all CG areas to avoid damage to all these items.

6. <u>East side of trail drainage</u>. There is an existing large ditch running on the eastside of the trail that requires some type of drainage work for runoff along the trail. We put in an extra catch basin for this purpose near station point 308. We have no information regarding the plans for drainage in this area. We need information and clarification how this will be protected and preserved.

We have many concerns to discuss and resolve with you. We would welcome a time to meet on the property to discuss this with you so you have a clear understanding. It may be prudent to have a locate service identify all utility locations prior to a meeting. I have attached three photos for your review to the email transmittal of this letter. Thank you for your help.

Sincerely, Willia Val Robins

William Val Robins

# RE: Please Approve the Permit for Segment 2B of the ELST

## **Lindsey Ozbolt**

Mon 1/23/2017 11:43 AM

To:Scott.z.wu@gmail.com <Scott.z.wu@gmail.com>;

Dear Zhixiong,

Thank you for contacting the City of Sammamish regarding the current Shoreline Substantial Development Permit Application for East Lake Sammamish Trail Segment 2B (SSDP2016-00415).

Your comments have been received and will be included in the project record. At the close of the comment period, all comments will be compiled and provided to King County for review and response. You will be included in future notices the City issues for this proposal.

Regards,

Lindsey Ozbolt
Associate Planner | City of Sammamish | Department of Community Development
425.295.0527

----Original Message----

From: Zhixiong Wu [mailto:Scott.z.wu@gmail.com]

Sent: Monday, January 23, 2017 10:59 AM To: Lindsey Ozbolt <LOzbolt@sammamish.us>

Subject: Please Approve the Permit for Segment 2B of the ELST

Dear

Dear city of Sammamish,

I'm writing to express my support for completing the ELST and approving permit SSDP2016-00415.

Please approve the trail permit, as submitted, so that users of all ages and abilities can safely use the trail. A trail built to national standards (AASHTO), that is 12 ft, plus gravel shoulders, will allow for safe use by a variety of different users, including people who walk and bike.

As proposed in the permit, priority at trail crossings should be given to the trail and trail users. Consistent crossing priority is intuitive and safe for users of both the trail and the driveways and roads that cross the trail.

When complete, the trail will be an even greater community amenity than in it's interim state, and will provide a safe option for people who bike to travel to and through Sammamish. Please complete the trail.

Sincerely,

Zhixiong Wu 24022 SE 10th ST Sammamish, WA 98075 4255166911

### **Lindsey Ozbolt**

From: Donahue, Kelly <Kelly.Donahue@kingcounty.gov>

Sent: Monday, January 23, 2017 5:24 PM

**To:** Lindsey Ozbolt; Auld, Gina; Priya Singh; Samantha DeMars-Hanson; rreyes@prrbiz.com

**Subject:** FW: 170123 ELST South Samm B - Hollomon - Meeting **Attachments:** 170123 ELST South Samm B - Hollomon - Beach Access.pdf

#### Lindsey,

FYI a letter sent to a homeowner regarding a concern about beach access this summer.

#### Kelly

From: ELST Master Plan

Sent: Monday, January 23, 2017 9:30 AM

To: mhollomon@yahoo.com

Subject: 170123 ELST South Samm B - Hollomon - Meeting

Dear Ms. Hollomon,

Thank you for your interest in the East Lake Sammamish Trail Project. Please see the attached regarding your call to the project hotline on January 17, 2017. Please let me know if you have any questions.

Regards,

Kelly Donahue Community Engagement

King County Department of Natural Resources 201 South Jackson Street, Suite 700 Seattle, WA 98104-3854 Project Hotline: 1-888-668-4886





January 23, 2017

Dear Ms. Hollomon,

Thank you for your interest in the East Lake Sammamish Trail. Please see your comments, as well as the King County response below. Let me know if you have any questions.

**Comment:** Ms. Hollomon is a part of the Inglewood Beach Club, and would like to make sure they are still going to have access to the entrance come summer. The entrance is located at the bottom of Inglewood Hill.

King County Response: Thank you for taking the time to speak with me on the phone last week regarding the South Sammamish B segment. The earliest anticipated start date for construction of South Sammamish B is 2018. I understand from our conversation you have concerns regarding maintaining access to the beach during construction. As we discussed, any comments, questions or concerns that you have regarding the design and/or construction of South Sammamish B should be formally submitted to Lindsey Ozbolt, City of Sammamish during the permit comment period, which ends at 5:00 pm on January 27, 2017. For additional information regarding the permit process, Lindsey can be reached at:

#### lozbolt@sammamish.us

If you have any other questions or concerns regarding this trail, please feel free to contact the project hotline at 1-888-668-4886 or <a href="mailto:ELST@kingcountv.gov">ELST@kingcountv.gov</a>. You may also visit the project website, King County Park's <a href="mailto:blog">blog</a>, and our <a href="mailto:Twitter">Twitter</a> page for up-to-date information on this and other projects.

Sincerely,

Kelly Donahue Community Engagement

King County Department of Natural Resources 201 South Jackson Street, Suite 700 Seattle, WA 98104-3854 Project Hotline: 1-888-668-4886

# RE: Concern for inglewood beach club

## **Lindsey Ozbolt**

Wed 1/25/2017 4:17 PM

To:Michelle Hollomon <mhollomon@yahoo.com>;

#### Michelle.

This comment will also be added to and reviewed in SSDP2016-00414 East Lake Sammamish Trail Inglewood Parking Lot Shoreline Substantial Development Permit file.

Best.

## Lindsey Ozbolt

Associate Planner I City of Sammamish I Department of Community Development 425.295.0527

From: Michelle Hollomon [mailto:mhollomon@yahoo.com]

**Sent:** Wednesday, January 25, 2017 12:49 PM **To:** Lindsey Ozbolt <LOzbolt@sammamish.us> **Subject:** Re: Concern for inglewood beach club

Hello Lyndsey, this is the message that should have been included in the email. Thank you. Hello, I would like to leave a comment regarding the inglewood beach club access from the Sammamish lake trail. I understand it will be under construction beginning 2018. What assurances can we have that you will provide access to the inglewood beach club for members during construction? Thank you,

Michelle Hollomon, MA, LMHC
PLEASE KEEP CONTENTS CONFIDENTIAL
www.michellehollomon.com
Sent from my iPhone

On Jan 25, 2017, at 11:34 AM, Lindsey Ozbolt < LOzbolt@sammamish.us > wrote:

Michelle, No attachment was found.

## Lindsey Ozbolt

Associate Planner I City of Sammamish I Department of Community Development 425.295.0527

From: Michelle Hollomon [mailto:mhollomon@yahoo.com]

Sent: Monday, January 23, 2017 1:06 PM
To: Lindsey Ozbolt <<u>LOzbolt@sammamish.us</u>>
Subject: Concern for inglewood beach club

To Lyndsey Ozbolt -Please review and respond- thank you.

Michelle Hollomon, MA, LMHC
PLEASE KEEP CONTENTS CONFIDENTIAL
www.michellehollomon.com
Sent from my iPhone

## Begin forwarded message:

From: Michelle Hollomon < mhollomon@yahoo.com >

Date: January 20, 2017 at 2:24:32 PM PST

To: slee@sammamish.us

Subject: Concern for inglewood beach club

regarding

# RE: Concern for inglewood beach club

## **Lindsey Ozbolt**

Wed 1/25/2017 3:53 PM

To:Michelle Hollomon <mhollomon@yahoo.com>;

#### Dear Michelle,

Thank you for contacting the City of Sammamish regarding the current Shoreline Substantial Development Permit Application for East Lake Sammamish Trail Segment 2B (SSDP2016-00415).

Your comments have been received and will be included in the project record. At the close of the comment period, all comments will be compiled and provided to King County for review and response. You will be included in future notices the City issues for this proposal.

Regards,

## **Lindsey Ozbolt**

Associate Planner I City of Sammamish I Department of Community Development 425.295.0527

From: Michelle Hollomon [mailto:mhollomon@yahoo.com]

**Sent:** Wednesday, January 25, 2017 12:49 PM **To:** Lindsey Ozbolt <LOzbolt@sammamish.us> **Subject:** Re: Concern for inglewood beach club

Hello Lyndsey, this is the message that should have been included in the email. Thank you.

Hello, I would like to leave a comment regarding the inglewood beach club access from the Sammamish lake trail. I understand it will be under construction beginning 2018. What assurances can we have that you will provide access to the inglewood beach club for members during construction? Thank you,

Michelle Hollomon, MA, LMHC
PLEASE KEEP CONTENTS CONFIDENTIAL
www.michellehollomon.com
Sent from my iPhone

On Jan 25, 2017, at 11:34 AM, Lindsey Ozbolt < LOzbolt@sammamish.us > wrote:

Michelle, No attachment was found.

## Lindsey Ozbolt

Associate Planner I City of Sammamish I Department of Community Development 425.295.0527

From: Michelle Hollomon [mailto:mhollomon@yahoo.com]

Sent: Monday, January 23, 2017 1:06 PM
To: Lindsey Ozbolt <<u>LOzbolt@sammamish.us</u>>
Subject: Concern for inglewood beach club

To Lyndsey Ozbolt -Please review and respond- thank you.

Michelle Hollomon, MA, LMHC
PLEASE KEEP CONTENTS CONFIDENTIAL
www.michellehollomon.com
Sent from my iPhone

Begin forwarded message:

From: Michelle Hollomon < mhollomon@yahoo.com >

Date: January 20, 2017 at 2:24:32 PM PST

To: slee@sammamish.us

Subject: Concern for inglewood beach club

regarding

# RE: SSDP Comment for 109 East Lake Sammamish Pkwy SE, Peck Residence

## **Lindsey Ozbolt**

Mon 1/23/2017 11:33 AM

To:April Zangl Peck <aprilzangl@hotmail.com>; Steve Peck <stevejpeck@live.com>;

#### Good morning April,

That is a correct summary, the City will review and consider all comments.

Best,

#### Lindsey Ozbolt

Associate Planner I City of Sammamish I Department of Community Development 425.295.0527

From: April Zangl Peck [mailto:aprilzangl@hotmail.com]

**Sent:** Monday, January 23, 2017 9:52 AM

**To:** Lindsey Ozbolt <LOzbolt@sammamish.us>; Steve Peck <stevejpeck@live.com> **Subject:** Re: SSDP Comment for 109 East Lake Sammamish Pkwy SE, Peck Residence

#### Hi Lindsey,

Thank you for your prompt response. Besides compiling our comments, what else is the City of Sammamish doing with these comments? My understanding was the City of Sammamish was also reviewing and taking the comments into consideration when approving the plans. Am I misunderstanding what the comments are being used for?

April (Zangl) Peck 425.829.4917

From: Lindsey Ozbolt < LOzbolt@sammamish.us >

**Sent:** Monday, January 23, 2017 8:40 AM

To: April Zangl Peck

Subject: RE: SSDP Comment for 109 East Lake Sammamish Pkwy SE, Peck Residence

Dear Peck Family,

Thank you for contacting the City of Sammamish regarding the current Shoreline Substantial Development Permit Application for East Lake Sammamish Trail Segment 2B (SSDP2016-00415).

Your comments have been received and will be included in the project record. At the close of the comment period, all comments will be compiled and provided to King County for review and response. You will be included in future notices the City issues for this proposal.

Regards,

## Lindsey Ozbolt

Associate Planner I City of Sammamish I Department of Community Development 425.295.0527

From: April Zangl Peck [mailto:aprilzangl@hotmail.com]

Sent: Sunday, January 22, 2017 6:19 PM

To: Lindsey Ozbolt < LOzbolt@sammamish.us >

Cc: Steve Peck < stevejpeck@live.com >

Subject: SSDP Comment for 109 East Lake Sammamish Pkwy SE, Peck Residence

Liz Ozbolt and To Whom Else It May Concern:

My husband, Steve Peck, my children and I are writing with serious concerns, fear and disappointment with King County's plans (and the unknown plans) to expand the development of the East Lake Sammamish Trail. In early 2015, through exhaustive dedication to our labors, we finally realized our dream to own a home on Lake Sammamish. We felt excited and extremely fortunate to finally own something we worked so hard for and excited to find something with so many opportunities. My husband loved the lake, outbuildings and shop, my children loved the 27 – 75-year-old blueberry bushes and I loved the space which gave my children more room to roam and learn the value of work. After King County's plans, we are overwhelmed with feelings of disappointment and sadness. Further, we are uneasy knowing there is still plans we are unaware of. What other plans does King County have for our land? The City of Sammamish has no legal authority to approve the Shoreline Substantial Development Permit until issues like ours, along with countless others, are addressed and the public has had a chance to review the complete (90%) plans to assess the county's response. We urge the City of Sammamish for help in modifying King County's plans for the East Lake Sammamish trail. We love the trail and believe it is a community asset but we believe the expansion is severely encroaching on our property and must be modified.

Through a detailed Ownership Research Report conducted by Graddon Consulting and Research (findings affirmed by the Federal Court of Claims through Judge Horne's extensive ruling) who has studied the historic ownership and title of our land, we have confidence that the Right of Way Deed of May 6, 1887 does not chain to either the Land Conservancy of Seattle and King County nor King County because the legal description of the Quit Claim Deeds under which King County claims it alleged fee simple ownership purports to convey only the right of way as now located and constructed. Therefore, King County not only does not own fee simple absolute title to the land upon which it purports to desire to expand the East Lake Sammamish Trail, it factually has no chain of title claims whatsoever to our land. There is strong factual evidence both from the language of the Right of Way Deed of May 6, 1887 and the historical time, place and manner context of the use of conveyance document executed by Bill Sbedzue and Lucinda Sbedzue that the parties of the Right of

Way Deed of May 6, 1887 intended only the conveyance of a mere easement for the sole purpose of locating, constructing and operating a railroad and never intended to convey a fee simple absolute interest in the property described by the Right of Way Deed of May 6, 1887. In addition, at the time of the purported acquisition of the property by way of Quit Claim Deed from the Land Conservancy of Seattle and King County to King County, the title insurance company had significant concerns about what interests, if any King County actually obtained from the Quit Claim Deed. First American Title Insurance Company has further corroborated Graddon Consulting's analyses and conclusions indicating that the property claimed now by King County was owned feed simple absolute to the previous owners whom we purchased our home, Raab and Matrinez, and upon our purchase of the property we've obtained Quit Claim Deed for fee simple ownership of the Right of Way. We are not arguing against having a public trail, we are asking for a trail allowing for Right of Way Deed for a surface easement with a similar size to the current trail. The proposed trail is far overreaching to what currently exists and compared to what other Rails to Trails development exists.

The proposed development plans give us cause for serious concern. Especially since they are only 60% of what is to come. Here is a list of our specific concerns:

- The proposed 60% plans show three lines that significantly impact our property beyond where the current trail resides and are costly, unnecessary and invasive. The Clearing and Grubbing, Fill and Dispersion lines (AL27-AL28/LA16) significantly impact our property, going beyond the proposed expanded 18' trail and adding an additional 10-12' (see CS2) more to the west side of the trail for clearing, development, etc. This proposed plan would remove much of the features, appeal and sentiment our property has for us. In this area lies 27 75-year-old blueberry bushes and once botanical gardens historically known on the Eastside before roads even existed. I cannot begin to understand why this would be okay for someone to remove from our property. Plant retention is significant to all trail residence. In our short period of time owning our property, it has become an opportunity for my children to learn the value of work and provide service to those around us. In addition to the blueberry bushes being removed, a long-since (over 30 years old) pre-established workshop structures and chain-link fence providing security look as if they are to be removed and not replaced. The structures, fence and the blueberry bushes have existed for several decades and in no way impede the current trail nor the planned initial 18' trail expansion. The 60% proposed plans have added Clearing and Grubbing areas that are excessive and unnecessary that remove our preexisting structures and plants. This area of land is flat, has several plants that absorb moisture and has not historically been known for an area needing run off. With the expansion of a trail with a nonpermeable surface, other less invasive (and less costly) drain off options exist that we'd be willing to explore and help develop with King County, such as a French drain, dry well, or swale (in addition to the plant life that already exists). A fence also must be replaced to provide security to my family. From the trail, our home does not provide a view to the lake, only directly to the window and access points of our home. Replacing the existing security fence for my young children's safety is absolutely and irrevocably necessary. Finally, the plans which only indicate 60% being shown and yet are requesting your approval, do not show what plants they wish to replace our plants, structure and fence with. I've never heard of plans being approved with only 60% communication. Developing other drainage options other than the proposed C&G and dispersion plans would allow our structures, plants and fence to exist with an 18' trail as already developed in other areas of the trail.
- The county's existing plans (EX16) are not accurately displaying our property which borders the eastside of the trail. The county correctly notes a compost bin but does not display a fence

along the trail line enclosing a garden and wrapping around by East Lake Sammamish Pkwy SE with tall bordering pine trees. The existing irrigation which currently runs under the trail for the gardens is shown but does not look to be replaced in the proposed plans. Measuring from the centerline of the trail for a width of 18' (9' each side of center line), the gardens do not impose on the county's plan and are consistent to the fruitful beauty of the area. We would also like the plans to show our irrigation being maintained running to the eastside of the trail. We disagree that the county would remove this from our property since it does not conflict with an 18' trail as developed in other areas of the trail.

On a separate Tree Preservation Plan (TP16), we've noticed that the county plans to save a tree on our property beyond the Clearing and Grubbing line and boarding the R/W line that is currently growing into a powerline. Frankly, it is makes no sense that the County would be clearing much of the benefits and appeal of our property yet deeming a tree that is potentially hazardous to remain.

We thank you for your time in seriously considering and acknowledging our comments and concerns. In my profession, I've been fortunate to travel and learn about many other areas around the world. I'm always thankful and happy to return home. I feel blessed to live in America, live in a democracy with the constitution and knowledge that I live in a land of opportunity. I've personally been blessed to experience how hard work can transform someone's life. I feel shocked that the intent of a Right of Way Deed easement and ownership of many properties on Lake Sammamish including my own have been convoluted and transformed into something which it is not. We urge the City of Sammamish for help in modifying King County's plans for the East Lake Sammamish trail. King County is being unfair in their pursuit to develop the trail. They claim they are trying to work with the homeowners to be fair but their actions do not match their accommodating words. The City of Sammamish has no legal authority to approve the Shoreline Substantial Development Permit until issues like ours, along with countless others, are addressed and the public has had a chance to review the complete (90%) plans to assess the county's response. I hope these issues can be resolved and the community can enjoy the benefits the East Lake Sammamish Trail has to offer. My husband and I would greatly appreciate the opportunity to speak with someone further about alternative drainage and development options to maintain both our interests and the interests of the trail. Please feel free to contact us with the details below.

Sincerely,

The Peck Family

April Peck I <u>AprilZangl@Hotmail.com</u> I 425.829.4917 Steve Peck I <u>SteveJPeck@Live.com</u> I 425.829.0838

# RE: ELST Segment 2B - SSDP2016-00414 & 00415

## **Lindsey Ozbolt**

Wed 1/25/2017 9:38 AM

To:Bill Way <bill.sammamish@gmail.com>;

Dear Bill.

Thank you for contacting the City of Sammamish regarding the current Shoreline Substantial Development Permit Application for East Lake Sammamish Trail Segment 2B (SSDP2016-00415).

Your comments have been received and will be included in the project record. At the close of the comment period, all comments will be compiled and provided to King County for review and response. You will be included in future notices the City issues for this proposal.

Regards,

#### Lindsey Ozbolt

Associate Planner I City of Sammamish I Department of Community Development 425.295.0527

From: Bill Way [mailto:bill.sammamish@gmail.com]

**Sent:** Monday, January 23, 2017 5:10 PM

To: Lindsey Ozbolt <LOzbolt@sammamish.us>

Cc: Lyman Howard <a href="mailto:lhoward@sammamish.us">lhoward@sammamish.us</a>; City Council <a href="mailto:citycouncil@sammamish.us">citycouncil@sammamish.us</a>;

Subject: ELST Segment 2B - SSDP2016-00414 & 00415

Ms. Ozbolt:

Attached are my comments on King County's East Lake Sammamish Trail Segment 2B proposal

3451 E. Lk. Samm. Shorelane NE Sammamish, WA. 98074 January 23, 2017

Lindsey Ozbolt Associate Planner 801 – 228<sup>th</sup> Avenue SE Sammamish, WA. 98075 lozbolt@sammamish.us.

Re: East Lake Sammamish Trail Segment 2B - SSDP2016-00415 & ELST parking SSDP2016-00414

Ms. Ozbolt:

As an adjoining landowner to the regional trail, I am an avid supporter. And over half my neighbors have become sold on the trail after-the-fact. It has provided locals a mechanism to build community and to keep or get fit. Before the trail we drove to Redmond to work out. Now we ride bicycles to potlucks one mile away.

After reading the drawings provided at City Hall, I was impressed with the County's "meandering" of trail centerline from wetlands and significant trees as well as homes when possible.

The most fundamental question at hand is whether the County owns an easement or a right of way (ROW). Having lived "along the tracks" for 60 years, reviewed maps, and read legal descriptions, I have long concluded it is a ROW. If there are a few exceptions, then deal with the exceptions as such. Railroad law is as powerful as government ROW's. When the 405 freeway ROW is exercised to 8 lanes and concrete walls are put up at the property line, we realize what "edge of ROW" means. Similarly, when witnessing 5 box cars derail and lying on their side at the entrance to Weber Point, I had a defining moment of what "ROW" meant. When the rail was active, Weber Point paid a yearly fee for the privilege of having a road easement that crossed the ROW. The County, through the Cascade Land Conservancy, acquired the Northern Pacific ROW as part of the federal Rails-to-Trails program. Fundamental to this program is the requirement of allowing the potential conveyance back to Rails in the future. This means the entire ROW!

It doesn't matter how many livid adjoining property owners express their displeasure. The City may have already approved homes and support buildings without confirming they are outside the ROW; prior to the City, the County did as well. Occupying space with the government (or railroad) ROW is different than occupying space owned by your private neighbor – there is no adverse possession. Adjoining landowner's have always carried this notion of adverse possession. Be wary of spending Sammamish taxpayer's money in lost legal cases. And realize that you have a dramatic open space along a regional trail paid for by others for the entire eastern flank of the lake that is the City's namesake. Adjoining residents may occupy much of this land but it is not their property. Indeed, cutting a deal to "give" the property to adjoining property owners so as to allow an improved regional trail would be counter to the federal rail bank and the County would be held liable for such indiscretion.

One environmental mitigation opportunity that the regional trail could provide is to restore a little stream for kokanee spawning at the north end of 2B trail segment. It is Stream #143L and is associated with Wetland 30B at Station 464+00. The County drawing says "no mitigation areas at this time". There

is about 300' of channel on the east side of trail in a ditched configuration that could readily be made suitable for kokanee spawning. Spawning gravels could be placed as substrate in intended riffle areas and thereby create pools as resting areas. The stream branches both south and north and the flows could be combined (except in flood) to direct north to maximize base flows. The stream appears to have a terrific base spring flow. The stream crosses under the trail in culvert and goes maybe 60' before emptying into Lake Sammamish. There is a concrete slab that blocks fish migration at its mouth, but with landowners cooperation this could be easily solved too.

Sincerely.

A. William Way

cc. Sammamish City Council
Lyman Howard – City Manager

With Way

# RE: Please Approve the Permit for Segment 2B of the ELST

## **Lindsey Ozbolt**

Wed 1/25/2017 9:28 AM

To:colinberg@comcast.net < colinberg@comcast.net >;

Dear Colin,

Thank you for contacting the City of Sammamish regarding the current Shoreline Substantial Development Permit Application for East Lake Sammamish Trail Segment 2B (SSDP2016-00415).

Your comments have been received and will be included in the project record. At the close of the comment period, all comments will be compiled and provided to King County for review and response. You will be included in future notices the City issues for this proposal.

Regards,

Lindsey Ozbolt
Associate Planner | City of Sammamish | Department of Community Development
425 295 0527

----Original Message----

From: Colin Berg [mailto:colinberg@comcast.net]

Sent: Monday, January 23, 2017 2:29 PM

To: Lindsey Ozbolt <LOzbolt@sammamish.us>

Subject: Please Approve the Permit for Segment 2B of the ELST

Dear

Dear city of Sammamish,

I am writing this letter in support of the ELST and ask that you approve permit SSDP2016-00415, as submitted.

Your approval of the permit will move us closer to completing this segment of a trail system that can be the envy of metropolitan areas around the country. More than that, it will help to give area residents—pedestrians, runners, and cyclists—a broader range of options to explore and enjoy the area's beautiful natural environment. The trail, as proposed in the permit, will provide a safe walking and biking route through Sammamish. Please support the proposed trail widths, which reflect industry standards (AASHTO).

As a cyclist who rides 5-6000 miles every year, I have a profound appreciation for the rich diversity of our western Washington landscape. The Eastside in particular integrates suburban and rural experiences within short distances, and the trail system affords safe access to this diversity with a minimum intrusion on the environment and personal property.

Please approve the permit with the trail widths as proposed. The 12ft trail with 2ft shoulders will create a safe trail with space for the various different uses of the trail... from running to riding a bike.

Ensuring crossing priority for the trail is an important safety issue. Giving priority to the trail when roads and driveways cross the path will be intuitive for all users, whether in a vehicle, on foot, or on a bike. The trail alignment, as proposed in the permit, provides sight lines for good approach visibility for people on the trail and people crossing the trail.

Thank you for considering this request. I hope, with all sincerity, that you will see the merit of completing this marvelous public resource.

Colin Berg 8205 145th Court NE Redmond, WA 98052 425-736-5135

### **Lindsey Ozbolt**

From: Lindsey Ozbolt

Sent: Monday, January 23, 2017 1:00 PM

**To:** 'datarockstar@yahoo.com'

**Subject:** RE: Please Approve the Permit for Segment 2B of the ELST

Dear Chandan,

Thank you for contacting the City of Sammamish regarding the current Shoreline Substantial Development Permit Application for East Lake Sammamish Trail Segment 2B (SSDP2016-00415).

Your comments have been received and will be included in the project record. At the close of the comment period, all comments will be compiled and provided to King County for review and response. You will be included in future notices the City issues for this proposal.

Regards,

Lindsey Ozbolt
Associate Planner | City of Sammamish | Department of Community Development 425.295.0527

----Original Message-----

From: Chandan Golla [mailto:datarockstar@yahoo.com]

Sent: Monday, January 23, 2017 11:54 AM To: Lindsey Ozbolt <LOzbolt@sammamish.us>

Subject: Please Approve the Permit for Segment 2B of the ELST

Dear

Dear city of Sammamish,

I'm writing to express my support for completing the ELST and approving permit SSDP2016-00415.

Please approve the permit, as submitted.

Biking is all about family time for me. We live a mile from the trail and have been eagerly looking forward to the completion of the bike trail so that we can explore new frontiers. Blocking access to the lake by having private properties on the lake is by itself a huge disadvantage to enjoying nature which every single human being is entitled to by birth - Limiting bike access along the lake is worse. Please do consider this request with the broader human aspect in mind.

Approval of the permit will advance completion of the 44 mile regional trail system between Seattle and the foothills of the Cascades. The trail, as proposed in the permit, will provide a safe walking and biking route through Sammamish. Please support the proposed trail widths, which reflect industry standards (AASHTO).

A 12ft trail with 2ft shoulders will create a safe trail with space for the various different uses of the trail... from running to riding a bike. Please approve the permit with the trail widths as proposed.

Ensuring crossing priority for the trail is an important safety issue. Giving priority to the trail when roads and driveways cross the path will be intuitive for all users, whether in a vehicle, on foot, or on a bike. The trail alignment, as proposed in the permit, provides sight lines for good approach visibility for people on the trail and people crossing the trail.

Please approve the permit, as proposed, with expediency.

Chandan Golla 6220 189th PL NE Redmond, WA 98052 4255223191