From: Bull, Trishah <Trishah.Bull@kingcounty.gov>
Sent: Monday, January 30, 2017 10:32 AM
To: marywictor@comcast.net; Mike Ammerlaan

Cc: Lindsey Ozbolt

Subject: RE: Public Comment (0)--KC Trail ELST Segment 2B--SSDP2016-00415 Fwd3: Access to

Beach Rights easement R.M. Kantonen

Ms. Wictor,

Thank you for the email. This message is to confirm receipt of the materials and affirm that I will be your point of contact during the review process. Moving forward, I will have a better understanding of timing after I meet with management to scope the concern.

Please feel free to contact me with any questions.

Thank you, Trishah

Trishah Bull

Real Property Agent | King County Parks | Capital Planning & Land Management Section 206-477-3929 | trishah.bull@kingcounty.gov

From: marywictor@comcast.net [mailto:marywictor@comcast.net]

Sent: Friday, January 27, 2017 2:35 PM **To:** Bull, Trishah; Mike Ammerlaan **Cc:** lozbolt@sammamish.us

Subject: Fwd: Public Comment (0)--KC Trail ELST Segment 2B--SSDP2016-00415 Fwd3: Access to Beach Rights

easement R.M. Kantonen

Dear Trishah Bull / King County, & cc: Lindsey Ozbolt / Associate Planner at the City of Sammamish for Public Comment on K.C. Trail - ELST

Kelly Donahue had given this request originally to Heather Marlow/K.C., who we understand is no longer available. Kelly told us this week to forward this same request to you for actual response. [I am also copying lozbolt@sammamish.us so that the email will be recorded along with the attachments in the official Public Comment period which has a deadline of today at 5:00pm on this Friday, January 27, 2017.] Note: R.M. Kantonen recently sold his home, and the new owner is Mike Ammerlaan who is copied on this email.

We look forward, as Tamarack residents (many of whom have the 1968 Beach & Swimming rights recorded by doc #6328552--attached) listed with their title/warranty deed information. Mike also had a copy of the 1983 Short Plat #481035--now attached as well. There are about 210 lots in Tamarack and about 175 homes have been built (80% developed now) since this historic area was recorded directly by the King County Assessor as a Plat in 1964.

The other attachments where those couple scans made by Mr. Kantonen who was a long-time resident of Tamarack and initiated his questions and enumerated the BOLDed "1-4 Desired 29

Remedies" he puts forth at the very bottom of this email from 9/21/2016. {Heather Marlow had never responded at all.}

Please review and respond back to the new owner Mike Ammerlaan. You can also contact me by phone if you wish since I am re-submitting this request for consideration and response from King County for ELST and our easement rights.

Sincerely, Mary Wictor 425-283-7253 mobile 425-836-9819 home/office 408 208th Ave NE, Sammamish, WA 98074 since 6/2000 in Tamarack

From: "marywictor" < marywictor@comcast.net > To: "Mike Ammerlaan" < ammerlaan@live.com > Sent: Tuesday, January 24, 2017 8:04:10 PM

Subject: Fwd3: Access to Beach Rights easement R.M. Kantonen

Mike--here is the only formal reply Mark got from K.C. Their attachment refers to "Heather Marlow"... who is no longer with K.C. or that department.

Today Kelly Donahue told me at Sammamish City Hall when I talked with them about K.C. Trail details that this is the person to re-request from:

Trishah.Bull@kingcounty.gov

Note: Mark's original attachment/scans were dropped, but I have reattached them, plus the .pdf of 1983.10.07-0974 Short Plat #481035 Hess did in 1983 which I got recently via email from you.

Kelly suggested formally re-emailing to Trishah the information so that King County can followup up directly with you as the new owner. ~ Mary

From: "ELST Master Plan" < ELST@kingcounty.gov>

To: kantonen5@comcast.net

Cc: "marywictor" <marywictor@comcast.net>, psanford@windermere.com

Sent: Monday, September 26, 2016 7:17:09 PM

Subject: RE: Access to Beach Rights easement R.M. Kantonen

Hello Mr. Kantonen,

Thank you for reaching out to the East Lake Sammamish Trail Hotline with your comment regarding property access. Please see the attached response to your comment. Let me know if you have any additional questions or comments.

Regards,

Kelly Donahue Community Engagement

From: <u>kantonen5@comcast.net</u> [kantonen5@comcast.net]

Sent: Wednesday, September 21, 2016 8:36 PM

To: ELST Master Plan

Cc: marywictor@comcast.net; Paula Sanford

Subject: Access to Beach Rights easement R.M. Kantonen

Robert Ryes thank you for your assistance this morning.

As I mentioned during our call I have a deeded easement for beach access on Lake Sammamish, but the access has been blocked by the western fence that parallels the Eastlake Sammamish Trail. I have also been harassed by members of the View Point Community, first denying that I had the rights and then saying the rights were useless because they required the user to cross private land. There are two community beach access points that appear to abut each other Lot 2 belonging to the View Point residents a privately held property and then just North is the Tamarack Beach rights. The Tamarack beach rights also have a restriction that no boats are to be buoyed that it is for water and swimming access only. The View Point residences use this strip of beach and water access to Buoy their boats in violation of the easement stipulations. They are not inclined to accept what some feel is an intrusion on their rights. I have dealt with this intimidation tactic for 30 years. I am ready to get this closed.

I've attached several documents for King County Parks to review.

- 1. Copy of my deeded beach rights
- 2. Copy of the easement legal description
- 3. Copy of the location for the beach rights, Orig version and a updated KC plot map
- 4. Copy of the section map for the area
- 5. Copy of the Tamarack subdivision covenants and plot map

I apologize they may not be in the correct order. Please let me know if their is any other questions I might be able to answer. I did use this beach access while the easement was under Burlington Northern Railroad and my children were small. I'm in the process of selling my home and a potential buyer was harassed and told that the Beach rights was a hoax. This could have been a very costly and libelous statement if I wished to pursue legal action. I would rather just get this cleared up.

Desired remedies:

- 1. King County Parks install a gate access to Beach easement
- 2. Place signage noting the access is for Tamarack residences
- 3. Confirm that access is within the 100 foot right away easement controlled by King County Parks
- 4. Confirm this in writing

Thank you

Raymond Mark Kantonen 116 Louis Thompson Rd NE Sammamish WA, 98074 Lot 84 Tamarack Subdivision Mobile (425) 765-7800

From: Lindsey Ozbolt

Sent: Friday, February 3, 2017 3:56 PM 'marywictor@comcast.net'

Subject: RE: Public Comment (0)--KC Trail ELST Segment 2B--SSDP2016-00415 Fwd3: Access to

Beach Rights easement R.M. Kantonen

Dear Mary,

Thank you for contacting the City of Sammamish regarding the current Shoreline Substantial Development Permit Application for East Lake Sammamish Trail Segment 2B (SSDP2016-00415).

Your comments have been received and will be included in the project record. At the close of the comment period, all comments will be compiled and provided to King County for review and response. You will be included in future notices the City issues for this proposal.

Regards,

Lindsey Ozbolt

Associate Planner | City of Sammamish | Department of Community Development 425.295.0527

From: marywictor@comcast.net [mailto:marywictor@comcast.net]

Sent: Friday, January 27, 2017 2:35 PM

To: Trishah.Bull@kingcounty.gov; Mike Ammerlaan <ammerlaan@live.com>

Cc: Lindsey Ozbolt <LOzbolt@sammamish.us>

Subject: Fwd: Public Comment (0)--KC Trail ELST Segment 2B--SSDP2016-00415 Fwd3: Access to Beach Rights easement

R.M. Kantonen

Dear Trishah Bull / King County, & cc: Lindsey Ozbolt / Associate Planner at the City of Sammamish for Public Comment on K.C. Trail - ELST

Kelly Donahue had given this request originally to Heather Marlow/K.C., who we understand is no longer available. Kelly told us this week to forward this same request to you for actual response. [I am also copying lozbolt@sammamish.us so that the email will be recorded along with the attachments in the official Public Comment period which has a deadline of today at 5:00pm on this Friday, January 27, 2017.] Note: R.M. Kantonen recently sold his home, and the new owner is Mike Ammerlaan who is copied on this email.

We look forward, as Tamarack residents (many of whom have the 1968 Beach & Swimming rights recorded by doc #6328552--attached) listed with their title/warranty deed information. Mike also had a copy of the 1983 Short Plat #481035--now attached as well. There are about 210 lots in Tamarack and about 175 homes have been built (80% developed now) since this historic area was recorded directly by the King County Assessor as a Plat in 1964.

The other attachments where those couple scans made by Mr. Kantonen who was a long-time resident of Tamarack and initiated his questions and enumerated the BOLDed "1-4 Desired

Remedies" he puts forth at the very bottom of this email from 9/21/2016. {Heather Marlow had never responded at all.}

Please review and respond back to the new owner Mike Ammerlaan. You can also contact me by phone if you wish since I am re-submitting this request for consideration and response from King County for ELST and our easement rights.

Sincerely, Mary Wictor 425-283-7253 mobile 425-836-9819 home/office 408 208th Ave NE, Sammamish, WA 98074 since 6/2000 in Tamarack

From: "marywictor" < marywictor@comcast.net > To: "Mike Ammerlaan" < ammerlaan@live.com > Sent: Tuesday, January 24, 2017 8:04:10 PM

Subject: Fwd3: Access to Beach Rights easement R.M. Kantonen

Mike--here is the only formal reply Mark got from K.C. Their attachment refers to "Heather Marlow"... who is no longer with K.C. or that department.

Today Kelly Donahue told me at Sammamish City Hall when I talked with them about K.C. Trail details that this is the person to re-request from:

Trishah.Bull@kingcounty.gov

Note: Mark's original attachment/scans were dropped, but I have reattached them, plus the .pdf of 1983.10.07-0974 Short Plat #481035 Hess did in 1983 which I got recently via email from you.

Kelly suggested formally re-emailing to Trishah the information so that King County can followup up directly with you as the new owner. ~ Mary

From: "ELST Master Plan" < ELST@kingcounty.gov>

To: kantonen5@comcast.net

Cc: "marywictor" <marywictor@comcast.net>, psanford@windermere.com

Sent: Monday, September 26, 2016 7:17:09 PM

Subject: RE: Access to Beach Rights easement R.M. Kantonen

Hello Mr. Kantonen,

Thank you for reaching out to the East Lake Sammamish Trail Hotline with your comment regarding property access. Please see the attached response to your comment. Let me know if you have any additional questions or comments.

Regards,

Kelly Donahue Community Engagement

From: <u>kantonen5@comcast.net</u> [kantonen5@comcast.net]

Sent: Wednesday, September 21, 2016 8:36 PM

To: ELST Master Plan

Cc: marywictor@comcast.net; Paula Sanford

Subject: Access to Beach Rights easement R.M. Kantonen

Robert Ryes thank you for your assistance this morning.

As I mentioned during our call I have a deeded easement for beach access on Lake Sammamish, but the access has been blocked by the western fence that parallels the Eastlake Sammamish Trail. I have also been harassed by members of the View Point Community, first denying that I had the rights and then saying the rights were useless because they required the user to cross private land. There are two community beach access points that appear to abut each other Lot 2 belonging to the View Point residents a privately held property and then just North is the Tamarack Beach rights. The Tamarack beach rights also have a restriction that no boats are to be buoyed that it is for water and swimming access only. The View Point residences use this strip of beach and water access to Buoy their boats in violation of the easement stipulations. They are not inclined to accept what some feel is an intrusion on their rights. I have dealt with this intimidation tactic for 30 years. I am ready to get this closed.

I've attached several documents for King County Parks to review.

- 1. Copy of my deeded beach rights
- 2. Copy of the easement legal description
- 3. Copy of the location for the beach rights, Orig version and a updated KC plot map
- 4. Copy of the section map for the area
- 5. Copy of the Tamarack subdivision covenants and plot map

I apologize they may not be in the correct order. Please let me know if their is any other questions I might be able to answer. I did use this beach access while the easement was under Burlington Northern Railroad and my children were small. I'm in the process of selling my home and a potential buyer was harassed and told that the Beach rights was a hoax. This could have been a very costly and libelous statement if I wished to pursue legal action. I would rather just get this cleared up.

Desired remedies:

- 1. King County Parks install a gate access to Beach easement
- 2. Place signage noting the access is for Tamarack residences
- 3. Confirm that access is within the 100 foot right away easement controlled by King County Parks
- 4. Confirm this in writing

Thank you

Raymond Mark Kantonen 116 Louis Thompson Rd NE Sammamish WA, 98074 Lot 84 Tamarack Subdivision Mobile (425) 765-7800

EASEMENT FOR BEACH RIGHTS

NORTHWESTERN CAFITAL CORPORATION, as Grantor, hereby grants to each resident of that parcel of land known as Assessor's Flat of Tamarack, according to the plat recorded in Volume 76 of Plats, pages 36-37, records of the Auditor of King County, Washington, the nonexclusive right to use for beach and swimming purposes the following described property:

The Westerly ten feet of the easterly twenty feet of that portion of Government Lot 4, Section 6, Township 24 North, Range 6 East, Willamette Meridian, lying west of the Northern Pacific Railway Company right of way and lying north of the line which is parallel to and 100 feet north of the westerly production of the south line of Tract "A" of View Point Park.

DATED this ist day of April

NORTHWESTERN CAPITAL CORPORATION

STATE OF MICHIGAN COUNTY OF WAYNE

On this <u>lst</u> day of <u>April</u> , 1968, before me, the undersigned, a Notary Public in and for the State of Michigan, duly commissioned and sworn personally appoared

Ray Nigro of Northwestern Capital Corporation, esident corporation, and .President__ the corporation that executed the foregoing instrument, and acknowledged the said instrument to be the free and voluntary act and deed of said corporation, for the uses and purposes therein mentioned, and on oath stated that he is authorized to execute the said instrument and that the seal affixed is the corporate seal of said corporation.

WITHESS my hand and official seal hereto affixed day and year in this certificate above written.

> Notary Public in and State of Michigan, residing at 4868 Nottingham, Dergett, Michigan

> > Heapest 1

ned to August 1941 Rott and August 1951 Rott and Au

Heralder Andrews Come by Andrews

NINA VACRATSIS Notary Public, Washing County, Mich M. Colombia

Exhibit 29 P2016-00415 002298

SHORT PLAT NO 46/635

S. 6 T. 4 R. 6

KING COUNTY, WASHINGTON

			This space reserved for recorder's use	APPROVAL
			recorder's use	Department of Planning and Community Development Building and Land Development Division
				Examined and approved this 6^{+} day of
				Octobr 19 83
				By Der
	3	1	Ţ 13 0	Manager, Building & Land Development Division
8316070974			Jú 4	Department of Public Works
170				Examined and approved this 6^{+4} day of
100			Filed for record at the	2 11 3 3 3
8			request of:	Director Je Franch PS
			_ James H. Hess Name	21100101
			va we	Department of Assessments
	J. e. ľ.			Examined and approved this, day of
	Number			May , 19 63
	ling		Return to:	HARIFY H. NOFFE
	Recording		Building & Land Development 450 KC Administration Bldg	Assessor (): Mael
Į		'	Seattle, Washington 98104	Deputy Assessor The Assessor The Assessor

LEGAL DESCRIPTION

TOTAL AREA:

83/10/07 #0974 B RECD F 11.80 REV S 15.86 CASKSL ***26.00

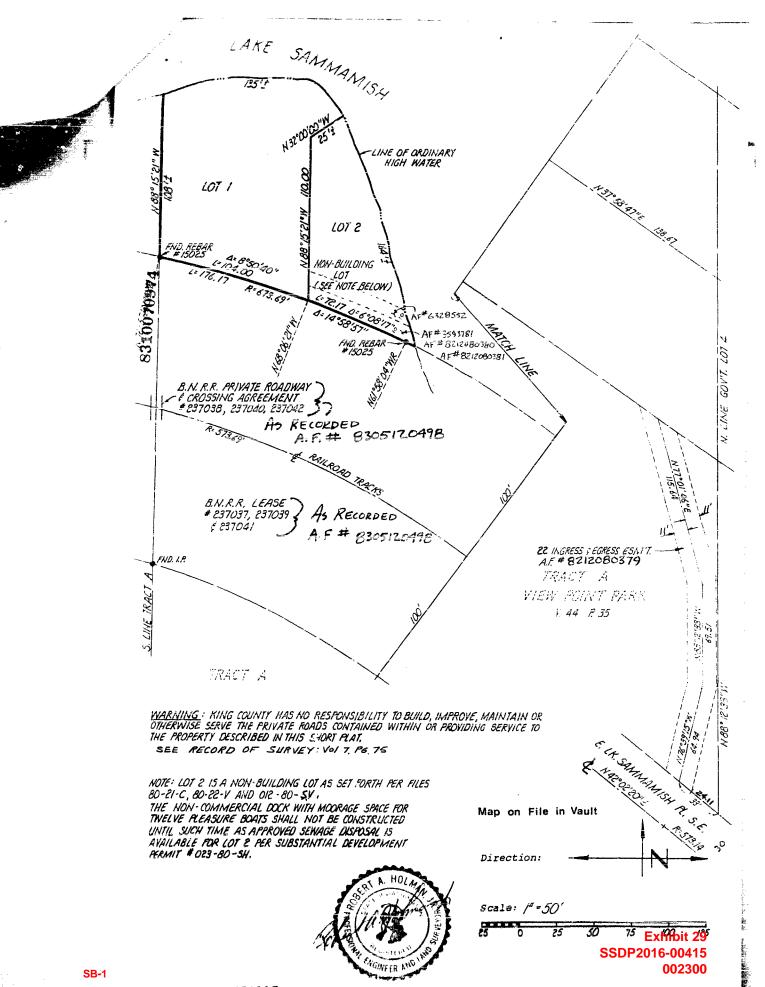
That portion of Government Lot 4, in Section 6, Township 24 North, Pange 6 East, W.M., in King County, Washington, lying west of the Northern Pacific Railway Company's right-of-way and lying north of the westerly production of the south line of Tract "A" of View Point Park, according to the plat recorded in Volume 44 of Plats, page 35, in King County, Washington.

Together with second class shorelands adjoining.

Together with an easement for ingress, egress, and utilities over and across a strip of land 22 feet in width lying 11 feet on each side of the following described centerline:

Beginning at a point on the East line of said Tract "A", which is 33.00 feet as measured along said East line, Southerly of the Northeast corner thereof, thence North 76° 39' 15" West a distance of 64.94 feet; thence North 88° 12' 33" Vest a distance of 69.31 feet; thence Sou h 77° 01' 46" West a distance of 115.64 feet, more or less, to a point on the West line of said Tract "A" and the terminus of this description as recorded under AF#8212080379.

Exhibit 29 SSDP2016-00415 002299



ECLAPATION:

Know all men by these presents that wc, the undersigned, owner(s) in fee simple [and contract purchaser(s)] of the land herein described do hereby make a short subdivision thereof pursuant to RCW 58.17.060 and declare this short plat to be the graphic representation of same, and that said short subdivision is made with the free consent and in accordance with the desire of the owner(s).

	In witness whereof we have set our hands, and seals.						
	Man Boni M. How I Cha Khay Buch						
	Charles W. 1855, BOWNI M. HESS Name WOODLAND INVESTMENT & DEVELOPMENT CO.						
7.7	Name CHARLES Of MEYER, PATRICIA B. MEYER Name WOODLAND INVESTMENT & DEVELOPMENT CO.						
03	Name JAMES G. LUND, DOLORES A. LUND Name						
3310070974	STATE OF WASHINGTON) County of) ss.						
න්	On this day personally appeared before me Noblect A Chaffey						
	to me known to be the individual described in and who executed the within and foregoing instrument, and acknowledged that signed the same as free and voluntary act and deed, for the uses and purposes therein mentioned.						
	GIVEN under my hand and official seal this day of						
	Notary Public in and for the State of Washington residing at						
	seal seal						
	STATE OF WASHINGTON) County of Kik/G) ss.						
	On this day personally appeared before me TAVIN FRES						
	to me known to be the individual described in and who executed the within and foregoing instrument, and acknowledged that \times signed the same as \times free and voluntary act and deed, for the uses and purposes therein mentioned.						
	GIVEN under my hand and official seal this day of						
	Notary Public in and for the State of Washington, residing at 1000hw						
	seal						
	in the second se						

Exhibit 29

Page 3 of SSDP2016-00415

00230

SB-1 *F-1088 6/19*

SHORT PLAT NO. __481035

STATE OF La Fa	
County of Ss.	
Public in and for the State of 4	duly commissioned and sworp personally appeared
James H. Hess and Bonni M. Hess	appeared
to me known to be the individual described in and wh	so executed the foregoing instrument, and acknowledged to me
that They, signed and sealed the said instrument as	free and voluntary act and deed for the uses and purposes
therein mentioned.	
WITNESS my hand and official seal hereto affixed th	e day and year in this certificate above written
	Notary Public in and for the State of Lund residing at Processing at August 1988
¥ 50	Materia Publica in and founds Source Loy 4
2	residing at 22 - C2 - T- 4 -7
Acknowledgment by Individual Pior	neer National Title Insurance Company Form L 28)
Acknowledgment by Individual. Pior	- " Company Company Com L 20)
O COF WAS IN	
the same and the s	
STATE OF	
County of ss.	
On this 65 / day of the 6:31	A. D. 19 before me, the undersigned, a Notary
· · · · · · · · · · · · · · · · · · ·	, duly commissioned and sworn personally appeared
Charles O. Meyer and Patricia B. Meyer	
to me known to be the individual described in and who	executed the foregoing instrument, and acknowledged to me
therein mentioned	
WITNESS my hand and official seal hereto affixed the	day and year in this certificate above written.
D. Marine	A-Collese
े पार्टिक के किया है। द	Notary Public in and for the State of La -4
	Notary Public in and for the State of 12.4
(Achanatalaman ha Individual Diones	er National Title Insurance Company Form L 28)
(Mcknowledgment by interrigant: 1 Total	
7. 7. (2) (4)	•
A Comment	
STATE OF (C.7)	
County of San day of Assay	
County of Trace	
On this day of the day	A. D. 19 12 before me, the undersigned, a Notary
• =====	, duly commissioned and sworn personally appeared
James G. Lund and Dolores A. Lund	
to me known to be the individual described in and who	executed the foregoing instrument, and acknowledged to me
that The signed and sealed the said instrument as IFC.	free and voluntary act and deed for the uses and purposes
therein mentioned.	
WITNESS my hand and official seal hereto affixed the	
	1 Cilme
	Notary Public in and for the State of Conf Exhibit 29
	residing at Franchis 29 SSDP2016-00415
(Acknowledgment by Individual, Piones	r National Title Insurance Company. Form L 28) 002302

DECLARATION OF COVENANT FOR NON-BUILDING SHORT PLAT APPROVAL.

"Declaration of Covenant

"1. In consideration of the approval by King County of short Plat , which said plat creates (a lot) (lots) described LOT Z

the undersigned covenants and agrees that no improvements are to be made or placed upon the land for the purpose of human habitation, including tents, tent frames, and trailers or campers, and that no other improvements are made to the property other than fences or those necessary for agricultural open space or forestry purposes unless or until said agricultural, open space, or forestry purposes, unless or until said lot(s) are approved by King County in accordance with County short plat regulations.

- "2. This covenant shall run with the land and is binding on all subsequent owner(s) of the above described lot(s).
- "3. This covenant is enforceable by any purchasers of lots within the same short plat, and by King County.
- "4. Warning: King County has no responsibility to build, improve, maintain or otherwise service any private road contained within or providing service to the above referenced property."

\mathcal{O}
WOODLAND INVESTMENT & DEV. of harles O. Mayer Patricia B. Meyes
H. Charles Owner
De Bonni M. Hear
Jall Dolong Jung
STATE OF WASHINGTON) COUNTY OF KING) SS James of Level Level
On this day personally appeared before me harles O : fatrices B Meyer pune H. House A Heas, to me known to be the individual(s) described
Jin and who executed the within and foregoing instrument and acknowledged that they signed the same as their free and voluntary act and deed, for the uses and purposes therein stated.
Given under my hand and official seal this 12 x day of one. 1983.

of Washington, residing DP2016-00415 002303

A. D. 19 _____ before me, the undersigned, a Notary Public in and for the State of 12 Like duly commissioned and sworn personally appeared to me known to be the individual ___ described in and who executed the foregoing instrument, and acknowledged to me therein mentioned. WITNESS my hand and official seal hereto affixed the day and year in this certificate above written. Votery Public in and for the State of the Manager

Arknowledgment by Individual Proneer Nanonal Title Insurance Company Form L 28)

Washington duly commissioned and sworn personally appeared DAND L FREY

to me known to be the individual _ described in and who executed the foregoing instrument, and ask, awledged to me that __he__ signed and sealed the said instrument as __ free and voluntary act and deed for the uses and purposes

WITNESS my hand and official seal hereto affixed the day and year in this certificate above written.

residing at Alexide

(Acknowledgment by Individual: Pioneer National Title Lisurance Company: Form L 28)

Exhibit 29 SSDP2016-00415 002304





September 26, 2016

Hello Mr. Kantonen.

Thank you for calling the East Lake Sammamish Trail Hotline. You will find your comment as well as the King County response to your comment just below. Thank you for your patience.

Comment: Fence put up alongside trail prevents access to lakeside parcel owned by View ridge Development residents. Only access is through adjacent parcels and those owners are refusing access. Estimates 140 properties should have access to specific parcel. Large impact. Very negative experience working with adjacent property owners to gain access. Wants us to help him work through this problem. Going to send us follow up email to project inbox.

King County Response: Thank you for your email. The questions you have regarding property access have been referred to King County Parks property agent Heather Marlow. Heather can be reached at Heather.Marlow@kingcounty.gov. I have asked Heather or a member of her team to respond your phone call and email.

If you have any other questions or concerns regarding this trail, please feel free to contact the project hotline at 1-888-668-4886 or ELST@kingcounty.gov. You may also visit the project website. King County Park's blog, and our Twitter page for up-to-date information on this and other projects.

Sincerely,

Kelly Donahue Community Engagement

EXHIBIT "A"

Purchaser is entitled to all privileges and uses of Tamarack Beach. Together with Beach Rights in and to the Easterly 10' of that portion of Government Lot 4, Section 6, Township 24 North, Range 6 East, W.M., lying West of the Northern Pacific Railway Company right of way and lying North of the line which is parallel to and 100' North of the Westerly production of the South line of Tract "A" of View Point Park.

DAN Glio/16

Aug 2 5 to Au 48

Exhibit 29 SSDP2016-00415 002306

EASEMENT POR BEACH RIGHTS

NORTHWESTERN CAPITAL CORPORATION, as Grantor, hereby grants to each resident of that parcel of land known as Assessor's Plat of Tamarack, according to the plat recorded in Volume 76 of Plats, pages 36-37, records of the Auditor of King County, Washington, the nonexclusive right to use for beach and swimming purposes the following described property:

The Westerly ten feet of the easterly twenty feet of that portion of Government Lot 4, Section 6, Township 24 North, Range 6 East, Willamette Meridian, lying west of the Northern Pacific Railway Company right of way and lying north or the line which is parallel to and 100 feet north of the westerly production of the south line of Tract "A" of View Point Park.

DATED this lst day of April 1 1968.

NORTHWESTERN CAPITAL CORPORATION

STATE OF MICHIGAN) 88 COUNTY OF WAYNE

On this let day of April , 1968, before me, the undersigned, a Notary Public in and for the State of Michigan, , 1968, before me, the duly commissioned and sworn personally appeared

Ray Nigro , to me known to be the President of Northwestern Capital Corporation, the corporation that executed the foregoing instrument, and acknowledged the said instrument to be the free and voluntary act and deed of said corporation, for the uses and purposes therein mentioned, and on oath stated that he is authorized to execute the said instrument and that the seal affixed is the corporate seal of said corporation.

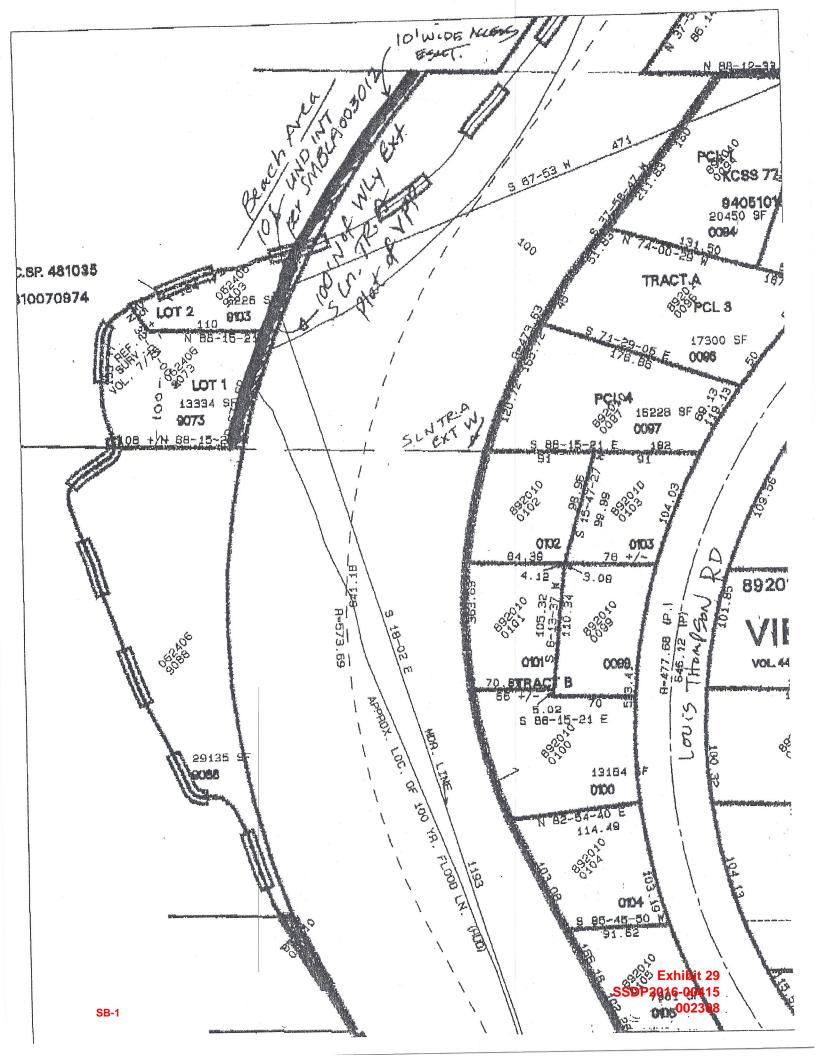
WITNESS my hand and official seal hereto affixed th day and year in this certificate above written.

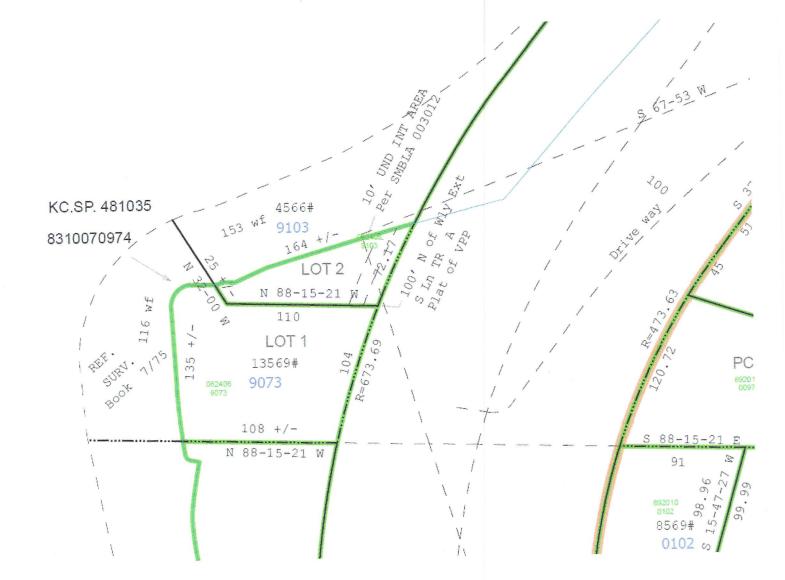
> Notary Public in and f Notary Public in and tan the State of Michigan, residing to N. at 4868 Nottingham, hormoit whichigan

NINA VACRATSIS Netary Public, Wayne County, Mich. n 103 1 17, 1978 M. Camini "

RULEN SEATON SEP 2016-00415

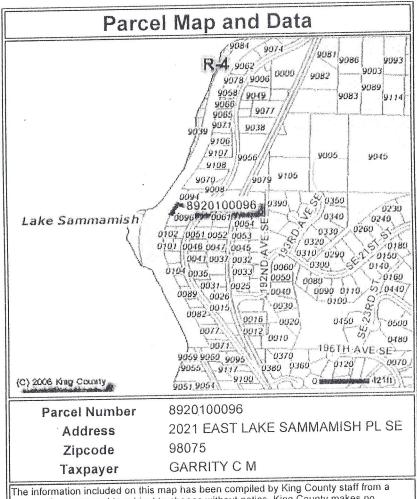
SB-1







News Services Comments Search



variety of sources and is subject to change without notice. King County makes no representations or warranties, express or implied, as to accuracy, completeness, timeliness, or rights to the use of such information. King County shall not be liable for any general, special, indirect, incidental, or consequential damages including, but not limited to, lost revenues or lost profits resulting from the use or misuse of the information contained on this map. Any sale of this map or information on this map is prohibited except by written permission of King County.

King County | GIS Center | News | Services | Comments | Search

By visiting this and other King County web pages, you expressly agree to be bound by terms and conditions of the site. The details.

COVERING

TAMARAK ADDITION, unrecorded, described as the southeast quarter of the north-east quarter of section 32, township 25 north, range 6 east, W.M., in King County, Washington, EXCEPT the 60 foot strip therein conveyed to King County, Washington, for Louis Thompson County Road by deed recorded under Auditor's file No. 1053610.

These covenants shall run with the land and shall be binding on all parties and persons claiming under them until January 1, 1960, at which time said covenants shall be automatically extended for successive periods of ten years unless by vote of a majority of the then owners of the lots it is agreed to change said covenants in whole or in part.

If the parties hereto or any of them or their heirs and assigns, shall violate or attempt to violate any of the covenants herein; it shall be lawful for any other person or persons owning any real property situated in said development or subdivision to prosecute any proceeding at law or in equity against the person or persons violating or attempting to violate or to recover damages or other dues for such violations.

Invalidation of any of these covenants by judgment or court order shall in no wise affect any of the other provisions which shall remain in full force and effect.

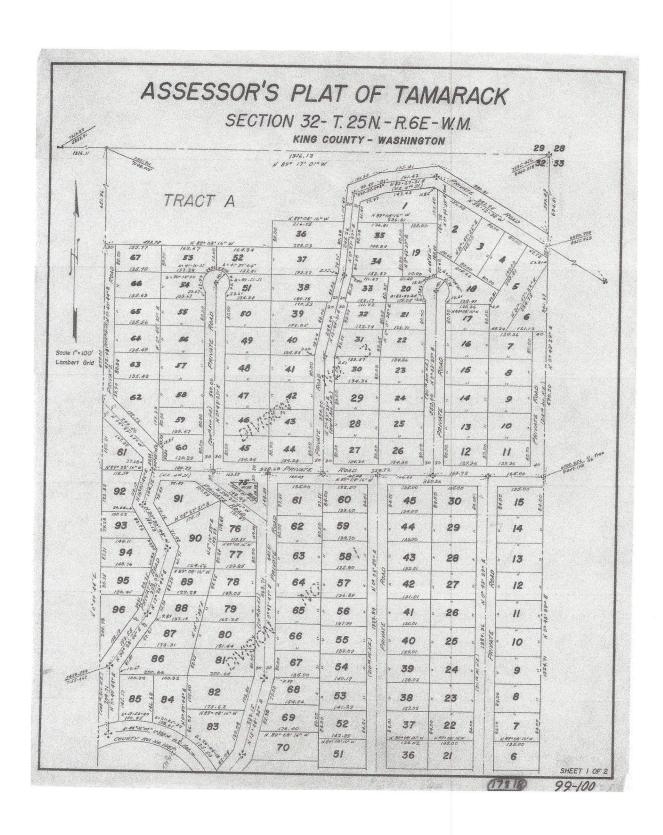
All lots in the tract shall be described as residential lots. No structures shall be erected, altered, placed or permitted to remain on any residential building plot other than one detached single family dwelling, for single family occupancy only, not to exceed two stories in height, and a private garage or carport for not more than three cars.

No building shall be erected, placed or altered on any building plot in this subdivision until the building plans, specifications and plot plan showing the location of such building have been approved in writing as to all conditions of design and construction, and particularly as to conformity and harmony of external design with existing structures in the subdivision and as to location of the building with respect to topography and finished ground elevations by H. R. Watchie, or by a representative designated by him, or his assigns. In the event said party, or his designated representative fails to approve or disapprove such design and location within thirty days after said plans and specifications have been submitted to them, or in any event if no suit to enjoin the erection of such building or the making of such alterations has been commenced prior to the completion thereof, such approval will not be required and this covenant will be deemed to have been fully complied with. The powers and duties of H. R. Watchie and of his designated representative shall cease on and after January 1, 1969, unless extended as heretofore provided.

No building shall be located nearer to the front lot line or nearer to the side street line than the building setback lines shown on the official plat when recorded. No building, except a detached garage or other outbuilding located 70 feet or more from the front let line shall be located nearer than six feet to any side lot line.

No noxious or offensive trade or activity shall be carried on upon any lot nor shall anything be done thereon which may be or become an annoyance or nuisance to the neighborhood.

No trailer, basement, tent, shack, garage, barn or other outbuilding erected in the tract shall at any time be used as a resident temporarily or permanently, nor shall any structure of a temporary character be used as a resident, nor shall any structure be moved upon any lot without written approval of H. R. Watchie. The floor living area of the main structure of any dwelling, excluding one story open porches and garages, shall not be less than 900 square feet.



From: Peggy Michael Reddy <reddy@benefits-consulting.com>

Sent: Friday, January 27, 2017 1:56 PM

To: 'ELST Master Plan'

Cc: Lindsey Ozbolt; karrah@benefits-consulting.com

Subject: RE: 170127 ELST South Samm B - Reddy - Meeting

Hi Kelly: Yes, I can be available at 9:00 a.m. on Tuesday January 31st at my property. Thank you.

From: ELST Master Plan [mailto:ELST@kingcounty.gov]

Sent: Friday, January 27, 2017 12:22 PM **To:** reddy@benefits-consulting.com

Cc: lozbolt@sammamish.us; karrah@benefits-consulting.com

Subject: 170127 ELST South Samm B - Reddy - Meeting

Dear Ms. Reddy,

Thank you for your interest in the East Lake Sammamish Trail Project. Please see the attached regarding your email from January 27, 2017. Please let me know if you have any questions.

Regards,

Kelly Donahue Community Engagement



Parks and Recreation Division Department of Natural Resources and Parks



January 27, 2017

Dear Ms. Reddy,

Thank you for your interest in the East Lake Sammamish Trail. Please see your comment, as well as the King County response below. Let me know if you have any questions.

Comment: Attached as a word document are my comments and questions with regard to the proposed King County trail. I have also attached (again) the boundary adjustment of 1999 and site survey showing the new boundary adjustment. This boundary change is not entirely and accurately reflected in the King County survey of the trail which I understand has been recognized and will be corrected. I will be removing County stakes on my property unless for some reason the County has jurisdiction on private property. I understand that the King County ROW is 25 feet from the centerline of the trail westward toward my property. Thanks for your consideration and time to review concerns, Peggy

King County Response: Thank you for your email, Ms. Reddy. Members of the survey team and I would like to meet you at your residence next Tuesday morning, January 31. The surveyors would like to review the location of the existing survey stake before you remove it. Please let me know if you would be available at 9:00 am.

If you have any other questions or concerns regarding this trail, please feel free to contact the project hotline at 1-888-668-4886 or ELST@kingcounty.gov. You may also visit the project www.website, King County Park's blog, and our Twitter page for up-to-date information on this and other projects.

Sincerely,

Kelly Donahue Community Engagement

From: ELST Master Plan <ELST@kingcounty.gov>
Sent: Thursday, January 26, 2017 10:29 AM
To: reddy@benefits-consulting.com
Cc: Lindsey Ozbolt; MikeSch@msn.com

Subject: 170126 ELST South Samm B - Reddy - ROW **Attachments:** 170126 ELST South Samm B - Reddy - ROW.pdf

Dear Ms. Reddy,

Thank you for your interest in the East Lake Sammamish Trail Project. Please see the attached regarding your email from January 22, 2017. Please let me know if you have any questions.

Regards,

Kelly Donahue Community Engagement





January 26, 2017

Dear Ms. Reddy,

Thank you for your interest in the East Lake Sammamish Trail. Please see your comment, as well as the King County response below. Let me know if you have any questions.

Comment: Dear Ms. Kelly Donahue and Ms. Lindsey Ozbolt: I had an opportunity today to review King County's "tree preservation plan" (page 12 of 28) and the 135-page 60% review plan (page 52). I'm truly mortified and deeply distressed that according to the County's "plan" the County plans to move the trail off the current "as built" trail further west to align from the true trail centerline which is virtually on the current split rail fence. This action is completely unnecessary and would take over and destroy literally thousands of dollars of landscaping and wildlife habitat for birds, eagles, animals, deer, ducks, bees, and much more! Come see the eagles in our neighborhood! This property has been maintained by me since 1997 - for 20 years, Twenty years! Some of the Rhododendrons and Azaleas were here before I purchased my home in August, 1997 and they are very grand and old. The plans indicate that the County is going to replace my landscaping and the fragile and rare wildlife habitat with "clearing and grubbing" based on the County's survey notes. What does this term mean? It is puzzling to me that the County would intentionally and deliberately destroy the beautiful landscaping and wildlife habitat that exists now when the County can easily stay on the currently "as built" current location or meander to the other side rather than swerving unnecessarily onto my 20-year old landscaping only to swerve back to the existing "as built" trail. This is an extremely wasteful move of property, landscaping, and the wildlife habitat. Can you consider another plan – like staying on the current "as built" location. I am otherwise fully supportive of the surfaced trail.

Further, I see that the County's plan is to put up a chain link fence. This is also alarming. There is nothing uglier and awful to look at then such a fence.

I am copying Mike Schmidt who is planning to discuss with you other concerns of our neighbors. Unfortunately, I am travelling and cannot meet to explain my concerns personally with you. Please help us and please consider the logic of keeping the trail in the "as built" location, the savings in expense to both the County and to me by avoiding destroying property and moving my utilities and attempting to relocate 20-year-old vegetation, and the saving of the wildlife habitat that I've spent 20 years nurturing! Thank you!

Respectfully, A very distressed Sammamish Homeowner! Peggy Reddy

King County Response: Thank you for your email and thank you for taking the time to meet for a clarification session on Tuesday, January 24. I believe we discussed the concerns you raised in this email during our meeting, and we provided you with additional plan information to supplement any additional comments you might make on the project plans to the City of Sammamish. Additionally, we provided you with the contact for the U.S. Army Corps of Engineers (USACE) staff person leading the review of the

Exhibit 29

SSDP2016-00415 002316

SB-3



Parks and Recreation Division

Department of Natural Resources and Parks



wetland delineations along the trail. Please let us know if you have any additional questions or concerns. As a reminder, all comments need to be sent to Lindsey Ozbolt at the City of Sammamish by 5pm on January 27.

Lindsey can be reached at:

425.295.0527 LOzbolt@sammamish.us

If you have any other questions or concerns regarding this trail, please feel free to contact the project hotline at 1-888-668-4886 or ELST@kingcounty.gov. You may also visit the project website. King County Park's blog, and our Twitter page for up-to-date information on this and other projects.

Sincerely,

Kelly Donahue Community Engagement

From: ELST Master Plan <ELST@kingcounty.gov> Thursday, January 26, 2017 9:06 AM Sent:

arul_menezes@hotmail.com To:

Lindsey Ozbolt Cc:

Subject: 170126 ELST South Samm B - Menezes - Trees **Attachments:** 170126 ELST South Samm B - Menezes - Trees.pdf

Dear Mr. Menezes,

Thank you for your interest in the East Lake Sammamish Trail Project. Please see the attached regarding your comment. Please let me know if you have any questions.

Regards,

Kelly Donahue **Community Engagement**

King County Department of Natural Resources 201 South Jackson Street, Suite 700 Seattle, WA 98104-3854





January 26, 2017

Dear Mr. Menezes,

Thank you for your interest in the East Lake Sammamish Trail. Please see your comments, as well as the King County response below. Let me know if you have any questions.

Comment: You commented that you have a 50-year-old dogwood tree at Station 295 that is significant and does not show up on our plans.

King County Response: Thank you for your email. Any comments that you would like to make sure are submitted as part of the permit process should be submitted by 5:00 pm on January 27 to:

Lindsey Ozbolt, Associate Planner P: 425-295-0527 E: lozbolt@sammamish.us. Address: City of Sammamish City Hall 801 228th Avenue S.E. Sammamish, Washington 98075

In the future, please contact the hotline if you have any questions or concerns instead of contacting the project team directly. You can reach the project team at 1-888-668-4886 or ELST@kingcounty.gov. You may also visit the project website, King County Park's blog, and our Twitter page for up-to-date information on this and other projects.

Sincerely,

Kelly Donahue Community Engagement

From: ELST Master Plan <ELST@kingcounty.gov>
Sent: Thursday, January 26, 2017 8:56 AM
To: daynesampson@hotmail.com

Cc: Lindsey Ozbolt

Subject: 170126 ELST South Samm B - Sampson - Comments **Attachments:** 170126 ELST South Samm B - Sampson - Comments.pdf

Dear Mr. Sampson,

Thank you for your interest in the East Lake Sammamish Trail Project. Please see the attached regarding your call to the project hotline on January 25, 2017. Please let me know if you have any questions.

1

Regards,

Kelly Donahue Community Engagement





January 26, 2017

Dear Mr. Sampson,

Thank you for your interest in the East Lake Sammamish Trail. Please see your comments, as well as the King County response below. Let me know if you have any questions.

Comment: You requested information on where you can submit comments to the City before the deadline.

King County Response: Thank you for your call. Any comments, questions, or concerns that you have regarding the South Sammamish B construction project should be directed to Lindsey Ozbolt with the City of Sammamish by 5:00 pm on January 27. Lindsey can be reached at:

425.295.0527 LOzbolt@sammamish.us

If you have any other questions or concerns regarding this trail, please feel free to contact the project hotline at 1-888-668-4886 or ELST@kingcounty.gov. You may also visit the project website, King County Park's blog, and our Twitter page for up-to-date information on this and other projects.

Sincerely,

Kelly Donahue Community Engagement

From: Peggy Michael Reddy <reddy@benefits-consulting.com>

Sent: Friday, January 20, 2017 11:03 AM

To: 'ELST Master Plan'
Cc: Lindsey Ozbolt

Subject: RE: 170119 ELST South Samm B - Reddy - ROW

Please unlock this file so that I can print it for my records!

From: ELST Master Plan [mailto:ELST@kingcounty.gov]

Sent: Thursday, January 19, 2017 10:57 AM

To: reddy@benefits-consulting.com

Cc: lozbolt@sammamish.us

Subject: 170119 ELST South Samm B - Reddy - ROW

Dear Ms. Reddy,

Thank you for your interest in the East Lake Sammamish Trail Project. Please see the attached regarding your emails from January 17 and January 18, 2017. Please let me know if you have any questions.

Regards,

Kelly Donahue Community Engagement

From: Peggy Reddy <reddy@benefits-consulting.com>

Sent: Thursday, January 19, 2017 11:39 AM

To: ELST Master Plan
Cc: Lindsey Ozbolt

Subject: Re: 170119 ELST South Samm B - Reddy - ROW

Hi thanks but what is the resolution? King County stakes appear to be within the purchased ROW. Can we please have a conversation?

Sent from my iPhone Peggy Reddy 206.484.4845

On Jan 19, 2017, at 10:56 AM, ELST Master Plan < <u>ELST@kingcounty.gov</u>> wrote:

Dear Ms. Reddy,

Thank you for your interest in the East Lake Sammamish Trail Project. Please see the attached regarding your emails from January 17 and January 18, 2017. Please let me know if you have any questions.

Regards,

Kelly Donahue Community Engagement

King County Department of Natural Resources 201 South Jackson Street, Suite 700 Seattle, WA 98104-3854 Project Hotline: 1-888-668-4886

<170119 ELST South Samm B - Reddy - ROW.pdf>



Parks and Recreation Division

Department of Natural Resources and Parks

January 19, 2017

Dear Ms. Reddy,

Thank you for your interest in the East Lake Sammamish Trail. Please see your comments, as well as the King County response below. Let me know if you have any questions.

Comment: Below is an email that I sent to King County informing them that I think they have misplaced the boundary stakes placed within my property boundary. King County has public records showing that I purchased that portion of the Burlington Northern ROW from the Land Conservancy in 1997 prior to the County's purchase of the trail ROW. I bought the entire length of the ROW from the Conservancy abutting my property - I believe approximately 250 feet by 25 feet. Should I go down to King County and find the actual recorded deed? Kindly advise if I need to take action since there has been no additional information from the County. Note too that I have had the property surveyed on at least two separate occasions with the most recent one attached shown with the "ROW Purchase and Survey" attached. What's confusing is that either the County in the legal description of Parcel B in the deed or the Surveyor made a mistake as to boundary descriptions; however, the error in the description has no bearing on the legitimacy of the purchase from the Land Conservancy of Burlington Norther ROW.

Comment: Attached are confirming documents from the survey principal as to the boundary line adjustments made in 1999 (not 1997 as previously reported by me) and the Quit Claim Deed with regard my purchase of the Burlington Northern ROW (approximately not less than 50 feet by 250 feet) adjacent to my property. There is no dispute on the location of the boundary stakes, merely that the County has its stakes marking the ROW for the trail within the boundary to my property. Please check your records and confirm the correct boundaries and remove the stakes inside my property before future work commences.

King County Response: Thank you for your emails, Ms. Reddy. We are aware of your purchase, and the survey should reflect that.

If you have any other questions or concerns regarding this trail, please feel free to contact the project hotline at 1-888-668-4886 or ELST@kingcounty.gov. You may also visit the project website, King County Park's blog, and our Twitter page for up-to-date information on this and other projects.

Sincerely,

Kelly Donahue Community Engagement

King County Department of Natural Resources 201 South Jackson Street, Suite 700 Seattle, WA 98104-3854

Project Hotline: 1-888-668-4886

From: Lindsey Ozbolt

Sent: Friday, January 20, 2017 4:32 PM

To: 'Peggy Michael Reddy' Cc: 'ELST Master Plan'

Subject: RE: 161118 ELST South Samm B - Reddy - ROW

Dear Ms. Reddy,

Thank you for contacting the City of Sammamish regarding the current Shoreline Substantial Development Permit Application for East Lake Sammamish Trail Segment 2B (SSDP2016-00415).

Your comments have been received and will be included in the project record. At the close of the comment period, all comments will be compiled and provided to King County for review and response. You will be included in future notices the City issues for this proposal.

Additionally, I have received the correspondence between you and King County on January 19th and 20th, 2017. These will be included in the project record as well.

Regards,

Lindsey Ozbolt

SB-7

Associate Planner | City of Sammamish | Department of Community Development 425.295.0527

From: Peggy Michael Reddy [mailto:reddy@benefits-consulting.com]

Sent: Tuesday, January 17, 2017 3:40 PM To: Lindsey Ozbolt <LOzbolt@sammamish.us>

Cc: 'ELST Master Plan' <ELST@kingcounty.gov>; Peggy Michael Reddy <reddy@benefits-consulting.com>

Subject: 161118 ELST South Samm B - Reddy - ROW

Dear Ms. Ozbolt: I'm a property owner adjacent to the trail. Below is an email that I sent to King County informing them that I think they have misplaced the boundary stakes placed within my property boundary. Attached is the response from King County (16118 ELST South Samm B – Reddy – ROW). It's been two months and I have heard nothing further. This seems a very simple fix. King County has public records showing that I purchased that portion of the Burlington Northern ROW from the Land Conservancy in 1997 prior to the County's purchase of the trail ROW. I bought the entire length of the ROW from the Conservancy abutting my property – I believe approximately 250 feet by 25 feet. Attached also is documentation that I sent along with this email. Note the portion I purchased is referred to as "Parcel B". Should I go down to King County and find the actual recorded deed? The one attached is simply a change in the Grantor from me as a single person to my Trust. Kindly advise if I need to take action since there has been no additional information from the County. Note too that I have had the property surveyed on at least two separate occasions with the most recent one attached shown with the "ROW Purchase and Survey" attached. What's confusing is that either the County in the legal description of Parcel B in the deed or the Surveyor made a mistake as to boundary descriptions (using North instead of South or visa versa – it's not about where the stakes are located, it's about describing where they are located and having conflicting descriptive in reporting the location of the

1

boundary stakes);however, the error in the description has no bearing on the legitimacy of the purchase from the Land Conservancy of Burlington Norther ROW. Thank you, Peggy

Peggy Reddy 929 East Lake Sammamish Shore Lane SE Sammamish, WA 97075 206.484.4845

From: ELST Master Plan [mailto:ELST@kingcounty.gov]

Sent: Friday, November 18, 2016 9:53 AM

To: Peggy Michael Reddy < reddy@benefits-consulting.com>

Subject: 161118 ELST South Samm B - Reddy - ROW

Dear Ms. Reddy,

Thank you for your interest in the East Lake Sammamish Trail project. Please see the attached regarding your communications from November 16 and 17, 2016. Please let me know if you have any questions.

Regards,

Kelly Donahue Community Engagement

King County Department of Natural Resources 201 South Jackson Street, Suite 700 Seattle, WA 98104-3854 Project Hotline: 1-888-668-4886

From: Peggy Michael Reddy [reddy@benefits-consulting.com]

Sent: Thursday, November 17, 2016 10:09 AM

To: ELST Master Plan

Subject: RE: Reddy ROW Purchase in 1997

Please acknowledge receipt of this email and let me know the timing as to when you plan to respond. Thank you. Peggy Reddy 206.484.4845.

From: Peggy Michael Reddy [mailto:reddy@benefits-consulting.com]

Sent: Wednesday, November 16, 2016 12:58 PM **To:** 'ELST@kingcounty.gov' < <u>ELST@kingcounty.gov</u>>

Cc: 'Peggy Michael Reddy' < reddy@benefits-consulting.com>

Subject: Reddy ROW Purchase in 1997

Hi Kelly Donahue: Following your letter of October 6 that I received King County surveyed and staked the "public right-of-way" (ROW) within the South Sammamish B portion of the trail from 33rd St. to NE Inglewood Hill Road. This includes my property at 929 East Lake Sammamish Shore Lane SE, Sammamish, WA 98075.

There is a King County stake at the top of my driveway that appears to indicate that it is the boundary for the ROW (ROW 387+45.39). Further there is also a King County stake ROW (ROW 377+80.44) at the southern end of my property. I think both stakes are misplaced by 25 feet.

In August 1997 I purchased this property and subsequently purchased the ROW (shown as Parcel B on the attached Deed Exhibit A). If you need the original Deed could you please check King County records. I purchased said ROW at N69°49′12″W for a distance of 25 feet toward the center of the trail. I purchased the ROW at N72°19′01″W for a distance of 25 feet toward the center of the trail. In total I purchased 25 feet of the ROW by 250 feet approximately paralleling the trail between these two points at N17°40′59″E.

So what appears to have occurred is that the Parcel B ROW purchase was not used when the stakes were placed on my property. Please confirm the status of the trail survey and whether or not we are in agreement that the stakes are in fact, misplaced. Thanks!

I called today and talked to Robert Reyes who indicated he would share my call with you.

Peggy Michael Reddy P. O. Box 2088 Issaquah, WA 98027 206.484.4845



November 18, 2016

Hello Ms. Reddy,

Thank you for your emails regarding the East Lake Sammamish Trail project. Please see your email summary, as well as the King County response below. Let me know if you have any questions.

Comment: November 16, 2016: Following your letter of October 6 that I received King County surveyed and staked the "public right-of-way" (ROW) within the South Sammamish B portion of the trail from 33rd St. to NE Inglewood Hill Road. This includes my property at 929 East Lake Sammamish Shore Lane SE, Sammamish, WA 98075.

There is a King County stake at the top of my driveway that appears to indicate that it is the boundary for the ROW (ROW 387+45.39). Further there is also a King County stake ROW (ROW 377+80.44) at the southern end of my property. I think both stakes are misplaced by 25 feet.

In August 1997 I purchased this property and subsequently purchased the ROW (shown as Parcel B on the attached Deed Exhibit A). If you need the original Deed could you please check King County records? I purchased said ROW at N69°49'12"W for a distance of 25 feet toward the center of the trail. I purchased the ROW at N72°19'01"W for a distance of 25 feet toward the center of the trail. In total I purchased 25 feet of the ROW by 250 feet approximately paralleling the trail between these two points at N17°40'59"E.

So what appears to have occurred is that the Parcel B ROW purchase was not used when the stakes were placed on my property. Please confirm the status of the trail survey and whether or not we are in agreement that the stakes are in fact, misplaced. Thanks!

I called today and talked to Robert Reyes who indicated he would share my call with you.

Comment: Project hotline call on November 16, 2016: Ms. Reddy called as a result of the recent staking work done. She claimed ownership of land within the staked area. She purchased from the land conservancy before King County bought the rail bed. Ms. Reddy stated she has the land survey from when the purchase took place. She is not sure if King County is aware of the purchase taking place or her ownership of the land. Specifically mentioned buying 25 ft. by approximately 300 ft. section of land.

Comment: November 17. 2016: Please acknowledge receipt of this email and let me know the timing as to when you plan to respond. Thank you. Peggy Reddy 206.484.4845.

King County Response: Thank you for your phone call, email, and the survey attachment. King County Parks will review the information, and we will follow up with the results of our investigation.



Parks and Recreation Division Department of Natural Resources and Parks



If you have any other questions or concerns regarding this trail, please feel free to contact the project hotline at 1-888-668-4886 or ELST@kingcounty.gov. You may also visit the project website, King County Park's blog, and our Twitter page for up-to-date information on this and other projects.

Sincerely,

Kelly Donahue Community Engagement

King County Department of Natural Resources 201 South Jackson Street, Suite 700 Seattle, WA 98104-3854 Project Hotline: 1-888-668-4886 WHEN RECORDED RETURN TO:

Peggy Reddy P.O. Box 2088 Issaquah, WA 98027-0093



E2636244 10/17/2013 13:54 KING COUNTY, WA TAX SALE \$10.00

PAGE-001 OF 001

QUIT CLAIM DEED

Grantor:

PEGGY MICHAEL REDDY, a single person

Grantee:

THE PEGGY MICHAEL REDDY REVOCABLE TRUST,

PEGGY MICHAEL REDDY, Trustee

Legal Description:

Portions of Tracts 15 to 19, replat of Mason's Lakeside; Vol. 37 of

Plats, page 55

Assessor's Tax Parcel ID#: 519710-0075-00, 062406-9013-06

THE GRANTOR, PEGGY MICHAEL REDDY, a single person, conveys and quit claims to THE PEGGY MICHAEL REDDY REVOCABLE TRUST, Peggy Michael Reddy, Trustee, the following described real estate situate in the County of King, State of Washington.

Street Address:

929 E. Lake Sammamish Shorelane SE

Sammamish WA 98075

Legal Description:

SEE EXHIBIT A ATTACHED HERETO

C:\RE\F-5013-QCD PMR TO TRUST

QUIT CLAIM DEED, PAGE 1 OF 3

DATED: October	
	Peggy Michael Reddy
STATE OF WASHINGTON)
COUNTY OF KING) ss.)
On this day personally apper be the individual described in individually and acknowledged the	eared before me PEGGY MICHAEL REDDY, to me known to and who executed the within and foregoing instrument

individually and acknowledged that she signed the same as her free and voluntary act and deed for the uses and purposes therein mentioned.

GIVEN under my hand and official seal this 15th day of Octo ber 2013.

> NOTARY PUBLIC in and for the State of Washington, residing at: Kirkland, wA My appointment expires: 5-9-2012 Name Printed: Laura H. Zeman

C:\RE\F-5013-QCD PMR TO TRUST

QUIT CLAIM DEED, PAGE 2 OF 3

EXHIBIT A

LEGAL DESCRIPTION:

Parcel A:

Portion of Tracts 15 to 19, replat of Mason's Lakeside, according to the plat thereof, recorded in Volume 37 of Plats, page(s) 55, in King County, Washington, lying Easterly and Southeasterly of a line described as follows:

Beginning at the Northwest corner of said Tract 19; Running thence Easterly along the North line of said tract, 42.10 feet to the true point of beginning; Thence South 16°14'00" West 152.70 feet; Thence South 51°34'00" West 108.90 feet to iron pipe on shore line of Lake Sammainish and on tract line between Tracts 14 and 15.

Together with Shorelands adjoining.

Parcel B:

That portion of the Burlington Northern Railroad Right of Way (former Northern Pacific Railroad) lying within Section 6, Township 24 North, Range 6 East, Willamette Meridian, in King County, Washington, adjoining the Easterly line of Parcel A and described as follows:

Beginning at the Northeasterly corner of Parcel A;

Thence South 69°49'12" East along a radial line to a curve in said Railroad Right of Way for a distance of 25.00 feet to a point on a curve with radius of 5,754.65 feet and center point lying Southeasterly at South 69°49'12" East;

Thence Southerly and Westerly along said curve, parallel to the Westerly line of said

Railroad Right of Way and 25.00 feet Southeasterly as measured at right angles to said Westerly line, for an arc length distance of 250.79 feet through a central angle of 02°29'49" to a point of tangency with a line bearing South 17°40'59". West,

Thence South 17°40'59" West along said line for a distance of 59.90 feet;

Thence North 72°19'01". West for a distance of 25.00 feet to the Southeasterly corner of said Parcel A;

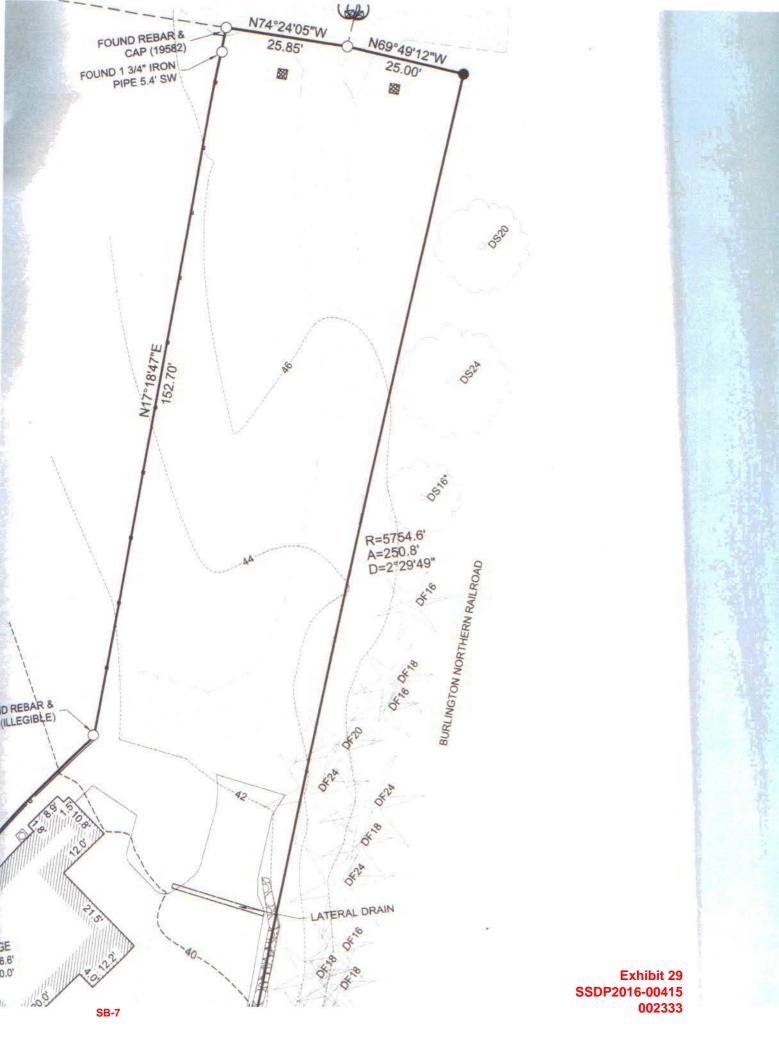
Thence along the Easterly line of Parcel A through the following courses;

Thence North 17°40'59" East for a distance of 59.90 feet to a point of tangency with a curve to the right having a radius of 5,779.65 feet;

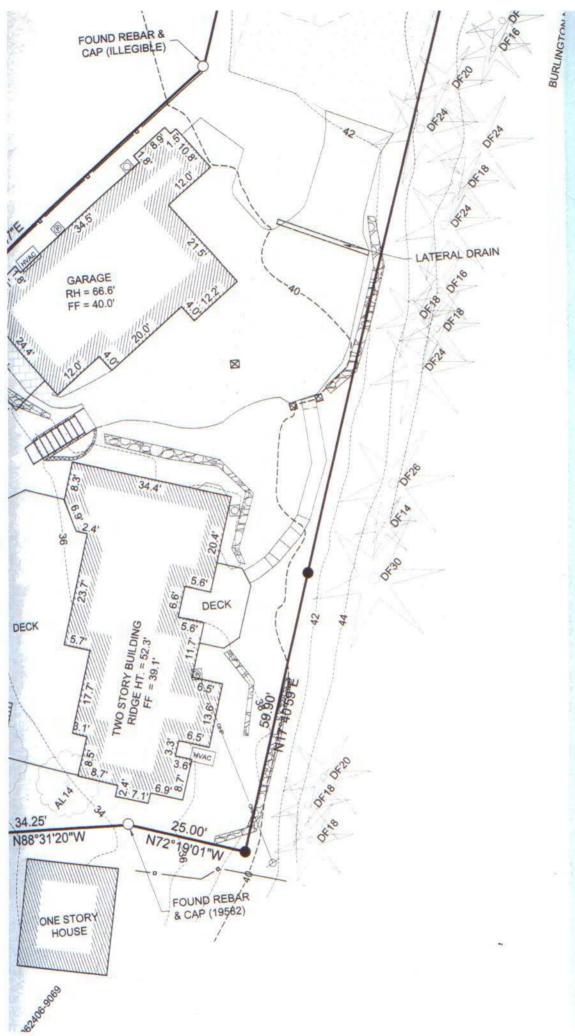
Thence Northerly and Easterly along said curve for an arc length distance of 251.88 feet through a central angle of 02°29'49" to the point of beginning.

Street Address:

929 E. Lake Sammamish Shore Lane SE Sammamish WA 98075







Lindsey Ozbolt

From: Lindsey Ozbolt

Sent: Wednesday, January 11, 2017 10:57 AM **To:** 'ELST Master Plan'; b.greve@comcast.net

Subject: RE: 170109 ELST South Samm B - Greve - Trail Construction

Dear Mr. Greve,,

Thank you for contacting the City of Sammamish regarding the current Shoreline Substantial Development Permit Application for East Lake Sammamish Trail Segment 2B (SSDP2016-00415).

Your comments and King County's response have been received and will be included in the project record. At the close of the comment period, all comments will be compiled and provided to King County for review and response. You will be included in future notices the City issues for this proposal.

Regards,

Lindsey Ozbolt

Associate Planner | City of Sammamish | Department of Community Development 425.295.0527

From: ELST Master Plan [mailto:ELST@kingcounty.gov]

Sent: Monday, January 9, 2017 4:54 PM

To: b.greve@comcast.net

Cc: Lindsey Ozbolt <LOzbolt@sammamish.us>

Subject: 170109 ELST South Samm B - Greve - Trail Construction

Dear Mr. Greve,

Thank you for your interest in the East Lake Sammamish Trail Project. Please see the attached regarding your email from January 6, 2017. Please let me know if you have any questions.

Regards,

Kelly Donahue Community Engagement

King County Department of Natural Resources 201 South Jackson Street, Suite 700 Seattle, WA 98104-3854 Project Hotline: 1-888-668-4886





January 9, 2017

Hello Mr. Greve.

Thank your interest in the East Lake Sammamish Trail. Please see your comment, as well as the King County response below. Let me know if you have any questions.

Comment: Upon reviewing the notice of application for East Lake Sammamish trail Segment 2B, it indicates that Mediation of disputes is available pursuant to "SMC 20.20" but as is typical with government agencies there is no reference to it, no indication of where to get information about it, or any definition of what that is.

- Can you please provide information about SMC 20.20 or insight about where to get the information?
- The document also states for citizens to contact the Department of Community Development for additional information on the Land Use Mediation Program. Once again, the information is meaningless unless reference is provided about how to contact them and who specifically to speak with. Please provide.

King County Response: Thank you for your email. The information you are referencing was posted on the City of Sammamish website.

Please contact Staff Project Planner Assigned: Lindsey Ozbolt, Associate Planner P: 425-295-0527
E: lozbolt@sammamish.us.

Address: City of Sammamish City Hall

801 228th Avenue SE

Sammamish, Washington 98075

If you have any other questions or concerns regarding this trail, please feel free to contact the project hotline at 1-888-668-4886 or ELST@kingcountv.gov. You may also visit the project website, King County Park's blog, and our Twitter page for up-to-date information on this and other projects.

Sincerely,

Kelly Donahue Community Engagement

King County Department of Natural Resources 201 South Jackson Street, Suite 700 Seattle, WA 98104-3854 Project Hotline: 1-888-668-4886

Lindsey Ozbolt

From: ELST Master Plan <ELST@kingcounty.gov>

Sent: Friday, January 6, 2017 1:32 PM

To: b.greve@comcast.net Cc: b.greve@comcast.net

Subject: 170106 ELST South Samm B - Greve - Trail Construction **Attachments:** 170106 ELST South Samm B - Greve - Trail Construction.pdf

Dear Mr. Greve,

Thank you for your interest in the East Lake Sammamish Trail Project. Please see the attached regarding your email from January 5, 2017. Please let me know if you have any questions.

Regards,

Kelly Donahue Community Engagement

King County Department of Natural Resources 201 South Jackson Street, Suite 700 Seattle, WA 98104-3854 Project Hotline: 1-888-668-4886

SB-9





January 6, 2017

Hello Mr. Greve,

Thank your interest in the East Lake Sammamish Trail. Please see your comment, as well as the King County response below. Let me know if you have any questions.

Comment: Good afternoon -

Knowing that King County has a history of stone walling citizen concerns and does not fairly work to mitigate issues raised by its citizens in regards to its development projects (Lake Sammamish Trail as the example) we feel it prudent to formally surface our concerns and not rely on the City of Sammamish to do so.

Please officially acknowledge the comments / concerns listed below in relation to East Lake Sammamish Segment 2B (SSDP2016-00415) and advise on what we should expect in terms of mitigation (process and timing).

The concerns are as follows:

- Measurements using the proposed center line indicate unnecessary and significant encroachment upon our property.
- We seriously disagree with movement of the center line any closer to the lake than it currently is. A far better solution would be to address the jurisdictional ditch (#11B as presented on the existing conditions plan EX6) located East of the existing trail using an underground culvert or drainage pipe and fill. The jurisdictional ditch is NOT wetlands but simply a drainage ditch holding water only 10% of the time. The current jurisdictional ditch is both a nuisance and a current / ongoing danger. Construction of an underground culvert / drainage pipe is precisely what was done years ago with the Abernathy property just north of ours. This approach allows the center line to NOT be shifted towards the lake. Note that on the proposed plan, the proposed center line takes a sharp easterly turn right at our property boundary because the jurisdictional ditch was modified years earlier.
- We fully expect to retain our existing arborvitae hedge to the degree that it does not impact
 the most minimal and required site triangle at the trail crossing. Movement of the center line
 closer to the lake will drastically impact the amount of arborvitae that would need to be
 removed; obviously impacting both the privacy and safety of our property.
- Examining the proposed plan, there is a line labeled "CG" which appears to mean "clearing and
 grubbing" limits. My assumption is that this is the boundary line with will be subject to clearing.
 This line as proposed is NOT ACCEPTABLE. We refuse to allow King County or the city of
 Sammamish to clear any property other than that which would be required to facilitate the
 minimal site triangle for the trail crossing.
- We're appalled that the City of Sammamish would continue to allow King county to proceed with any planning or construction activity related to the trail with there being so many legal

Exhibit 29

SSDP2016-00415

002339



Parks and Recreation Division

Department of Natural Resources and Parks



actions and concerns coming from the city's citizens. We're not seeing any common sense being used by either the city or the county to address or mitigate concerns coming from its citizens; but instead citizens are simply being stone walled.

Please advise as soon as possible.

Regards,

Bill Greve Citizen of Sammamish

King County Response: Thank you for your email. Comments on the SSDP permit should be sent to Lindsey Ozbolt, Staff Project Planner assigned to the City of Sammamish.

As the permit applicant, King County Parks staff will attempt to provide information and answers on the trail project, but the City will be collecting and documenting all comments on this permit application. After the close of the comment period, the City of Sammamish will provide all of the public comments to King County Parks for our review and consideration.

Contact information for Lindsey Ozbolt:

Phone: 425-295-0527

Email: lozbolt@sammamish.us.

Address: City of Sammamish City Hall, 801 228th Avenue SE, Sammamish, Washington 98075

Additionally, please find the below links to the notification of the SSDP for both South Sammamish B Segment and the Inglewood Hill Parking Lot.

Segment B:

http://www.sammamish.us/attachments/legalnotices/42074/SSDP2016-00415%20ELST%20Segment%202B Notice of Application NOA Final.pdf

Parking lot:

http://www.sammamish.us/attachments/legalnotices/42073/SSDP2016-00414%20ELST%20Inglewood%20Parking%20Lot_Notice_of_Application_Final.pdf

If you have any other questions or concerns regarding this trail, please feel free to contact the project hotline at 1-888-668-4886 or ELST@kingcounty.gov. You may also visit the project website, King County Park's blog, and our Twitter page for up-to-date information on this and other projects.

Sincerely,

Kelly Donahue Community Engagement



Parks and Recreation Division
Department of Natural Resources and Parks

Cast lave sommanish xro

King County Department of Natural Resources 201 South Jackson Street, Suite 700 Seattle, WA 98104-3854 Project Hotline: 1-888-668-4886

RE: Please Approve the Permit for Segment 2B of the ELST

Lindsey Ozbolt

Fri 1/27/2017 4:25 PM

To:cedarforest7@gmail.com < cedarforest7@gmail.com >;

Dear Marna,

Thank you for contacting the City of Sammamish regarding the current Shoreline Substantial Development Permit Application for East Lake Sammamish Trail Segment 2B (SSDP2016-00415).

Your comments have been received and will be included in the project record. At the close of the comment period, all comments will be compiled and provided to King County for review and response. You will be included in future notices the City issues for this proposal.

Regards,

Lindsey Ozbolt
Associate Planner | City of Sammamish | Department of Community Development 425.295.0527

----Original Message----

From: Marna Marteeny [mailto:cedarforest7@gmail.com]

Sent: Friday, January 27, 2017 9:11 AM

To: Lindsey Ozbolt <LOzbolt@sammamish.us>

Subject: Please Approve the Permit for Segment 2B of the ELST

Dear

Dear city of Sammamish,

I'm writing to express my support for completing the ELST and approving permit SSDP2016-00415.

Please approve the permit, as submitted.

Myself, my family and my friends use the Sammamish Trail every single week (sometimes multiple times!). Often we ride around Lake Sammamish, and the most scary part of the ride is when we are riding on East Lake Sammamish between the two parts of the unfinished trail, sharing the road with cars.

We can hardly wait for the 3.6 mile segment connecting the two finished pieces to completed!! Many people commute to Issaquah using the trail (where the can), and by completing the trail you are making it safer for people to use alternative transportation to get to work, lessening traffic a bit on congested arterials.

Sincerely,

Marna Marteeny

Exhibit 29 SSDP2016-00415 002342 Marna Marteeny 12143 NE 141st Street Kirkland, WA 98034 425.681.6132

RE: City of Sammamish

Lindsey Ozbolt

Fri 1/27/2017 4:36 PM

To:Tom Rodgers <trod62857@aol.com>;

Dear Tom,

Thank you for contacting the City of Sammamish regarding the current Shoreline Substantial Development Permit Application for East Lake Sammamish Trail Segment 2B (SSDP2016-00415).

Your comments have been received and will be included in the project record. At the close of the comment period, all comments will be compiled and provided to King County for review and response. You will be included in future notices the City issues for this proposal.

Regards,

Lindsey Ozbolt

Associate Planner I City of Sammamish I Department of Community Development 425.295.0527

From: Tom Rodgers [mailto:trod62857@aol.com]

Sent: Friday, January 27, 2017 10:00 AM

To: Lindsey Ozbolt <LOzbolt@sammamish.us>

Subject: Fwd: City of Sammamish

Lindsey,

My name is Tom Rodgers and we reside at 1215 Eastlake Sammamish Shore Lane SE and are the neighbors directly to the South of Liz and Mark

Madgett author of the letter written to you below. We were at the meeting with the Madgett's and the city to review the plan and have the same concerns

that the Madgett's have expressed. Our home is directly in front of the entrance from the parkway to our lane and have access concerns particularly during

the construction phase of the project. As the Madgett's have pointed out in their letter to you below, we share the exact same concerns. We have been

residents for over 20 years and we also enjoy the trail. We are hopeful that the city will be respectful of the homeowners that are critically impacted by

this project on our lane.

Best,

Tom Rodgers

From: Mark J Madgett < Mark J Madgett@newyorklife.com >

Date: January 27, 2017 at 8:44:39 AM MST

Exhibit 29 SSDP2016-00415 002344 To: "lozbolt@sammamish.us" <lozbolt@sammamish.us>

Cc: "Lizannemadgett" < lizlablvr@aol.com >

Subject: City of Sammamish

City of Sammamish 801 228th Ave SE Sammamish, WA 98075

Att: Lindsey Ozbolt

We are Mark and Lizanne Madgett, and will forever own a home in the Mint Grove community. The address is 1203 E Lk Sammamish Shore Ln SE. We recognize that "forever" is a long time. As Sammamish residents for 19 years we dreamed, planned, worked hard, and saved for what seemed like an eternity, hoping to find the exact right place for us to spend the rest of our lives, and if possible insure that our children and grandchildren would have that same opportunity. The address of this dream come true is 1203 E Lk Sammamish Shore Ln SE. It is in station 372, the landscape plan is on page 124 of 135 trail plan.

We were able to attend the meeting on the 10th of January, and Liz also had a 30 minute session with a representative on the 12th. Both meetings clarified some of our questions with what will occur near our home and neighborhood. However, there are others that have not been addressed. As you are aware Mint Grove has one entrance and exit.

Concerns: (some of these have also been shared by our neighbors in evidence of the broader impact the new trail design is having on our Lane)

Neighborhood Concerns:

- -Emergency vehicle access and turn around, and general safety of all neighborhoods residents and their guests.
- -removal of over 300 trees, and the subsequent impact.
- -Areas that are erroneously labeled as wet lands, and the subsequent impact that this designation is having on the safety of our neighborhood.

The space to the East of the trail could accommodate both the widening of the trail, satisfy the safety concerns our our community, retain the flora and fauna that currently reside in synergy with our residents, and provide the needed space to retain the water run off from the plateau.

Our Specific Property Concerns:

SB-11

-The city explained that the C/G area will reside in an area that we have maintained and landscaped with an irrigation system since we took ownership. Will we be responsible for removal and capping of the system?

-There is also a rock retaining wall (that on the plans looks to remain) that is an integral part of the integrity of our landscaping. The wall extends to the end of our drive and turns east towards the trail approximately 4-5 feet, following the continuous line of the property. This curved section holds our house number (1203) and is lighted. The electrical wiring is imbedded in the stone, and is part of a closed loop that also powers the lights on the remainder of the retaining wall. This small section of our wall looks like it will be demolished, and possibly replaced by something else. Who will be responsible for the fees associated with the electrical work and subsequent restoration of power to the remainder of our lighting system?

Exhibit 29

SSDP2016-00415 002345 -There are multiple below ground drainage systems that feed water from the slope to the street that run under our house and feed into the lake. What are the plans for these? Will they be impacted by the proposed construction? If they will be, who is responsible for the work?

Tree Removal: Tree number 8702

- This tree is a mature and healthy Douglas Fir (estimated to be in excess of 50yrs), and is slated to be removed. The reason given is that it lives in the "Sight Triangle". If you look at the tree's placement it does not block any sight line on the trail or the road. Our home is the only residence to the right of the trail entrance. The tree is on the right hand side of the drive. We can assure you having lived in our property for over 5 years that this beautiful tree is not encumbering the entrance to, or egress from our drive to the street. There is complete visibility to all traffic on the trail while crossing in a vehicle. There are so few of these beautiful specimens left on the East side of the lake shore. The tree is clearly outside of the mandated trail width dimensions from the currently staked centerline. I suspect that the real issue here is the desire to use the C/G area, which the tree resides inside of, as a staging area for construction purposes, and will make the execution of the project inconvenient. Again, if the trail went marginally East instead of West this would not even be an issue, along with the loss of an additional 300 trees. Killing this tree would be a ridiculous solution to accommodate the new and improved version of the trail.

From our perspective, these and all of our neighborhood concerns are common sense issues that rely on the human capacity to make great decisions when alternative options are available. To be clear, we are "trail people", use it everyday, and love the idea of a shared community treasure. I suspect that if the non-resident users of the resource had a say in these important micro decisions, that many, if not most would side with the hard earned wisdom that as a community we advance as a common sense argument for minor remediation of the trail plan. We have a chance to get this right, and model a true government/community partnership in the process.

We would request that the SSDP approval be put on hold until the 90% plans are released, and there is resolution to our concerns.

Thank you for your consideration, and we will look forward to your response.

Lizanne and Mark Madgett

Sent from my iPad

Sent from my iPad

Auto Response: RE: Please Approve the Permit for Segment 2B of the ELST

Sean Ardussi <sardussi@yahoo.com>

Fri 1/27/2017 10:32 AM

To:Lindsey Ozbolt <LOzbolt@sammamish.us>;

I'm changing from my Yahoo mail to using my new one. I will no longer be checking this email after the beginning of the year. Please update my contact information. Thank you. ardussis at gmail dot com

Lindsey Ozbolt

From: Lindsey Ozbolt

Sent: Friday, January 27, 2017 10:32 AM

To: 'sardussi@yahoo.com'

Subject: RE: Please Approve the Permit for Segment 2B of the ELST

Dear Sean,

Thank you for contacting the City of Sammamish regarding the current Shoreline Substantial Development Permit Application for East Lake Sammamish Trail Segment 2B (SSDP2016-00415).

Your comments have been received and will be included in the project record. At the close of the comment period, all comments will be compiled and provided to King County for review and response. You will be included in future notices the City issues for this proposal.

Regards,

Lindsey Ozbolt
Associate Planner | City of Sammamish | Department of Community Development
425,295,0527

----Original Message-----

From: Sean Ardussi [mailto:sardussi@yahoo.com] Sent: Thursday, January 26, 2017 12:51 PM To: Lindsey Ozbolt <LOzbolt@sammamish.us>

Subject: Please Approve the Permit for Segment 2B of the ELST

Dear

Dear city of Sammamish,

I'm writing to express my support for completing the ELST and approving permit SSDP2016-00415.

Please approve the permit, as submitted.

I grew up in Issaquah and have been riding a bicycle through this corridor for many years. Completion of this trail is an important investment in the future for not only residents from Sammamish, but Issaquah, Redmond, and communities throughout King County. A completed paved path for bikes and pedestrians helps to open access to the lake for all, while providing a safe transportation corridor that is separate from the parkway.

Approval of the permit will advance completion of the 44 mile regional trail system between Seattle and the foothills of the Cascades. The trail, as proposed in the permit, will provide a safe walking and biking route through Sammamish. Please support the proposed trail widths, which reflect industry standards (AASHTO).

A 12ft trail with 2ft shoulders will create a safe trail with space for the various different uses... from people running to people riding a bike. Please approve the permit, including the proposed width of the trail.

Ensuring crossing priority for the trail is an important safety issue. Giving priority to the trail when roads and driveways cross the path will be intuitive for all users. The trail alignment, as proposed in the permit, provides sight lines for good visibility for people on the trail and people crossing the trail at trail intersections.

Please approve the permit, as proposed, with expediency.

Sincerely, Sean Ardussi

Sean Ardussi 2621 B Marine Ave SW Seattle, WA 98116 2063977155

RE: Please Approve the Permit for Segment 2B of the ELST

Lindsey Ozbolt

Fri 2/3/2017 3:34 PM

To:markdainseattle@gmail.com < markdainseattle@gmail.com >;

Dear Mark,

Thank you for contacting the City of Sammamish regarding the current Shoreline Substantial Development Permit Application for East Lake Sammamish Trail Segment 2B (SSDP2016-00415).

Your comments have been received and will be included in the project record. At the close of the comment period, all comments will be compiled and provided to King County for review and response. You will be included in future notices the City issues for this proposal.

Regards,

Lindsey Ozbolt
Associate Planner | City of Sammamish | Department of Community Development 425.295.0527

----Original Message----

From: Mark Davis [mailto:markdainseattle@gmail.com]

Sent: Friday, January 27, 2017 12:35 PM

To: Lindsey Ozbolt <LOzbolt@sammamish.us>

Subject: Please Approve the Permit for Segment 2B of the ELST

Dear

Dear City of Sammamish,

I am writing to show my support for completing the East Lake Sammamish Trail and approving permit SSDP2016-00415.

I have circumnavigated Lake Sammamish by bicycle and know that a completed East Lake Sammamish Trail would greatly improve the bicycle and pedestrian access to this side of the lake.

Please approve the permit, as proposed, with expediency.

Sincerely, Mark Davis

Mark Davis 1 W Highland Dr Seattle, WA 98119 425 2211393

RE: Opposition to King County's Proposed 60% Plans Segment B

Lindsey Ozbolt

Fri 2/3/2017 3:58 PM

To:Ben Casady <ben@casadyhomes.com>;

Dear Ben and Connie,

Thank you for contacting the City of Sammamish regarding the current Shoreline Substantial Development Permit Application for East Lake Sammamish Trail Segment 2B (SSDP2016-00415).

Your comments have been received and will be included in the project record. At the close of the comment period, all comments will be compiled and provided to King County for review and response. You will be included in future notices the City issues for this proposal.

Regards,

Lindsey Ozbolt

Associate Planner I City of Sammamish I Department of Community Development 425.295.0527

From: Ben Casady [mailto:ben@casadyhomes.com]

Sent: Friday, January 27, 2017 2:41 PM

To: Lindsey Ozbolt <LOzbolt@sammamish.us>

Subject: Opposition to King County's Proposed 60% Plans Segment B

Ms. Lindsey Ozbolt, The Honorable Mayor and Member of the City Council City of Sammamish Sammamish, WA

My wife, Connie Casady and I own real property on Lake Sammamish at 159 East Lake Sammamish Park Way SE. Connie grew up in our home, of which her parents purchased in 1972, we had the pleasure of purchasing her childhood home in 1995. As such we own the ROW property of which the proposed trail improvements are to be constructed (Segment 2B). Within the related area and related areas to the south we have shared a permitted private driveway access from the parkway with our adjoining three neighbors. Together we have improved and maintained the driveway with asphalt, curbs, drainage, and mature landscape. We have reviewed King County's proposed 60% plan for Segment 2B as shown on its official website. We OPPOSE the design and construction as it relates to our property and K.C.'s disregard of our real estate rights. The 60% plan as proposed would unnecessarily move the trail from its existing location to the west as it crosses our property, this would require the removal of 65+ year old evergreen trees, (9) nine in total. The conditions surrounding the existing trail within a half mile to the south and/or to the north of our property do not change, with wetlands to the east and improved gardens to the west. The proposed change in trail location as it crosses our 75' section of property results in severe and unwarranted negative impact on the environment and a loss of cherished 65+ year old trees! This can simply be avoided/eliminated by leaving the trailing the trailing to the proposed contains the trailing to the proposed contains the trailing to the proposed contains the trailing to the environment and a loss of cherished 65+ year old trees! This can simply be avoided/eliminated by leaving the trailing to the proposed contains t

SB-14 002351

the plan proposes for the property to our immediate south of which have the exact surrounding conditions and allows for similar trees to be saved!

The K.C. plans also eliminate our private driveway entirely, proposing to combine over a dozen unrelated parcels on a narrow, unimproved road, instead of the current four properties, with no turn around routes, confused established surface and subsurface drainage improvements. As mentioned above, for the past 45 years we have shared with our three neighbors a private improved driveway, our home being to the north, with no homes beyond ours. The plan suggests adding our neighbor to the north onto this unimproved road, eliminating their private driveway. Creating tremendous hardship on us, our loss of privacy, loss of current use of our property, added traffic and noise to our home and the life we have known these 45 years, along with the undeniable reduced valuation of all properties impacted.

Also noting in the trail improvements of which are complete at the north and south ends of the lake, we did not see the County combine and/or eliminate private driveways, there are many side by side access routes that were left as they have historically been!

My wife and I are tremendously concerned by the substantive damage we will incur by the 60% plans as currently proposed! We're seeking your representation and respectfully request your support of the homeowners along the trail, to provide a sensitive trail plan, respectful in its concept to not incur unnecessary hardship, inconvenience, and loss of value to property owners. We are confident with your help this can be achieved. Thank you for service to us as representatives and for your consideration of our comments and concerns. Ben and Connie Casady

Ben Casady 159 East Lake Sammamish Parkway S.E. Sammamish, WA 98074 206.947.2084 ben@casadyhomes.com

RE: Please Approve the Permit for Segment 2B of the ELST

Lindsey Ozbolt

Fri 2/3/2017 3:59 PM

To:jijian.zhang@gmail.com <jijian.zhang@gmail.com>;

Dear Jijian,

Thank you for contacting the City of Sammamish regarding the current Shoreline Substantial Development Permit Application for East Lake Sammamish Trail Segment 2B (SSDP2016-00415).

Your comments have been received and will be included in the project record. At the close of the comment period, all comments will be compiled and provided to King County for review and response. You will be included in future notices the City issues for this proposal.

Regards,

Lindsey Ozbolt
Associate Planner | City of Sammamish | Department of Community Development 425.295.0527

----Original Message----

From: Jijian Zhang [mailto:jijian.zhang@gmail.com]

Sent: Friday, January 27, 2017 3:00 PM

To: Lindsey Ozbolt <LOzbolt@sammamish.us>

Subject: Please Approve the Permit for Segment 2B of the ELST

Dear

Dear city of Sammamish,

I'm writing to express my support for completing the ELST and approving permit SSDP2016-00415.

I and my family have been living in Sammamish since 2002. We love this city and call it home ever since we moved in here. Nice people, nice neighborhood, and a lot of trees. One thing I particularly love city of Sammamish is I could ride my bicycle from my house all over down to Lake Sammamish, and then climb up via Issaquah highland trail. Great trail system and very beautiful view. ELST is great, however, the only bad part is that it is not all paved. So I have to ride on the shoulder. Even though I am comfortable to ride on the shoulder along with East Lake Sammamish Parkway, I am not comfortable to let my kids to ride on it because of safety concern. I am eager to see a fully paved ELST so I could ride along with my kids and enjoy the beautiful view with them.

I have been monitoring the progress of ELST for many years. The slow progress really hurts. Please work with the County and the home owners closed to ELST, finding common ground to make ELST as a win-win for all citizens of the City of Sammamish. Very appreciated.

Sincerely,

Exhibit 29 SSDP2016-00415 002353 Jijian Zhang

Jijian Zhang 1312 270th Way SE Sammamish, WA 98075 425-392-6165

FW: ELST Segment 2

Donahue, Kelly <Kelly.Donahue@kingcounty.gov>

Fri 1/27/2017 3:04 PM

To:Auld, Gina <Gina.Auld@kingcounty.gov>; Jenny Bailey <JBailey@parametrix.com>; 'Laura LaBissoniere' <llabissoniere@prrbiz.com>; Robert Reyes <rreyes@prrbiz.com>; Samantha DeMars-Hanson <sdemars-hanson@prrbiz.com>; Lindsey Ozbolt <LOzbolt@sammamish.us>;

Importance: High

Lindsey,

Please accept these comments from Ms. Schoenstadt as part of the comment record for the SSDP for South Sammamish B Segment.

Thank you,

Kelly

From: ELST Master Plan

Sent: Friday, January 27, 2017 1:43 PM

To: Donahue, Kelly; Auld, Gina; llabissoniere@prrbiz.com; psingh@prrbiz.com; rreyes@prrbiz.com; sdemars-

hanson@prrbiz.com

Subject: FW: ELST Segment 2

From: Julie Schoenstadt

Sent: Friday, January 27, 2017 1:42:18 PM (UTC-08:00) Pacific Time (US & Canada)

To: ELST Master Plan **Subject:** ELST Segment 2

To whom it may concern,

I am writing you today, to submit our concerns about the 60% design plan for South Sammamish Segment B, submitted by King County.

According to Page 56 (AL24) of the design, there is going to be a "Type 1 Rest Stop" located approximately 50-60 feet South of Driveway #15. This is a large concern, as Driveway #16 is being removed, and Driveway #15 will be opened up to increased traffic (3 additional houses, adding approximately 10 additional vehicles in and out daily). Looking at other areas of the trail, these rest stops are generally located half way between driveways – this proposed rest stop is extremely close to driveway #15, which is a HUGE safety concern – for pedestrians, bikes and vehicles. To have a gathering place for pedestrians and cyclists so close to a high traffic area (between all 6 houses, there are approximately 19-20 resident vehicles coming and going multiple times daily – this does not include visitors) It would be much more logical to relocate this proposed rest stop South, even place it where the plan suggests removing Driveway #14.

Best, Julie Schoenstadt

FW: [EXTERNAL] RE: East Lake Sammamish Trail Segment B Wetlands 23C

Donahue, Kelly <Kelly.Donahue@kingcounty.gov>

Fri 1/27/2017 3:25 PM

To:'Laura LaBissoniere' <|labissoniere@prrbiz.com>; psingh@prrbiz.com <psingh@prrbiz.com>; Samantha DeMars-Hanson <sdemars-hanson@prrbiz.com>; Robert Reyes <rreyes@prrbiz.com>; Jenny Bailey <JBailey@parametrix.com>; Auld, Gina <Gina.Auld@kingcounty.gov>; Lindsey Ozbolt <LOzbolt@sammamish.us>;

Lindsey,

Please accept these questions as part of the review comment period for the SSDP for ELST South Samammish B Segment.

Kelly Donahue Community Outreach and Engagement East Lake Sammamish Trail King County Parks T: 206.477.5585 C: 206.639.1188

From: ELST Master Plan

Sent: Friday, January 27, 2017 9:46 AM

To: Donahue, Kelly; Auld, Gina; llabissoniere@prrbiz.com; psingh@prrbiz.com; rreyes@prrbiz.com; sdemars-hanson@prrbiz.com

Subject: FW: [EXTERNAL] RE: East Lake Sammamish Trail Segment B Wetlands 23C

From: Peggy Michael Reddy

Sent: Friday, January 27, 2017 9:46:30 AM (UTC-08:00) Pacific Time (US & Canada)

To: 'Curry, Kathryn E CIV USARMY CENWS (US)'; ELST Master Plan; lozbolt@sammamish.us

Cc: 'Karrah Penk (Benefits Consulting Services LLC)'

Subject: RE: [EXTERNAL] RE: East Lake Sammamish Trail Segment B Wetlands 23C

If this wetland is not "regulated" does the County have more leeway in the trail design to keep the trail on the existing trail bed? I'm so confused and so is the County. So they can provide the Corps with a plan to mitigate any impact on the "wetland" in question? Is the "applicant" the City of the County. And why is the permit designated "nationwide".

----Original Message----

From: Curry, Kathryn E CIV USARMY CENWS (US)

[mailto:Kathryn.E.Curry@usace.army.mil] Sent: Friday, January 27, 2017 9:39 AM

To: Peggy Michael Reddy <reddy@benefits-consulting.com>; 'ELST Master Plan'

 $<\!ELST@kingcounty.gov>; lozbolt@sammamish.us$

Cc: 'Karrah Penk (Benefits Consulting Services LLC)'

<karrah@benefits-consulting.com>

Subject: RE: [EXTERNAL] RE: East Lake Sammamish Trail Segment B Wetlands 23C

Exhibit 29 SSDP2016-00415 002356

Peggy,

I can only relay that we have not been requested to review Wetland 23C at this time. On wetlands we have been asked to review, at this time we are only looking at whether or not they are jurisdictional (regulated) wetlands, streams or ditches, and in some cases we are also looking at the location of jurisdictional wetland, stream or ditch boundaries. We are not reviewing or commenting on project design, location, etc.

Where the project design impacts jurisdictional features, I expect that the applicant will be, at some time in the future, submitting documentation to the Corps for a nationwide permit and providing mitigation for impacts to jurisdictional features.

Regards, Kathy

Kathryn E. Curry, PWS Regulatory Branch, Seattle District USACE 206-764-5527 Kathryn.E.Curry@usace.army.mil

----Original Message----

From: Peggy Michael Reddy [mailto:reddy@benefits-consulting.com]

Sent: Friday, January 27, 2017 9:24 AM

To: Curry, Kathryn E CIV USARMY CENWS (US) < Kathryn.E.Curry@usace.army.mil>;

'ELST Master Plan' <ELST@kingcounty.gov>; lozbolt@sammamish.us

Cc: 'Karrah Penk (Benefits Consulting Services LLC)'

<karrah@benefits-consulting.com>

Subject: RE: [EXTERNAL] RE: East Lake Sammamish Trail Segment B Wetlands 23C

Very odd..thanks but they specifically told us to contact you.

----Original Message----

From: Curry, Kathryn E CIV USARMY CENWS (US)

[mailto:Kathryn.E.Curry@usace.army.mil]

Sent: Friday, January 27, 2017 9:22 AM

To: Peggy Michael Reddy <reddy@benefits-consulting.com>

Cc: Karrah Penk (Benefits Consulting Services LLC)

<karrah@benefits-consulting.com>

Subject: RE: [EXTERNAL] RE: East Lake Sammamish Trail Segment B Wetlands 23C

Peggy,

Thank you for your email. As I have relayed to Mike Schmidt, Wetland 23 C is not currently part of our review scope. I encourage you to engage with the County and City regarding your concerns about the project design.

Regards, Kathy

Kathryn E. Curry, PWS Regulatory Branch, Seattle District USACE 206-764-5527 Kathryn.E.Curry@usace.army.mil

----Original Message----

From: Peggy Michael Reddy [mailto:reddy@benefits-consulting.com]

Sent: Friday, January 27, 2017 7:45 AM

To: Curry, Kathryn E CIV USARMY CENWS (US) <Kathryn.E.Curry@usace.army.mil>

Cc: Karrah Penk (Benefits Consulting Services LLC)

<karrah@benefits-consulting.com>

Subject: [EXTERNAL] RE: East Lake Sammamish Trail Segment B Wetlands 23C

Hi Kathy: My name is Peggy Reddy. I'm a property owner adjacent to the proposed trail at the location referenced by my neighbor Mike. Attached are my comments to the County and City.

In follow-up Mike's comments we believe the designation of the Section 23C as a wetland may not be correctly categorized and has very negative consequences fully described in my impassioned appeal. We appreciate your review and your reconsideration of Section 23C's "wetland" designation. If, after review by the USACE, it still remains a "wetland" designation please advise what authorizations and opportunities we have to be granted an exception. Thank you for your time.

Peggy

Peggy Reddy

929 ELS Shore Lane SE

Sammamish, WA 98075

206.484.14845

From: Mike Schmidt

[mailto:IMCEAEX-_O=FIRST+20ORGANIZATION_OU=EXCHANGE+20ADMINISTRATIVE+20GROUP+28FYDIBOHF23SPDLT+29_CN=RECIPIENTS_CN=0002010000008164@eop-nam02.prod.prote

ction.outlook.com]

Sent: Thursday, January 26, 2017 6:02 PM

Hi Kathy, my name is Mike Schmidt and I am a resident in Sammamish along the Sammamish Trail Segment 2B near station 380. This week I provided feedback regarding details of the proposed Sammamish Trail Segment B plans in our neighborhood to Lindsey Ozbolt and Kelly Donahue, and Kelly suggested that I could contact you regarding the disposition of the habitat in the trail ROW in our neighborhood. I have also included the feedback I sent to the City/County in the attached email if you would like additional context.

My understanding is that you are in the process of reevaluating the Trail Segment 2B area, and in particular evaluating what areas are considered wetlands. I was very pleased to hear this, and I would like to draw your attention in particular to Wetland 23C located near station 378 on sheet AL20. My concern with this area's designation as a wetland is for two reasons:

- 1) To the untrained eye it does not look like wetlands, nor does there appear to be any wetland flora in the area. It is effectively a blackberry covered hill sloping away from the Sammamish Parkway that ends in a drain ditch at the east edge of the current trail. Besides the previously mentioned blackberries there are also tall grasses and a few scraggly trees in the area. When I compare this area to the area directly south of it (section 376) that is not currently designated as wetlands the soil composition and plants look quite similar, with the possible exception that the area further south has more trees as you continue south. In any case, since you are reevaluating this area that gives me some hope that the current designation in the trail plans might be erroneous, which leads me to my second point.
- 2) It is my understanding that the current designation of this area as Wetland 23C may have caused the design for the new path of the trail to divert to the west of the current interim trail, away from currently designated Wetland 23C. Although preservation of wetlands (as currently designated) is understandable, this has the terrible side effect of wiping out over 150 feet of beautiful landscaping which includes 4 mature Aspen trees and 5 mature fir trees, in addition to a host of mature Rhododendrons, Oregon Grape, and other plants. Just standing there on the trail and looking down it at either side, it becomes very clear which part should be preserved and which should be used for the trail bed.

I hope that as part of evaluating the area you will keep this feedback in mind, and hope that both the determination of wetlands can be changed, as well as hopefully redirecting the trail back to the east closer to following the current trail bed as it does just south of this area at segment 377. This would allow the preservation of the highly desirable plants and mature trees in this area.

Thank you for your consideration, and please let me know if I may provide any further clarification or if you would like to meet in person at the site to discuss this further.

--Mike Schmidt

903 East Lake Sammamish Shore Lane SE

Sammamish, WA 98075

425 836 3259

RE: Please Approve the Permit for Segment 2B of the ELST

Lindsey Ozbolt

Fri 2/3/2017 4:17 PM

To:spuddybuddy@ubertuber.org <spuddybuddy@ubertuber.org>;

Dear Mark,

Thank you for contacting the City of Sammamish regarding the current Shoreline Substantial Development Permit Application for East Lake Sammamish Trail Segment 2B (SSDP2016-00415).

Your comments have been received and will be included in the project record. At the close of the comment period, all comments will be compiled and provided to King County for review and response. You will be included in future notices the City issues for this proposal.

Regards,

Lindsey Ozbolt
Associate Planner | City of Sammamish | Department of Community Development 425.295.0527

----Original Message----

From: Mark Foltz [mailto:spuddybuddy@ubertuber.org]

Sent: Friday, January 27, 2017 3:43 PM

To: Lindsey Ozbolt <LOzbolt@sammamish.us>

Subject: Please Approve the Permit for Segment 2B of the ELST

Dear

Dear city of Sammamish,

I'm writing to express my support for completing the ELST and approving permit SSDP2016-00415.

Please approve the permit, as submitted.

I bike on trails in King County for recreation, dining, drinking and overnight stays. Where I go (and where I spend my money) is determined by where the trails take me.

My in-laws live in Sammamish and having a trail like this where I could take them while walking or biking with my son would be fantastic

Completing this trail would not only be an asset to Sammamish but encourage me to visit the area more often. The trail must be built to standards that ensure safety for trail users, including standard width and marked crossings.

Please approve the permit, as proposed, with expediency.

Sincerely, Mark A. Foltz spuddybuddy@ubertuber.org

Mark Foltz 3635 Burke Ave. N Seattle, WA 98103 2066322909

Re: Please Approve the Permit for Segment 2B of the ELST

Lindsey Ozbolt

Mon 2/6/2017 9:54 AM

To:pnelson101@gmail.com <pnelson101@gmail.com>;

Dear Patrick,

Thank you for contacting the City of Sammamish regarding the current Shoreline Substantial Development Permit Application for East Lake Sammamish Trail Segment 2B (SSDP2016-00415).

Your comments have been received and will be included in the project record. At the close of the comment period, all comments will be compiled and provided to King County for review and response. You will be included in future notices the City issues for this proposal.

Regards,

Lindsey Ozbolt
Associate Planner | City of Sammamish | Department of Community Development 425.295.0527

From: Patrick Nelson <pnelson101@gmail.com>

Sent: Friday, January 27, 2017 3:58 PM

To: Lindsey Ozbolt

Subject: Please Approve the Permit for Segment 2B of the ELST

Dear

Dear city of Sammamish,

I'm writing to express my support for completing the ELST and approving permit SSDP2016-00415.

Completion of this trail is the sort of amenity that would draw me and my family to bike in your city. I also strongly support the width and crossing requirements as submitted in order to make the trail safe for riding with small children.

Please approve the permit, as submitted.

Approval of the permit will advance completion of the 44 mile regional trail system between Seattle and the foothills of the Cascades. The trail, as proposed in the permit, will provide a safe walking and biking route through Sammamish. Please support the proposed trail widths, which reflect industry standards (AASHTO).

A 12ft trail with 2ft shoulders will create a safe trail with space for the various different uses of the trail... from running to riding a bike. Please approve the permit with the trail widths as proposed.

Ensuring crossing priority for the trail is an important safety issue. Giving priority to the trail when roads and driveways cross the path will be intuitive for all users, whether in a vehicle, on foot, or on a bike. The trail alignment, as proposed in the permit, provides sight lines for good approach visibility for people on the trail and people crossing the trail.

Exhibit 29

SSDP2016-00415 002363 Please approve the permit, as proposed, with expediency.

Patrick Nelson 1946 S Lander St Seattle, WA 98144 2068831680

Re: 2617 E Lk Sammamish Pkwy SE 98075

Lindsey Ozbolt

Mon 2/6/2017 10:08 AM

To:Keith Galpin <kerg2@comcast.net>;

Dear Keith,

Thank you for contacting the City of Sammamish regarding the current Shoreline Substantial Development Permit Application for East Lake Sammamish Trail Segment 2B (SSDP2016-00415).

Your comments have been received and will be included in the project record. At the close of the comment period, all comments will be compiled and provided to King County for review and response. You will be included in future notices the City issues for this proposal.

Regards,

Lindsey Ozbolt
Associate Planner | City of Sammamish | Department of Community Development 425.295.0527

From: Keith Galpin <kerg2@comcast.net> Sent: Friday, January 27, 2017 4:01 PM

To: Lindsey Ozbolt

Subject: 2617 E Lk Sammamish Pkwy SE 98075

I live at 2617 E Lk Sammamish Pkwy SE 98075. My properties are bisected by the trail, 2 lots to the east and 1 waterfront lot to the west. I'm asking the City of Sammamish to require King County to grant me an easement on the trail right of way to access my waterfront lot from the south end of the 2600 block of E Lk Sammamish Shore Lane SE. This is historically how owners have accessed my waterfront parcel. The County will be building a retaining wall along this block which should leave enough room for a driveway.

If this point of entry is denied, I'd have to build a driveway down from Lk Sammamish Pkwy SE about 700' thru my other lots, and then across the trail, with a driveway down from the west side of the trail. This would unnecessarily add an additional trail crossing hazard, and adversely affect my property.

More than a year ago, when the County first presented their trail maps at a public meeting, I marked this issue with comments on their map, but they never contacted me about it. I was unable to get an appointment with the County at this month's City Hall meetings to discuss this.

I support the trail as an avid cyclist, and think it's a treasure for our community. I urge the County to work with all trail side residents to make it as good for us as the users, and complete it as quickly as possible after resolving all issues. I ask the City to put SSDP approval on hold until then.

Thank you for your support and advocacy, Keith Galpin 425.894.0502

Re: Comments to 60% design review for ELST section B @ ~347.00 to 347.5

Lindsey Ozbolt

Mon 2/6/2017 10:09 AM

To:Chamberlin, Martin J <martin.j.chamberlin@boeing.com>;

Dear Carol and Marty,

Thank you for contacting the City of Sammamish regarding the current Shoreline Substantial Development Permit Application for East Lake Sammamish Trail Segment 2B (SSDP2016-00415).

Your comments have been received and will be included in the project record. At the close of the comment period, all comments will be compiled and provided to King County for review and response. You will be included in future notices the City issues for this proposal.

Regards,

Lindsey Ozbolt Associate Planner | City of Sammamish | Department of Community Development 425.295.0527

From: Chamberlin, Martin J <martin.j.chamberlin@boeing.com>

Sent: Friday, January 27, 2017 4:02 PM

To: Lindsey Ozbolt

Cc: martychamberlin2@gmail.com; cjchamberlin1@gmail.com

Subject: Comments to 60% design review for ELST section B @ ~347.00 to 347.5

We are Carol and Marty Chamberlin. We live along the bisected portion of the East Lake Sammamish trail, in section B, at approximately marker 347.00 to 347.5. The following are our comments based on the 60% drawing designs provided off the city website and a familiarization discussion with Kelly Donahue and Angie Schmidt held on January 24th 2016.

Design comments:

Dear Patrick,

Thank you for contacting the City of Sammamish regarding the current Shoreline Substantial Development Permit Application for East Lake Sammamish Trail Segment 2B (SSDP2016-00415).

Your comments have been received and will be included in the project record. At the close of the comment period, all comments will be compiled and provided to King County for review and response. You will be included in future notices the City issues for this proposal.

SSDP2016-00415 002366 Regards,

Lindsey Ozbolt

Associate Planner | City of Sammamish | Department of Community Development 425.295.0527

- Individual access points to the west side of the trail
 - o Provide individual residential access points along the western side of the trail. This will allow pedestrian traffic for homeowners to quickly, safely traverse the trail, and exit with little delay and congestion. This revision to existing design would be little to no impact to design or costs. This is based on the 60% drawings having opening every other residence, and having stair casings running both north and south. By splitting this into a single staircase at each residence, and running individual stairs, the costs would be similar.
 - This design change will facilitate the movement of lawn equipment kayaks/paddle boards and other large and awkward pieces to be more easily and safely transitioned between sections of the property, while minimizing impact to trail users.
 - o Is the shared stair detail on the drawings a placeholder, proposed similar design or will the contractor rebuild the stairs in the same location? If it is the plan to move to joint access, and use shared stairs to the west property, provide specific reasons why King County and its contractors cannot rebuild our western set of stairs as they are currently placed.

Trail width

- Per AASHTO guidelines for developing trail facilities, the guide recommends a width of 10 '. The guide also suggests 8' is acceptable where conditions may dictate. And where usage is high, the AASHTO guide mentions widths up to 14'. Nowhere does is indicate a REQUIREMENT for 18'. As this section of the trail is highly sensitive, I recommend the trail width to be limited to AASHTO standards not to exceed 10' in the bisected areas.
- o If the trail thru the bisected area is to be wider than the AASHTO standards (King County is referencing) please provide specific reasons why King County is deviating from this standard.

Security

 How will access points along the trail provide security (fencing and gates) that will prevent unauthorized access to each side of the ELST? This would require taller fencing than the projected 4' high fence currently depicted in the design.

Construction comments:

Access to property during construction

o How will access be provided to all sections of the owner's property during construction? This may take the form of temporary fencing and gates, as access will be required throughout construction. How will security for home owners along the construction zone be provided, as many people will be in the area for various reasons? How will emergency responders access the construction zone or the owner's lakeside property in the event of an accident?

Underground utilities

Exhibit 29

o There are underground utilities (power, water, phone etc) that traversesserial traversesseri 002367

SB-21

are to power the "building" and run the boat lift. They have been there since before the railroad quit running. How will these utilities be provided during construction? And if damaged, repaired?

Existing residences structure

- How will the structure labeled "building" be protected during construction? The C&G line abuts this structure. With heavy equipment being used in the area, this requires preparedness.
- On the east side of the trail, 4 existing concrete retaining walls exist. 2 are north of the existing stairway (stair #50) down to the trail, and 2 are south. The 2 most westerly concrete walls are within the C&G line. If these walls are removed, how will soil be reinforced to prevent damage to the other existing retaining walls and staircase during construction? And what are the plans for permanent reinforcement at these locations?
- Referenced in the previous paragraph, stairs (stair #50) exist between the retaining walls. A
 portion of the stairs are within the C&G line. How will temporary access be provided during
 construction so access to each side of the trail is available during this time? And post
 construction, how will these stairs be replaced or repaired?
- Residents in this area have fences, trellises and other semi-permanent fixtures including sprinkler systems that may be impacted when/if C&G lines move. As this is the 60% design phase, how will conversations occur when/if the C&G lines move?

Final comment:

How will these questions get answered/addressed and responded back to us?

Lindsey Ozbolt

Mon 2/6/2017 10:10 AM

To:jchou2003@yahoo.com <jchou2003@yahoo.com>;

Dear Jeanie,

Thank you for contacting the City of Sammamish regarding the current Shoreline Substantial Development Permit Application for East Lake Sammamish Trail Segment 2B (SSDP2016-00415).

Your comments have been received and will be included in the project record. At the close of the comment period, all comments will be compiled and provided to King County for review and response. You will be included in future notices the City issues for this proposal.

Regards,

Lindsey Ozbolt
Associate Planner | City of Sammamish | Department of Community Development 425.295.0527

From: Jennie Chou < jchou2003@yahoo.com>

Sent: Friday, January 27, 2017 4:05 PM

To: Lindsey Ozbolt

Subject: Please Approve the Permit for Segment 2B of the ELST

Dear

Dear city of Sammamish,

I'm writing to express my support for completing the ELST and approving permit SSDP2016-00415.

Please approve the trail permit, as submitted, so that users of all ages and abilities can safely use the trail. A trail built to national standards (AASHTO), that is 12 ft, plus gravel shoulders, will allow for safe use by a variety of different users, including people who walk and bike.

As proposed in the permit, priority at trail crossings should be given to the trail and trail users. Consistent crossing priority is intuitive and safe for users of both the trail and the driveways and roads that cross the trail.

When complete, the trail will be an even greater community amenity than in it's interim state, and will provide a safe option for people who bike to travel to and through Sammamish. Please complete the trail.

As a cyclist I have become extremely fearful of riding with cars on the road. When one considers the number of drivers who are distracted (e.g. by cell phones), are legally drunk, fall asleep at the wheel or just plain don't see a cyclist on the road, the odds of catastrophic injury mount with each ride on public roads.

I now make extensive use of bike paths as they are the only safe alternative to riding on the road. Completion of the last unpaved portion of the ELST will allow cyclists to bike long distances without resorting to riding on the road. SSDP2016-00415

SB-22 002369

When I ride I encounter fellow cyclists, runners, dog walkers and mothers with strollers - all enjoying the multi-use paths. But those same mothers with baby strollers consistently have to turn around when the paved trail abruptly ends and their only choice would be to continue on the muddy, bumpy, gravel surface.

I know that some homeowners in the area are opposed to completion of the ELST. I expect some of them do not like cyclists on the trail. And a portion of these also do not like cyclists on the road. Some folks just do not like cyclists, period.

Thank you for your consideration of my sentiments expressed in this letter. Please assure homeowners in the area that cyclists are respectful of their private property and are only interested in enjoying a safe, paved trail free of cars.

Sincerely,

Jennie Chou 1745 NE 150th St. Shoreline, WA 98155 206.407.5437

Lindsey Ozbolt

Mon 2/6/2017 10:12 AM

To:Kbach717@yahoo.com <Kbach717@yahoo.com>;

Dear Kathryn,

Thank you for contacting the City of Sammamish regarding the current Shoreline Substantial Development Permit Application for East Lake Sammamish Trail Segment 2B (SSDP2016-00415).

Your comments have been received and will be included in the project record. At the close of the comment period, all comments will be compiled and provided to King County for review and response. You will be included in future notices the City issues for this proposal.

Regards,

Lindsey Ozbolt
Associate Planner | City of Sammamish | Department of Community Development 425.295.0527

From: Kathryn White < Kbach717@yahoo.com>

Sent: Friday, January 27, 2017 4:10 PM

To: Lindsey Ozbolt

Subject: Please Approve the Permit for Segment 2B of the ELST

Dear

Dear city of Sammamish,

I'm writing to express my support for completing the ELST and approving permit SSDP2016-00415.

Please approve the permit, as submitted.

Approval of the permit will advance completion of the 44 mile regional trail system between Seattle and the foothills of the Cascades. The trail, as proposed in the permit, will provide a safe walking and biking route through Sammamish. Please support the proposed trail widths, which reflect industry standards (AASHTO).

A 12ft trail with 2ft shoulders will create a safe trail with space for the various different uses... from people running to people riding a bike. Please approve the permit, including the proposed width of the trail.

Ensuring crossing priority for the trail is an important safety issue. Giving priority to the trail when roads and driveways cross the path will be intuitive for all users. The trail alignment, as proposed in the permit, provides sight lines for good visibility for people on the trail and people crossing the trail at trail intersections.

Please approve the permit, as proposed, with expediency.

Sincerely,

Kathryn White 3816 206th pl ne Sammamish, WA 98074 4258919408

Re: comments on ELST from Steve and Deborah ENOS

Lindsey Ozbolt

Mon 2/6/2017 10:16 AM

To:Deborah Enos <deborahenos@gmail.com>;

Dear Deborah,

Thank you for contacting the City of Sammamish regarding the current Shoreline Substantial Development Permit Application for East Lake Sammamish Trail Segment 2B (SSDP2016-00415).

Your comments have been received and will be included in the project record. At the close of the comment period, all comments will be compiled and provided to King County for review and response. You will be included in future notices the City issues for this proposal.

Regards,

Lindsey Ozbolt Associate Planner | City of Sammamish | Department of Community Development 425.295.0527

From: Deborah Enos <deborahenos@gmail.com>

Sent: Friday, January 27, 2017 4:23 PM

To: Lindsey Ozbolt

Cc: 'Steve Enos'; 'Deborah Enos'

Subject: comments on ELST from Steve and Deborah ENOS

- 1. King county is not planning to pave all the way from the trail to the parkway. This is a designated access point to/from the trail and will incur additional wear and tear on the current gravel driveway and should be paved. This makes most sense from a maintenance and safety standpoint.
- 2. Newly designated drainage/filtration/buffer area on the west side of the trail. And the trail is tilted to facilitate drainage to the west, towards the lake. There is currently no wetland or drainage area on that side of the trail HOWEVER, there is an existing drainage ditch and water collection area on the east side of the trail towards the parkway. It makes sense to utilize this already in use area for drainage and to slope the trail eastward towards the parkway to facilitate this.
- 3. There is no fencing planned on the west (lake) side of the trail north of driveway 11. Requesting a split rail fence. This will provide safety for trail users as there will be a concrete block wall on this side. There is a safety for people falling off the trail. It will also serve to keep users on the improved surface and not wandering off of it.
- 4. Concrete block wall can you use real rockery?

Exhibit 29

5. What is planned for the "CG" (clearing and grubbing) area after the trail is complete 6-00415 sb-24

- 6. IMPORANT POINT FOR US: There is a discrepancy of property line (ownership) and the 50'ROW markers. There are markers that have been installed and verified by two different certified survey companies that clearly define the borders of our property. The ROW markers (tall wooden stakes) are within these boundaries. Specifically the eastern end of our property, north and south corners. This needs to be resolved.
- 7. There is an existing storm drain vault on our property approx. 20' inside our property lines on the NE corner of our lot. Will this/can this be moved? Volume has significantly picked up since construction in the area and it creates a buildable footprint, esthetic, and olfactory (the smell has gotten worse over the years and is of environmental concern for us) concern.

STEVE AND DEBORAH ENOS 645 E. LAKE SAMMAMISH PKWY, SE

Re: My vote to approve the last piece of the ELST

Lindsey Ozbolt

Mon 2/6/2017 10:17 AM

To:Chris Fratini <chris.fratini@gmail.com>;

Dear Chris,

Thank you for contacting the City of Sammamish regarding the current Shoreline Substantial Development Permit Application for East Lake Sammamish Trail Segment 2B (SSDP2016-00415).

Your comments have been received and will be included in the project record. At the close of the comment period, all comments will be compiled and provided to King County for review and response. You will be included in future notices the City issues for this proposal.

Regards,

Lindsey Ozbolt
Associate Planner | City of Sammamish | Department of Community Development 425.295.0527

From: Chris Fratini <chris.fratini@gmail.com>

Sent: Friday, January 27, 2017 4:26 PM

To: City Council; Lindsey Ozbolt; Kelly.donahue@kingcounty.gov

Subject: My vote to approve the last piece of the ELST

Dear City officials and representatives,

Please consider my voice in expressing support for the last piece of the East Lake Sammamish Trail. I have cycled and run in our region for the past several years, I will in fact do it again in occasion of the Lake Sammamish 1/2 Marthon this coming March. Both in my running and cycling activities I have often wondered when this last short piece of the ELST would be made safe for all to use.

It may not seem as much of a difference for someone just talking a walk, but when running or cycling the difference in safety and comfort is quite pronounced. I remember a couple of years ago when preparing for the Seattle to Portland bicycle ride I planned a route around the two lakes (Sammamish and Washinton) From Bothell to Redmond through the Burke Gilman Trail, to the Lake Sammamish Trail through I-90 and back. In the over 80 miles route (gorgeous!) the little section on East Lake Sammamish was the only one unpaved on the entire route. Although I got through it okay I did get a flat and was worried about my ability to stop and maneuver effectively around foot and vehicle traffic. A paved trail with all the appropriate safety measure would greatly enhance its appeal.

Please approve the permit SSDP2016-00415 as submitted including the proposed width in accordance with AASHTO

Ensuring crossing priority for the trail is an important safety issue. Giving priority to the trail when roads and driveways cross the path will be intuitive for all users. The trail alignment, as proposed in the permit, provides sight lines for good visibility for people on the trail and people crossing the trail at trail intersections.

Please approve the permit, as proposed, with expediency.

Sincerely, Chris Fratini 206-799-8531 Seattle, WA

Lindsey Ozbolt

Mon 2/6/2017 10:18 AM

To:andreaclinkscales@altaplanning.com <andreaclinkscales@altaplanning.com>;

Dear Andrea,

Thank you for contacting the City of Sammamish regarding the current Shoreline Substantial Development Permit Application for East Lake Sammamish Trail Segment 2B (SSDP2016-00415).

Your comments have been received and will be included in the project record. At the close of the comment period, all comments will be compiled and provided to King County for review and response. You will be included in future notices the City issues for this proposal.

Regards,

Lindsey Ozbolt
Associate Planner | City of Sammamish | Department of Community Development 425.295.0527

From: Andrea Clinkscales <andreaclinkscales@altaplanning.com>

Sent: Friday, January 27, 2017 4:27 PM

To: Lindsey Ozbolt

Subject: Please Approve the Permit for Segment 2B of the ELST

Dear

Dear city of Sammamish,

I strongly support completing the ELST and approving permit SSDP2016-00415. This is a critical network network connection.

Do you want to be know as the community who failed to fill the gap for all the wrong reasons?

No. You want to build your community. You want to be a leader.

Please approve the trail permit, as submitted, so that users of all ages and abilities can safely use the trail. A trail built to national standards (AASHTO), that is 12 ft, plus gravel shoulders, will allow for safe use by a variety of different users, including people who walk and bike.

As proposed in the permit, priority at trail crossings should be given to the trail and trail users. Consistent crossing priority is intuitive and safe for users of both the trail and the driveways and roads that cross the trail.

When complete, the trail will be a major local and statewide amenity. It will draw tourists to your town. They will spend money in your town.

Please complete the trail.

Sincerely, Andrea Clinkscales

Andrea Clinkscales 734 Broadway E, APT 301 Seattle, WA 98102 503-805-1064

Re: Public comment for East Lake Sammamish Trail Segment 2B

Lindsey Ozbolt

Mon 2/6/2017 10:45 AM

To:Jyoti Paul <jyoti_paul@yahoo.com>;

Dear Jyoti,

Thank you for contacting the City of Sammamish regarding the current Shoreline Substantial Development Permit Application for East Lake Sammamish Trail Segment 2B (SSDP2016-00415).

Your comments have been received and will be included in the project record. At the close of the comment period, all comments will be compiled and provided to King County for review and response. You will be included in future notices the City issues for this proposal.

Regards,

Lindsey Ozbolt
Associate Planner | City of Sammamish | Department of Community Development 425.295.0527

From: Jyoti Paul <jyoti_paul@yahoo.com> Sent: Friday, January 27, 2017 4:34 PM

To: Lindsey Ozbolt

Subject: Public comment for East Lake Sammamish Trail Segment 2B

Hi Lindsey,

Please see below my comments on this project:

Storm water management in the existing neighborhoods of Inglewood and Tamarack has been an issue that the City of Sammamish has got increasingly involved in. This includes passing ordinance to limit new impervious area to 500 sf for new building projects in existing lots unless infiltrated or tight-lined appropriately downstream. While this is a short term step to address the issue, the long term resolution is providing storm water drainage systems in these neighborhoods and allowing building on the existing legal lots. The City is in the process of providing such infrastructure in Inglewood and should provide such infrastructure in Tamarack in the near future. It is essential that the City of Sammamish and King County work together to ensure that there are paths and capacity available for such storm water system to drain to Lake Sammamish.

King County is widening and paving the trail adjacent to Lake Sammamish and thus, King County will have to handle additional Storm water (and Water Quality) requirements. The City of Sammamish is the uphill/adjacent neighbor to the (ELST) Trail. It is vital and essential that the City make sure there are routes and adequate capacity for Storm water for both existing and future development.

The City and the county should work together to make sure all issues are addressed, changes made to add capacity and ensure sufficient routes/paths (manmade and natural systems), to handle past, prescribit 201 future SSDP2016-00415

002379

runoff and storm water from development including varying levels of rainfall and 100 year events.

Dealing with storm water management challenges should not cause long term impairment to building on existing lots. The City should comprehensively plan and manage storm water facilities including the few neighborhoods in the City that is lacking due to when they were platted. Passing ordinances to limit development on existing lots due to lack of storm water facilities is not a fair and reasonable solution unless the City plans on undertaking projects to put in place storm water drainage systems within a reasonable amount of time. In effect, this takes away the value of existing lots that were platted and approved by the authorized jurisdiction in the past and the development rights/potential for such lots. Not through any fault of the owner(s), but because the City is not doing comprehensive management of Storm water. This includes setting, revising, and collecting fees to make sure that the City has ample funding to do CIP projects to implement, upgrade, expand storm drain systems where they are implemented, to be improved, or added for development and redevelopment.

Regards,

Jyoti Paul

Owner of multiple parcels within the City of Sammamish

Lindsey Ozbolt

Mon 2/6/2017 10:45 AM

To:jason.strong@gmail.com <jason.strong@gmail.com>;

Dear Jason,

Thank you for contacting the City of Sammamish regarding the current Shoreline Substantial Development Permit Application for East Lake Sammamish Trail Segment 2B (SSDP2016-00415).

Your comments have been received and will be included in the project record. At the close of the comment period, all comments will be compiled and provided to King County for review and response. You will be included in future notices the City issues for this proposal.

Regards,

Lindsey Ozbolt
Associate Planner | City of Sammamish | Department of Community Development 425.295.0527

From: Jason Strong <jason.strong@gmail.com>

Sent: Friday, January 27, 2017 4:38 PM

To: Lindsey Ozbolt

Subject: Please Approve the Permit for Segment 2B of the ELST

Dear

Dear city of Sammamish,

As a longtime resident of Sammamish, I'm writing to express my support for completing the ELST and approving permit SSDP2016-00415.

Please approve the permit, as submitted.

Approval of the permit will advance completion of the 44 mile regional trail system between Seattle and the foothills of the Cascades. The trail, as proposed in the permit, will provide a safe walking and biking route through Sammamish. Please support the proposed trail widths, which reflect industry standards (AASHTO).

A 12ft trail with 2ft shoulders will create a safe trail with space for the various different uses... from people running to people riding a bike. Please approve the permit, including the proposed width of the trail.

Ensuring crossing priority for the trail is an important safety issue. Giving priority to the trail when roads and driveways cross the path will be intuitive for all users. The trail alignment, as proposed in the permit, provides sight lines for good visibility for people on the trail and people crossing the trail at trail intersections.

Sincerely,

Jason Strong 510 235th AVE NE Sammamish, WA 98074 2404621516

Re: lake samm trail comments

Lindsey Ozbolt

Mon 2/6/2017 10:46 AM

To:Arne Ness <orneryness@msn.com>;

Dear Arne

Thank you for contacting the City of Sammamish regarding the current Shoreline Substantial Development Permit Application for East Lake Sammamish Trail Segment 2B (SSDP2016-00415).

Your comments have been received and will be included in the project record. At the close of the comment period, all comments will be compiled and provided to King County for review and response. You will be included in future notices the City issues for this proposal.

Regards,

Lindsey Ozbolt

Associate Planner | City of Sammamish | Department of Community Development 425,295,0527

From: Arne Ness <orneryness@msn.com> Sent: Friday, January 27, 2017 4:40 PM To: Lindsey Ozbolt

Subject: Fw: lake samm trail comments

lindsev

first, thank you for you service to our community.

my name is Arne Ness, i reside at 433 E Lake Sammamish Pkwy SE.

This email is intended to provide my input on the final segment of the east lake Sammamish trail.

My comments are narrow in scope in that they will address concerns associated with my property and my immediate neighbors, specifically the properties identified on panel AL-24.

My first item of concern relates to an outbuilding at the eastern edge of our property, that appears slated for removal as part of the trail expansion.

The proposed removal of a portion of this shed is being recommended as as being necessary to maintain sight lines at our driveway where it intersects with the trail.

the second of the two enclosed photographs shows my vehicle stopped at the intersection at the current yield sign. The first of the two photos shows the view to the north from the perspective of the driver. The sight line is well in excess of 195 feet, and can be achieved without the removal of my property.

The second area of concern pertains to the removal of driveway #16 on this same pane.

I can only assume that this removal is being done in the interest of safety, which I suggest is an erroneous assumption. Traffic from these homes will be directed southerly and parallel the trail traffic with an increased likelihood of interactions. Driveway #16 should be left in place, shutting it down and redirecting traffic will be a useless and more costly endeavor. sincerely

Arne Ness

From: Arne Ness <orneryness@icloud.com>
Sent: Friday, January 27, 2017 2:42 PM

To: orneryness@msn.com

Subject:







Sent from my iPad

Re: Questions: 60% Design Plans ELST

Lindsey Ozbolt

Mon 2/6/2017 10:47 AM

To:Shelly Bowman < ShellyBowman@hotmail.com>;

Dear Shelly,

Thank you for contacting the City of Sammamish regarding the current Shoreline Substantial Development Permit Application for East Lake Sammamish Trail Segment 2B (SSDP2016-00415).

Your comments have been received and will be included in the project record. At the close of the comment period, all comments will be compiled and provided to King County for review and response. You will be included in future notices the City issues for this proposal.

Regards,

Lindsey Ozbolt Associate Planner | City of Sammamish | Department of Community Development 425.295.0527

From: Shelly Bowman < Shelly Bowman@hotmail.com>

Sent: Friday, January 27, 2017 4:42 PM **To:** Lindsey Ozbolt; ELST Master Plan **Cc:** Shelly Bowman; Lizette Hedberg

Subject: Questions: 60% Design Plans ELST

Hello Lindsey Ozbolt (Associate Planner of Sammamish City Community Development) and Kelly Donahue (King County),

I have reviewed the **60% design plans for the Segment B of the Eastlake Sammamish Trail**. I have a few questions that I would like answered as soon as possible, both in regards to the 60% plans and the subsequently next release of next round of plan release, please.

First, I want to state that I am in complete favor of the trail designed to meets industry standards (AASHTO): A 12ft trail with 2ft shoulders. **Thank you! Well done!**

I am also in complete support of the 100ft public land along the trail borders being completely utilized by King County to create the stunning PNW landscapes they have created along the trail in other segments. I am adamantly opposed to private encroachment of private use for any reason on our valuable public lands for any reason. While I do understand that there are 5 areas where allegedly private home owner have somehow acquired the property along the trail, I am dumbfounded by this. I attended a hearing where the SHO attorney stressed that "no permanent structure should be built because a train could be brought back at any time to use the rail line." With that interesting statement, I cannot imagine that if that is indeed true, how 1) any private ownership allowing only 25ft for the train passage would ever take place and 2) why private adjacent owners to the train track would ever encroach on public property with strong fences, garages, gardens and more. Further, I cannot imagine why any home owner would not be wildly in support of the Trail vs having a train return to running on the public land adjacent the property of the Irail vs having a train return to running on the public land adjacent the property of the property of the Irail vs having a train return to running on the public land adjacent the property of the Irail vs having a train return to running on the public land adjacent the property of the property of the Irail vs having a train return to running on the public land adjacent the property of the property of

SB-30 002386

and the sales price of 2 current vacant land lots clearly advertise the value of living right off the trail) while a coal/freight train running through would significantly reduce the value of their private property.

So to my questions please, and note, I am just a normal citizen and have no expertize in analyzing the 60% design plans.

- 1. Why does there appear to still be private permanent structures (fences, stairs, gardens, old cars, etc) still on the 100 ft width of public land?
- 2. When will these items be removed?
- 3. How will these areas be developed to mirror the beautiful PNW landscapes that benefit the birds and bees, the lake and the publics love of our public "green ways"?
- 4. How will you design the public 100ft lands between the five 25 foot segments widths due to the alleged private owner?
- 5. Can you please provide the titles that demonstrate clear private ownership of these five encroachments of private ownership onto the Train Lands?
- 6. Who signed these?
- 7. Why were these sold when clearly the SHO Attorney states that he believes a train could return to running the lines at any time?
- 8. If a train were to start running at any time, I imagine it would be unsafe for the five areas where private ownership narrows the train track to only 25 feet, how would this be dealt with?
- 9. I love peek a boo views of our public lake, and find that I and my friends experience a lot of stress when monoculture "shrub trees" or tall private fences (in excess of 6 feet) block the view and worst yet, create a horrible "tunnel" claustrophobic effect while enjoying our recreational walks or bikes. My question is, how will you ensure that all private items are moved off our 100ft public lands and that those items that are on "true" privately owned property adhere to development rules such as 6ft fences back 5 inches from the public property?
- 10. How are the private encroachment folks being held accountable? I understand "some" may have been given "temporary use" of the public lands (key word temporary). Are they being fined daily? If they wrongly stole public property be building a "permanent" structure on the 100 ft public land, are they being taken to court to have it removed?
- 11. Or,.. are they being required to pay market value for the lake front land so that the public can purchase additional water front park lands or restrooms or parking lots along the trail?
- 12. When on the trail, I see lots of new houses being built. Can you show me proof by survey that 1) those new developments are off the 100ft public land, 2) they have proper storm drainage?
- 13. Regarding Stop Signs. Can you please confirm that the Trail Right of Way are being adhered to?
- 14. Where will the STOP Signs be placed so that car drivers on little roads or out of their driveways clearly stop so as not to endanger any trail user?
- 15. Where will there be clear signs marking Road Access for cafes, restrooms or water purchase?
- 16. I am concerned about Trees and it appears that KC is doing an outstanding job exceeding the canopy limit. Can you please send me proof that the massive new developments along the 100ft public lands have correctly complied with the tree canopy retention plan?
- 17. Can you confirm that all large trees, regardless of health, that have the potential to have tree root eventually rip up the trail will be removed?
- 18. Can you confirm that for every large tree taken down, new PNW vegetation that benefit the lake health will be planted?
- 19. Lastly, can you please let me know when the next release of plans will be released?
- 20. When will this public land that benefits Sammamish citizens, neighboring Redmond and Issaguah citizens by connecting us to parks, retail and each other be completed?

As a citizen of our great state of Washington, I remain dumbfounded as to why 20 or so wealthy lake front home owners can control Sammamish Council in such a way that permits, designs and completion of an amazing public greenway trail in "our backyard" (vs a loud, dirty train for the risky private home owners that purchased adjacently) benefiting thousands of our families and the health of our PNW nature and lake can take so long costing taxpayers in time and effort to complete.

Exhibit 29

I look forward to your answers to help my family better understand the curre \$500%0 tességnation of the curre \$500%0 tességnation of

future goals.

Thank you,

Shelly Bowman and Lizette Hedberg

Lindsey Ozbolt

Mon 2/6/2017 10:47 AM

To:sknygaard@comcast.net < sknygaard@comcast.net >;

Dear Michael,

Thank you for contacting the City of Sammamish regarding the current Shoreline Substantial Development Permit Application for East Lake Sammamish Trail Segment 2B (SSDP2016-00415).

Your comments have been received and will be included in the project record. At the close of the comment period, all comments will be compiled and provided to King County for review and response. You will be included in future notices the City issues for this proposal.

Regards,

Lindsey Ozbolt
Associate Planner | City of Sammamish | Department of Community Development 425.295.0527

From: Michael Nygaard <sknygaard@comcast.net>

Sent: Friday, January 27, 2017 4:45 PM

To: Lindsey Ozbolt

Subject: Please Approve the Permit for Segment 2B of the ELST

Dear

Dear city of Sammamish,

I'm writing to express my support for completing the East Lk Sammamish trail with the proper widths to make this a multi use trail and to be consistent with the rest of the trails in the system. My wife and I use the trail often both walking and biking, and I have used it with friends biking from Issaquah to Redmond, stopping for lunch, and riding back. It is a huge asset to the regional trails system.

I have seen substantial use of the portion of the trail that is completed in Redmond. I have also ridden the Sammamish River trail and the Burke Gilman. The heavy use by walkers, bikers, skaters, runners and strollers speak to the need for the safe, wide access that should be put in place on the East Lk Sammish trail.

Michael Nygaard 820 Highwood Dr SW Issaquah, WA 98027 4253913454

Re: Public Comment (7): K.C. ELSTrail Segment 2B--SSDP2016-00415 ~ ROW & Access

Lindsey Ozbolt

Mon 2/6/2017 10:18 AM

To:marywictor@comcast.net <marywictor@comcast.net>;

Dear Mary,

Thank you for contacting the City of Sammamish regarding the current Shoreline Substantial Development Permit Application for East Lake Sammamish Trail Segment 2B (SSDP2016-00415).

Your additional comments have been received and will be included in the project record. At the close of the comment period, all comments will be compiled and provided to King County for review and response. You will be included in future notices the City issues for this proposal.

Regards,

Lindsey Ozbolt Associate Planner | City of Sammamish | Department of Community Development 425.295.0527

From: marywictor@comcast.net <marywictor@comcast.net>

Sent: Friday, January 27, 2017 4:26 PM

To: Lindsey Ozbolt

Subject: Public Comment (7): K.C. ELSTrail Segment 2B--SSDP2016-00415 ~ ROW & Access

To: Lindsey Ozbolt / Associate Planner, City of Sammamish

re: Easements, ROW widths=Public and add more locations wider Public Access/Use

I see in the 60% design plans Construction Access driveways. I would like to ask that any of these locations be carefully built or used so as to preserve access to the King County ELST during and/or after completion of the Trail Segment 2B project. There have been only 3 real public accesses up to this point, and many more are needed. There are people, old and younger of many ethnicities, with dogs and/children or young adults that wish to connect to the Trail on foot. More, many more locations, are needed for this type of use and access. This will only increase over time I think as well.

Otherwise, folks will have to get in their cars, drive to one of the public parking accesses, park--taking up spaces in the lot, just to walk on the Trail.

There are also short pieces of road which have signs that say PRIVATE road... but are really Public or should be converted to Public through negotiaions. Please review anywhere there are road accesses presently... plus whereever construction action will occur. I hope these can remain and be public accesses at least by foot, bike, stroller, etc. It would be a shame to build construction accesses, and then pay again to remove them when they can provide suitable function for pesplerance improve the

SB-32 002390

quantity and quality of accesses available to the public.

The City of Sammamish owns the East Lake Sammamish Parkway as a PUBLIC ROAD and Right Of Way (ROW). For the entire western edge of Sammamish, the Parkway parallels the King County Trail ROW and former Railroad bed. Thus, it is crucial for King County to work with the City of Sammamish so that as many public access points, at least by foot and non-motorized means, can get to and use the trail system directly--if not also vehicular as/where appropriate.

Are there any places likely where the City ROW and County ROW overlap, or do they just run parallel?

- -Some places have a very small, tiny, narrow strip between the Parkway and Trail ROW.
- -Other places have a wide enough gap that there is land and/or houses and structures built.
- -It is really key for utilities, safety, and public/private interactions for the County and City to work together to make the Trail system interface with our City as well as possible. This includes sending stormwater/drainage and runoff through the K.C. Trail area to the lake too.

I do also see quite a number of staircase and stairways located on the WEST side of the K. C. Trail. Are these for Public Use? Particularly because they interface to Public ROW on the west side of the centerline. If these are primarily for private houses/homes/developments on the lake, then shouldn't there be just as much or more accesses for the Public Side from the Parkway-- a Public road and ROW for people to use?

[I also believe that more parking (down by 7-11) may be being added, along with public restrooms for Trail users... and also at Inglewood. These seems like it would be really great to have and is highly needed since the trail connects such a long way in the region.]

Thank you for this opportunity to give input, and also to the staff and resources that have been available at the City Hall counter for many weeks!

Best regards,

Mary Wictor, Sammamish resident since 6/2000 and sometimes trail-user in Issaquah, Redmond, Bothell, and Seattle near UW.

Re: Public Comment (8): K.C. ELSTrail Segment 2B--SSDP2016-00415 ~ Easement

Lindsey Ozbolt

Mon 2/6/2017 10:47 AM

To:marywictor@comcast.net <marywictor@comcast.net>;

Dear Mary,

Thank you for contacting the City of Sammamish regarding the current Shoreline Substantial Development Permit Application for East Lake Sammamish Trail Segment 2B (SSDP2016-00415).

Your additional comments have been received and will be included in the project record. At the close of the comment period, all comments will be compiled and provided to King County for review and response. You will be included in future notices the City issues for this proposal.

Regards,

Lindsey Ozbolt Associate Planner | City of Sammamish | Department of Community Development 425.295.0527

From: marywictor@comcast.net <marywictor@comcast.net>

Sent: Friday, January 27, 2017 4:52 PM

To: Lindsey Ozbolt

Subject: Public Comment (8): K.C. ELSTrail Segment 2B--SSDP2016-00415 ~ Easement

To: Lindsey Ozbolt / Associate Planner, City of Sammamish

re: Questions to answer and/or clarify

- 1) Are some of the staircases dual-way (two ways to go up and down)? (e.g., Station 344+00)
- 2) Can the public use the stair cases shown (or being built) on the West side of the trail centerline? Are there some/any only for private use?
- 3) At Station 349:00 those stairs are by a wetland. What does this access connect to? Just walking along the fence? Viewing the wetland?
- 4) Looks like a really nice facility at Station 341+00 B-Line. Can here or anywhere else, the Public go to the Beach, shoreline, tidal zones, or Lake Sammamish itself?
- 5) How about public access to the areas between the Parkway and Trail?
- 6) What landscaping or other plans are to be done for SSE Shoreline Setback Enhancement Areas like at Station 341+50?

SB-33 002392

- 6) I realize the 60% design plans likely won't really have landscaping plans until 90%? What is being done to use native plants, and re-mediate areas that are overgrown with weed and blackberries for example? What plants and type of plantings are being done for Steep Slope and landslide areas?
- 7) Wetlands and creeks handle stormwater many places. There are likely some hot-spots for drainage too. Will King County be CCTV-ing lines and culverts going under the trail. This is to ensure no clogging nor collapsing structures BEFORE the topside trail work is done.
- 8) What is the public use of public land owned in the K.C. ROW?
- 9) Where might shore/beach accesses or viewing be open to the Public? Clarify this and equity of access to Lake Sammamish.
- 10) How many rest stops (benches etc) are planned from Issaquah to Redmond. How many parking locations? How many restrooms?
- 11) Will any unnamed creeks and/or streams be named to help indicate where things are located?
- 12) What "Educational signs" and information will abound to protect the environment and honor history and special aspects of this area?
- 13) To what do A- B- C- and D-lines refer? (Assumed part of survey profile mapping or something?)
- 14) At Station 338+00 to +50 along the Trail R/W on the WEST... what is the "RR LEASE LINE" marking and what does it mean?

Thank you for the ELST built to date. We appreciate the opportunity to give input. I hope the project will more forward SOONER than later for the benefit of all for this wonderful, regionally connected ammenity.

Best regards, Mary Wictor

Lindsey Ozbolt

Mon 2/6/2017 10:48 AM

To:jenhl@luanava.com <jenhl@luanava.com>;

Dear Jen,

Thank you for contacting the City of Sammamish regarding the current Shoreline Substantial Development Permit Application for East Lake Sammamish Trail Segment 2B (SSDP2016-00415).

Your comments have been received and will be included in the project record. At the close of the comment period, all comments will be compiled and provided to King County for review and response. You will be included in future notices the City issues for this proposal.

Regards,

Lindsey Ozbolt
Associate Planner | City of Sammamish | Department of Community Development 425.295.0527

From: Jennifer HaganderLuanava <jenhl@luanava.com>

Sent: Friday, January 27, 2017 4:53 PM

To: Lindsey Ozbolt

Subject: Please Approve the Permit for Segment 2B of the ELST

Dear

Dear city of Sammamish,

I'm writing to express my support for completing the ELST and approving permit SSDP2016-00415.

I have been biking around Lake Sammamish for years -- it is a beautiful and healthy ride. However, every time I have to get off the trail in Sammamish and continue on the road, I am nervous due to the many cars in the area. It is not a ride I feel comfortable allowing my children to do, so what is often a family experience for us has to be cut short.

I was recently so pleased with the extension of the trail from Marymoor park. The amenities are created are so wonderful for all of us that live in this area and use the trail. I urge you to approve the permit, as proposed, with expediency.

Thank you, Jennifer Hagander-Luanava

Jennifer HaganderLuanava 14518 NE 173rd St Woodinville, WA 98072 2063515713

Lindsey Ozbolt

Mon 2/6/2017 10:48 AM

To:s.williamson@comcast.net <s.williamson@comcast.net>;

Dear Sylvia,

Thank you for contacting the City of Sammamish regarding the current Shoreline Substantial Development Permit Application for East Lake Sammamish Trail Segment 2B (SSDP2016-00415).

Your comments have been received and will be included in the project record. At the close of the comment period, all comments will be compiled and provided to King County for review and response. You will be included in future notices the City issues for this proposal.

Regards,

Lindsey Ozbolt
Associate Planner | City of Sammamish | Department of Community Development 425.295.0527

From: Sylvia Williamson <s.williamson@comcast.net>

Sent: Friday, January 27, 2017 4:56 PM

To: Lindsey Ozbolt

Subject: Please Approve the Permit for Segment 2B of the ELST

Dear

To My City,

As a Sammamish resident and frequent user of the Lake Sammamish trail, I'm writing to express my support for completing the ELST and approving permit SSDP2016-00415. Creating a safe trail corridor will improve the safety of all users and keep more bicycles off of E Lk Sammamish Pkwy by keeping bikes and cars separate.

Please approve the permit, as submitted.

A 12ft trail with 2ft shoulders will create a safe trail with space for the various different uses... from people running to people riding a bike. Please approve the permit, including the proposed width of the trail.

Ensuring crossing priority for the trail is an important safety issue. Giving priority to the trail when roads and driveways cross the path will be intuitive for all users. The trail alignment, as proposed in the permit, provides sight lines for good visibility for people on the trail and people crossing the trail at trail intersections.

The benefits of this trail are wide reaching. Please approve quickly so we can all enjoy this amazing recreational resource.

Sincerely, Sylvia Williamson

Exhibit 29 SSDP2016-00415 002395 Sylvia Williamson 21739 NE 18th Way Sammamish, WA 98074 206-459-7306 Re: ElLST

Lindsey Ozbolt

Mon 2/6/2017 10:49 AM

To:Calvin White < seasquirl@comcast.net>;

Dear Calvin,

Thank you for contacting the City of Sammamish regarding the current Shoreline Substantial Development Permit Application for East Lake Sammamish Trail Segment 2B (SSDP2016-00415).

Your comments have been received and will be included in the project record. At the close of the comment period, all comments will be compiled and provided to King County for review and response. You will be included in future notices the City issues for this proposal.

Regards,

Lindsey Ozbolt
Associate Planner | City of Sammamish | Department of Community Development 425.295.0527

From: Calvin White <seasquirl@comcast.net>

Sent: Friday, January 27, 2017 4:57 PM

To: Lindsey Ozbolt Subject: EILST

Liz I am writing you regarding the trail, in particular sections 338-341.

My two big concerns are the fences that are being removed on the west and east side of the trail, why are they not being replaced? This will be a safety concern.

My other concern is the rest area and the cost of putting it in. Why is it being placed at this location? Is it necessary to have it so close to another bench just south of the corner?

Is it allowed to be built inside the 50ft shoreline setback?

Why put the rest area on the west side when placing it on the east side of trail would be much less expensive, you wouldn't have to build a wall (12b) and fill in around rest area. I also have concerns with the trees between rest area and lake? What about the fish and beaver habitat just west of proposed rest area? How will you replace those?

Thank you for considering my points.

Calvin White

Calvin's Phone

Re: Public Comment: King County ELST SSDP2016-414 Inglewood Parking Lot

Lindsey Ozbolt

Mon 2/6/2017 10:49 AM

To:marywictor@comcast.net <marywictor@comcast.net>;

Dear Mary,

Thank you for contacting the City of Sammamish regarding the current Shoreline Substantial Development Permit Application for East Lake Sammamish Trail Segment 2B (SSDP2016-00415).

Your additional comments have been received and will be included in the project record. At the close of the comment period, all comments will be compiled and provided to King County for review and response. You will be included in future notices the City issues for this proposal.

Regards,

Lindsey Ozbolt Associate Planner | City of Sammamish | Department of Community Development 425.295.0527

From: marywictor@comcast.net <marywictor@comcast.net>

Sent: Friday, January 27, 2017 4:58 PM

To: Lindsey Ozbolt

Subject: Public Comment: King County ELST SSDP2016-414 Inglewood Parking Lot

Lindsey / Associate Planner for King County Permits:

The City of Samammish has been doing a drainage improvement trunkline project on Inglewood Hill Road nearly finishing.

Will there be one or more drainage pathways with outfall to Lake Sammamish for current or possible future designs to handle stormwater?

Think this might be a good idea, as the original outfall plan has changed due to Permit timing/impacts.

Sincerely, Mary Wictor

Re: East Lake Sammamish Trail - South Sammamish segment B

Brian Horman <hormanbw@gmail.com>

	- 3
	Fri 2/3/2017 4:02 PM
Τ	o:Lindsey Ozbolt <lozbolt@sammamish.us>;</lozbolt@sammamish.us>
(Great. Thank you, Lindsey.
(On Fri, Feb 3, 2017 at 4:00 PM, Lindsey Ozbolt < <u>LOzbolt@sammamish.us</u> > wrote:
	Dear Brian,
	Thank you for contacting the City of Sammamish regarding the current Shoreline Substantial Development Permit Application for East Lake Sammamish Trail Segment 2B (SSDP2016-00415).
	Vous comments have been received and will be included in the project record. At the close of the comment period all comments will be
	Your comments have been received and will be included in the project record. At the close of the comment period, all comments will be compiled and provided to King County for review and response. You will be included in future notices the City issues for this proposal.
	Regards,
	Linda v. Onhall
	Lindsey Ozbolt
	Associate Planner I City of Sammamish I Department of Community Development

From: Brian Horman [mailto:hormanbw@gmail.com]

Sent: Friday, January 27, 2017 3:21 PM

To: Lindsey Ozbolt < LOzbolt@sammamish.us>

Subject: East Lake Sammamish Trail - South Sammamish segment B

To Lindsey Ozbolt, Associate Planner,

425.295.0527

I am writing to express my support for the City of Sammamish issue a permit to allow this segment of the ELST to begin construction. I am an avid cyclist and have ridden this trail a number of times. While the current hard-packed gravel surface is okay as a temporary surface completing the middle section in a similar manner to the north section and the underconstruction southern section is key to making the entire trail acceptable for all users (walkers, bicyclist, wheelchair users, etc.) year-round. It is important to for the trail to maintain the same width over its full length and not be narrower in the middle section. If the trail is reduced in width it inevitably will lead to clashes between users passing in opposite directions from each other.
While I am an experienced rider and able to navigate less-than-optimum riding conditions, there are many, many other potential riders (my wife included) who are only comfortable riding on grade-separated trails (away from car traffic) like the ELST. Opportunities for trails like these are very limited and consequently it is critical to take full advantage of this particular one.
Please consider the benefits to the community at large in deciding to issue this permit and allowing the County to proceed with their well thought out design.
Thank you,
Brian Horman
Bellevue, WA

RE: Opposition to Issuance of SSDP2016-00415 Permit

Kathy Koback < kkoback@romeropark.com>

Fri 2/3/2017 4:02 PM

To:Lindsey Ozbolt <LOzbolt@sammamish.us>;

Thank you for your confirmation email.

Have a nice weekend!

Kathy Koback, Legal Assistant ROMERO PARK P.S.

Northwest Office 155 108th Ave. NE, Suite 202 Bellevue, WA 98004 (425) 450-5000 Telephone (425) 450-0728 Facsimile

California Office 16935 West Bernardo Dr., Suite 260 San Diego, CA 92127 (858) 592-0065

From: Lindsey Ozbolt [mailto:LOzbolt@sammamish.us]

Sent: Friday, February 3, 2017 4:01 PM

To: Kathy Koback < kkoback@romeropark.com>

Subject: RE: Opposition to Issuance of SSDP2016-00415 Permit

Dear Kathy,

Thank you for contacting the City of Sammamish regarding the current Shoreline Substantial Development Permit Application for East Lake Sammamish Trail Segment 2B (SSDP2016-00415).

Your comments have been received and will be included in the project record. At the close of the comment period, all comments will be compiled and provided to King County for review and response. You will be included in future notices the City issues for this proposal.

Regards,

Lindsey Ozbolt

Associate Planner I City of Sammamish I Department of Community Development 425.295.0527

From: Kathy Koback [mailto:kkoback@romeropark.com]

Sent: Friday, January 27, 2017 3:25 PM

To: Lindsey Ozbolt < LOzbolt@sammamish.us > Cc: Troy Romero < TRomero@romeropark.com >

Subject: Opposition to Issuance of SSDP2016-00415 Permit

Good afternoon Ms. Ozbolt,

Attached please find a letter/opposition from Troy Romero, attorney for several Sammamish Property Owners, in response to the above-referenced Application and public comment period.

Thank you for your attention to the attachments.

Have a nice weekend!

Kathy Koback, Legal Assistant ROMERO PARK P.S.

Northwest Office 155 108th Ave. NE, Suite 202 Bellevue, WA 98004 (425) 450-5000 Telephone (425) 450-0728 Facsimile

California Office 16935 West Bernardo Dr., Suite 260 San Diego, CA 92127 (858) 592-0065

1 2 3 4 5 6 7 SUPERIOR COURT OF WASHINGTON FOR KING COUNTY 8 Cause No.: 15-2-20483-1 SEA TRACY NEIGHBORS and BARBARA 9 NEIGHBORS; ARUL MENEZES and LUCRETIA VANDERWENDE; LAKE SAMMAMISH 4257 COMPLAINT FOR 10 LLC; HERBERT MOORE and ELYNNE MOORE; DECLARATORY RELIEF AND TO TED DAVIS and ELAINE DAVIS; REID BROWN **QUIET TITLE** 11 and TERESA BROWN; SHAWN HUARTE and TRINA HUARTE; ANNETTE MCNABB; EUGENE 12 MOREL and ELIZABETH MOREL; VOLKER ELSTE and GAIL UREEL; JOHN R. WARD AND 13 JOANNA WARD, AS CO-TRUSTEES OF THE WARD HALES LIVING TRUST; YORK HUTTON; 14 L. LARS KNUDSEN and LISE SHDO, 15 Plaintiffs, 16 vs. 17 KING COUNTY, a municipal corporation and political subdivision of the State of Washington, 18 Defendant. 19 COME NOW Plaintiffs Tracy Neighbors and Barbara Neighbors, Arul Menezes and 20 Lucretia Vanderwende, Lake Sammamish 4257 LLC, Herbert Moore and Elynne Moore, Ted 21 Davis and Elaine Davis, Reid Brown and Teresa Brown, Shawn Huarte and Trina Huarte, 22 Annette McNabb, Eugene Morel and Elizabeth Morel, Volker Elste and Gail Ureel, John R. COMPLAINT FOR DECLARATORY RELIEF AND TO Hanson Baker Ludlow Drumheller P.S. **QUIET TITLE - 1** 2229 112th Avenue NE, Suite 200 Bellevue, WA 98004

W:\WPDOCS\15157\003\B0304162.DOCX

SB-39

Exhibit 29

002403

SSDP2016-00415

(425) 454-3374

	1	
	2	
	3	
	4	
	5	
	6	
	7	
	8	
	9	
1	0	
1	1	
1	2	
1	3	
1	4	
1	5	
1	6	
1	7	
1	8	
1	9	
2	0	

21

22

Ward and Joanna Ward, as Co-Trustees of the Ward Hales Living Trust, York Hutton, and L. Lars Knudsen and Lise Shdo (collectively "Plaintiffs"), pursuant to the Revised Code of Washington § 7.28.010, *et seq.*, and § 7.24.010, *et. seq.*, and allege as follows:

THE PARTIES

- 1. Plaintiffs Tracy and Barbara Neighbors are husband and wife and are residents of King County, Washington who own land adjacent to both sides of a former railroad right of way which is now the site of a recreational trail known as the East Lake Sammamish Trail ("ELST"). Tracy and Barbara Neighbors' property, King County Tax Parcel No. 072406-9006, includes the fee title, which encompasses all surface, subsurface, and aerial rights, to all of their property to the edges of the ELST.
- 2. Plaintiffs Arul Menezes and Lucretia Vanderwende are residents of King County, Washington who own land adjacent to both sides of the ELST. Arul Menezes and Lucretia Vanderwende's property, King County Tax Parcel No. 072406-9024, includes the fee title, which encompasses all surface, subsurface, and aerial rights, to all their property to the edges of the ELST.
- 3. Plaintiff Lake Sammamish 4257 LLC is a Washington limited liability company duly licensed and existing under and by virtue of the laws of the state of Washington. Lake Sammamish 4257 LLC owns land adjacent to one side of the ELST. Lake Sammamish 4257 LLC's property, King County Tax Parcel No. 172406-9079, includes the fee title, which encompasses all surface, subsurface, and aerial rights, to all its property to the edge of the ELST.
- 4. Plaintiffs Herbert Carvel and Elynne Moore are husband and wife and are residents of King County, Washington who own land adjacent to the ELST. Herbert Moore and

COMPLAINT FOR DECLARATORY RELIEF AND TO QUIET TITLE - 2

QUIET TITLE - 2

W:\WPDOCS\15157\003\B0304162.DOCX

Hanson Baker Ludlow Drumheller P.S.
2229 112th Avenue NE, Suite 200
Bellevue, WA 98004
(425) 454-3374 Exhibit 29

Elynne Moore's property, King County Tax Parcel No. 172406- 9077, includes the fee title, which encompasses all surface, subsurface, and aerial rights, to all their property to the edge of the ELST.

- 5. Plaintiffs Ted R. and Elaine M. Davis are husband and wife and are residents of King County, Washington who own land adjacent to both sides of the ELST. Ted R. and Elaine M. Davis' property, King County Tax Parcel No. 072406-9020, includes the fee title, which encompasses all surface, subsurface, and aerial rights, to all their property to the edges of the ELST.
- 6. Plaintiffs Reid and Teresa Brown are husband and wife and are residents of King County, Washington who own land adjacent to both sides of the ELST. Reid and Teresa Brown's property, King County Tax Parcel No. 072406-9003, includes the fee title, which encompasses all surface, subsurface, and aerial rights, to all their property to the edges of the ELST.
- 7. Plaintiffs Shawn and Trina Huarte are husband and wife and are residents of King County, Washington who own land adjacent to both sides of the ELST. Shawn and Trina Huarte's property, King County Tax Parcel No. 072406- 9041, includes the fee title, which encompasses all surface, subsurface, and aerial rights, to all their property to the edges of the ELST.
- 8. Plaintiff Annette McNabb is a resident of King County, Washington who owns land adjacent to both sides of the ELST. Annette McNabb's property, King County Tax Parcel No. 072406-9030, includes the fee title, which encompasses all surface, subsurface, and aerial rights, to all their property to the edges of the ELST.

COMPLAINT FOR DECLARATORY RELIEF AND TO QUIET TITLE - 3

W:\WPDOCS\15157\003\B0304162.DOCX

Hanson Baker Ludlow Drumheller P.S.
2229 112th Avenue NE, Suite 200
Bellevue, WA 98004
(425) 454-3374 Fxh

SSDP2016-00415

1
2
3
4
5
6
7
8
9
10
11
12
13
14
15
16
17
18
19
20
21

9.	Plaintiffs Eugene and Elizabeth Morel are husband and wife and are residents of
King County,	Washington who own land adjacent to both sides of the ELST. Eugene and
Elizabeth Mo	rel's property, King County Tax Parcel Nos. 072406-9008 and 072406-9090,
include the fe	e title, which encompasses all surface, subsurface, and aerial rights, to all their
property to th	e edges of the ELST

- 10. Plaintiffs Volker Elste and Gail Ureel are residents of King County, Washington who own land adjacent to the ELST. Volker Elste and Gail Ureel's property, King County Tax Parcel No.0724069057, includes the fee title, which encompasses all surface, subsurface, and aerial rights, to all their property to the edge of the ELST.
- 11. Plaintiffs John R. Ward and Joanna Ward are the Co-Trustees of the Ward Hales Living Trust (the "Ward Hales Trust") and are residents of King County, Washington. As Co-Trustees of the Ward Hales Trust, John and Joanna Ward own land adjacent to the ELST. The Ward Hales Trust property, King County Tax Parcel No. 072406-9023, includes the fee title, which encompasses all surface, subsurface, and aerial rights, to all Trust property to the edges of the ELST.
- 12. Plaintiff York Hutton is a resident of King County, Washington who owns land adjacent to both sides of the ELST. York Hutton's property, King County Tax Parcel No. 4065100030, includes the fee title, which encompasses all surface, subsurface, and aerial rights, to all his property to the edges of the ELST.
- 13. Plaintiffs L. Lars Knudsen and Lise Shdo are husband and wife and are residents of King County, Washington who own land adjacent to the ELST. L. Lars Knudsen and Lise Shdo's property, King County Tax Parcel No. 072406-9050, includes the fee title, which

COMPLAINT FOR DECLARATORY RELIEF AND TO QUIET TITLE - 4

W:\WPDOCS\15157\003\B0304162.DOCX

Hanson Baker Ludlow Drumheller P.S.
2229 112th Avenue NE, Suite 200
Bellevue, WA 98004
(425) 454-3374 Exhibit 29
SSDP2016-00415
002406

1	encompasses	all
2	ELST.	
3	14.	D
4	subdivision o	f th
5		
6	15.	P
7	rule on the cla	iim
8	16.	P
9		
10	17.	F
11	narrow, 12.45	m
12	shore of Lake	Sa
13	18.	In
14	the then curre	nt (
15	quit claimed i	ts i
16	then conveyed	l th
17	County Recor	din
18	19.	D
19	Quit Claim D	eed
20	receiving its ()ui
21	made substant	ial
22	substantial ch	and

encompasses all surface, subsurface, and aerial rights, to all their property to the edges of the ELST.

14. Defendant King County ("Defendant") is a municipal corporation and political subdivision of the State of Washington.

JURISDICTION AND VENUE

- 15. Pursuant to RCW 7.28.010 *et seq* and 7.24.010 *et seq* this Court has jurisdiction to rule on the claims and defenses in this action.
 - 16. Pursuant to RCW 4.12.010, venue is properly laid in this Court.

FACTS

- 17. For more than 100 years, various railroad companies operated trains over a narrow, 12.45 mile long strip of property ("Right of Way") or ("ROW") adjacent to the east shore of Lake Sammamish, in the cities of Issaquah, Sammamish and Redmond.
- 18. In a Quit Claim Deed recorded under King County Recording No. 9704290575 the then current operator of rail service, Burlington Northern & Santa Fe Railroad ("BNSF"), quit claimed its interest in the ROW to Defendant and the Land Conservancy of Seattle, who then conveyed their interest in the ROW to Defendant in a Quit Claim Deed recorded under King County Recording No. 9809181252 ("Defendant's Quit Claim Deed").
- 19. Defendant has asserted control over the real property described in Defendant's Quit Claim Deed and is allowing public use of portions of the former ROW as the ELST. Since receiving its Quit Claim Deed Defendant has performed substantial construction within, and made substantial changes to, the ROW. Defendant has now applied for permits to make more substantial changes to the ROW abutting Plaintiffs' properties.

COMPLAINT FOR DECLARATORY RELIEF AND TO QUIET TITLE - 5

W:\WPDOCS\15157\003\B0304162.DOCX

Hanson Baker Ludlow Drumheller P.S.
2229 112th Avenue NE, Suite 200
Bellevue, WA 98004
(425) 454-3374

SSDP2016-00415 002407

20. On information and belief, although the Quit Claim Deed that BNSF gave to Defendant and the Land Conservancy of Seattle may have included a description of portions of the ROW abutting Plaintiffs' properties, BNSF did not, in fact, have any recorded interest in said properties capable of being conveyed to the Land Conservancy of Seattle and Defendant.

CLAIM FOR DECLARATORY RELIEF

- 21. Consequently, Defendant did not acquire any interest in properties abutting the Plaintiffs' properties when it accepted Defendant's Quit Claim Deed.
- 22. Alternatively, Defendant acquired, at most, unrecorded and unperfected prescriptive easement rights to cross the area of the ROW that had been improved with railroad tracks, ties and ballast, which is much narrower than the width of the ROW.
- 23. If Defendant is able to prove BNSF acquired prescriptive easement rights to widths greater than the railroad tracks, ties and ballast, Defendant later lost those rights when Plaintiffs improved and occupied major portions of the ROW.
- 24. Plaintiffs' uses and improvements include, without limitation construction of walkways, driveways, parking areas, landscaping systems, utilities and the planting of trees, shrubs and ground cover, all within the ROW. Plaintiffs' uses and improvements were open, notorious, continuous and under claims of right for periods exceeding ten years. Plaintiffs have adversely possessed the sections of the ROW, adjacent to their properties, lying outside the margins of the former railroad tracks, ties and ballast.
- 25. Until Defendant has proven that (a) it acquired a fee interest in the abutting properties in its Quit Claim Deed; or (b) it has proven all of the elements of its prescriptive easement claims; or (c) Plaintiffs' have failed to prove all of the elements of their adverse

COMPLAINT FOR DECLARATORY RELIEF AND TO QUIET TITLE - 6

W:\WPDOCS\15157\003\B0304162.DOCX

Hanson Baker Ludlow Drumheller P.S.
2229 112th Avenue NE, Suite 200
Bellevue, WA 98004
(425) 454-3374 Exhibit 29

SSDP2016-00415

possession claims, Defendant should be restrained by Court Order from entering onto and performing construction on the land abutting Plaintiffs' properties.

26. Plaintiffs are entitled to entry of a Declaratory Judgement declaring: (a) BNSF never acquired recorded interests in the properties abutting Plaintiffs' properties; (b) Defendant did not succeed to any previously recorded interests in the abutting properties when it accepted Defendant's Quit Claim Deed; (c) Defendant and the public do not have any right to use or build in the ROW adjacent to Plaintiffs' properties; (d) alternatively, Defendant and the public only have a prescriptive easement to use the portions of the ROW between the margins of the former railroad tracks, ties and ballast; (e) alternatively, Defendant and the public do not have any right to use any portions of the ROW that have been adversely possessed by Plaintiffs.

CLAIM TO QUIET TITLE

27. Plaintiffs are also entitled to entry of an Order Quieting Title to their properties that (a) approves modified legal descriptions for Plaintiffs' properties, which reflect the Court's rulings on Plaintiffs' claims and defenses; (b) establishes the margins of the ELST; and (c) extinguishes any interest Defendant might have in property outside the margins of the ELST.

WHEREFORE, Plaintiffs pray as follows:

- 1. For entry of the Orders granting the relief described in paragraphs 25, 26 and 27 above; and
- 2. Entry of an Order granting such other and further relief as the Court deems just and equitable.

COMPLAINT FOR DECLARATORY RELIEF AND TO QUIET TITLE - 7

W:\WPDOCS\15157\003\B0304162.DOCX

Hanson Baker Ludlow Drumheller P.S.
2229 112th Avenue NE, Suite 200
Bellevue, WA 98004
(425) 454-3374 Exhibit 29
SSDP2016-00415

day of August, 2015. DATED this 10th HANSON BAKER LUDLOW DRUMHELLER P.S. JOHN T. LUDLOW . **WSBA No. 7377** jludlow@hansonbaker.com Attorneys for Plaintiffs


COMPLAINT FOR DECLARATORY RELIEF AND TO QUIET TITLE - 8

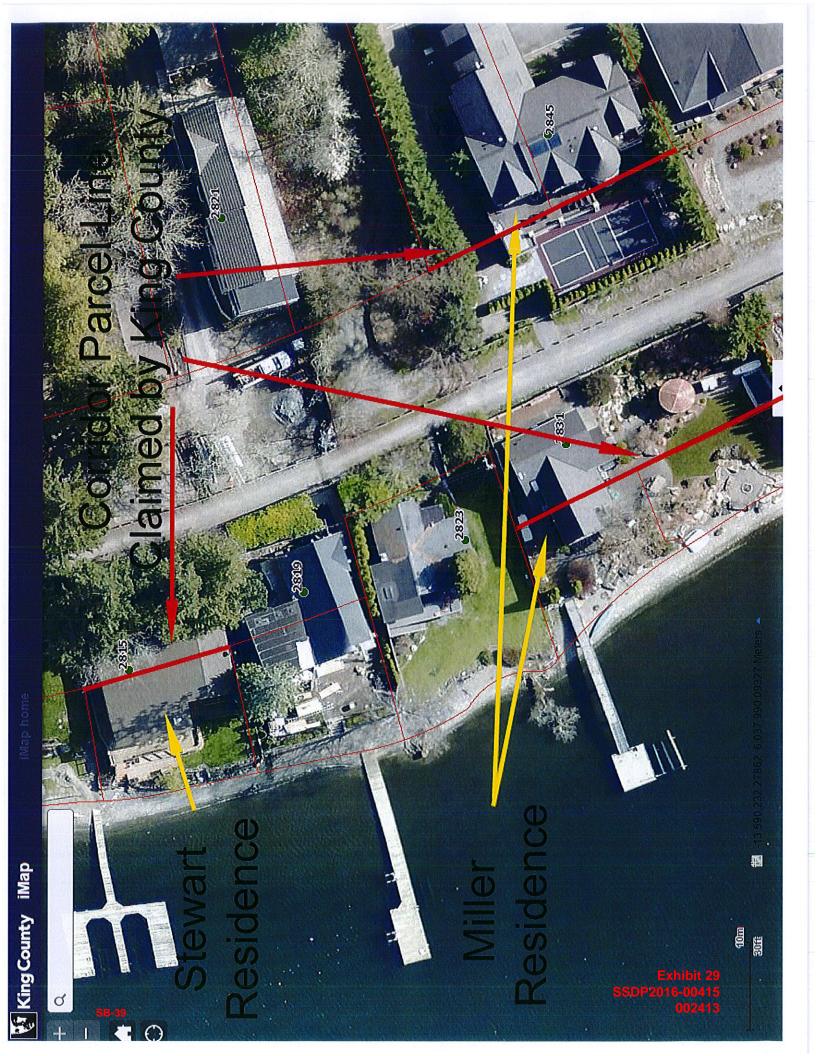
W:\WPDOCS\15157\003\B0304162.DOCX

Hanson Baker Ludlow Drumheller P.S.
2229 112th Avenue NE, Suite 200
Bellevue, WA 98004

(425) 454-3374 Exhibit 29 SSDP2016-00415







BOOX 1224

SB-39

GENERAL BITE CONSTRUCTION NOTES.
THE STEP FOR ALL LIBRATES MESS OF MESSACE AND AND CONCERNACE UPING CORES AND TO CONCERN AND T

THE STE GONDLINES, COLUCINI NOSE STE TOMOGRAPHY AND BUILDING LOCATION ON THE BUT WITHOUT AND DOLF RECORDS. ACCOPACION DE REPONSEE CONTRACTOR DE MONTE DE SENTANTOS DE LA MONTE EN BONDANT CONTRACTOR DE BUIDAS ENTIDAS EN

HE GENELL CONTRACTOR IS REPROBBLETOR THE VESTICATION OF ABJUACED TOPOGRAPHY AND BELLONG. LEVATOR TO SEVALED THE OVERALL BULDING FEMATIN COMPLIANCE WITH CITYON GENTLE IDNING MEMORITHES.

1. EVENTO OF STELLORS THOSE ROCKE AND THE GRADINE (FERRAL CONTRACTOR SHALL)
ELEAN DEBURGED RACKE AS A L'ANNES D'ONDITO RECOTTO IL ANDICATOR STELLORS
ELEAN STELLORS AND SALL REPORT FOR SECURITION LAS SHALL RECOTE AT THE CONTRACTOR AND SALL REPORTS
ENTONAL AD STORAGE OF ENERGY FILM THIS HALL SA RECOMED IN JURISH ON ALL LOWS.

מונכנים לאונים במחקם את המונכנים לאונים מאונים לאונים מאונים לאונים המאונים לאונים לאונים

AL EXCAMATOR AND STELLORS SHALL BE DONE TO WINN'S DAMAGE TO ARREA GLODGE OF BALDING HOOFFINES AND LINCON. EXERCIL CONFROCTOR IS REPROVISEDED FOR PROVISIONED THE PROTECTION OF EXISTING TREES AND LINCON. LEPER EXCLANTON FOR NEUTONOUTRY COMPLETION FIGURES APPROVED SUCREY, FINETON, THE CENTRAL CONTRACTORS REPORTED IN FOR MONTER ALL REQUESTS SHORT AND BRACHA FOR EXCLANATIONS.

NOTE EXEMS ROOF OVERWARD ARE MOUNTAINED OF THE WORK WE WERE SOME

S ECENTR DE ENTROGRACIA MENERAL AG STRUCTAR, ELAN BITORI AT DETRETO PATRELLA DE REFLACE UN LOPAZIONE DEL AT SUCCIONAL CAR O BOLOGO PARA DELATE BENEVA DES AN SUCI REFLACE DEL SAT MAJOR DERINGUARDO DEL VATERA DE MAJORITADE DE TRE DEPOT O POLITICADO SON ONACIONA ENTRE DE PRICINAL ENCETADO DE VATERA DE PROPETOR NAJORIA DE SON ONACIONA ENTRE DE PRICINAL ENCETADO DE PROPETOR NAJORIA DE SON ONACIONA ENTRE DE PRICINAL ENCETADO DE PROPETOR NAJORIA DE SON ONACIONA ENTRE DE PROPETOR DE PROPETOR DE PROPETOR NAJORIO DE SON ONACIONADES.

JERE SOLD BEARD BELONINGTION OF COCKRITE ALSO DEPTREED ON BIND TAINALE YOR THE EERING OF THE NEED CONTRACTOR RECEIVED OF CONTRACTOR WITH THE DIMENT AND COOKTIANT THE WINDIDGINGS OF CONTRACTOR OF CON

Le dates et und Ferstein VI de Gestein VI de Gestein VI de Bartes de dates et de Cartes et un de Cartes et de

SITE DRAINAGE NOTES

CREMIL CONDUCCE IN EMPORATION THE PROVIDING ALL FORM CHANGE COLLEGION COLOCION LAD CHANGE.

RECENTANCE OF A FORM CHANGE AND IN A CHANGE COLOCION CHANGE AND THE CHANGE CHA

COF DIAMAGE STREET STALL NOLDE CLEARCHS AT THE UPPER DIG OF THE STREET ARGIN THAN CATELATINE CHINAL PORCHOLING THE OFFICE OF 18 DESCRIES.

NOW DIEAN WITHER AND ROSE WILL COMMON! TO THE WINDOW PURPONG CODE, ALL DOWNSOM'S BUILD BE THED INTO A CONTINUOUS TO, IN YORK SYSTEM AFRICANDS BY THE CITY OF RELATIO.

THE STATE OF THE S

TREATED TO PROSENT BESTON ESTIMATION OF THE CONTRACT RECOVERATION THE SET ON A SET OF THE LACKLESS. A SET OF THE LACKLESS OF THE SET OF THE SET OF THE LACKLESS OF THE SET OF THE LACKLESS OF THE SET OF THE SET OF THE LACKLESS OF THE SET OF THE SET OF THE LACKLESS OF THE SET OF THE

AND THE STATE OF T

EXENTING LOT DEVELOPTENT INFORMATIONARIA COUNT STANDAROS SITE INFORMATION

PROPERT OWER

RHODES

286 . 952 . 1257 pn/less I'm Thodas AlA Architec

ST SQUARE PRET TOS SQUARE PRET No. SQUARE PRET 30608 SQUARE PRET

4715 S.W. James Saeffe, Weitington 19136

NOST TAKO, (STREET) TT-0": NOT TAKOA REAR YARD

EXBITING ZONNG CONDITIONS

SOUTH BETWORK

OT 3.1K SAPLATES EXTERNENT TO UNDER LESS ELY NOTE AS PELOS. LO A TERRODO TO SULP OF DO JUENO PRENDITION DO ROY DO DO CA TERRODO DO LOT UN COPTOR TO THIS 3 & 4. SI EAST LACE SUPTUMBLE PARCENT ES METIDE CLOT 32 KC TAX PARCE, APREN ROTECT ADDRESS

100 PAICH (STREET) 10-0" 100 PR 1004 P IGST GOLAVE FEET (IN ACRE)

HANNIN PPERVOUS LOT COVER

השמדה בעובהם יבסיה

DOSTING HOUSE CARPORT. NO BOLIVE FEET DOSTING DECKS. No GOLIVE FEET TILL EXISTING INCLEDED LOT COMPAGE. 1469 SQUARE FEET

SADE SQUARE PER

PROPOSED IMPRINDIBILITICONFINES, 1014, PROPOSED IMPRIDIBILITIES.

EXETNG BULCHALLOT CONFRIGE.

170

1,000

E-EVATOR

EXCENCE

ESSENCE RESSENCE

1

t

Ashok Kurugan Residence

A 100% CAUSE PALL BY NO LLE JACON ALI POCCIONO UNO PICCIO E INDIE PRACTO PARA SALLE EL CONTECTO TO CAUSA CALLA CAL

ALL NUTAVNESHAL, DE SLOTTE TO DEAN LA VOTTO DE REQUED DY LIPETCARE COSTS. TROUTO DEMMET TO KINDA DE LIA AD DEALING STRUCTURE LIPETCH SADALE, PROVINCE DE LIACE DEALING CALL TO NET REQUES DY RALICE COOLINGS, BARET THE LEES AND PRINTS SECULALLY POSTING DEALINGS LALL TROUT THE STRUCTURE RALICE COOLINGS, BARET THE LEES AND SECULATION OF DEALINGS CALL TROUT THE STRUCTURE.

A SERVING THE SECRET SCHOOL THE SERVING SECRET TO SERVING SECRET SECRET SCHOOL TO SECRET SECRET SCHOOL TO SECRET S

SITE EROSION CONTROL SEDIMENTATION NOTES

CONTROLO JAZO SALLER RETORDI DI MER ORDALI DI PENDIDO DE GRETTE PON LECOPETO O CONTROLO FATERI FASA SALLER RETORDI DI CHER DEGINA COCIDOS GRETTE PON IL COPIZITO OF CONTROLO TANDANI PONTROLO GRETTO OR SEL COPIET, UNE PARROLI

A SE ROMON À D'EMPRICAD AO DE LA EST O BULLE AL-CORTES SIEN ENCIDAME, PROVET ERRODOMO. SERVICE AL DES CONTRACES DE LA CORPONE TROSON ESTENATORONO, MOLTES ATL GIORI DALHAE CONFINATORINOS SERVICES ATL GIORI DALHAE CONFINATORINOS SERVICES ATL

ALDONAGO ATRAS AREST

ARCHIECTS ENTRUED COST OF NEW CONTRICTION - MANAGED APPRAISED VALLE OF EXCITING RENDERGY: 1419-060-06

P-0-91

The Audit Manual

2811 East Lake Sammamish Pkwy Issaquah, Washingtor 98027

Construction Documents

Site Plan

Plot Plan

Carponeroni oc. 10 harrune 10 bosto noti preka collector 10 etterato becado boc.cle baltho (cortecto) poc. for koll helecto) berenca

DIAM'NO

15

Notes Site

A-1

COLUL NORTH TRACET NORTH

LARGE SCALE SITE PLAN: ASHOX KURUSANTI PROPERTY: 2811 EAST LAKE SAYYAMISH PRKUIY SE

OCH ALD ROTH DOOR ET STEMA AL FRALER SOME OF SETT A STOCK ACCIOUM, NORMING NALLENS NAL ROTHER SOLD SETTINGS NALLENS NORMINGS NALLENS N

4 00 30 600L6 -4 10L

MICHIGAN ANCHESTERS . LICENT

KING COUNTY DIVISION OF BUILDING OCI-21-74 5247 18,35 ROBERT L. KRUEGER DIRECTOR 450 KING COUNTY ADMINISTRATION BUILDING FINA 75 344-4141 APPLICATION FOR PERMIT PERMIT NUMBER WHEN VALIDATED TOTAL PEE **NE YEAR FROM** VALIDATION OCT-25-14 EXPIRES 5439 36.65 DAN. ETTUS SAMMAMISH PKW S. E 550 . E . 7.24 2811 S. E FAIRWOOD PLKD 14545 OWNERS MAILING ADDRESS SEE ATTACHET LEGAL DESCRIPTION FIRE REPAIR (MEDOS) ADDITON USE H 900 IST FLOOR 2ND FLOOR BASEMENT GARAGE/ CARPORT 204 COVERED COM. + OF COM. TOTAL FATIO STORIES AREA DECK VALUATION BOHD MECH MECHANICAL FEE DISTRIBUTION FEES BUILDING PARKING STALLS PERMIT FEE PLAN REVIEW 3.00 REQUIRED SHOWN FURNACE GASKIDO,000 6.00 MECHANICAL PLAN TO PUB. WORKS PIRE PLACE 6.00 SENT RETURNED **GAS PIPING** E DEMOLITION 10/21 PLAN TO HEALTH BOND RETURNED E Making Making Property 15.00 TOTAL TOTAL **PUBLIC WORKS** LAND USE MANAGEMENT PARKING LOT AREA__ PERMIT # DRAINAGE NO. OF UNITS_ CURBING AG SCHOOL DISTRICT HEALT **APPROACHES** CENSUS TRACT EXISTING EN BOND TOTAL GRID NUMBER SERTIC C FC2D (SW/WL SAMA) PLAT, PUD, VARIANCE # MEATTLE RIPS COUNTY DEPARTMENT OF PUBLIC HEALTH HYDRAULIC CONDITIONS: OTHER **PUBLIC SAFETY BUILDING** WNER. I CERTIFY THAT THE INFORMATION FURNISHED BY ME IS TRUE AND CORRECT AND THAT THE APPLICABLE AND COUNTY REQUIREMENTS WILL BE MET.

OWNER AGENT SIGNATURE F142 5/73 15-M

SB-39

INSPECTORS

KING COUNTY DIVISION OF BUILDING KRUEGER DIBECTOR SSDP2016-00415

KING CCUNTY DIVISION OF BUILDING
ROBERT L. KRUEGER DIRECTOR
450 KING COUNTY ADMINISTRATION BUILDING
344-4141

APPLICATION FOR PERMIT

DATE 10/15/74.

JOS NUMBER EXPIRES VALIDATION

11-26-75

20.00

11-26.7% Final O.K.

PERMIT NUMBER WHEN VALIDATED

TOTAL PEE

8Ci-15-14 5065 5--

20,00

OWNE	RENAME Pettus, Dan	PE	OM PL-R	MECH DEM	F.C. GRAD H/Z BON	D SM NH
ADDR	ESS OF PROPERTY 2811 E. SAA	MAMISH P.	KNY	SE	550E7.	24n 6 zR
3	ERS MAILING ADDRESS 14545 - 8.	E. Pairwood bl	vd.		PHONE BA	6-8632 -0689
	in source		-2.5			
A	Pire Damage Inspection		UC	PUC	TYPE OF COMST.	OCC. GROUP
REA	IST FLOOR 2ND FLOOR BASEMENT GARAGE/ CARPORT	DECK COVERED CO	M. + OF CO	M. TOTAL-	VALUAT	ION
PLAN REVIEW	PARKING STALLS REQUIRED SHOWN PLAN TO PUB. WORKS SENT RETURNED PLAN TO HEALTH SENT RETURNED	PERMIT FEE FURNACE GAS PIPING TOTAL	ICAL	FEES 3,00	FEE DISTRIB BUILDING PLAN REVIEW MECHANICAL FIRE PLACE DEMOLITION BOND TOTAL	20.00 20.00
	PUBLIC WORKS PARKING DRAINAGE CURBING APPROACHES BUND TOTAL FC2D (SW/WL SAMA)	LAND USE MAN LOT AREA NO. OF UNITS SCHOOL DISTRICT CENSUS TRACT GRID NUMBER			ACCESS PERMIT #	
E	HYDRAULIC CONDITIONS:	PLAT, PUD, VARIA	NCE #		APPROV	€D

CONTRACTORS NAME

REGISTRATION .

PHONE

ADDRESS I CERTIFY THAT THE INFORMATION FURNISHED BY ME IS TRUE AND CORRECT AND THAT THE APPLICABLE MING COUNTY REQUIREMENTS WILL BE MET.

OWNERFACENT SIGNATURE

F142 5/73 15-M

INSPECTORS

KING COUNTY DIVISION OF BUILDING

BY Mang gris

SSDP2016-00415 002417

WELL WATER					NOT AP	PROVED		The state of
ДРРИОЧЕО			INSPECTORS COR NO			AND THE RESIDENCE OF THE PROPERTY OF THE PROPE		
INSPECTION	DATE	INSPECTORS NAME	DATE	NAM	E 9099 90.0019	NOTE P	100 DE 100	ONE
DRIVEWAY ACCESS					Y. Sie			
STEEL		tat kalandari saya k Mangani saya kalandari saya kalandari saya kalandari saya kalandari saya kalandari saya kalandari saya kalanda						
FOUNDATION GARAGE	Tall	Principal Allerian		Support Control			VULIDARY	
FLOOR JOISTS & GIRDERS		66.A1						
		days : Syab					7.5	
PORCH & PATIO PIERS		377 1 - 1800	The second secon				HENCOS.	
TRUSSES						100	77.96	-46
FRAMING				Lagranian i	-	15		
FIRE RATED CONST.			23304	The second like	_	-	\$7.90	
FIREPLACE	034 68		945 TOE 1					
SHOWER WALL OVER TU	8	- Initialian		1		1 25		30
SHOWER PAN & WALLS	2000					60		
CLEAN UNDER FLOOR A	REA			4.000		332	VIII 130V	
SEAL AS MEAN TO	- Acci	A 01/00 10000	3556 L	1000000			1	1
	- 100		-m-30	1 1 1 2 2 2		288	Fire	Rola
		6-14 Bill	0		3.10		Maleur	OK
Marie Date State State State of the Control of the	11-2	o Tr Isua	CCOC	The second section is a second section of the section	-	100000	A 1 TO SEE SEC. L.	The second secon
FINAL	-	Charles of the Control of the Contro	1		OUEU?		10.00	7) 15 17
					LEG!		VELLAR	rystell Free
M DUCTS UNDERFLOOR				17,355			serives	
M DUCTS UNDERFLOOR DUCTS OVERHEAD				-	PH CVE		(V) (V2)	7068
M DUCTS UNDERFLOOR DUCTS OVERHEAD COMBUSTION AIR				7.85	PH CVE		SETTING.	760
M DUCTS UNDERFLOOR E DUCTS OVERHEAD C COMBUSTION AIR H FURNACE				-	PH CVE		Served Served	
M DUCTS UNDERFLOOR E DUCTS OVERHEAD C COMBUSTION AIR H FURNACE A FIRE DAMPER				-	PH CVE			760
M DUCTS UNDERFLOOR E DUCTS OVERHEAD C COMBUSTION AIR H FURNACE				-	PH CVE		10 10 10 10 10 10 10 10 10 10 10 10 10 1	760
M DUCTS UNDERFLOOR E DUCTS OVERHEAD C COMBUSTION AIR H FURNACE A FIRE DAMPER				-	PH CVE		1 1 1 1 1 1 1 1 1 1 1 1 1 1 1 1 1 1 1	760
M DUCTS UNDERFLOOR E DUCTS OVERHEAD C COMBUSTION AIR H FURNACE A FIRE DAMPER N GAS PIPING C A					PH CVE			760
M DUCTS UNDERFLOOR E DUCTS OVERHEAD C COMBUSTION AIR H FURNACE A FIRE DAMPER I GAS PIPING C					PH CVE			760
M DUCTS UNDERFLOOR E DUCTS OVERHEAD C COMBUSTION AIR H FURNACE A FIRE DAMPER N GAS PIPING C A					PH CVE			760
M DUCTS UNDERFLOOR E DUCTS OVERHEAD C COMBUSTION AIR H FURNACE A FIRE DAMPEH GAS PIPING C A L					PH CVE			760
M DUCTS UNDERFLOOR E DUCTS OVERHEAD C COMBUSTION AIR H FURNACE A PIRE DAMPER C A L H					PH CVE			7.0di
M DUCTS UNDERFLOOR E DUCTS OVERHEAD C COMBUSTION AIR H FURNACE A FIRE DAMPER C A L U Z S O D D D D D D D D D D D D D D D D D D					100 A			
M DUCTS UNDERFLOOR E DUCTS OVERHEAD C COMBUSTION AIR H FURNACE FIRE DAMPER C A L C C C C C C C C C C C C C C C C C C C					100 A			1017 sh
M DUCTS UNDERFLOOR E DUCTS OVERHEAD C COMBUSTION AIR H FURNACE FIRE DAMPER C A L U Z S O D N E G N M					100 A		mosten	
M DUCTS UNDERFLOOR E DUCTS OVERHEAD C COMBUSTION AIR H FURNACE A FIRE DAMPER C A L U Z S C D N I E G N O G L					100 A		7 1 1 1 1 1 1 1 1 1 1 1 1 1 1 1 1 1 1 1	1017 sh
M DUCTS UNDERFLOOR E DUCTS OVERHEAD C COMBUSTION AIR H FURNACE FIRE DAMPER C A L H O U Z S O D N I E G N M G C L					Part of the second seco		mosten	1017 sh
M DUCTS UNDERFLOOR E DUCTS OVERHEAD C COMBUSTION AIR H FURNACE FIRE DAMPER C A L U Z S O D N L G N M G C L T T				THE SERVICE	The second secon		rm-7ken	1017 st
M DUCTS UNDERFLOOR E DUCTS OVERHEAD C COMBUSTION AIR H FURNACE FIRE DAMPER C A L U U U U U U U U U U U U U U U U U U					Part of the second seco	REF	15 V	10197 et/

KING COUNTY

BUILDING DIVISION

FIRE DAMAGE REPORT

LOCATION 2811 E. Some Pkay SE

DATE 10-16-74

PERMIT NO. 5045

DESCRIPTION	0.к	REPLACE	PERMIT NO. 50
· Foundation	QK.		REMARKS
. Post & Beams	O.K.		
· Floor Joists	OK		
Ceiling Joists	OR	Fine	20
Exterior Walls and Windows	OK	No. of the last	Bedroom #
Interior Walls	OK	Replace !	Jedrom #
Rafters	OR	00	and Bedroomsof
Trusses	-		1 sedroum"
Roof Covering	ok	Rettace !	Que Betroom#1
Chimney & Furnace		Realiza	R. D. J. H.
Pireplace	ok	,,-,,	Brace Board Heaters in Bedra
Electrical	1	15	Smoke damage
Plumbing		1	o meet Cale Bel.
Porches & Petached Garage			o meet Cale
age			

ESTIMATE OF DAMAGE 14.000 ESTIMATE OF PERCENT OF DAMAGE 40% GENERAL COMMENTS: Structural darrage to Be House almost Complety lines with

O.R. to issue Builling Perm

F-140

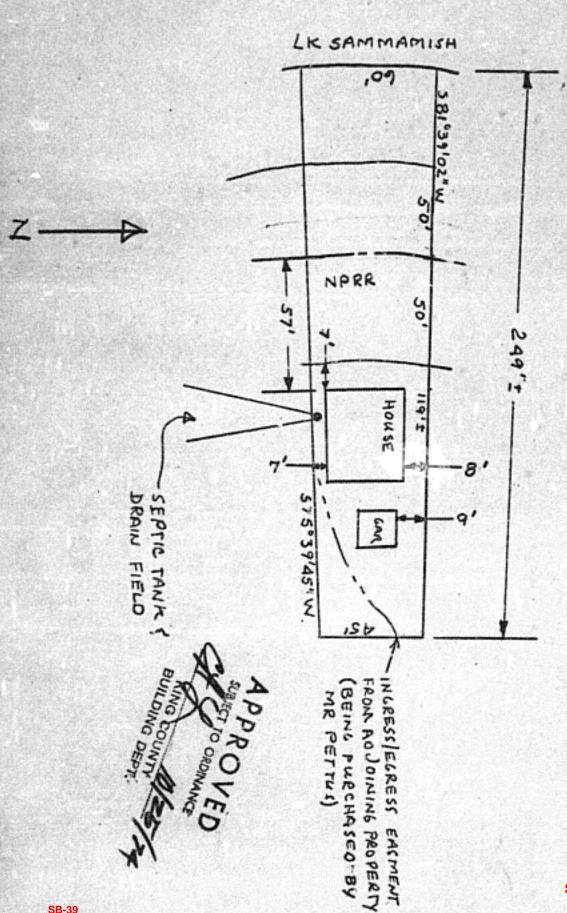


Exhibit 29 SSDP2016-00415 002420

KING COUNTY, WASHINGTON . Department of W 217 King Co



DIMETER HAME MENNETH IN ARASIN DISCS S.E. 2877ST. ASSAUL 98027 787987888 DISCS 23.217791 M.E. REDUND 9027 78798788 DISCS 23.217791 M.E. REDUND 9027 7879878989999999999999999999999999999					Seattle,	Washington	98104
MEMILETH IN ARASSIN DISCS S.E. 2875 S. DORAN DISCS SEC. 2875 S. DORAN D	DWINES'S MANS						
AGENTA NAME D.S.C. 231-21/N P.I. N.E. 241-21/N P.I. N.E. 241-2			STEERT		CITY	219	PHONE
DS.C. 231-21 M.N.E. 231-21 M.N.E. 24 6 — AUGUST 8, 1966 ACEMAR NO. 250-1799 WILLIES DOUGH J. D. SENAR DISPOSAL W.D. 82 SENAR DISPOSAL SERVIC TAMAS SIGNATURE I CENTRY THAT THE INFORMATION PURPLE BELOW THIS LINE SET 17 973 SIGNATURE INCOMEDOE.) SET 17 973 SIGNATURE SOURCE SET 17 973 SIGNATURE INCOMEDOE.) SOUR 14 SOUR 14 SOUNT WRITE BELOW THIS LINE SOUR 14 SOURCE APPROVED RELATED FILE CONCURRENCE DATE PUBLIC Works DATE PUBLIC Works	AGENIVETH	W ARASIN		E. 28745T.	LOGICAL	98027	392-5020
TWO IN INTEREST OF INTEREST.					CA CONTRACTOR	ZIP	MON
SIGNATURE 1 24 6 — AUGUST 18 NOTES 1988 1988 1988 1988 1988 1988 1988 198	1/4 . 14 . 15				REDWOND	98052	399-1798
SERVICE TAMAS SERVICE TAMAS SIGNATURE (I CERTIFY THAT THE INFORMATION PURHISHED BY ARE IS TURE AND CORRECT TO THE SELECT TO THE SET OF ANY ENOUNEDGE.) SET OF ANY ENOUNEDGE.) SET 17 973 SUB. DIVISION RELATED FILE ACTION INITIALS DATE ACTION INITIALS DATE APPROVED LAND USE MANAGEMENT INAL ACTION INITIALS DATE Public Works Public Works Health Deportment 12-13-73	(SH OF NE)	- -	100 00 00 00 00 00 00 00 00 00 00 00 00	AUGUST S	LUTS		PROL OF LOSS
DO NOT WRITE BELOW THIS LINE SET OF MY ENDINATIONS SET OF MY ENDINEDGE.] SET OF MY ENDINEDGE.] SET OF MY ENDINEDGE.] SET OF MY ENDINEDGE.] SET OF MY ENDINEDGE.] SET OF MY ENDINEDGE.] SET OF MY ENDINEDGE.] SET OF MY ENDINEDGE.] SET OF MY STORE SET OF ST			41			= 0.7	3
RELIMINARY ACTION INITIALS DATE ACTION INITIALS DATE APPROVED LAND USE MANAGEMEN CONCURRENCE DATE Public Works PARTITIONS OF FINAL APPROVAL / REASONS FOR DISAPPROVAL PARTITION INITIALS DATE Public Works Health Department 12-13-73	W.D. 82	SEPTIC 1	MANAGE I LAMBORED E	T ME IS TRUE AND CO	PARECT TO THE	mmeth	w. Ares
RELIMINARY ACTION INITIALS DATE ACTION INITIALS DATE APPROVED LAND USE MANAGEMEN LAND USE MANAGEMEN CONCURRENCE DATE Public Works PARTITIONS OF FINAL APPROVAL / REASONS FOR DISAPPROVAL PROCESS OF TOTAL APPROVAL / REASONS FOR DISAPPROVAL Health Department 12-13-73	DO NOT WRITE BE	LOW THIS LINE					
ACTION INITIALS DATE APPROVED RELIMINARY Approval ACTION INITIALS DATE PRELIMINARY Approval ACTION INITIALS DATE PRODUCTIONS OF FINAL APPROVAL / REASONS FOR DISAPPROVAL Health Department 12-13-73			fenous esta				
ACTION INITIALS DATE APPROVED RELIMINARY Approval ACTION INITIALS DATE APPROVED INAL 14 PAGE APPROVED LAND USE MANAGEMEN CONCURRENCE DATE Public Works PAGE APPROVAL / REASONS FOR DISAPPROVAL Health Department 12-13-73	81119	Tool			(3)		
SUB DIVISION RELIMINARY ACTION INITIALS DATE PRELIMINARY APPROVED LAND USE MANAGEMEN CONCURRENCE DATE Public Works PROMOTIONS OF FINAL APPROVAL / REASONS FOR DISAPPROVAL PROMOTIONS OF FINAL APPROVAL / REASONS FOR DISAPPROVAL PROMOTIONS OF FINAL APPROVAL / REASONS FOR DISAPPROVAL RELIMING PARTICIPATION RELIMI	MY Dr. 1	13	Commence of the commence of th	70-	1 0		
RELIMINARY Approval AY 925-23 CONCURRENCE DATE Public Works ONIONTIONS OF FINAL APPROVAL / REASONS FOR DISAPPROVAL PERMING DIVISION PROVAL / REASONS FOR DISAPPROVAL PERMING COUNTY RELIMING DIVISION PROVAL / REASONS FOR DISAPPROVAL PROVIDED TO THE PROVED PROVED ACTION INITIALS DATE Public Works Public Works Public Works				14			C
ACTION INITIALS DATE APPROVED RELIMINARY Approval My 925-23 LAND USE MANAGEMEN INAL MY 13-24 CONCURRENCE DATE Public Works CONCURRENCE Public Works Public Works Health Department 12-13-73	SUB - DIVIS	973 [2]	Control of the Contro	-1		74.55	1 23
ACTION INITIALS DATE APPROVED RELIMINARY Approval My 925-23 LAND USE MANAGEMEN INAL MY 13-24 CONCURRENCE DATE Public Works CONCURRENCE Public Works Public Works Health Department 12-13-73	NING COUN	IN E	PS	9600			200
PRELIMINARY Approval AS 925-23 CONCURRENCE DATE Public Works ONIONTIONS OF FINAL APPROVAL / REASONS FOR DISAPPROVAL Health Department 12-13-73	(STORY	2011	RELATED PIL		100		00
PRELIMINARY Approval My 925-23 CONCURRENCE DATE Public Works	TIE!	2					
PRELIMINARY Approval AS 925-23 CONCURRENCE DATE Public Works ONIONTIONS OF FINAL APPROVAL / REASONS FOR DISAPPROVAL Health Department 12-13-73							
PRELIMINARY Approval ASONS FOR DISAPPROVAL Health Department 12-13-73		ACTION	INITIALS	DATE	ADDDO	/ED	
INAL APPROVAL / REASONS FOR DISAPPROVAL Health Department 12-13-73			HALIMES	DATE	109	FU.	
INAL J.	RELIMINARY	Approva	1 44	9-25-27	1 de	eave	7
Public Works Public Works Proportion of FINAL APPROVAL / REASONS FOR DISAPPROVAL Health Department 12-13-73	INAL	Aprila	er		CONCUPPENC		
ONDITIONS OF FINAL APPROVAL / REASONS FOR DISAPPROVAL Health Department 12-13-73		***	2007	1-3-24	CONCORRENC	•	DATE
					Public Works		
	ONDITIONS OF F	INAL APPROVAL /	REASONS FOR DISAR	PPOWA	Health Departs	ment	12 /2-22
			and the following	PAUVAL			12-13/3
	. Consi	+ Zase	ment	6 x	- 1.		
Const Easement & K. A.	d	./ /	Dr 01	6 111	2 00	1114	
Const Easement to King Co Min	Dan	daids.	90	2.	Existin	9 46.	1525-
Standards. OK Ho 2 Existing Houses-	Keco	rd Es	esemoni	- wit	6 14.		en.
Standards. OK Ald 2 Existing Houses- Record Excement with A per	294.				1 /70	14 7,9	Mce
Standards. OK Ho 2 Existing Houses- Record Essement with Maintaince	VIE	= 1429	<i>r</i>				
Const Easement to King Co Min Standards. OK Ald 2 Existing Houses- Record Lesemont with Maintaince agreement							
Const Easement to King Co Min Standards. OK Ald 2 Existing Houses- Record Lesement with Maintaince agreement							
Const Easement to King Co Min Standards. OK AX 2 Existing Houses- Record Easement with Main famice agreement							
Const Easement to King Co Min Standards. OK Ald 2 Existing Houses- Record Easement with Maintaince agreement	35 Z - 7 Z - 1						

SSDP2016-00415 002421

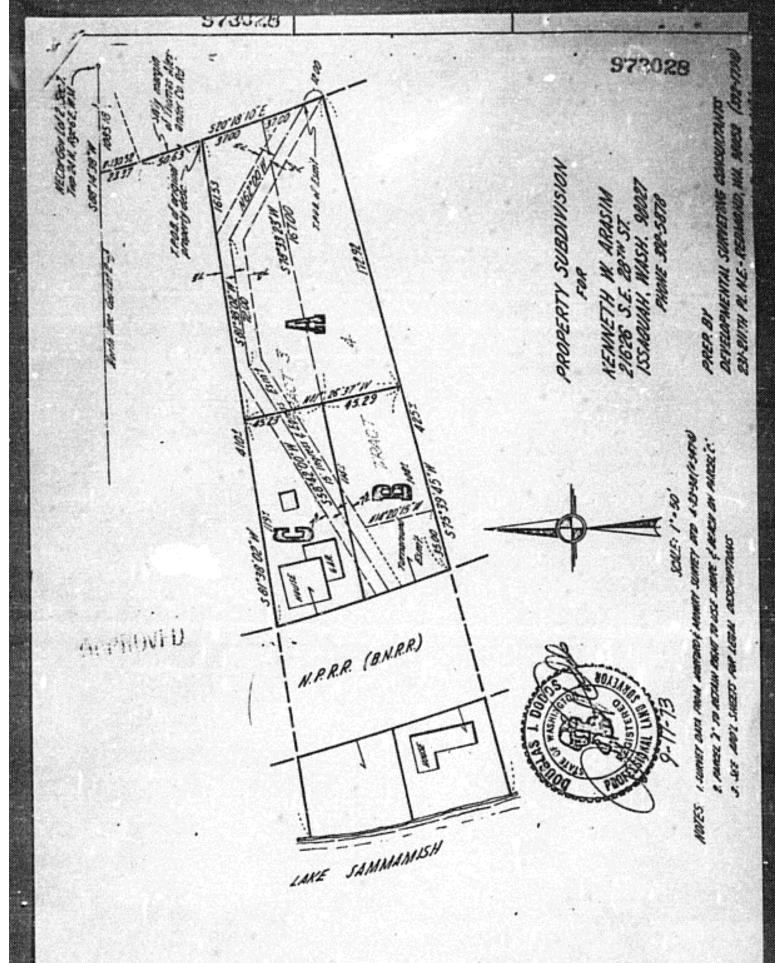


Exhibit 29 SSDP2016-00415

KING COUNTY DEPAR	UMENT OF	DOLLAR	CONTRACTOR OF THE PARTY OF THE	WIT - EX	PIRES ONE V	MAR EDWA
JOS NUMBER SEATTLE, WASH	INGTON BRIDE	"n	DATE	PERMIT HE	800	
HISPECTOR!	44-4141	X	2/18/10 15	241	005	12.00
2-18-70 550-E	-12	2	1 5	04/	29	6.00
Grasim X. M	281	1/- "	1	THE REAL PROPERTY.	100000	
Belie Const. Co	-12/	2	man!	de	S.C. E	X 258
Jane and her in	00/	1 1 1	cloe -	feetl	e MA	2-21
Leneure of Marie and the	V. #	da	1-01- 54	59		PHON
200 To	17-29	33	26 & add	ition	als.	Laster
IST FLOOR SHO FLOOR BASEMENT	GARAGE/CA	APORTO	108		1.60	1
ADDRESS OF PROPERTY	2811-	6	AREA COVERED PATHS	TOTAL AREA	BATEFOR	O PERMIT P
LEGAL DESCRIPTION.	31 7	١. ١	Sammani	sh)	Kel S	.C.
Lake	30 1	1	10145 1	THI	TAKE	
Max		my	namish)	hate	r front	the The
FRAMING INSPECTION WILL NO	XOZ	0		400	OT	7-6
FRAMING INSPECTION WILL NOT	N S P	INTIL F	URNACE INSTALLAT	ON HAS	BEEN APPRO	OVED
SET BACK OK FROM PROPERTY LINES CLAIMED BY OWNER. 2. OK TO POUR P OR-LOCATION PIER BLOCKS	AND SIZE OF		A TO ENCLOSE	or realization		
0/		М	184	WALLEGARD.	8	TO OCCUPY
			3/1	X		/
			The second secon			-
					\sim	2. dr
					6	ZXXX
					6	LA.
					l Ki	3/2
		T	PR	OGRESS		ENMOR
	0	T:	2 Proceedings of the Control of the	OGRESS (3/2
LICATION TO U.S.	D	Ţ.	2 Proceedings of the Control of the		HART	3/2
UCATION TO U.S.	0	Ė	2 Proceedings of the Control of the		HART	3/2
LICATION TO U.S.	0		2 Proceedings of the Control of the		HART	3/2
JESTION TO U.S.		:			HART	3/2
JESTION TO U.S.	TYPE	A P P GROUP GCCUP			HART	3/2
JESTION TO U.S.	l type			COST PER	ESTINATED VALUATION	ENMOR
ICATION TO U.S.	TYPE	OCCUP	250	COST PER	CHART P	ENMOR
ICATION TO U.S.	TYPE	I	250 (Ronewal	COST PER 100 SQ FEST 1.40	ESTIMATED VALUATION 3/25 Resmut	S,oo
JESTION TO U.S.	TYPE CONST.	OCCUP	250 (Ronewal 426	1.40 ald	ESTINATED VALUATION	ENMOR
UCATION TO U.S.	TYPE CONST.	I	250 (Ronewal	COST PER 100 100 100 100 100 100 100 100 100 10	ESTIMATED VALUATION 3/25 Permit 3,000	S,oo
JESTION TO U.S.	TYPE CONST.	I	250 (Ronewal 426	COST PER 100 100 100 100 100 100 100 100 100 10	ESTIMATED VALUATION 3/25 Resmut	S,oo
edyet to fall appection mit \$24.5326	TYPE CONST.	I	250 (Renewal 426 (2NO FLRADE	COST PER 100 100 100 100 100 100 100 100 100 10	ESTIMATED VALUATION 3/25 Permit 3,000	5,00 12,00
with 245326	TYPE CONST. YN BUILDIN PLAN CH	I I I I I I I I I I I I I I I I I I I	LEAN FLRADE	COST PER 100 100 100 100 100 100 100 100 100 10	ESTIMATED VALUATION 3/25 Permit 3,000	5.00- 12.00-
contractor registration	BUIL DIN PLAN CH	I I G PERMI	LEAN FLRADE	COST PER 100 100 100 100 100 100 100 100 100 10	ESTIMATED VALUATION 3/25 Permit 3,000	5,00 12,00 6,00
chyot to fall appetion mit \$245326 Old. \$5800.) CONTRACTOR REGISTRATION CERTIFIED REGISTERED	TYPE CONST. YN BUILDIN PLAN CH	I I G PERMI	LEAN FLRADE	COST PER 100 100 100 100 100 100 100 100 100 10	ESTIMATED VALUATION 3/25 Permit 3,000	5.00- 12.00-
chyot to fall supertion mit \$24.5326 CONTRACTOR REGISTRATION CERTIFIED REGISTERED CERTIFIED EXEMPT CANAL	BUILDIN PLAN CH	I I I I I I I I I I I I I I I I I I I	250 (Ranewal) 426 (2ND FLRADE	cost per su roser / 400 alul	# P P P P P P P P P P P P P P P P P P P	5,00 12,00 6,00
chyot to fall supertion mit \$24.5326 CONTRACTOR REGISTRATION CERTIFIED REGISTERED CERTIFIED EXEMPT CANAL	BUILDIN PLAN CH	I I I I I I I I I I I I I I I I I I I	250 (Ronewal 426 (2NO FLRADE	COST PER 100 100 100 100 100 100 100 100 100 10	ESTIMATED VALUATION 3/25 Permut 3,000	5,00 12,00 6,00
CONTRACTOR REGISTRATION CERTIFIED REGISTERED CERTIFIED EXEMPT CANAL THE APPLICABLE KING COUNTY REQUIREMENTS	BUIL DIN PLAN CH DEPOSIT TOTAL P	I I I I I I I I I I I I I I I I I I I	250 (Ranewal) 426 (2ND FLRADE	COST PER 100 100 100 100 100 100 100 100 100 10	ESTIMATED VALUATION 3/25 Permut 3,006 6,125 OF BUILDING	5,00 12,00 17,00 6,00 None 23.00
wheat to fall supertion mit \$245326 Old. to rea.	BUIL DIN PLAN CH DEPOSIT TOTAL P	I I I I I I I I I I I I I I I I I I I	250 (Ronewal 426 (2NO FLRADE	COST PER 100 100 100 100 100 100 100 100 100 10	ESTIMATED VALUATION 3/25 Permut 3,006 6,125 OF BUILDING	17.00 12.00 17.00 6.00 NONE 23.00

OFFICE CO

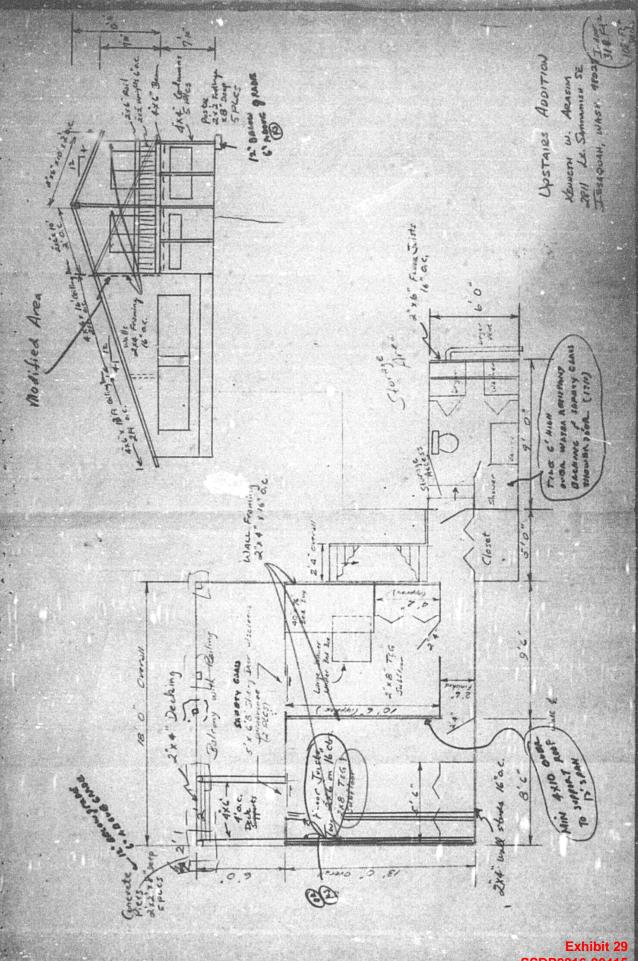


Exhibit 29 SSDP2016-00415 002424

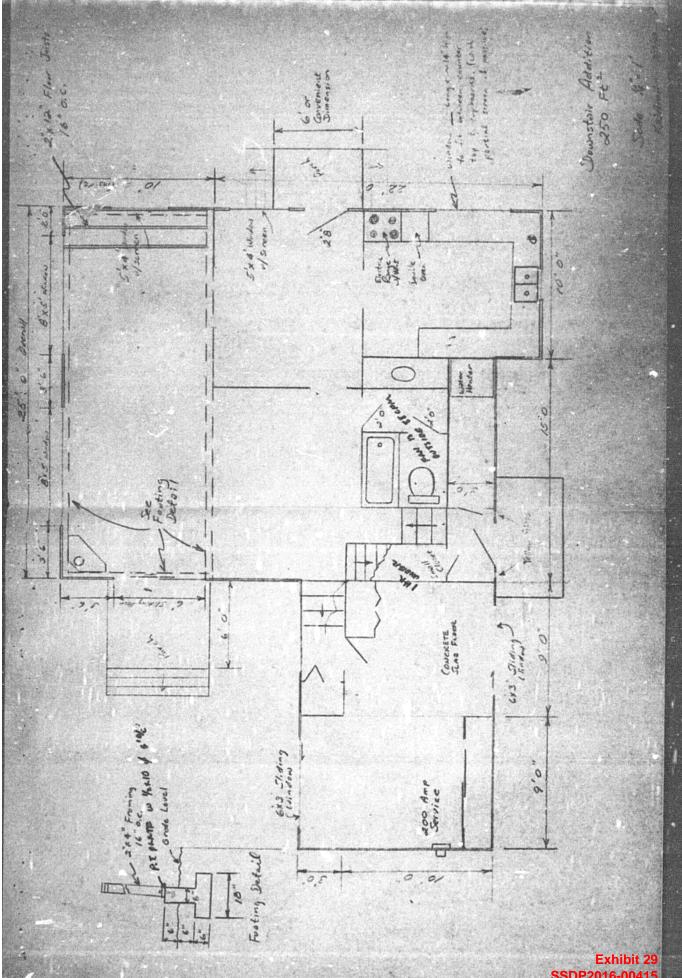



Exhibit 29 SSDP2016-00415 002425

KING COUNTY DEPARTME	CORP. IN COMMERCIAL SERVICE AND ADDRESS.	ding ,	BUILDING PERM	IT - EMPIR		FROM DAT
AGE NUMBER PHONE 344-41	ON 88104 J		867-31-89 g	PERMIT NO.	A == 18	/er e
10/31/69 550-E	12 3	24	5	- K-	8.4	
Bel Sont. Co.	2310-4	10	em kd	1.0.	MA2-	2-5/7/
Same as Contro.	#22	3-0	1-5459	344	.,,,	PHONE
ZIA	ES.			76	Ø 1.40	. 1000
ADDRESS OF PROPERTY 2811- C	Janes San	nma		d Total	AATE/100 (II)	PERMIT PER
LEGAL DESCRIPTION	2	P		On	- 1	
- Open	ee So	73	manis)	VIA	terfron	the the
FRAMING INSPECTION WILL NOT BE		POR	IACE INSTALLAT	ION HAS'E	BEEN APPROV	/ED
1. SET BACK OR FROM PROPERTY LIMITS OR-LOCATION AND S PIER SLOCKS APPEL	MET OF METERS	3. OK TO FRAMIS	ENCLOSE CO		S. STREET COMPT ON TO	CTURE PLETE AND 9 OCCUPY.
8/1/3			~	7		
			Penned	2-/1	P-70	
			Permet "			
PPLICATION TO H.D. RETURNED		-	PI	ROGRESS C	HART	
		P	Ų	CK O	XX	
Ch. ++100		GROUP		COST PER	ESTIMATED	
Impectoni	HW	(264	1.40	3125	- coo
NO CORRECTIONS NOTED					- 'T-	3-
TAMBELIONS HOTEL			- 50°			
	1				NASS .	
CONTRACTOR REGISTRATION	BUIL DING P	ERMIT	FEE			500
CERTIFIED REGISTERED 2007	PLAN CHECK	K FEE				2.50
CERTIFIED EXEMPT	TOTAL FEES	s			-	2.50
ERTIFY THAT THE INFORMATION FURNISHED BY ME IS THUE OF THAT THE APPLICABLE KING COUNTY REQUIREMENTS REA/AGENT Belco. Coust Co	WILL BE MET.	Petromanuo			 Contraction of the contraction of the	





King County Department of Development and Environmental Services 900 Oakesdale Avenue Southwest Renton, WA 98055

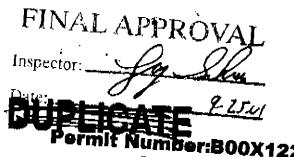
Phone: (206) 296-6696 Fax: (206) 296-6698

Microfilm Data Input Form

Permit #:	B00X1224
Address:	2811 EAST LAKE SAMMAMISH PKWY SE
Description:	EXTENSION OF B99X3336
Plan:	YES NO
Date Finaled:	9/25/01



Department of Development and Environmental Services 900 Oakosdale Avenue Southwest Renton, Washington 98055-1219



Date !saued:08/29/2000 Expiration Date: 08/13/2001 Permit Status: ISSUED

Permit Extension

Permit Type:EXTENSN, BUILDING

Title: EXTN OF B99X3336

Description: RESIDENTIAL ADDITION/ALTERATION

Location:City of Sammamish List of Parcels:408510-0016

Site Address: 2811 EAST LAKE SAMMAMISH PKY SE SM

Applicant:KURUGUNTI, ASHOK

Contact the inspections Section at 206-296-6615 to schedule the inspection.

- 1. This extension does not replace the original permit -- it does extend the life of the original permit to the new expiration date. This extension must be posted on the job site with the original permit in a visible and readily accessible location.
- This permit is subject to all corrections indicated on the associated 2.
- Work may proceed only at the direction of the field inspector. Please 3. call the inspector at 206-296-6630 between 7:30 and 8:30 a.m. Monday through Friday.

date printed 08-29-2000

op_exten



King County Department of Development and Environmental Services 900 Oakosdale Ave SW Renton, Washington 98055-1219 Tuesday, August 29, 2000


SUMMARY OF CHARGES AND PAYMENTS

St	MIMILIAN	_		
Activity Mumber.	500X1224	15 h h	KURUGUNTI, ASHOK 28112 E. LK SAMMAMISH PKWY ISBAQUAH, WA 98029	SE
Project Number: Permit Type:	EXTENSI		425.392.3876	!
<u> </u>		_		

CHARGES	Check #	Checklogid Payes	Amount Date Entered \$275.00
Description Bldg lispection/No Hrly Counter Service Fees	 		============= <u>\$368.50</u>
รับิทิวิชิโลโ			\$368.50

BALANCE:

Fees shown are an estimate based on information available at application. It is not possible to completely estimate bourly fees, specis fees, per-occurrence fees, or fees collected for other agencies. These additional fees will be able and of the rate in offset of the discount fees will be charged at the rate in effect at the time work is performed and may be billed monthly. At the time the permit is approved you will be nutified of any fees due. As additional fees are incurred a billing will be generated. Exhibit 29





King County

Department of Development and Environmental Services 900 Oakesdale Avenue Southwest Renton, Washington 98055-1219 Inspector:

Sq. Shu

Date:

9-25-21

Permit Number:B99X3336

Date Issued:12/17/1999 Expiration Date: 08/13/2000 Permit Status:ISSUED

Permit Extension

Permit Type:EXTENSN, BUILDING

Titie: EXTN OF B98A1334

Description: RESI ADDN/ALTERATION

Location:

List of Parcels:406510-0016

Site Address: 2811 EAST LAKE SAMMAMISH PKY SE KC

Valuation:\$0.00

Applicant:KURUGUNTI, ASHOK

Contact the Inspections Section at 206-296-6635 to schedule the Inspection.

1. This extension does not replace the original permit — it does extend the life of the original permit to the new expiration date. This extension must be posted on the job site with the original permit in a visible and readily accessible location. All inspections will be signed or corrections noted on the original permit inspection card.

2. This permit is subject to all corrections indicated on the associated

plans and conditions.

3. Work may proceed only at the direction of the field inspector. Please call the inspector at 206-296-6630 between 7:30 and 8:30 a.m. Monday through Friday.

date printed 12-17-1999



Kirts County...
Department of Development and Environmental Services
900 Oakesdale Avanue S.W.
Renton, Washington 98055-1219

B99x 3336

FINAL APPROVAL

April (ty Mo: 898A1334 Project No : 49417895

Page : 1 of 1

Barnet Ma

, 00

N C002433

mago Oale isoned: USV1.

-to: 0/9

Inspector:

199060

CONSTRUCT

Parmit Type : RESIDENTIAL ADDITION/AUTERATIN Type Code: ADDITION
fills : LOT 2 LK SAMM WIR FRA! TRS Valuation: 14,294
Description : RESIDENTIAL ADDITION (NO CHANCE TO FTRT Valid, by: 3STR

Coordination: Residential addition the Camade to Field (valid, by: date)

Lecation : 2811 E LAKE SAMMAMISH PKWY SE

Parcol : 406900 0016 STR: SE,ME,87-24-86 Slock:

Let : I Flat: LAXE SOMMONISH WATER FRONT TRACTS UNROC

Spplicant : RHOOFS ARCHITECT Phone: 096-953-1252

Appliaddress: 42:6 SW JUNEAU

• SEATILE WG 95136

ATTLE MA 90130 KUNUAUNT/

Fuo description		Specifoit	Fixt fee	
/ page 1 * • 10 cm			<u>.</u>	
Total Sq. Ft. of House or Addition?	244		12321.00	
Total Sq. Et. of Carport or Docks >	14 5		1883.30	
Total Permit "Vulcution" is:			14294.88	
Base fee for Addition/Alteration)			125,00	
Oddition Plan Ch. (Fater Sq.Fest)>	244		78. 9 %	
Warage, Deck, ato. (Enter Sq. Feet))	2715		35,91	
Addition/Alteration Parent? (YVN)>			76. 9 7	Y
Carage, Deck, etc.? (Y/M)>			79.91	Y
State Building Code (YV10)			4.90	Υ
SA Basic Kev wo/sita visit (Y/N)>				М
SA Sesio Few white vigit (Y/N)>			512.00	Υ
අතම විසායන සිදුලෙස්වෙන් අතම අතම මෙමම .	ermo Co	Nobted & C	redite	96 W X

Total Fass: **867.16** Tutul Muyments: 867.16 Balance Duc: .88

Total Crodity:

(Fee detail may continue on next page)

Amount posted there date: 08/13/98 the State of the State of Section 1995.

B9643841 ACCESSRY JOINTS USE DOCK

. 33


- This permit must be posted on the job mate at all times in a visible and readily seversible location.
- This permit is subject to all corrections indicated on the assaciated plans and attached conditions.
- 3. Mark may proceed only at the direction of the field inspector Exhibit 29 request an inspection of work completed, well 276-8435. SSDP2016-00415

8

SB-39

Odjustmants:

Corrections - Occupancy Inspection





King County Department of Development and Environmental Services

Building inspections 900 Oakesdale Avs. SW Renton, WA 98055-1219 (208)296-5630

<u>:</u>	No access for requested inspection (UBC 108, 109).
C	No occupancy is allowed until approved (UBC 108, 109).
נז	No building permit/approved plans on site (UBC 108).
IJ	Post site address on structure (Must be clearly visible, UBC 502).
·	Complete final grading (UBC 108.5.8).
. . 1	All materials exposed to weather must be pressure treated or wood of natural resistance to decay (UBC 2306).
Ü	Handrall required on stairs with 4 or more risers (UBC 509 – 1003.3.3.6).
u	Guardrail required on surfaces over 30" high (UBC 509 – 1003.3.3.6).
0	Seal all penetrations in one hour separation of garage (UBC 302.4). Specifically,
С	Complete one hour separation in garage (UBC 302.4). Specifically,
b	Door from garage is part of one hour separation; install/adjust self closer (UBC 302.4). Door to rear an an analysis but water tank to wall (UMC 308.1).
	Secure hot water tank to wall (UMC 308.1).
Г	Glazing within tub enclosure must be safety glazed (UBC 2408). トラック・ナーション・イン・ナーション・イン・ナーション・イン・ナーション・イン・ナーション・イン・ナーション・イン・ナー・ナー・イン・ナー・ナー・イン・ナー・ナー・イン・ナー・ナー・イン・ナー・ナー・イン・ナー・ナー・オー・オー・オー・オー・オー・オー・オー・オー・オー・オー・オー・オー・オー
D	Glazing within 24" of a door must be safety glazed (UBC 2408.1 – 2408.8).
<i>[</i> 1	Woodstove must be installed per mfg. specs (UMC 303.1).
П	Secure hot water tank to wall (UMC 308.1). Glazing within tub enclosure must be safety glazed (UBC 2408). Glazing within 24" of a door must be safety glazed (UBC 2408.1 – 2408.6). Woodstove must be installed per mfg. specs (UMC 303.1). Duct dryer to outdaide using amooth wall metal pipes (no screwe), (UMC 504.3 – 604.3.1).
, ن	Instell combustion/smoke detector (UBC 310.9.1 – 310.9.2).
П	install flamespread 25 material over exposed insulation (UBC 707.3).
ם	Remove standing water/debrts from crawl space (UBC 2317.1 and 3302).
Ü	Inadequate crawl space/attic ventilation – min. 1 square foot per 150 square feet area (UBC 2306.7, 1505.1-1505.3).
	Landing required at all exterior doors.
Ţ	1" clearance required at b-vent per mfg. Listing.
i.	Protect appliance from damage (UMC 304.9).
c	Other Specifically,
-	
-	
_	
,	Failure to complete the above corrections before recalling may result in a reinspection fee. If you have any questions or you wish to leave a message, call (208)298-6530 during the hours of \$30 to 8:30 A.M. SSDP2016-00415 SB-39
F	SB-39 Revised 07/22/98 King County Building Inspector

Codes: AP = Approved PA = Partal Approved CN = Correction Notice NR = Not Ready NR = No Access/Not Home SO = Status Oriy LN = See Log Notes	O SW COMMENTS		
./ àucts/conditioning/hocds)	WS FF ME IV FD RE CE ME Contra contra to the man and		
	8/26/67 FO DR FR EN FI 11.1.99 FO DR FR EN FI 11.1.99 FO FO FR EN FI 11.1.99 FO FR EN FR EN FI 11.1.99 FO FR EN FR EN FI 11.1.99 FO FR EN	2. C.	
iegeries: = Setbacks = Boundahon (includes Mobile Home) = Braingae/Erosion Controls = Framing = Energy (Insulation Compliance) = Final (includes Nobile Home) S = Woodstove	Inspector (1. d) wight (1. d) wigh	HARIA 9.	Exhibit 29 SSDP2016-00415 002435

	4
King County Department of Development	PERMIT #: 6984334 TYPE CONST. OCC.
and Environmental Services 900 Oakesdale Avenue SW	ADDRESS: 2811 6 LK 3Am DKny SE
Renton, WA 98055-1219	PROJECT NAME:
(206) 296-6630	DATE OF REQUEST: DATE OF INSP. 140/1/99
TYPE OF INSPECTION: FT. WAL	· ·
CONTACT NAME:	PHONE #:
COMMENTS:	
A L. IA	
PPROVALS:	CORRECTIONS: Seach Bode
) Bedrooms Reavise Emake	- DESCRIPTIONS and DIE WINDOW MUST
Meet egress Ro Dunome	wtr
SEB items # 53	4.83 on chacklist
I unhated sunem must	be Finished per plan or delete
the Sun Pm and Conger	
	yighy area
	hoven a change to the permit is
Possinod for County re	scends.
<u> </u>	
	
	Pocall when complete
TES:	Jim & Intelegral
<u></u>	
	
· · · · · ·	V
-··· ·	
	, , , , , , , , , , , , , , , , , , ,

Mev. 348239

Exhibit 29 SSDP2016-00415

002436

DATE:	Aus	3 J. L	11/1998
	- 1	.:	<u> </u>

AFFIDAVIT REGARDING CONTRACTOR REGISTRATION

deposes and says:	, having been duly sworn on eath,
1. (Helishe is the owner or e levelly described as: Lake Samma less 167ft, as measured alo Less ERROW Tow UND 1/2 in on Lot LN - common to train	namish waterfant trad unvectorded on and perpendicular S/N of SD. tenest in Boot Duck Lountailed at 344
and located at the approximate stres	Parkup SE Israc val
	Parkwa SE ISTAGUAL
2. That he/she is an applicant above location. 3. That he/she is aware that requires all persons doing any work.	nt for a King County building permit at the state Contractors Registration Act as contractors to obtain a certificate of ate Department of Labor and Industries.
! 4. That (he/she is aware the contractor without a cartificate of requirement is a criminal misdemeen	hat it is unlawful to do any work as a racistration and that a violation of this or.
5. That all construction wor permit for the property described about the property.	k done pursuant to the proposed building ove will be done by the owner or owners
6. That the proposed constinuention or for the purpose of selling	
- Color May	by and
SUBSCRIBED and SWORN to before	me this Lith day of

Sinda S. Centon

NOTARY PUBLIC in and for the State of Washington, residing at

58-00-72,red

Sensitive Areasinouse:

King County
Dept. of Devolopment and
Environmental Services
Land Use Services Division
900 Oakesdale Avenue Southwest
Renton, WA 98055-1219

For Permit Number: 398A1334

For Parcel Number: 4065100016, more fully described as (street address)

This property contains sensitive areas and/or sensitive area buffers, as defined by the King County Sensitive Areas Ordinance, KCC 21A.24. The provisions of the Sensitive Areas Ordinance apply to this property. Limitation may exist on actions in or affecting the sensitive areas or their buffers present on this property. For further information regarding such limitation, please contact the Land Use Services Division of King County or its successor agency. This notice shall run with the land and shall not be removed except upon specific written authorization recorded herein by King County.

I, (print) Ashok Kurua Wat i, hereby certify that I am the owner of the above-referenced property.

SUBSCRIBED AND SWORN TO before me this 4th day of August 1998

notary seal

Notary Public in and for the State of Washington, residing at

Artiacimicino

F36/SensAres.not/fuly 29, 1997/mh





King County
Department of Development
and Environmental Services
900 Oakerdale Avenue Southwest
Renton, WA 98065-1219



DDES Activity No. BOS A 1334

Date: 1/22/98

During review of this development proposal, it was determined that this property contains one or more of the following sensitive areas and buffers, which are identified and protected by the Sensitive Areas Code, KCC 21A.24:

Erosion Hazard
Selsmic Hazard
Landslide Hazard
Sleep Slope Hazard
Coal Mine Hazard

Class 1 Stream
Class 2 Salmonid Stream
Class 2 Perennial Stream
Class 1 Stream

Class 3 Stream
Flood Hazard

Class 1 Wetland
Class 2 Wetland
Class 3 Wetland
Wildlife Habitat Corridor

The Sensitive Areas Code requires a buffer of native vegetation around most of these sensitive areas. In order for a buffer to perform its functions, it must remain in an undisturbed condition as a "setback area" in which native plants are allowed to grow; no non-native species may be introduced into this area. However, certain agricultural uses and landscaping which existed in these areas prior to 1990 are allowed to continue. In addition, a 15-foot building setback is required beyond the buffer boundary.

This proposal appears to conform to the Sensitive Areas Code. The property owner is required by the Sensitive Areas Code to record a Notice on Title of the property before a permit may be issued. Please follow the instructions below to file a Notice on Title.

Examine the enclosed site plan which shows our determination of the approximate boundaries of the sensitive areas, the buffer(s), and the building set back line(s) (BSBL) for your property. If you agree with the boundaries as drawn, then please follow the remaining instructions. If you do not agree with the boundaries as drawn, then please submit a revised site plan to the Site Development Services Section for review. Please wait for our approval of the new site plan prior to carrying out the instructions below.

(B.) Complete and notarize the attached Sensitive Area Notice and Legal Description forms.

Record the Notice, Legal Description, and site plan at the King County Office of Records and Elections (located on the third of floor of the King County Administration Building, 500 Fourth Avenue, Seattle.

D. Be sure to get a copy of the recorded documents,

Ê.]

Keep one copy and return two copies of the recorded documents to the Residential/Commercial permitxhibit 29 counter at DDES before or when you pick up your building permit, or to the Site Developments Septiments Septiments, short plats, and clearing and grading permits.

002440

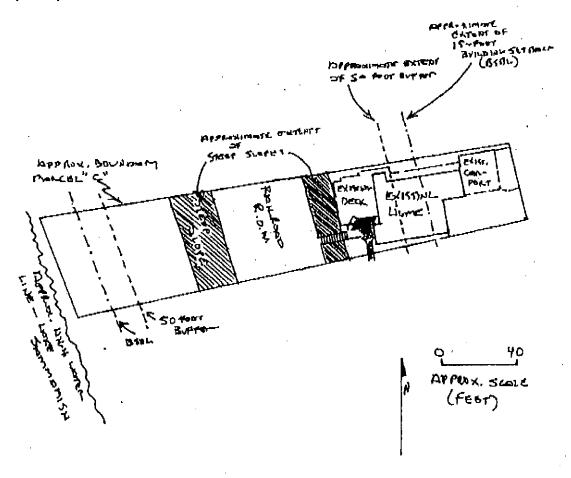
of the sensitive area(s) and butter(s) is/are not surveyed. All sensitive area(s) may be subject to further review upon any alteration of the site or its sensitive area(s) or buffer(s).

Signature Title

ENTINE PRINCEL IS ALLO WITHIN A דמרוו שואם באומם MAGE .

B98A1334

King County Activity Number





King County Department of Development and Environmental Services

900 Oukesdale Avenue Southwest Renton, Washington 98035-1219 Fax (206) 296-6729

Date:	6/20/98		
- <u>BROO</u> - <u>4715</u> - <u>Sen</u> l	Lea Arch SN JUTIEAU Ele , NA 981	36	
located at	2811 E /k	ormit <u>B98A1334</u> for <u>Pkwy SF</u> nal items must be received by this	additionhas been reviewed and approved. s department prior to issuance of your
TOTAL AM	MOUNT DUE FOR P	ERMIT ISSUANCE: \$	393 33
ltemization (of fees:		
\$ \$ \$	1,80.50 1,2,83	Remaining Application Revie Building Inspections Fees* School Mitigation Impact Fee Road Mitigation Impact Fees	-
items:		·	
[] Sewer av [] Water av [] Copy of r [] Copy of r [] Copy of r	ailability letter/certific recent sewer bill. recent water bill. recorded well covenan	cate from local sewer district, cate from local water district.	.
Two (2)	copies of recorded Not	tice on Title.	L.
]			
<u> </u>			
1			

NOTIFICATION OF PERMIT APPROVAL

Please make all checks payable to the King County Office of Finance. If your permit is not issued within sixty (60) days, your application expires and will be canceled in compliance with King County Ordinance 10608. Any requests for extension of this time should be directed in writing to Kenneth Dinsmore, Acting Supervisor, Permit Center. Mailing address: 900 Oakesdale Avenue Southwest, Renton, Washington, 98055-1219.



STRUCTURAL OBSERVATION and SPECIAL INSPECTIONS CHECKLIST

permit # PARA 1334

NOTE: .

SPECIAL INSPECTOR SHALL MEET THE REQUIREMENTS OF SECTION 1701 AND 1702 OF THE 1994 UNIFORM BUILDING CODE AND SHALL SUBMIT REPORTS TO THE ARCHITECT OR ENGINEER OF RECORD; WHO SHALL REVIEW, SIGN, AND SEAL ALL REPORTS AND SUBMIT THEM TO KING COUNTY D.D.E.S. TIROUGH THE KING COUNTY INSPECTOR FOR REVIEW AND RECORDING. SPECIAL INSPECTIONS DO NOT ELIMINATE THE NEED FOR REGULAR INSPECTIONS.

	SEE GEOTECHNICA	L REQUIREMENTS ATTA	ACHED	
	SEE KING COUNTY	ROCKERY SHEET ATTA	CHED	·
	. 🗀 🏗	design strength exceeds 200 soll bearing at the site is un EED 2 horizontal to 1 vertices.	ider 2000 PSF or ON ST	TRUCTURAL FILL or SLOPE:
		ESIGN STRENGTH EXCE INDER TESTS AND SLUM		DE (7) AND (28) DAY
		ENGTH PROPOSED:	, C1	1/4.bloom - 1
À -	PLACEMENT OF:	☐ Reinforcing steel	,Ä∏ Bolts	M Holdowns
		☐ Concrete placement :	and consolidation	
	•	☐ Soil backfill and com	npaction .	
/ 12/	ALL SITE WELDS B	Y "WABO" CERTIFIED W	ELDER UNDER SPEC	IAL INSPECTION
्रोडाः	CONNECTIONS:	Д. Bolts, Nuts, & Wash	ers 🛮 🗹 Strapping	3
		€ Connectors	🗹 Shear Na	ilin y .
	(BY ARCHITECT OR	ENGINEER OF RECORD	: Pan & Fr	1981-
		•		g, grout space and placement
			ction of grout, masonry, mait non-continuous ins	and steel when design stresses pection
		ng and testing of piles and cement of concrete and steel)		lace drilled piles or caissons:
	MISCELLANEOUS:			

#99# WASI	ATALE NOTEN	LNEKGI/ THER THA	ALUATIA ALUATEN	ION CODE	CANCE HE	AT	o⊐tatii¥P	MEOT
nolicant:	TIM RHODES RHODES HECK	1 /11/17		•			ate: 5/	01/98
							- /	_ (
b Type:]New XXX	Addition	XX R	emodel	F1) Yelda	nished S	q. Ft #Units	·
rel Type:	Ksingle Far KGas □ (oil (D Propan	е 📋	Wood	□ Coal		at Pum
						,	-	<u>.</u>
SEC CHAP.6	TABLE .6-2						+	CHAP.
•	Opt.1	Opt.2	Opt.3	Opt.4	Opt.5	Opt.6 □*	Opt.7	ı 4 <i>/</i> .5 □/⊡*
LAT SYSTEM	78%	78₺	88%	78%	748	78*	78%	
FUE ISPF	6.8	6.8	7.7	6.8	6.35	6.8	6.8	
AZING	•	· i			, .	•	1 1	
.00r %	10%	12%	21%	21%	21%	25%	30%	
Value	. 70	.65	.75	.65	.60	.50	45	
ORS -Value	0.40	0.40	0.40	0.40	0.40	0.40	0.40	
-Value	2.5	2.5	2.5	2.5	2 - 5	2.5	2.5	
ELLINGS	-	1					1.	
'attics	R-30	R-30	R-30	R-30	R-30	R-38	R-30	
ulted	R-30	R-30 .	R-30	R-30	R-30	R-30	R-30	ļ ,
BOVE GRADE	WALLS R-15	R-15	R-19	R-19	R-19	R-19	R-19	
ELOW GRADE		11 10	11 13	10 25	,		1, 1	
iterior	R-15	R-15	R-19	R-19	R-19	R-19	R-19	
cterior	R-10	R-10 .		R-10			. R-10	
LOORS	R-19 R-10	R-19 R-10	R-19 R-10	R-19 R-10	R-19 R-10	R-25 R-10	R-25 R-10	
glazing a	wing option reas of 25% g documentat	or less	; 0.40 m	ngs more ax. for (than 2 glazing a	stories: ireas of	0.45 r 30% or	nax. fo less.
DADITIONED	SQ.FT. 244.	🤣 X G:	LAZING %	70 -	79.21	SF ALI	LOWED G	LAZING
	YSTEM SIZE:	•	:			•		
☐ WALL H	**	COND.	SQ. FT.	X 24 = X 27 = E	XISTING T	O REPAR	Y STUH OUT	የ ₽ሀፕ
APOR RETARI	DERS:		1				,	
		. –						
FLOOR WALLS CEILINGS	X 4-mil Pol X 4-mil Pol X 4-mil Pol	rĀ 🗀 1	Face Stap	pled Back pled Back pled Back	(ed Batt s	; 🗆 PV	t. T&G I A - Pair A - Pair	nt
		. v	ENTILATI	ON SYSTE	м			
Thoose one	egrated Syst	iem w/f	regh air	introdu	ed into	TATILED-	air duc	t
	Le house exh						· ,	
	sh air port Le house exh				Min. =	nat 4 sq		
	inously ope		٠.				Exhibit 0P2016-004 0024	15
SB-39 Not	Applicable.	(For a	addition	s less th	an 500 s	q. Ft.)	JU2-T	\$715/58

(A)	IBI	U BUTZING	(D)	(E)	(F)	(G)	(H)_	(i)	[4]
FG.	мо́оя	WIN. SIZE	FRAME	AIR	GA5	Lo€	U-VAL.	AREA	UĄ
HEVIN	W. BEDRA	11/4 4.60		X		У	.14	115	.44
N	GE BENIN	11/14-6	11	X		Х	. 15	24 54	. 40
4	M. BATH	11) 3600	W	Y		X	.14	10.45	.4
		(,)	11						
-	,				1				, ,
			}	:	·				<u>.</u>
	<u> </u>							<u> </u>	
					,	· · · · · · · · · · · · · · · · · · ·		_	
						,		_	-
-	<u></u>	<u> </u>						 	
							•	 -	
•									
					,				··· -
. I	, <u></u>	-	•	- - -					
			- '						
			" "		-			 	
								 	<u> </u>
••••			·						_
GIAZ	ING IN EXTERIOR DO	OORS			· · · · · · · · ·				, ,
4)	(8)		(C) ·	(E)	: <u>}</u> F)	(G)	(H)	111	וָנו
:G,	ROOM .	DOOR	GLAZING	AIR	GAS	LoE	U-VAL	GLASS	ŲΑ
		31ZE	SIZE	<u> </u>	FILL		,	AREA	
100				<u> </u>			<u> </u>	+	.
		-						+	
			<u> </u>		, ,		<u>.</u>	<u> </u>	· · · · · ·
SKYL	IGHTS AND SKY WA	LLS		,	,				_
	·]				
					"				
1			<u> </u>		[
4		,						1	•
/A									
4			,						
/		AL I						SO.6	.15

INSTRUCTIONS FOR COMPLETING THE GLAZING SCHEDULE

ALL OF YOUR GLAZING IS NERG CERTIFIED AND LABELED:

mplate columns (B), [C], (H), (I) and the GLAZING % calculation,

ANY OF YOUR GLAZING IS NOT NERC CERTIFIED AND MANUFACTURED BY A \$MALL BUSINESS OR IF YOUR GLAZING IS SITE BUILT:

mplete columns (A) through (I) and the GLAZING % calculation.

- e U-Values contained in WSEC Table 10-68 in column (H) for non-tested manufactured glazing.
- U-Values contained in WSEC Table 10-6A in column (H) for site built or custom glazing.
- ny U-valuas exceed your compliance path in Table 6-1 or 6-2, you will also be required to complete column (J) and the AVG, U-XALDE 29 ulation. SSDP2016-0041,511/11
- . average U-value cannot exceed those in Table 6-1 or 6-2.

002445

STRUCTURAL CALCULATIONS

FOR THE

ASHOK KURUGANTI RESIDENCE



S]]]:	ns	on	S	ay	Fa	gét

A Structural Engineering Corporation

13 HOZL	3-17-98	
ect	date	_
	Bug	
	divides.	_

Exhibit 29

002446

1025 Post Alley - Seattle, WA 98101 - Phone (206) 443-6212 - Fax (208) 443-4870

ENOW DRIET @ NEW POUR VALLEY PER SEAN (2 MEDITION) - RECOMMENDED GROUND SNOW & 20 pst = Pg. Pf = Ge IPg Cc= .7 = 14.0 psf D= . 13P + 14 = 14.6 pef WMAX @ VALLEY = 3PE = 42 psf Wyn C. Top = .5P = 7 psf (7)(2) (42) CHECK 14 SPAN WOL - 18 psf .055 " FOR 15 psf D.L. ¿ 25 psf L.L. 40 psf Rmax = .0+ (7') = ,28"/,

Mmx = .98"/, 7% DIFFERENZE
From Duft 8.K. TO USE 25 psf TYPICALLY THROUGHOUT!

Swenson Say Fagét

A Structural
Engineering
Corporation

Ars Herk_ project	dete proj. no.
The same same same same same same same sam	——————————————————————————————————————

1928 Post Alley - Seattle, WA 98101 . Phone (208) 443-0212 - Fax (208) 443-4870

ADD NEW BERNY AT CLEARSTORY
L=20' W=,0+(11)=.44 1/, R=4K AL 5/B×15 www. 16 1/2 F= 1.4/ hai fi 75 pri A .61"= 1/393
Q L= 10 2x8 @ 24 " %
$\frac{2 \times 8 \times 16'' \% \times (DF * 2)}{40psf}$ $\frac{40psf}{f_0 = 1/19 \text{ hei}}$ $\frac{6}{h} = 47$ $\frac{1}{2} = 40'' = 2/278$
 VALLEY Will be
L=11/ W:, of (13) = ,5214/. P= 2.9 m 4x/2 m= 7.9 k

Swenson Say Fagét
A Structural
Engineering Cornoration

ASHOR	3-18-98	
project	dats	ргој. ло, 52 —
	dasign	Exhibit 29
	SSDP	2016-00415

1926 Post Alley - Seattle, WA 98101 - Phone (206) 443-6212 - Fax (206) 443-4870

2 - 1 - 10 - 6"

NEW BUTHY OVER SUR ROOM

L=10-6"

W=.04(5)+.05(5)+.1 *.55 - 1/,

R=2.9 - 1/3 hai

f=11 ni

A=.3 - 1/49

5/4 × 1/4

A=.45 - 1/280

AX A POST f= 237 mi

NEED ECC CONNECTOR

AT EXISTING POST NEXT TO

EMPLOYED TO SOME OPENING

P=4 (Never) 7.05(-2/2)(10') = 9.8 m.

AT EXISTING POST NEXT TO

ENTRIP OPENING

P = 4 (MODE) +, 05 (2/2) (10') = 9.8 M

4 XLO MIN S! = 9.8

509 pm

LUSE COXCO FL = 324 pm

OR TS 3.3 × 3/100 OK. L

NEW FLOOR AT S.E. CORNER.

Rim Joss TO SUPPORT ROOM ABOVE

W=.04(7')+.08 = .364/,

L=10' may.

R= 1.8k ; (3) 2×8

m=4.5k fb-1.37 kii

7=4.5k fg. 1.37 kii K = 73 pii

X= .44"-1/275

Swenson Say Faget
A Structural

A51+0K	3-18-9
project	 dale
	Blaca

date Black

proj. no. 53

SSDP2016-00415

002449

CONSIDERNO LATERAL Affects.

WIND EXPOSURE HAS NOT BEEN SIGNIFICANTLY INCREASED TO WARRANT AN UPBRADE IN THE LATERAL SYSTEMS, HOWEVER THE LATERAL CAPACITY AT THE WEST ELEVATION APPEARS TO BE DEFICIENT.

WIND GOVERNS OVER SEISMIL BY INSPECTION AND WALLS AT 2 of LEVEL ARE ABUNDANT.

QUILK-CHECK OF POUT LOTTOS TO INDLEVEL WALLS

(N-5 = .11(50') = 5.5 k Lwell = 80' = 2 = 69 %

E-W= 11(36') - 4.0" Lwall = 150'+ 2 = 27 1/1

LOADING TO 1ST FLOOR

VN-3 = 12" Lwall = 42' + (INTERIOT + ENTERION) V = 284"/, (HILH) VE-W = 8,6 Lweed = 100' + V = 86%.

IN N-5 DIRECTION

NOTE: WALLS ARE MORE WEIGHTED TO THE EAST

EAST 38" = . 24(33) = 7.9 " 2" = 7.9 " = 226"/, (ACCEPTANCE) WEST 17' = ,24(17)-4,1" 2-4,1 = 586 \$/ (UPGRADE TO

SHEAR WALL W/ HOLDOWNS)

> 1/2" CPX w/ 10203"/c GHD/OA @ conc. B"MIN BROXYAB.

Swenson Say Fagét

A5/4014	
project	

SSDP2016-00415

Pump- C. Cogg I

=/3.2 0-15

14,3 15.20

Post = 11/4 (3.5+ 2.5)

= .137

wal = ,014(41)

1514 20-25

Seattle, WA 98101. Phone (200) 443-8212 Fax (206) 443-4870



- King County Department of Development and Environmental Services 900 Oakesdale Avenue S.W. Ranton, Washington 98085-1219

Activity No: 898A1334 Project No : *9617095 Page 1 of Status : PENDING : 05/04/98

Phone: 206-933-1257

APPLICATION FEE INVOICE *

Permit Type : RESIDENTIAL ADDITION/ALTERAT'N Type Code: ADDITION Title | LOT 2 LK SAMM WTR FRNT TRS Valuation: 14,254 Description : RESIDENTIAL ADDITION (NO CHANGE TO FTPRT Valid. by: JSTR Occup'y/Type: R3 Class: 434 Bldgs: 0 Units: 0

Location : 2811 E LAKE SAMMAMISH PKWY SE Zone:
Percel : 406510-0016 STR: SE,NE,07-24-06 Block:
Lot : 3 Plat: LAKE SAMMAMISH WATER FRONT TR

Plat: LAKE SAMMAMISH WATER FRONT TRACTS UNREC

Applicant : RHODES ARCHITECT

Appl.Address: 4715 SW JUNEAU

: SEATTLE WA 98136

PLEASE NOTE: Fees shown on this invoice at time of application are an estimate only. It is not possible to accurately estimate special fees, per-occurrence fees, or fees collected for other agencies. These additional fees will be added during the permit process. At the time the permit is approved you will be notified of the final fees due.

Forms for inspections will be charged at the rate in effect at the time the permit is issued.

Fee description	Unit≢	Fee∕Unit	Ext fee Data
Total Sq. Ft. of House or Addition>	244		12371.00
(otal Sq. Ft, of Carport or Docks >	146		1883.00
otal Permit "Valuation" is: Base Fee for Addition/Alteration >			14254.00
ddition Plan Ck. (Enter Sq.Feet)>	244		125.00
Garage, Dack, etc.(Enter Sq.Feet)>	146		76.92 35.91
ddition/Alteration Permit? (Y/N)>		•	76.92 Y
Garage, Dack, etc.? (Y/N)>			35.91 Y
SA Basic Rev wo/site visit (Y/N)>			4.50 Y
** Fees Required *** ***	Fees Co	llected & C	236.00 Y redits ***

(Fee detail may continue on next page)

Amount posted this date: 05/04/98 ********************

I certify under penalty of perjury under the laws of the State of Washington that the information furnished by the owner or owner's agent in support of this application is true and correct. I further certify that all applicable King County requirements for the work authorized by this permit, if issued, will be Exhibit 29

SSDP2016-00415

_____002451____



King County
Department of Development
and Environmental Services
900 Oskasdale Avenus Southwest
Reiton, Washington, 98053-1219

CERTIFICATION AND TRANSFER OF APPLICANT STATUS

of the property which is the subject of this application owner of the property, I certify that I am authorized make this certification and transfer any and all right to	by any and all other owners of the property to
I therefore certify that The Reades Alle permit or approval and shall remain the "applicatal unless "applicant" status is transferred in writing	is the "applicant" for this nt" for the duration of this permit or approv-
I certify under penalty of perjury under the foregoing is true and correct.	laws of the State of Washington that the
Signature of Owner	Apr. 13/28 Date Signed
I,	Insterred in writing on a form provided by
Ι,	, hereby certify that I am an
authorized agent of other business association authorized to do busine business association is the "applicant" for this per remain the "applicant" for the duration of this pe transferred in writing on a form provided by this association is:	ss in the State of Washington and that this mit or approval. This association shall rmit or approval unless "applicant" status is
I certify under penalty of perjury under the foregoing is true and correct.	laws of the State of Washington that the
In Tues Chodes, AIA	ANU/ 8. 1998
Signature of Applloant	Date Signed

NOTICE TO APPLICANTS: by law, this department returns all engineering and other plans to the applicant. If, however, you wish to authorize the department to return engineering and other plans directly to the engineer, architect or other consultant for the limited purpose of making corrections, please designate below:

I authorize this department to return plans directly to my consultant(s) for the lighted purpose of making corrections, as designated on the back of this form.

SSDP2016-00415

002452

All Plans returned to:

Signature of Applicant

Parcel number 440 9/000/0 (Lot 2)
Address of proposed work 1811 E. Lake Summer of Fray SE address not resigned
(if not yet assigned check box at fight)
Description of proposed work, Partial Rid Stone additions at NW and se
1 St. St. St. Company St. Milling, 249.7 59. First Addition of
The surprise (united) At susting first floor Add.
Check all applicable items
This is: New Construction Remodel/addition Accessory structu
Sign Tenant improvement
This is: Single family
The spinor of indicating the Commercial Indus
- Ingrounding
Property Owner Ashok Kurugusti Telephone number 990 471
Mailing Address 1811 # Lake Sammen sh City / sugueh State WA 2011
Farlway &
Agent Name / IM Rhodes; AIA Rudes Architecture Telephone number 933 189
Malling Address 1719 SW. Tuneau City Saffe, State 2013
Sensitivo Area Compliance:
The undersigned certificent declares:
1. That the certificant is competent to be a witness herein; 2. That the certificant is the applicant for the standard party and the stan
3. That to the best of the certificant's knowledge the consistent and the sensistent and the sensite and the sens
TETETETE TONE TO MULDIGITATION STREET, SAN
regulations for any properly in King County or alternatively that is the
Additions have been cured to the satisfaction of King County.
I certify under penalty of periury and under the laws of the face
correct. I further certify that all exements, deed restrictions or other encumbrances restricting the use the property are shown on the site plans sut nitted with this application.
A Proposition of the second of
Signature Man Mans (Mades Alt Agent) Date 1.00.90
(property owner or agent/applicant)
If not the property owner proof of agency must be submitted at the same time.
EXHIBIT 29
DO NOT WRITE BELOW THIS LINE FOR KING COUNTY USE ON 2454

, .

CARPORT, OR OTHERSENCED F PARCEL 191 OF ORGINE, ARASIN FROM ALGIST, RTB WEASUREMENTALONG CENT TO FER ALLO S CHIMED S GREENAL ARASAY, FROM MINIMUM BUILDING SET OF DRIVEWAY TO FACE OF GA ALC: SEX PLENTING REDGE LOS COMPAGES R e s i ATTENTION C e A d d i FROMED THROUGH IN COMBINE TO A TURBOR THROUGH AND WALSOENS PREVOUS VEA 医克里氏试验 经基础分配 医乳状结束 医乳球 医乳球 THE STATE OF STATES EXTRO HOLE CHRORS STALL SCALE SITE PLAY, ASHOK YURIGANII PROPERTY: 28" EAST LAKE SATMAN'SH PROLY SE व्यख्ता, भुष् INTERIOR STREET. **用果7.4**00 AREA EXTENS OF SECURITY CONTINUES. DOBTING SOME CONTINUES PROCESS (SELDME) LET SONEWE SERVICE STORES SHEEKS Ref. K. & C. 21 A. 12 830 82 5 Maximen Bldg Height To the specific Administration · Allowed · JASA KANTRI MERKA TA MECLEMENTINE AND AGRESSION DE JORD LESS RECOUDANT 1994 DOC LOSTES OF LEGITATIONS SAL EMBATHE LOT DEVELOPTENT HORKSTEAKING COUNTY STALDAGGE がの3、4の文が名称の歌い子の 単の表 国際語の、初の Pical Yako: (SPEET) IS-S: Ess yakob 网络花园总统 300 A POINT SOUTH STATE OF STATE S ACHIEL IDREGATI EAT 'AC. ax⁸Assessor's Parcel Number: 4065100016 (Lot 3) 1 HARLY HEROTOS LA COMBAGE. 30C 5TH NEORYATON CTAPPED CHES FOREN LINE HA DESTRUM EATED SERVICE NOTA - SARE Kurugan Kr. Kinn 450 1 Signect Property Argani Property Pacce of C Organ, Aras Meopery Argin (St fast Lake Sammamish Parkway abs Washington 98027 350 E N ORDNAN HOLIAIR ZAK LAKESAMANSI BONTEAR PLOODPLAN h o k 大田の子が中 (325 年时 45/0) (PIET NOVE) SSDP2016-00415 002455





Ring County
Department of Development
and Environmental Services
900 Oakesdale Avenus Southwest
Ranton, WA 98055-1219



Date: 8/18/99

Acknowledgment Permit Extension Payment Received

To Our Valued Customers:

permit extension for current file number 75/07/35/7, In the amount of \$\frac{5}{5}\frac{1}{5}
Please be assured that your current permit is valid. Your new expiration date is Should you need to request a building inspection, please do so using the current permit number for reference.
You will receive your new permit extension within a few weeks. Your permit extension will include a new 8-digit permit number (that will begin with "B99X"). Please attach it to your current permit and make it available to the inspector as needed.

This is to inform you that we have received payment for your building

We apologize for the temporary delay in the permit extension process, and any inconvenience this may have caused. If you have any questions regarding this notice, please call the Building Inspections Section at 206-296-6630.

Sincerely

Mike Dykeman/Supervisor, Building Inspections Section

Building Services Division

MORROW



King County Department of Development and Environmental Services 900 Ogkandale Ave SW-Kenton, Weshington 980551219 September 26, 2001

Summary of Charges and Payments

KURUGUNTI, ASHOK Applicant:

28112 E. LK SAMMAMISH PKWY SE

ISSAQUAH, WA 98029

425.392.3876

Activity Number:

B00X1224

Project Number:

B00X1224

Development Number:

Permit Type:

EXTENSN

Status:

FINALED

Charges	
Description	Amount
Ditte Tagrentatolitry	5642.50
Counter Service Fees	\$93.50
SUB TOTAL CHARGES:	\$737.00

Payments		t			
Description	Check #	Checklogid	Payee	Date Entered	Amount
Suerense Assourt	479	30890	ASHOK KI	MUQUE SEE SEE LANCE	(3010.30)
Refund		R0001074		9/6/2000	\$110.00

SUB TOTAL PAYMENTS:

(\$368.50)

BALANCE:

FEXTA FEE PAID

\$368.50

The fees shown above represent current charges as of this date and are an estimate based on the information provided to DDES at the time of application.

For services that are rendered on an hourly basis, the cost of those services will be based on the actual hours. worked. Hourly fees are charged at the rate in effect at the time of service, and will be billed monthly, along with any other outstanding fees.

Fees that have been posted prior to permit issuance will be collected at that time. Fees subsequently posted will be billied to the applicant. All fees must be paid in full before DDES issues Finel Approval, T.C.O. or C.O.



NORTHWEST OFFICE COLUMBIA WEST BLDG. 155-108th Ave NE, Ste. 202 Bellevue, Washington 98004 Telephone (425) 450-5000 Facsimile (425) 450-0728 CALIFORNIA OFFICE RANCHO BERNARDO CRTYD. 16935 West Bernardo Dr., Ste. 260 San Diego, California 92127 Telephone (858) 592-0065 tromero@romeropark.com

Via Electronic Mail January 27, 2017

Ms. Lindsey Ozbolt
Associate Planner
City of Sammamish
Department of Community Development
City of Sammamish City Hall
801 – 228th Avenue SE
Sammamish, Washington 98075
Email: lozbolt@sammamish.us

RE: Opposition to Issuance of SSDP2016-00415 Permit

Our Reference: SAMP 501

Dear Ms. Ozbolt:

Property Owners in Opposition

This office represents the following affected Sammamish property owners: A) Reid and Teresa Brown, the owners of the property located at 3139 E Lake Sammamish Shore Lane SE ("Brown Property"); Elaine and Ted Davis, the owners of the property located at 3137 E Lake Sammamish Shore Lane SE ("Davis Property"); Shawn and Trina Huarte, the owners of the property located at 3003 E Lake Sammamish Pkwy SE ("Huarte Property"); York Hutton, the owner of the property located at 2823 E Lake Sammamish Pkwy SE ("Hutton Property"); Chris and Tara Large, the owners of the property located at 2811 E Lake Sammamish Pkwy SE, Sammamish ("Large Property"); Annette McNabb, the owner of the property located at 3143 E Lake Sammamish Shore Lane SE ("McNabb Property"); Jordan and Mistilyn Miller, the owners of the property located at 2845 E Lake Sammamish Pkwy SE ("Miller Property"); Elizabeth and Eugene Morel, the owners of the property located at 2933 E Lake Sammamish Pkwy SE ("Morel Property"); Tracy and Barbara Neighbors, the owners of the property located at 3015 E Lake Sammamish Pkwy SE, ("Neighbors Property"); Doug Schumacher, the owner of the property located at 3141 E Lake Sammamish Shore Lane SE ("Schumacher Property"); Iris and Ivan Stewart, the owners of the property located at 2815 E Lake Sammamish Pkwy SE ("Stewart Property"); Lake Sammamish 4257 LLC, the owner of the property located at 4257 East Lake Sammamish Shore Ln SE ("Lake Sammamish Property"); Gordon Conger, the owner of the property located at 3027 East Lake Sammamish Pkwy SE ("Conger Property")(collectively referred to as the "Property Owners").

Requested Relief

The Property Owners respectfully request that the City of Sammamish (the "City") deny King County's application for a Shoreline Substantial Development Permit, as disclosed in the December 28, 2016 Notice of Application for Shoreline Substantial Development Permit; East Lake Sammamish Trail Segment 2B – SSDP2016-00415 (the "Permit Application"). At a minimum, the Property Owners respectfully request that the City reverse its decision and deem the Permit Application "incomplete" for the applicant's failure to provide a title report.

SSDP2016-00415

SB-39 002458

Procedural Grounds for Requested Relief

1. The Permit Application should be denied because the County has not complied with SMC 20.05.040.

The County has not complied with SMC 20.05.040, which requires denial of the Permit Application. SMC 20.05.040 provides in part:

(1) The department shall not commence review of any application set forth in this chapter until the applicant has submitted the materials and fees specified for complete applications. Applications for land use permits requiring Type 1, 2, 3, or 4 decisions shall be considered complete as of the date of submittal upon determination by the department that the materials submitted meet the requirements of this section. Except as provided in subsection (2) of this section, all land use permit applications described in SMC 20.05.020, Exhibit A, shall include the following:

. . .

(r) Verification that the property affected by the application is in the **exclusive** ownership of the applicant, or that the applicant has a right to develop the site and that the application has been submitted with the **consent of all owners** of the affected property; provided, that compliance with subsection (2)(d) of this section shall satisfy the requirements of this subsection (1)(r); and

. . .

(2) Additional complete application requirements apply for the following land use permits:

. . .

(d) For all applications for land use permits requiring Type 2, 3, or 4 decisions, **a title report** from a reputable title company indicating that the applicant has either **sole marketable title** to the development site or has **a publicly recorded right to develop the site** (such as an easement); if the title report does not clearly indicate that the applicant has such rights, then the applicant shall include the written consent of the record holder(s) of the development site.

(emphasis added).

There can be no dispute that the following statements about the County's application are correct:

- 1. It did not provide verification of exclusive ownership to all of the Property in question.
- 2. It did not provide consent of the affected property owners (in fact, this letter shows that many of the affected property owners are opposed to the proposed shoreline development).
- 3. It did not provide a copy of a title report showing the County has "sole marketable title" or has a "publicly recorded right to develop the site."

Exhibit 29 SSDP2016-00415 002459

Given the County's failure to provide these requisite deliverables, the Permit Application should be denied.

2. Not insisting on title insurance is a huge risk to the City!

We recognize that the Director may waive submittal requirements if they are determined as "unnecessary." SMC 20.05.040(3). SMC 20.05.040(2)(d) should never be determined by the Director as "unnecessary," especially under the circumstances of this permit application.

As will be discussed below, the Property Owners vehemently deny that the County owns a 100' foot easement for the trail that would allow them to wipe out portions of many peoples' homes. As it relates to the proposed trail improvements themselves, the Property Owners do not believe the County should be allowed to construct a trail that will eliminate some of the Property Owners' decks, garages, mailboxes, parking areas, waterfront access, landscaping, and other property and/or amenities. The County disagrees. If the County can provide a title insurance policy from a reputable title insurance company this will be a HUGE protection to the City in the event it is ultimately determined that the County did not have legal authority to construct the trail "improvements".

It is interesting to note that it appears the County did not share with the City a legal challenge filed by some of the Property Owners in King County Superior court challenging the County's assertion of ownership to a 100 foot right of way through their properties. Specifically, King County Cause No. 15-2-20483-1 SEA, challenges the County's assertion that it owns 100 feet of property through each of the Property Owners' properties and has a right to construct the trail on this enormous and highly valuable land ("State Case"). See Exhibit A. While it is true that Judge Pechman, in the federal case, U.S. District Court Case No. 2:15-cv-00970 ("Federal Case") ruled that the County had the authority to build the trail through *a few of* the affected property owners' properties, that decision is on appeal to the 9th Circuit (and of course has no bearing on those Property Owners not a party to the Federal Case). If either the Federal Case decision is reversed and/or the Property Owners win the State Court case, *after* the City has allowed the County to build the trail (and destroy hundreds of thousands, if not millions, of dollars of property, landscape, and amenities) the Property Owners, and others damaged by the County's installation of the trail, will sue not only the County for damages, but also very likely the City.

The presumed reasons the City enacted SMC 20.05.040(2)(d) are at least: a) to have the backing of title insurance in the event the applicant and/or the City get sued based on a claim of a lack of title to the project site; and b) to receive an independent verification that the applicant does in fact have the requisite title authority to construct the project. The City should step back and ask itself, "why has the County failed to provide a copy of its title insurance to the subject property?" Should that not be a red flag?

Since the SMC does not define the word "unnecessary," (the *only* grounds upon which the City Director can ignore the requirements of SMC 20.05.040(2)(d)) the word should be given its ordinary meaning. Webster's defines "unnecessary" as "not needed" or of "no import". Applying this definition to the question at hand, the Director must decide, "is requiring the County to provide title insurance not needed or of no import to the City?" How can the answer to this question be "no?" It must be yes. Securing title insurance will give the City an independent, experienced, third party opinion that the County to Provide title insurance will give the City an independent, experienced, third party opinion that the County to Provide title insurance will give the City an independent of the county to provide title insurance will give the City an independent of the county to provide title insurance will give the City an independent of the county to provide title insurance will give the City and independent of the county to provide title insurance will give the City and independent of the county to provide title insurance will give the City and independent of the county to provide title insurance will give the City and independent of the county to provide title insurance will give the City and independent of the county to provide title insurance will give the City and independent of the county to provide title insurance will give the City and independent of the county to provide title insurance will give the City and independent of the county to provide title insurance will give the City and independent of the county to provide title insurance will give the county to provide title insurance will gi

SSDP2016-00415 002460

indeed have ownership/exclusive rights to the subject property and more importantly, that the insurance is there to cover damages if the Property Owners bring legal action against the County and/or City in the event they prevail in the State Case and/or other affected property owners prevail on appeal in the Federal Case.

Substantive Grounds for Requested Relief

Most, if not all of the Property Owners will individually provide the City with their comments on how the proposed project will impact them. Accordingly, we will not provide all of the substantive grounds for denying the Permit Application nor will we detail the negative impacts the trail will have on each of the Property Owners – even though for some of them it is quite substantial. What we will do, however, is share with you some illustrative examples of the impact the proposed "improvement" will have on individual Property Owners as well as how this project is inconsistent with decades of prior use (including being inconsistent with prior County and City action).

1. The purported "Corridor Parcel" literally runs through multiple peoples' homes.

While the County is, at the present time, "only" seeking to use 20 feet of its purported 100 feet of width of the "Corridor Parcel", the City should share with its citizens the grave concern that granting the Permit Application could be used by the County to assert ownership over the entire Corridor Parcel. As set forth in Exhibit B, a review of the Corridor Parcel shows that it runs through the homes of a number of the Property Owners and destroys structures and landscaping over all of the Property Owners' properties. It is critically important that the City never takes any action to condone, let alone concur with the County's purported "ownership" of the Corridor Parcel. As the City knows, the County does not have fee simple to the Corridor Parcel over the Property Owners' property — it does not even have a recorded easement. There is absolutely nothing recorded on the title of some of the Property Owners' properties to suggest that the County has any interest, whatsoever, in any portion of the Corridor Parcel (and even for those that have a recorded easement there is no proper legal description — especially nothing that says the railroad, and now the County, owns 100 feet of waterfront property through all of the Property Owners' properties).

2. The County's project will destroy portions of the Property Owners' properties.

Even "only" using 20 feet of the Corridor Parcel, if the Permit Application is granted and the County builds the "improvement," the County is going to destroy some of the Property Owners' structures, parking, and/or landscaping. For example:

SB-39 002461

¹ The County uses the term "Corridor Parcel" to define both the width of the trail along the abandoned railroad bed but also 50 feet out from the midway point each way, for a total purported width of 100 feet (the County does concede that by recorded instrument the purported 100 feet width of the Corridor Parcel is less than this amount on a few lots). While the Property Owners disagree that there is a Corridor Parcel running through their properties, as there is neither a deed to it nor a record Exhibit 20 nt for it, solely for purposes of definition they will use this term.

SSDP2016-00415

- On the Large Property, they will lose their stairs to the trial, a portion of their deck, and the fence/gate separating the existing trail from their property to the West.
- On the Schumacher Property, they will lose their fence and staircase.
- On the Brown Property, they will lose their fence, retaining wall and staircase.
- On the Davis Property, they will lose their fence, parking, accessibility for the fire department and have restricted accessibility for other emergency vehicles.
- On the Stewart Property, they will likely lose the ability to use their garage.

All of the Property Owners are going to lose landscaping and other amenities if the Permit Application is granted and the project constructed. This should not be allowed.

3. The County's project will prevent some Property Owners from access to their own properties.

Not only will all of the Property Owners' property be damaged physically if the Permit Application is granted and the County builds the project, but many of them will also be damaged from the quiet use and enjoyment of their respective properties. A further review of Exhibit B shows that the proposed trail will literally prevent some Property Owners from *even accessing* a portion of their respective properties. In other words, the County proposes to prevent the Stewarts, the Larges, and others from even being able to access a portion of their respective properties, including their access to the Lake (one of the most important amenities for owning a home on Lake Sammamish). The City should not grant a Permit for a project that cuts people off from the use and enjoyment of part of their property – especially Lake access on homes that are "on the Lake!"

4. Granting the Permit Application will be inconsistent with prior County action.

The County asserts it can build the project in the Corridor Parcel because it owns it, effectively in fee simple. This is neither accurate nor consistent with the County's prior actions.

To illustrate, in 1998, the Large Property's predecessor owner filed an application for a major addition/renovation, which included: modifications to the entire face of the house facing the trail, including turning a portion of the deck into an enclosed glass sun room, plus modifications to the deck and stairs down to the trail. See Exhibit C. In 2000, the County granted the Large Property's predecessor owner the permit to construct the project within what is now known as the Corridor Parcel. See Exhibit D. The Corridor Parcel covers a few feet of the entire house facing the trail, at least 50% of the sun room, and the entire deck and stairs, which the County permitted. At least as late as 2000, the County's actions illustrate the following: a) the County did not own the Corridor Parcel; and b) the County authorized a property owner's use of land within the Corridor Parcel. Now, the County has applied for a permit that flips its position on the situation in complete reverse: a) the County owns the Corridor Parcel; and b) the County not only will not allow a property owner's use of land within the Corridor Parcel but is going to destroy improvements that the County itself properly permitted within the Corridor Parcel! The County should not be allowed to repudiate what clearly was its position back when it first inherited the Railroad's "rights" (whatever they were) back in 1998.

5. Granting the Permit Application will be inconsistent with prior City action.

The City has also previously taken the position that some of the Property Owners own, and are entitled to build and improve, within the Corridor Parcel.

To illustrate, in 2003, the City issued a building permit for the Millers to build their home on the Miller Property. The home is located, in part, within the Corridor Parcel. See King County Permit Number 03-0095, issued on June 9, 2003. If the City really believed that the County owned the Corridor Parcel, it would not have issued a building permit for a Sammamish resident to build into the County's property. Of course, back in 2003, the City did not believe the County owned the Corridor Parcel and it should not now issue the Permit Application, which would effectively be repudiating its prior position.²

There is no harm in delaying issuance of the Permit Application until the State Case and the Federal Case are ultimately resolved.

The Property Owners want the Permit Application denied. That is their first request. If the City will not deny the Permit outright they ask that the City reverse its decision and deem the Permit Application "incomplete." Even if the City will not take either of these actions it should, out of respect for the Property Owners' rights and interests, as well as to protect itself from likely litigation if the Permit Application is soon granted and the County tries to start to build the project, delay issuing the permit to allow the court system to do its job.

In the State Case, the County has reserved March 31, 2017 for a summary judgment motion, wherein it is anticipated the County will ask the King County Superior Court to apply the same rationale as Judge Pechman did in the Federal Case and rule that the County has a right to the alleged trail right of way. While the Property Owners are confident they will defeat the motion for many reasons, not the least of which are that the Property Owners paid taxes on the disputed property (unlike the Federal Case plaintiffs) and the Property Owners were not parties to the Federal Case (thus, the decision in the Federal Case cannot be applied to them since each parcel is unique and has its own title history and they are not bound to a court decision they were not party to); in the unlikely event that the motion is granted this will provide the City with additional confidence in issuing the subject permit.

The more likely scenario is that the County's summary judgment motion in the State Case will be denied and the case will get settled, or worst case scenario tried on December 11, 2017. If the case is tried, it will be decided at about the same time as the appeal on the Federal Case decision. In short, within a year or less these two legal actions will be resolved and the City will have a much clearer view of the legal entitlement issues and property ownership issues concerning the Corridor Parcel. The County has had an arguable claim to the trail since 1998 – it has waited almost 19 years to install its desired trail improvements; it can wait one year more if necessary. In the end, we believe that the Property Owners and the County will be able to work out a resolution that clears up all title issues and gives the City a "clean map" for issuance of a permit for the trail improvements. Acting now, and issuing the permit,

SB-39 002463

-

² The Millers are not the only ones to receive a building permit from the City from 1998 to the present within the Corridor Parcel. For example, see the title history on the Conger Property (City Exhèsit 29 building permit for house in 2003 within the Corridor Parcel).

SSDP2016-00415

will undoubtedly lead to further litigation, the resultant costs in time, money, and personnel, and most importantly, create a significant negative impact on many Sammamish citizens. The City should prevent this at all costs, and the best way to do this is to deny the issuance of the permit (or at a minimum freeze the application until the parties can settle the dispute or ultimate resolution of the Federal Case and the State Case, whichever occurs first, and which will likely all happen before year's end).

Thank you for your time in reading the Property Owners' opposition. Both the Property Owners and I are available to answer any questions the City staff has regarding this Opposition.

Thank you for your service to the great city of Sammamish!

Sincerely, ROMERO PARK P.S.

/s/H. Troy Romero

H. Troy Romero

cc: Clients

Re: Trail comments on WF home impact (LSE project)

Lindsey Ozbolt

Mon 2/6/2017 10:46 AM

To:Upinder Dhinsa <upinder@gmail.com>;

Dear Upinder,

Thank you for contacting the City of Sammamish regarding the current Shoreline Substantial Development Permit Application for East Lake Sammamish Trail Segment 2B (SSDP2016-00415).

Your comments have been received and will be included in the project record. At the close of the comment period, all comments will be compiled and provided to King County for review and response. You will be included in future notices the City issues for this proposal.

Regards,

Lindsey Ozbolt
Associate Planner | City of Sammamish | Department of Community Development 425.295.0527

From: Upinder Dhinsa <upinder@gmail.com>

Sent: Friday, January 27, 2017 4:41 PM

To: Lindsey Ozbolt

Subject: Trail comments on WF home impact (LSE project)

Hi Lindsey,

The following pertains to the Water Front Lot #7 in our Lake Sammamish Estates project (LSE)

Reference:

Station # 315 sheet AL 7

It appears the trail design has shifted West rather than Eastward making the driveway to the planned 2 water front homes difficult. It seriously impacts the build of the already designed WF home due to the trail design, buffers and increased setback requirements.

In looking at the plans and the trail curve near our property, It will be much better to move the Trail 5' Eastward to allow for a better, safe trail crossing, driveway to WF homes and will also reduce the cost of the planned wall.

In order to help the project We had also offered to help the trail water go through our property and the existing drain (in fact this is already shown on the drawing)

All utilities are in place and the home plans are in permit review.

Lastly we are requesting an 18" buffer setback from the trail ROW

To accommodate a 2 car wide garage. We will build a concrete garage wall that will support the driveway as well. This is in lieu of A 5' setback (Previously the City required 0' setback)

SSDP2016-00415

SB-40 002465

Our lot has limitations because of the shoreline and other setbacks.

We appreciate your continued support in helping with the trail as well as our WF home impact.

Sincerely, Upinder

Re: Sammamish Trail impact comments

Upinder Dhinsa <upinder@gmail.com>

Fri 2/3/2017 4:08 PM

To:Lindsey Ozbolt <LOzbolt@sammamish.us>;

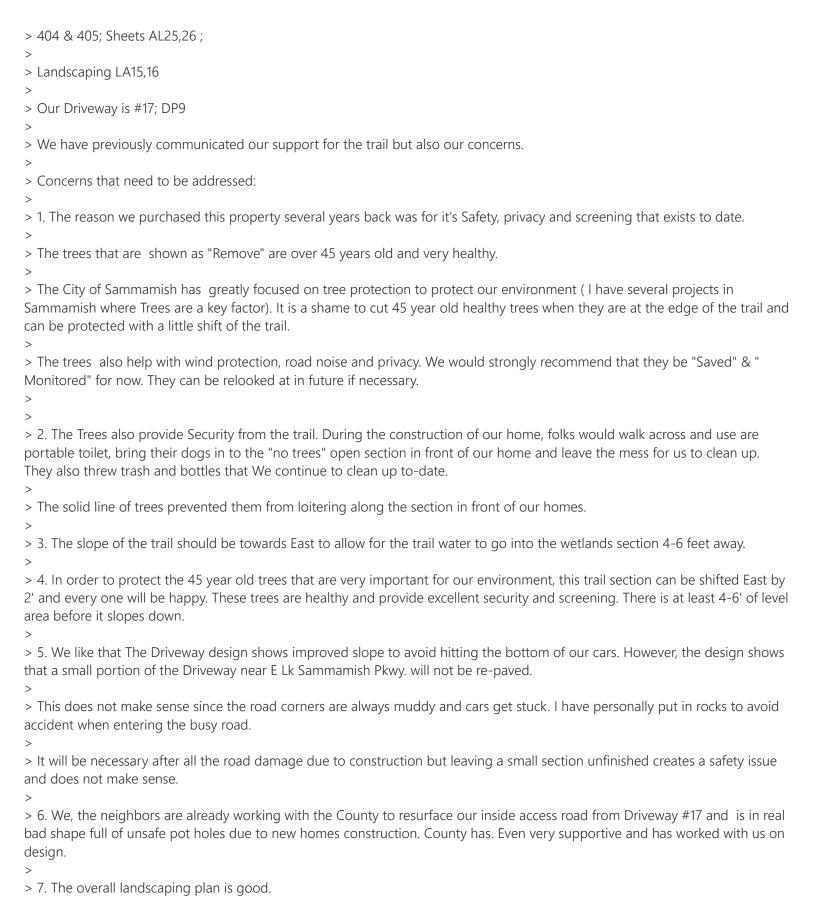
Dear Lindsey,

Thank you very much.

Upinder

- > On Feb 3, 2017, at 3:43 PM, Lindsey Ozbolt <LOzbolt@sammamish.us> wrote:
- > Dear Upinder,
- > Thank you for contacting the City of Sammamish regarding the current Shoreline Substantial Development Permit Application for East Lake Sammamish Trail Segment 2B (SSDP2016-00415).
- > Your comments have been received and will be included in the project record. At the close of the comment period, all comments will be compiled and provided to King County for review and response. You will be included in future notices the City issues for this proposal.
- > Regards,
- > Lindsey Ozbolt
- > Associate Planner | City of Sammamish | Department of Community Development
- > 425.295.0527
- > ----Original Message----
- > From: Upinder Dhinsa [mailto:upinder@gmail.com]
- > Sent: Friday, January 27, 2017 1:27 PM
- > To: Lindsey Ozbolt <LOzbolt@sammamish.us>
- > Cc: A Aa A Praveen Dhinsa <pdhinsa@hotmail.com>
- > Subject: Sammamish Trail impact comments
- > Hi Lindsey,
- > My wife, Praveen and I built our home on the lake at 215 E Lk Sammamish Pkwy SE, Sammamish WA.
- > We are pleased that the trail is getting done and will ultimately Improve the area and connections with Seattle. We use the trail a lot.
- > We have met with the King Co and the City staff on multiple occasions and come to the City hall earlier this week to review the 60% design.
- > Reference:
- > Our stations on the drawings are:

Exhibit 29 SSDP2016-00415 002467



> 8. It came to our attention that the Driveway in the adjoining North side section is being closed resulting in increased traffic redirected to our entry/ road. We do not understand the need for this change since the Driveway and the road have existed for a long time and do not impact crossing the trail in any way. The nice lawn at the end of our section in front of Mr Barber's home is very nice, safe and good for our small children to play.

Exhibit 29

SSDP2016-00415 002468 >

> We sincerely hope the City and the County will take the points mentioned seriously to minimize the impact on our living environment.

>

> We are very pleased to be a part of this beautiful city and want to keep it this way. We appreciate your continued good support.

>

> Sincerely,

>

> Upinder & Praveen Dhinsa

> 425-985-7865

> 425-985-0424

>

>

Re: Feedback on 359+00 - regarding Sammamish Lake Trail at 1601 East Lake Sammamish pl SE, Sammamish

Juana Cundari < cundarijuana@gmail.com>

Fri 2/3/2017 4:23 PM

To:Lindsey Ozbolt <LOzbolt@sammamish.us>;

Thanks Lindsey for the update.

On Feb 3, 2017, at 3:58 PM, Lindsey Ozbolt <<u>LOzbolt@sammamish.us</u>> wrote:

Dear Juana,

Thank you for contacting the City of Sammamish regarding the current Shoreline Substantial Development Permit Application for East Lake Sammamish Trail Segment 2B (SSDP2016-00415).

Your comments have been received and will be included in the project record. At the close of the comment period, all comments will be compiled and provided to King County for review and response. You will be included in future notices the City issues for this proposal.

Regards,

Lindsey Ozbolt

Associate Planner I City of Sammamish I Department of Community Development 425.295.0527

From: Juana Cundari [mailto:cundarijuana@gmail.com]

Sent: Friday, January 27, 2017 2:46 PM

To: East Lake Sammamish Trail King County < Elst@kingcounty.gov >; Lindsey Ozbolt

<LOzbolt@sammamish.us>

Cc: Pierre Jacomet <pierri@hotmail.com>

Subject: Fwd: Feedback on 359+00 - regarding Sammamish Lake Trail at 1693 F2616-06215

SB-42 0024

This email was send to the city of Sammamish as well.

From: Juana Cundari < cundarijuana@gmail.com>

Date: January 27, 2017 at 2:27:10 PM PST

To: lozbolt@sammamish.us

Cc: Pierre Jacomet < <u>pierri@hotmail.com</u>>

Subject: Feedback on 359+00 - regarding Sammamish Lake Trail at 1601 East

Lake Sammamish pl SE, Sammamish

Good day, this is the main feedback we have after reviewing the 65% map:

- 1) Stair #59 creates accessibility problems: On the lake side we have a house which needs to be fully accessible. Stairs do not work either for elderly people or for carrying any object which exceeds the single "young and fit human portable" object size. So, this means that stairs would work at most for carrying a table lamp or a small soda cooler, but not for anything that exceeds that size.
- 2) There are utilities which currently go under the trail. We paid a special permit for those utilities and we would not like those to be disrupted.

3) Wall #15 STA 364:

A. The plan suggests that King County will basically go some 12 feet more into the lake. There is already enoug floor level changes, so King County will need to fill in order to get a level trail. This will cause us to have a structural wall which will be 6 feet high, which we'll need to sort out climb via stairs or some more accessible means to get across both sides of our property.

Exhibit 29 SSDP2016-00415 002471 B. Upper part: A chain link fence is exactly what we had taken away in favor of a split rail fence. We believe that the 4 foot chain link fence which goes on top of structural wall #15 is needed in order to protect people from falling from the 6 foot wall. We think a better solution would be to re-grade the lake side of our property, obviating the need for the 6 foot structural wall, combined possibly with some zig-zag access ramp which would be much more accessible and less dangerous for the public than the current plan.

<image001.png>

- 4) Landscaping: Plans are not yet in at the 65% map.
- 5) We would like to know who is the company that got selected to build our section of the trail, how was the process for selecting that company and the credentials that company has in order to guarantee that the job will be done by the most idoneous agent that my taxes are paying.
- 6) The trail, will create a runway for bycicles with NO SPEED LIMIT. The speed limit on the trail MUST be clearly marked maximum speed 8mph. This feedback serves as record for King County that ANY ACCIDENT CAUSED BY A SPEEDING BIKER WILL CAUSE DIRECT LIABILITY TO KING COUNTY BECAUSE KING COUNTY WILL BE AN ENABLER AGENT IF THE TRAIL ALLOWS FOR SUCH SPEED, REGARDLESS OF WHETHER THE SPEED LIMIT IS MARKED.
- 7) As we started our conversation with King County representatives on 1/26/2015 I was informed "we do not consent to being recorded", however the persons I was speaking with were at least one them the "communications between the community and the team" person. If King County is moving forward with a clear "Plan of Record", then it is only fair that king county through its representatives "Goes on the Record", which means that the individual consent of a KC employee to be recorded is immaterial. Otherwise, it seems to to me that with these meetings King County is doing manipulation tactics, "feeling the community" while giving lip service, rather than the actual facts.

In conclusion, we really want to work with King County to solve this problem and get to the best solution, however we sometimes believe that we are met by a solid passive-aggressive wall where our taxes are used against us.

Sincerely,

Juana Cundari

Pierre Jacomet

1601 East Lake Sammamish Pl.SE. Sammamish. WA.98075