DECLARATION OF ROBERT NUNNENKAMP

I, Robert Nunnenkamp, declare under penalty of perjury under the laws of the State of Washington as follows:

1. My name is Robert Nunnenkamp and I am employed as a Property Agent with the King County Division of Parks and Recreation. I have held this position since 2000. As a Property Agent, I am familiar with the East Lake Sammamish Rail Corridor ("Corridor"), including the railroad features acquired by King County from BNSF. I am over the age of eighteen, have personal knowledge of the facts stated below and am otherwise competent to testify regarding these matters.

2. When King County recently applied for a Shoreline Substantial Development Permit for Segment 2B of the East Lake Sammamish Trail ("Segment 2B"), the County provided the City of Sammamish with documents establishing King County's right to develop the trail. True and correct copies of following documents were provided to the City and attached to this declaration: (a) Deed No. 9704280575 conveying the Corridor from BNSF to the Land Conservancy (Exhibit 1); (b) Deed No. 9809181252 conveying the Corridor from the Land Conservancy to King County (Exhibit 2); (c) Order on Cross Motions for Summary Judgment, *Hornish v. King County*, No. 2:15-cv-00284-MJP (April 20, 2016) (Exhibit 3); (d) Judgment Quieting Title to King County, No. 2:15-cv-00284-MJP (May 13, 2016) (Exhibit 4); (e) *King County v. Rasmussen*, 299 F.3d 1077 (9th Cir. 2002) (Exhibit 5); and (f) *Ray v. King County*, 120 Wn.App. 564 (2004) (Exhibit 6). These documents establish King County's property rights in the Corridor, which are sufficient to construct a permanent trail in Segment 2B.

3. Under the federal Trails Act, a railroad or property holder may "railbank" a corridor to preserve it for future railroad use and allow interim public trail use. *See* 16 U.S.C. §

1247(d). The Corridor is currently railbanked under the authority of the Surface Transportation Board ("STB"), which has issued a NITU order authorizing trail use. King County is seeking to construct a permanent trail along Segment 2B in order to fulfill its obligations under the Trails Act in accord with the NITU. Because the Corridor is railbanked, the City's authority to regulate trail construction and operation is limited. See Exhibit 7 (*Friends of the E. Lake Sammamish Trail v. City of Sammamish*, 361 F. Supp. 2d 1260, 1274 (W.D. Wash. 2005) (The City of Sammamish regulations "apply only to the extent that they do not frustrate development of a trail on the railbanked right of way.")).

4. In accord with its statutory duties, King County maintains a recording system for all property ownership documents for all public and private land located within King County. Based on these recorded deeds and other property documents, the King County Assessor maintains tax records that list the property owner. The following King County parcel numbers describe the portions of the Corridor that are located within Segment 2B: 292506-9007, 322506-9015, 062406-9013, 072406-9004, and 082406-9214. The records of the King County Assessor list King County Parks as the owner of each of these parcels. All of these parcels were conveyed to King County through Deed No. 9704280575, which is attached as Exhibit 2.

5. For the City's convenience, Exhibit 8 is a table that lists the parcel numbers and the source deeds underlying those parcels. The source deeds reflect the original sale of the Corridor to the railroad many decades ago. King County is the successor in interest to those deeds. The Deeds attached as exhibits 9 - 15 and 17-19 grant the county fee ownership of the parcel. For the property covered by exhibit 16, the County has the right of exclusive control and possession (including the right to exclude others) due to a land grant from the federal government.

6. Attached as Exhibit 25 is a map that illustrates King County's ownership and control of the Corridor of Segment 2B of the Corridor. The map using color coding to illustrate King County's property rights within the corridor. The blue easement areas are controlled by the documents attached as exhibits 20 - 24. These easements, which were generated through legal proceedings, explicitly grant King County an easement to build a trail.

7. In addition, on July 31, 2014, as part of the SSDP application for East Lake Sammamish Trail South Segment A (SSDP Permit #2014-00171) King County provided the City with a map of the south segment of the ELST, including the section that is the subject of this development proposal. For your convenience, we have attached as Exhibit 27 a courtesy copy of this map. This map listed some historical information on the railroad's acquisition of the Corridor, as well as the parcel numbers and recorded property owners for parcels adjacent to the trail.

8. The chart attached as exhibit 8 and the map attached as exhibit 25 also list parcels implicated in construction of the Inglewood Parking Lot. The Inglewood Parking Lot will be constructed on the following parcels: 357530-0260, 357530-0340, 357530-0365, 357530-0370, and 357530-0460. King County Parks is listed as the owner of record by the Accessor for each of these parcels. As supported by exhibit 26, King County purchased these parcels and owns them in fee. In addition, portions of the parking lot will be constructed on Parcel No. 2925069007, which King County also owns in fee. In connection with its recent permit submittal, King County provided the City with title a title report further illustrating its fee ownership of the Inglewood Parking Lot parcels. See attached exhibit 28. In addition, King County recently obtained an updated title report for the Inglewood Parking Lot parcels, which is attached as exhibit 29.

Signed under penalty of perjury under the laws of Washington on this 29th day of November, 2016, at Seattle, Washington.

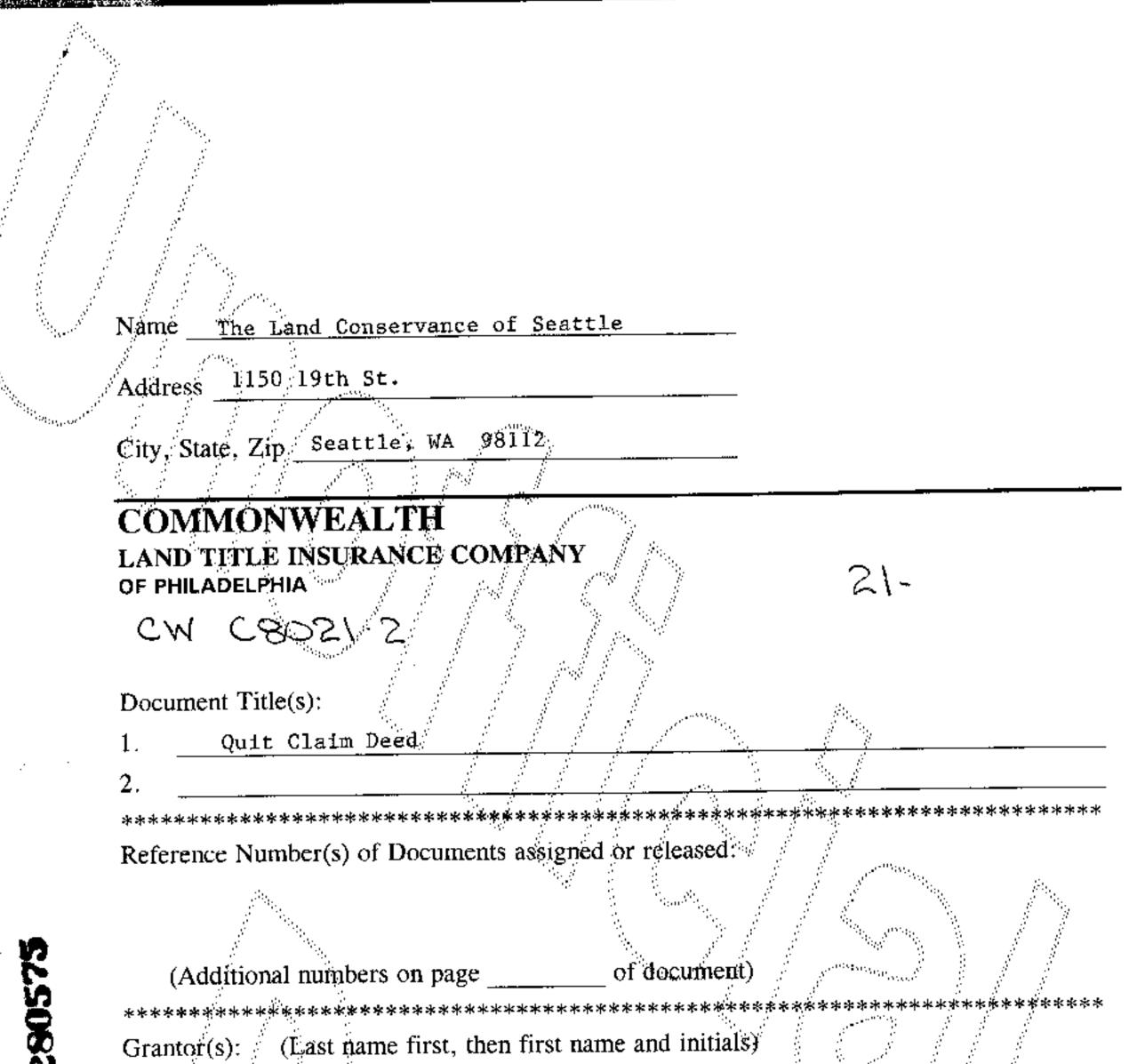
Retet Numonling

Robert Nunnenkamp

INDEX OF EXHIBITS

- 1. Quit Claim from BNSF to TLC
- 2. Quit Claim from TLC to King County
- 04-20-2016 Order on Cross Motion for Summary Judgment, Hornish v. King County, No. 2:15-cv-00284-MJP
- 05-13-2016 Judgment Quieting Title to King County, Hornish v. King County, No. 2:15-cv-00284-MJP
- 5. King County v. Rasmussen, 299 F.3d 1077 (9th Cir. 2002)
- 6. Ray v. King County, 120 Wn.App. 564 (2004)
- Friends of the E. Lake Sammamish Trail v. City of Sammamish, 361 F. Supp. 2d 1260, 1274 (W.D. Wash. 2005
- 8. Table with parcel numbers and relevant information
- 9. Hutchinson Deed
- 10.Reeves Deed
- 11.Davis Deed
- 12. Yonderpump Deed
- 13.Sbedzuse Deed
- 14.Tahalthkut Deed
- 15.Hilchkanum Deed
- 16. Land Grants
- 17. Tibbett's Deed
- 18.Fuller Deed 2861110
- 19.Fuller Deed 2861109
- 20.Easement Reinhardsen
- 21.Easement Rogalski
- 22.Easement Ivanoff
- 23.Easement Pickering
- 24.Easement Buck
- 25.Map to illustrate King County's ownership and control of the Corridor in Segment B
- 26.Bark-Jensen Deed
- 27.Map of the Corridor provided to the City on 7/31/14 as part of the SSPD 2014-00171
- 28.Inglewood Title Reports
- 29. Updated Inglewood Title Reports

EXHIBIT 1



Grantor(s): (Last name first, then	n first name and initials)	
1. The Burlington Northern a	and Santa Fe Railway	Company
2.	· · · · · · · · · · · · · · · · · · ·	The second of the second se
3. Additional names on page	of document	
****	****	********
Grantee(s): (Last name first, then	n first name and initials)	
1 The Land Conservancy of		
2.		
	of document	
3. Additional names on page	the second se	*****
	en e	section, township, range)
Portion of the Railway Compa		
way, Section 12, Township 25	, N. Range 5 East.	
		and the second sec
	the second s	
(Additional legal description or	n page of do	cument)
*****	******	****
Assessor's Property Tax Parcel/Acc 172406-9007-01, 292506-9007-	count Number: -06, 292506-9008-005	, 2925069036-01,
162406-9017-00		

(Additional account numbers on page _____ of document)

E1540364 04/28/97

26700.00 1500000.00

and the state of t

1

97042



WHEN RECORDED MAIL TO:

THE LAND CONSERVANCY OF SEATTLE AND KING COUNTY 1150 19TH Street Seattle, Washington 98112

RECORDED AT THE REQUEST O

QUITCLAIM DEED

THE BURLINGTON NORTHERN AND SANTA FE RAILWAY COMPANY, a Delaware corporation, Grantor, of 2650 Lou Menk Drive, Fort Worth, Texas 76131-2830, hereinafter called "Grantor", for and in consideration of Ten and No/100 Dollars (\$10.00) and other good and valuable consideration, in hand paid, conveys and quitclaims, without any covenants of warranty whatsoever and without recourse to the Grantor, its successors and assigns, to THE LAND CONSERVANCY OF SEATTLE AND KING COUNTY, a non-profit tax exempt corporation organized and existing under the laws of the State of Wáshington, of 1150 19th Street, Seattle, Washington 98112, hereinafter called "Grantee", all its right, title and interest, if any, in the rail line and rail line corridor situate between Milepost 7.30 near Redmond and Milepost 19.75 near Issaquah, King County, State of Washington, hereinafter called "Property", together with all after acquired title of Grantor therein, described as follows:

Lot, Block, Plat, or Section, Township, and Range more particularly described in Exhibit "A", consisting of eight (8) page(s), attached hereto and made a part hereof.

SUBJECT, however, to all existing interests, including but not limited to all reservations, rights-of-way and easements of record or otherwise.

Assessor's Property Tax Parcel Account/Number(s):

RESERVING, unto Grantor, its successors and assigns, a non-exclusive, permanent easement for construction, reconstruction, maintenance, use and/or operation of one or more underground pipelines or fiber optic communication lines, facilities and appurtenances in, under, across, along and through all or any portion of the Property herein to be conveyed, including the right for Grantor, or any of its licensee(s), to enter, disturb the surface, and occupy the Property herein to be conveyed for purposes of constructing, reconstructing, maintaining, using and/or operating one or more pipelines or fiber optics communication lines, facilities and appurtenances, in, under, across, along and through all or any portion of the Property herein to be conveyed, for purposes of fiber optics communication lines, facilities and appurtenances, in, under, across, along and through all or any portion of the Property herein to be conveyed, provided however, that Grantor shall notify Grantee in advance of any such entry, and shall enter and occupy such Property in a manner which does not materially interfere with Grantee's use of such Property. Any entity exercising a right under this reservation shall indemnify and hold harmless (including from court costs and attorney's fees) Grantee and its assigns for personal injury or damage to property, related to such exercise and caused by such user's sole negligence. Any right exercised under this reservation shall be compatible with, and not unduly burden the use of the right-of-way for its intended purposes.

GRANTEE has been allowed to make an inspection of the Property and has knowledge as to the past use of the Property Based upon this inspection and knowledge, GRANTEE is aware of the condition of the Property and GRANTEE ACKNOWLEDGES THAT GRANTEE IS PURCHASING THE PROPERTY IN AN "AS-IS WITH ALL FAULTS" BASIS WITH ANY AND ALL PATENT AND LATENT DEFECTS AND THAT GRANTEE IS NOT RELYING ON ANY REPRESENTATION OR WARRANTIES, EXPRESS OR IMPLIED, OF ANY KIND WHATSOEVER FROM GRANTOR AS TO ANY MATTERS CONCERNING THE PROPERTY. GRANTEE SHALL BE RESPONSIBLE FOR ALL POST-CLOSING ENVIRONMENTAL CONDITIONS AND ANY PRE-EXISTING CONDITIONS THAT ARE MADE KNOWN TO GRANTEE OR THAT SHOULD HAVE BEEN DISCOVERABLE UPON CONDUCTING A PHASE I SURVEY. GRANTOR SHALL BE RESPONSIBLE FOR LATENT PRE-EXISTING CONDITIONS THAT (i) COULD NOT HAVE BEEN REASONABLY BEEN

CONDITIONS THAT ()) COULD NOT HAVE DELAY ELEVENT OF THAT ()) COULD NOT HAVE DELAY ELEVENT OF INTENTIONAL RELEASES FOR TO CLOSING; OR (ii) WERE THE RESULT OF INTENTIONAL RELEASES KNOWN TO GRANTOR AND NOT DISCLOSED TO GRANTEE PRIOR TO CLOSING.

The term "Environmental Law" means any federal, state or local statute, regulation, code, rule, ordinance, order, judgment, decree, injunction or common law pertaining in any way to the protection of human health or the environment, including without limitation, the Resource Conservation and Recovery Act, the Comprehensive Environmental Response, Compensation and Liability Act, the Toxic Substances Control Act, and any similar or comparable state or local law.

The term "Hazardous Substance" means any hazardous, toxic, radioactive or infectious substance, material or waste as defined, listed or regulated.

By acceptance of this deed, Grantee agrees to and does hereby release Grantor from any claims for damages, costs, attorneys fees or other claims made by adjoining or underlying landowners to the properties covered by this conveyance and indemnify Grantor pursuant to paragraph 7 of the Offer to Purchase Agreement, between Grantor and Grantee, dated April 15, 1997

TO HAVE AND TO HOLD the same unto the said Grantee, its successors and assigns,

forever.

IN WITNESS WHEREOF, the said Grantor caused this instrument to be signed by its authorized representative, attested by its Assistant Secretary, and its corporate seal to be affixed hereto on the 23rd day of April 1997.

THE BURLINGTON NORTHERN AND SANTA FE RAILWAY COMPANY


ames J. Ozfeil

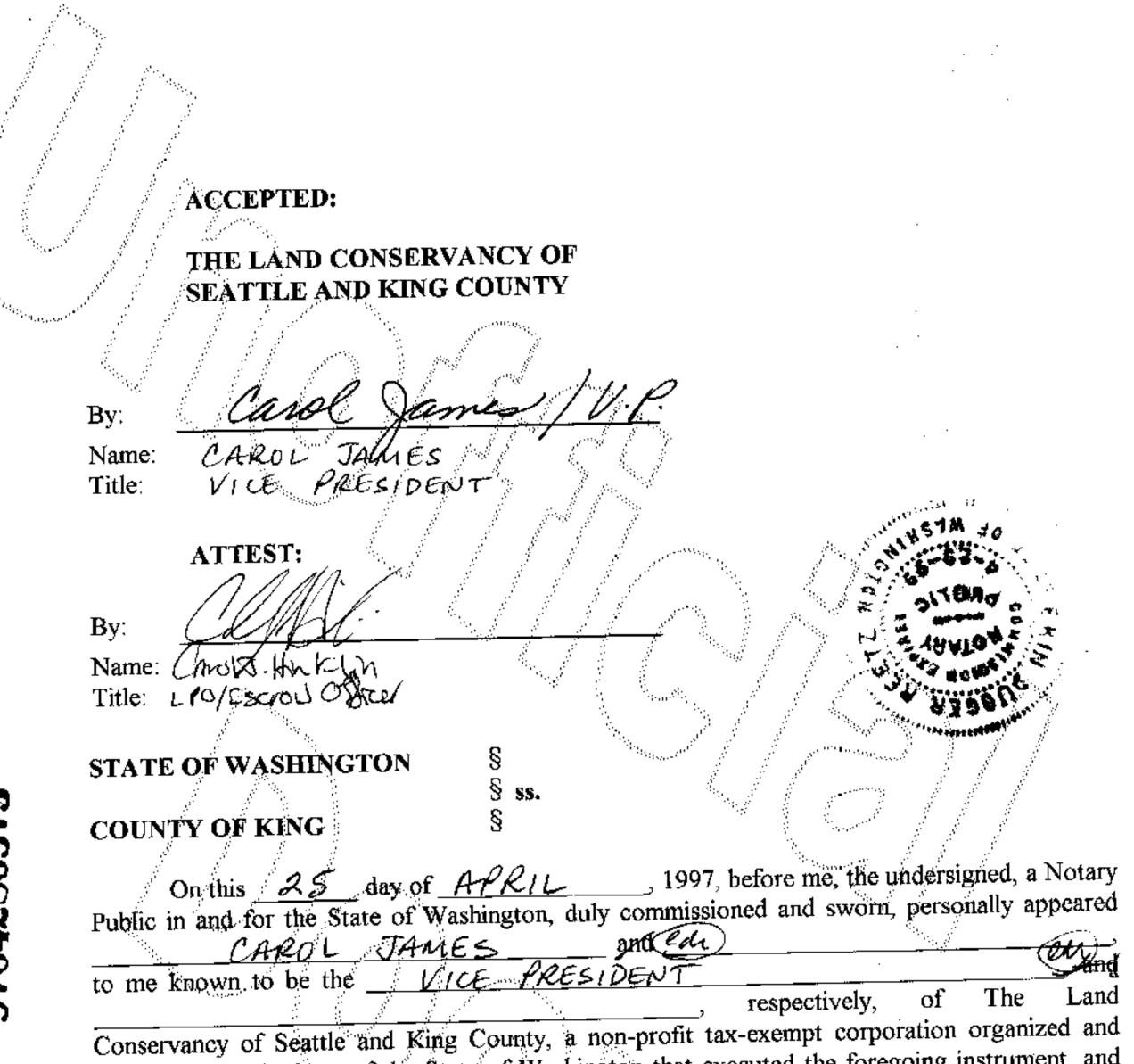
Vice President Property & Facility Management

ATTEST:

By:

Margaret/R. Aclin Assistant Secretary





9704280575

existing under the laws of the State of Washington that executed the foregoing instrument, and acknowledged the said instrument to be the free and voluntary act and deed of said corporation, for the uses and purposes therein mentioned, and on oath stated that they are authorized to execute the said instrument and that the seal affixed is the corporate seal of said corporation.

Witness my hand and official seal hereto affixed the day and year first above written.

rin Durmen Notary Public in and for the State of Washingto Residing at: Slat My appointment expires: 4 - 29

BNSF 00016 REDMOND TO ISSAQUAH, WA

STATE OF TEXAS

COUNTY OF TARRANT

§

8

§ ss.

Witness my hand and official seal hereto affixed the day and year first above written.

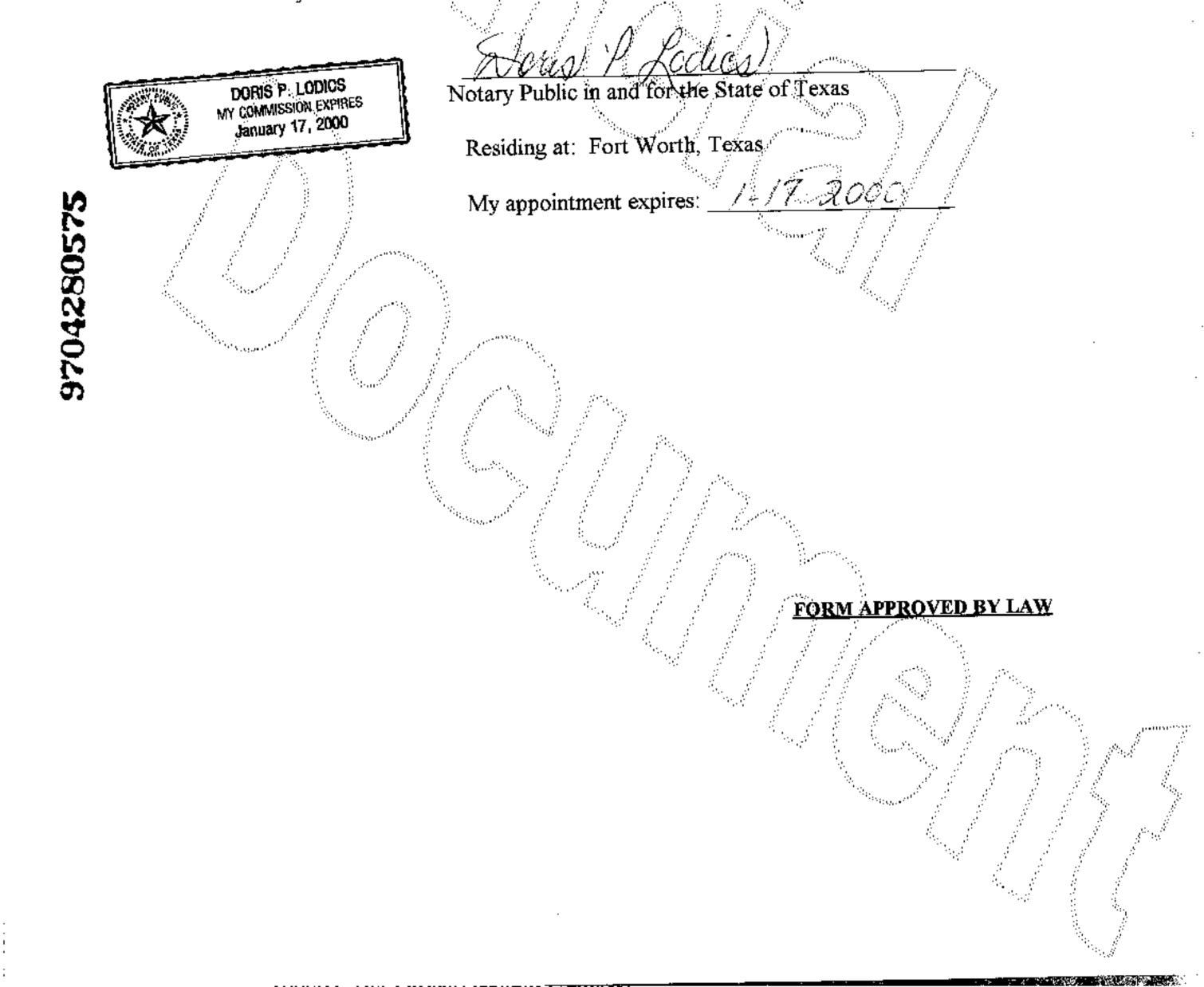


EXHIBIT "A"

Quitclaim Deed from The Burlington Northern and Santa Fe Railway Company to The Land Conservancy of Scattle and King County, dated April 23, 1997, Pages 1 through 8.

All that portion of The Burlington Northern and Santa Fe Railway Company's (formerly Northern Pacific Railway Company) Snoqualmie Branch Line right of way, varying in width on each side of said Railway Company's Main Track centerline, as now located and constructed between Redmond (Milepost 7.3) to Issaquah (Milepost 19.75), King County Washington, more particularly described as follows, to-wit:

All that portion of said Railway Company's 100.0 foot wide Branch line right of way, being 50.0 fact wide on each side of said Main Track centerline upon, over and across the S½NE¼ and the E½SE¼ of Section 12, Township 25 North, Range 5 East, Government Lots 3 and 4 of Section 7, and Government Lots 1,2,3, and 4 of Section 18, all in Township 25 North, Range 6 East, bounded on the Northwest by the West line of said S½NE¼ of Section 12, Township 25 North, Range 5 East, and bounded on the South by the South line of said Government Lot 4 of Section 18, Township 25 North, Range 6 East, also,

All that portion of said Railway Company's 50.0 foot wide Branch Line right of way, being 25.0 feet wide on each side of said Main Track centerline upon, over and across Government Lot 5 of said Section 18, and Government Lot 1 of Section 19, all in Township 25 North, Range 6 East, bounded on the North by the North line of said Government Lot 5 of Section 18, and bounded on the South by the South line of said Government Lot 1 of Section 19, also,

All that portion of said Railway Company's 100.0 foot wide Branch Line right of way, being 50.0 feet wide on each side of said Main Track centerline upon, over and across Government Lot 2 of said Section 19, Government Lots 1, 2, 3, 4 of Section 20 and Government Lots 1 and 2 of Section 29, all in Township 25 North, Range 6 East, bounded on the North by the North line of said Government Lot 2 of Section 19, and bounded on the South by the South line of said Government Lot 2 of Section 29, **EXCEPTING THEREFROM**, that portion described in Quitclaim Deed from Burlington Northern Railroad Company to Donald and Eleanor Stahl dated April 19, 1994, being the Westerly 25.0 feet of said 100.0 foot wide right of way, lying between two lines drawn concentric with and distant, respectively, 25.0 feet and 50.0 feet Westerly, as measured radially from said Main Track centerline, bounded by two lines drawn parallel with and distant, respectively, 900.0 feet and 1,000.0 feet North, as measured at right angles from the South line of said Government Lot 2 of Section 29, site of said Government Lot 2 of Section 20, feet and 1,000.0 feet North, as measured at right angles from the South line of said Government Lot 2 of Section 29; elso, All of Lots 1 through 68, inclusive, Block 9, according to the plat of the Town of Inglewood, as recorded in Volume 3 of Plat Books, page 169, records of King County, Washington, lying Westerly of a line drawn parallel with and 50.0 feet Easterly, as measured at right angles from said Main Track centerline, also,

Those portions of Lots 19, 20, 21, 22, 23 and 24, Block 6, according to the plat of the Town of Inglewood, as recorded in Volume 3 of Plat Books, page 169, records of King County, Washington, lying Westerly of a line drawn concentric with and distant 50.0 feet Easterly, as measured radially from said Main Track centerline; also,

Those portions of Lots 1 through 22, inclusive, Block 4, Lots 1 through 22, inclusive, Block 5, and Lots 11 through 22, inclusive, Block 3, all according to the plat of the Town of Inglewood, as recorded in Volume 3 of Plat Books, page 169, records of King County, Washington, lying Easterly of a line drawn parallel and concentric with and distant 50.0 feet Westerly, as measured at right angles and radially from said Main Track centerline; also,

Those portions of Lots 1, 2 and 8, Block 3, according to said plat of the Town of Inglewood, King County, Washington, lying Easterly of a line drawn parallel and concentric with and distant 50.0 feet Westerly, as measured at right angles and radially from said Main Track centerline; also,

Those portions of Lots 9, 10, 12, 13, 16, 17, 18, 19, 20, 21 and 22, Block 2, according to said plat of the Town of Inglewood, King County, Washington, lying Easterly of a line drawn parallel and concentric with and distant 50.0 feet Westerly, as measured at right angles and radially from said Main Track centerline; also,

All of Lots 1 through 41, Block 14, according to said plat of the Town of Inglewood, King County, Washington, EXCEPTING THEREFROM, those portions of said Lots 26 through 41 lying Easterly of a line drawn parallel and concentric with and distant 50.0 feet Easterly, as measured at right angles and radially from said Main Track centerline, ALSO, EXCEPTING THEREFROM, those portions of said Lots 9, 10 and 11, lying Westerly of a line drawn concentric with and distant 25.0 feet Westerly, as measured radially from said Main Track centerline, ALSO, EXCEPTING THEREFROM, those portions of Lots 18 through 27 lying Westerly of a line drawn concentric with and distant 25.0 feet Westerly, as measured radially from said Main Track centerline, ALSO, EXCEPTING THEREFROM, those portions of Lots 28 and 29 sold to John and Elizabeth Hayden by Quitclaim Deed filed for record as King County Recording No. 9212311137 in and for said County, ALSO, EXCEPTING THEREFROM, those portions of Lots 24 and 25, lying Easterly of a line drawn

Page 2 of 8

concentric with and distant 25.0 feet Easterly, as measured radially from said Main Track centerline; also,

Those portions of Lots 0 through 7, inclusive, and Lots 11 through 16, inclusive, Block 1, according to said plat of the Town of Inglewood, King County, Washington, lying Easterly of a line drawn parallel and concentric with and distant 50.0 feet Westerly, as measured at right angles and radially from said Main Track centerline; also,

That portion, if any, of said Railway Company's Branch Line right of way lying Westerly of Lots 1 through 68, Block 9, Lots 19 through 24, Block 6, and Lots 1 through 41, Block 14; and lying Easterly of Lots 1 through 22, Block 4, Lots 1 through 22, Block 5, Lots 1 through 22, Block 3, Lots 1 through 22, Block 2, and Lots 0 through 20, Block 1, Town of Inglewood, as recorded in Volume 3 of Plats, page 169, records of King County, Washington, bounded on the North and South by the North and South lines of said Town of Inglewood; also

All that portion of said Railway Company's 100.0 foot wide Branch Line right of way, being 50.0 feet wide on each side of said Main Track centerline upon, over and across Government Lots 1, 2, 3 and 4 and the NE½SW½ of Section 32, Government Lot 2 of Section 31, all in Township 25 North, Range 6 East, and Government Lots 1, 2 and 3 and the NW½NE½SE¼ of Section 6, Township 24 North, Range 6 East, bounded on the North by the North line of said Section 32, Township 25 North, Range 6 East, and bounded on the South by the South line of said Government Lot 3 of Section 6, Township 24 North, Range 6 East, EXCEPTING THEREFROM, that portion sold to Arthur and Sallyann Holmboe by Quitclaim Deed dated August 17, 1994, described as follows:

Commencing at the Northeast corner of said Government Lot 1 of Section 32; thence West along the North line of said Government Lot 1 a distance of 91.75 feet to the Westerly line of said 100.0 foot wide Branch Line right of way; thence South 06° 23' 29" West along said Westerly line 932.07 feet to the True Point of Beginning; thence continuing South 06° 23' 29" West along said Westerly line 143.20 feet; thence South 89° 17' 01" East 25.12 feet to a point being 25.0 feet Westerly, as measured at right angles from said Main Track centerline, thence North 06° 23' 29" East 143.20 feet; thence North 89° 17' 01" West 25.12 feet to the True Point of Beginning.

ALSO, EXCEPTING THEREFROM, that portion of the hereinabove described 100.0 foot wide Branch Line right of way, situated in said Government Lot 3 of Section 6, Township 24 North, Range 6 East, sold to Patrick and Vicki Burns by Quitclaim Deed filed for record September 18, 1996, as King County Recording No. 9701221277 described as follows: Commencing at an iron stake at the intersection of the centerline of a private road with the shoreline of Lake Sammamish as shown on blueprint filed with deed recorded under King County Recording No. 1748265, said iron stake marking the Northwest corner of a tract of land conveyed to W. C. Dahl by deed recorded under King County Recording No. 2808278; thence South 61° 02' East to the Northwesterly line of the hereinabove described 100.0 foot wide Branch Line right of way; thence Southwesterly along said Northwesterly line on a curve concave to the Southeast having a radius of 766.78 feet a distance of 51.27 feet to the True Point of Beginning; thence continuing Southwesterly along said Northwesterly line 50.59 feet; thence South 61° 02' East 25 feet, more or less, to a point being 25.0 feet Northwesterly, as measured radially from said Main Track centerline; thence Northeasterly along a curve concave to the Southeast having a radius of 741.78 feet and concentric with said Main Track centerline to a point which bears South 61° 02' East from the True Point of Beginning; thence North 61° 02' West 25 feet, more or less, to the True Point of Beginning; thence North 61° 02' West 25 feet, more or less, to the True Point of Beginning; thence North 61° 02' West 25 feet, more or less, to the True Point of Beginning; thence North 61° 02'

ALSO,

All that portion of said Railway Company's 200.0 foot wide Branch Line right of way, being 100.0 feet wide on each side of said Main Track centerline upon, over and across Government Lot 4 of said Section 6, Township 24 North, Range 6 East, bounded on the North and South by the North and South lines of said Government Lot 4; also,

All that portion of said Railway Company's 50.0 foot wide Branch Line right of way, being 25.0 feet wide on each side of said Main Track centerline upon, over and across Government Lot 1 of Section 7, Township 24 North, Range 6 East, bounded on the North and South by the North and South lines of said Government Lot 1; also,

All that portion of said Railway Company's 100.0 foot wide Branch Line right of

way, being 50.0 feet wide on each side of said Main Track centerline upon, over and across Government Lot 2 of said Section 7, Township 24 North, Range 6 East, bounded on the North by the North line of said Government Lot 2, and bounded on the Southeast by the hereinafter described "Line A", EXCEPTING THEREFROM, the Westerly 30.0 feet of said 100.0 foot wide Branch Line right of way across Tract 6, Lake Sammamish Waterfront Tracts to Monohan, according to the plat thereof, lying between two lines drawn concentric with and distant, respectively, 20.0 feet and 50.0 feet Westerly, as measured radially from said Main Track centerline, ALSO, EXCEPTING THEREFROM, the Westerly 30.0 feet of said 100.0 foot wide Branch Line right of way across Tracts 9 and 10, Lake Sammamish Waterfront Tracts to Monohan, according to the plat thereof, lying between two lines drawn parallel with and distant, respectively, 20.0

Page 4 of 8

feet and 50.0 feet Westerly, as measured at right angles from said Main Track centerline, ALSO, EXCEPTING THEREFROM, the Southwesterly 25.0 feet and the Northeasterly 25.0 feet of said 100.0 foot wide Branch Line right of way, lying between lines drawn parallel and concentric with and distant, respectively, 25.0 feet and 50.0 feet from and on each side of said Main Track centerline, lying within the following described tract of land:

Commencing at the East quarter corner of said Section 7; thence South 00° 10' East along the East line of said Section 7 a distance of 74.4 feet to the present meander post on the shore of Lake Sammamish; thence North 79° 51' West 490.0 feet; thence North 68° 30' West 177 4 feet; thence North 54° 45' West 298.6 feet; thence North 52° 23' West 208.4 feet to a post set on the shore of Lake Sammamish; thence North 43° 33' West 187.68 foct; thence North 48° 00' East 40.60 feet to a point on the Southwesterly line of the hereinabove described 100.0 foot wide Branch Line right of way and the True Point of Beginning; thence continuing North 48° 00' East 102.10 feet to a point on the Northeasterly line of the hereinabove described 100.0 foot wide Branch Line right of way; thence Northwesterly along said Northeasterly right of way line on a curve concave to the Northeast having a radius of 744.27 feet, central angle of 02° 45' 57" a distance of 35.93 feet; thence North 26° 48' 39" West, tangent to said curve, 100.07 feet; thence South 48° 00' West 103.62 feet to said Southwesterly right of way line; thence South 26° 48' 39" East along said Southwesterly right of way line 72.92 feet to a point of curve; thence Southeasterly along a tangential curve concave to the Northeast having a radius of 844.27 fest a distance of 62.72 feet to the True Point of Beginning.

"Line A" Description

Commencing at the East quarter corner of said Section 7; thence South 00° 10' East along the East line of said Section 7 a distance of 74.4 feet to the present meander post on the shore of Lake Sammaniah; thence North 79° 51' West 490.0 feet; thence North 68° 30' West 177.4 feet; thence North 54° 45' West 147.7 feet to the True Point of Beginning; thence North 10° 35' East to the intersection with the Southerly line of the "Issaquah to Redmond" County Road and there terminating.

ALSO,

All of said Railway Company's Branch Line right of way, varying in width on each side of said Main Track centerline upon, over and across said Government Lot 2 of Section 7, Township 24 North, Range 6 East, described as follows:

Beginning at the intersection with a line drawn concentric with and distant 50.0 feet Northeasterly, as measured radially from said Main Track centerline with the hereinabove described "Line A"; thence Southeasterly along the last described concentric line 72 feet, more or less, to the intersection with a line drawn parallel with and distant 70.0 feet Easterly, as measured at right angles from said "Line A"; thence South 10° 35" West along the last described parallel line to a point being 25.0 feet Northeasterly, as measured radially from said Main Track centerline; thence Southeasterly along a line drawn concentric with and 25.0 feet Northeasterly, as measured radially from said Main Track centerline 145 feet, more or less, to the intersection with the hereinafter described "Line B"; thence North 10° 35" East along said hereinafter described "Line B" to a point being 50.0 feet Northeasterly, as measured radially from said Main Track centerline; thence Southeasterly along a line drawn concentric with and 50.0 feet Northeasterly, as measured radially from said Main Track centerline 19 feet, more or less, to the intersection with a line drawn parallel with and distant 54.79 feet Westerly, as measured at right angles from the hereinafter described "Line C"; thence South 12°35' 40" West along the last described parallel line 18 feet, more or less, to a point being 36.0 feet Northeasterly, as measured radially from said Main Track centerline; thence Southeasterly along a line. drawn concentric with and 36.0 feet Northeasterly, as measured radially from said Main Track centerline 52 feet, more or less, to the intersection with the hereinafter described "Line C"; thence North 12° 35' 40" East along said "Line C" to a point being 50.0 feet Northeasterly, as measured radially from said Main Track centerline; thence Southeasterly along a line drawn concentric and parallel with and 50.0 feet Northeasterly, as measured radially and at right angles from said Main Track conterline 490 feet, more or less, to the East line of said Section 7; thence South 00° 10' East along said East line 68 feet, more or less, to a point being 15.0 feet Southerly, as measured radially from said Main Track centerline; thence Westerly along a line drawn concentric and parallel with and 15.0 feet Southerly, as measured radially and at right angles from said Main Track centerline 221 feet, more or less, to the intersection with the hereinafter described "Line D"; thence South 10° 35' West along the hereinafter described "Line D" to a point being 50.0 feet Southerly, as measured at right angles from said Main Track centerline; thence Westerly along a line drawn parallel and concentric with and distant 50.0 feet Southerly, as measured at right angles and radially from said Main Track centerline 280 feet, more or less, to the intersection with the hereinafter described "Line C"; thence North 12° 35' 40" East along said hereinafter described "Line C" to a point being 18.0 feet Southerly, as measured radially from said Main Track centerline; thence Westerly along a line drawn concentric with said Main Track centerline 54 feet, more or less, to the intersection with a line drawn parallel with and distant 54.79 feet Westerly, as measured at right angles from the hereinafter described "Line C"; thence South 12° 35' 40" West along the last described parallel line to a point being 50.0 feet Southwesterly, as measured radially from said Main Track centerline; thence Westerly along a line drawn concentric with said Main

9704280575

Page 6 of 8

Track centerline 18 feet, more or less, to the intersection with the hereinafter described "Line B"; thence North 10° 35' East along the hereinafter described "Line B" to the intersection with a line drawn concentric with and distant 15.0 feet Southwesterly, as measured radially from said Main Track centerline; thence Northwesterly along the last described concentric line 220 feet, more or less, to the intersection with the hereinabove described "Line A"; thence North 10° 35' East along said "Line A" 68 feet, more or less, to the Point of Beginning,

"Line B" Description

Commencing at the East quarter corner of said Section 7; thence South 00° 10' East along the East line of said Section 7 a distance of 74.4 feet to the present meander post on the shore of Lake Sammamish; thence North 79° 51' West 490.0 feet; thence North 68° 30' West 97.1 feet to the True Point of Beginning; thence North 10° 35' East to the intersection with the Southerly line of the "Issaquah to Redmond" County Road and there terminating.

"Line C" Description

9704280575

Commencing at the East quarter corner of said Section 7; thence South 00° 10' East along the East line of said Section 7 a distance of 74.4 feet to the present meander post on the shore of Lake Sammamish; thence North 79° 51' West 490.0 feet; thence North 68° 30' West 30.81 feet to the True Point of Beginning; thence North 12° 35' 40" East 189.7 feet to the intersection with the Southerly line of the "Issaquah to Redmond" County Road and there terminating.

"Line D" Description

Commencing at the East quarter corner of said Section 7; thence South 00° 10' East along the East line of said Section 7 a distance of 74.4 feet to the present meander post on the shore of Lake Sammamish; thence North 79° 51' West 237.1 feet to the True

Point of Beginning; thence North 10° 35' East 100 feet, more or less, to the intersection with the Southerly line of the "Issaquah to Redmond" County Road and there terminating

ALSO,

All that portion of said Railway Company's 200.0 foot wide Branch line right of way, being 100.0 feet wide on each side of said Main Track centerline upon, over and across Government Lot 1 and the SW'4SW'4NW'4 of Section 8, Township 24 North, Range 6 East, bounded on the Northwest by the West lines of said Government Lot 1 and the SW'4SW'4NW'4, and bounded on the Southeast by the East line of said Government Lot 1; also, All that portion of said Railway Company's 100.0 foot wide Branch Line right of way, being 50.0 feet wide on each side of said Main Track centerline upon, over and across Government Lot 2 of said Section 8, Government Lots 1, 2 and 3 of Section 17, Government Lots 1 and 2 and the E½SW¼ of Section 16, the E½NE¼NW¼ and the E½ of Section 21, the E½E¼ of Section 28, the W½W½SW¼ of Section 27, and the N½N½ NW¼NW¼ of Section 34, all in Township 24 North, Range 6 East, bounded on the Northwest by the West line of said Government Lot 2 of Section 8, and bounded on the South by the South line of Mill Street in the City of Issaquah, Washington, said Main Track centerline being 404.1 feet East of the Southwest corner of said Section 27; also,

An additional parcel of land lying contiguous with and Westerly of the hereinabove described 100.0 foot wide Branch Line right of way, situated in the SW1/SW1/4 of said Section 27, Township 24 North, Range 6 Bast, described as follows:

Beginning at the point of intersection of the North line of Mill Street with the East line of Front Street in the Town of Issaquah, Washington, said point being 30.0 feet North and 30.0 feet East of the Southwest corner of said SW1/SW1/4 of said Section 27; thence South 87° 40' 12" East along the North line of Mill Street 60 feet, more or less, to a point being 50.0 feet Southeasterly, as measured radially from said Railway Company's Old Mine Track centerline (now removed), as originally located and constructed; thence Northeasterly along a line drawn concentric with said Old Mine Track centerline, along a curve concave to the Northwest having a radius of 624 feet, more or less, a distance of 150 feet, more or less, to the intersection with a line drawn parallel with and distant 150.0 feet North of the South line of said Section 27; thence South 87° 40' 12" East along the last described parallel line 135 feet, more or less, to the Westerly line of the hercinabovo described 100.0 foot wide Branch Line right of way; thence North 14° 59' 12" West along said Westerly right of way line 580 feet, more or less, to a point being 50.0 feet Southwesterly, as measured at right angles from said Main Track centerline at a point being 756.4 feet Northwesterly, as measured along said Main Track centerline from the South line of said Section 27, thence Southeasterly, Southerly and Southwesterly along a line drawn concentric with and distant 50.0 feet Westerly, as measured radially from said Old Mine Track centerline, and along the Easterly lines of Lots 6 through 14, inclusive, Schmidt's 1st Addition to Issaquah, Washington, a distance of 525 feet, more or less, to the most Northerly corner of that certain parcel of land described in Quitclaim Deed from Burlington Northern Railroad Company to Nathan and Jean Thomas dated March 2, 1984; thence South 60° 15' 51" East along the Northeasterly line of said Thomas parcel 47.71 feet; thence South 32° 38' 18" West 74.0 feet; thence South 38° 03' 24" West 80 feet, more or less, to the East line of Front Street; thence South along said East line 16 feet, more or less, to the True Point of Beginning.

u di Xeel Mur

EXHIBIT 2



1213 SUBURA AUDO NUMBRAND IN 100 201-810080

08/18/98U

E1638991

Recording Requested By And When Recorded Mail To:

King County Water and Lands Resources Division Office of Open Space 506 Second Avenue, Suite 708 Seattle, WA 98104

QUITCLAIM DEED

Grantor [Seller]: The Land Conservancy of Seattle and King County, a non-profit corporation

Grantee [Buyer]: King County, a political subdivision of the State of Washington Legal Description (abbreviated): Portions of Section 12, T.25N., R.5E.; Sections 7, 18, 19, 20, 29, 31 and 32, T.25N., R.6E.; blocks 1, 2, 3, 4, 5, 6, 9 and 14, Town of Inglewood, Vol. 3, Pg. 169; Sections 6, 7, 8, 16, 17, 21 and 28, T.24N. D. (E. Tr. 15, 10, Mason's Lakeside, Vol. 37, Pg. 55)

T.24N., R.6E.; Tr. 15-19, Mason's Lakeside, Vol. 37, Pg. 55

Additional legal(s) on: Pages 5 through 12

980918125

Assessor's Tax Parcel ID#: 202506-9023-05, 122505-9265-03, 292506-9007-06, 072506-9126-08, 212406-9020-08, 082406-9021-04, 272406-9203-01, 172406-9007-01, 182506-9015-09, 062406-9013-06, 322506-9015-01, 162406-9017-00,

Project [Area]: East Lake Sammamish Trail

THE LAND CONSERVANCY OF SEATTLE AND KING COUNTY, a non-profit corporation organized and existing under the laws of the State of Washington, with its principal office at 615 Second, Avenue, Suite 525, Seattle, Washington 98104, hereinafter called "Grantor," for and in consideration of Ten and No/100 Dollars (S10.00) and other good and valuable consideration, in hand paid, conveys and quitclaims, without any covenants of warranty whatsoever and without recourse to the Grantor, its successors or assigns, to KING COUNTY, WASHINGTON, a political subdivision of the State of Washington with its principal office at 506 Second Avenue, Seattle, Washington 98104, hereinafter called "Grantee," all its right, title and interest, if any, in the rail line and rail line corridor situate between Milepost 7.30 near Redmond and Milepost 18.2 near Issaquah, King County, State of Washington, together with all after acquired title of Grantor therein, described more particularly in Exhibit "A", consisting of eight pages, attached hereto and made a part hereof.

BBODTE-TS23 01:54:00 MM KINC COUNTY RECORDS DOS THS

SUBJECT, however, to all existing interests, including but not limited to all reservations, rights-of-way and easements of record or otherwise.

TO HAVE AND TO HOLD the same unto the said Grantee, its successors and assigns, forever.

IN WITNESS WHEREOF, the said Grantor caused this instrument to be signed by its authorized representative.

> THE LAND CONSERVANCY OF SEATTLE AND KING COUNTY

Carol Jame

President

STATE OF WASHINGTON)

COUNTY OF KING

On this $B^{\underline{K}}$ day of $\underline{SEPTEMBEL}$, 1998, before me, the undersigned, a Notary Public in and for the State of Washington, duly commissioned and sworn, personally appeared \underline{CAROL} , \underline{SAMES} , to me known to be the $\underline{PRESIDENT}$ of The Land Conservancy of Seattle and King County, a non-profit tax-exempt corporation organized and existing under the laws of the State of Washington that executed the foregoing instrument, and acknowledged the said instrument to be the free and voluntary act and deed of said corporation, for the uses and purposes therein mentioned, and on oath stated that she was authorized to execute the said instrument and that the seal affixed is the corporate seal of said corporation.

·) ss.

9809181252

Witness my hand and official seal hereto affixed the day and year first above

written.

(Typed or printed name) NOTARY PUBLIC in and for the State of Washington, residing at $\underline{SEATTCE}$ My appointment expires <u>06-09-2001</u>

(Signature)

CCEPTED:

RON

Зy

Name:

Title:

KING COUNTY, WASHINGTON

STATE OF WASHINGTON

KING COU

COUNTY OF

On this 18° day of, before me personally appeared, to me known to be the <u>Ronald C.Sino</u> of KING COUNTY, WASHINGTON, the political subdivision that executed the within and foregoing instrument, and acknowledged said instrument to be the free and voluntary act and deed of said entity, for the uses and purposes therein mentioned, and on oath stated that _____ was authorized to execute said instrument.

Execut

In witness whereof I have hereunder set my hand and affixed my official seal the day and year first above written.

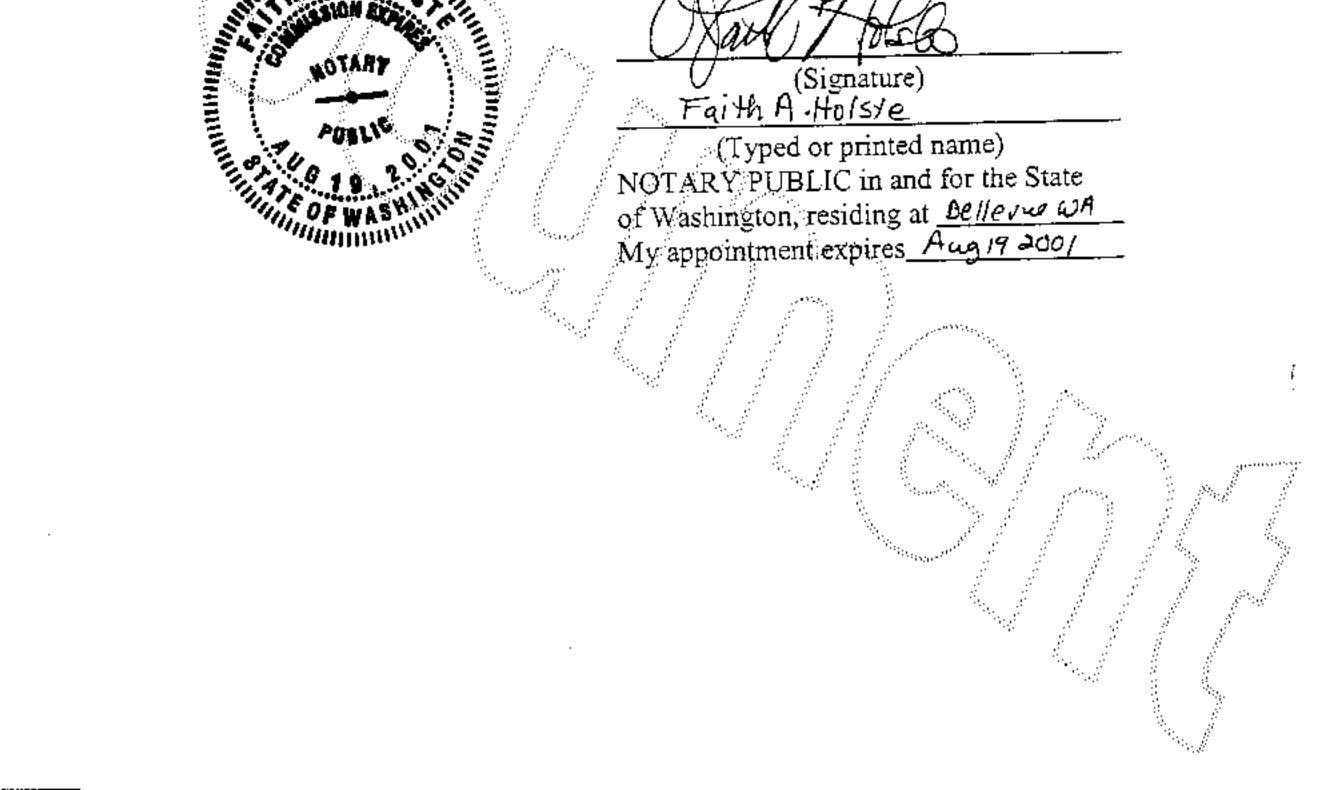


EXHIBIT "A"

Quitclaim Deed from The Land Conservancy of Seattle & King County to King County, Washington

All that portion of The Burlington Northern and Santa Fe Railway Company's (formerly Northern Pacific Railway Company) Snoqualmie Branch Line right of way, varying in width on each side of said Railway Company's Main Track centerline, as now located and constructed between Redmond (Milepost 7.3) to Issaquah (Milepost 18.2), King County, Washington, more particularly described as follows, to-wit:

All that portion of said Railway Company's 100.0 foot wide Branch line right of way, being 50.0 feet wide on each side of said Main Track centerline upon, over and across the S½NE¼ and the E½SE¼ of Section 12, Township 25 North, Range 5 East, Government Lots 3 and 4 of Section 7, and Government Lots 1, 2, 3, and 4 of Section 18, all in Township 25 North, Range 6 East, bounded on the Northwest by the West line of said S½NE¼ of Section 12, Township 25 North, Range 5 East, and bounded on the South by the South line of said Government Lot 4 of Section 18, Township 25 North, Range 6 East, also,

All that portion of said Railway Company's 50.0 foot wide Branch Line right of way, being 25.0 feet wide on each side of said Main Track centerline upon, over and across Government Lot 5 of said Section 18, and Government Lot 1 of Section 19, all in Township 25 North, Range 6 East, bounded on the North by the North line of said Government Lot 5 of Section 18, and bounded on the South by the South line of said Government Lot 1 of Section 19, also,

All that portion of said Railway Company's 100.0 foot wide Branch Line right of way, being 50.0 feet wide on each side of said Main Track centerline upon, over and across Government Lot 2 of said Section 19, Government Lots 1, 2, 3, 4 of Section 20 and Government Lots 1 and 2 of Section 29, all in Township 25 North, Range 6 East, bounded on the North by the North line of said Government Lot 2 of Section 19, and bounded on the South by the South line of said Government Lot 2 of Section 29, EXCEPTING THEREFROM, that portion described in Quitelaim Deed from Burlington Northern Railroad Company to Donald and Eleanor Stahl dated April 19, 1994, being the Westerly 25.0 feet of said 100.0 foot wide right of way, lying between two lines drawn concentric with and distant, respectively, 25.0 feet and 50.0 feet Westerly, as measured radially from said Main Track centerline, bounded by two lines drawn parallel with and distant, respectively, 900.0 feet and 1,000.0 feet North, as measured at right angles from the South line of said Government Lot 2 of Section 29; ALSO EXCEPTING THEREFROM, that portion of Government Lot 4 in Section 20, Township 25 North, Range 6 East, described as follows: beginning at the northeast corner of said Government Lot 4, thence North 89°18'33" West, along the north line of said Government Lot 4, a distance of 1200.34 feet to a point of intersection with the west margin of the Northern Pacific Railroad right of way; thence South 26°23'06" east, along

9809181252

said west margin, 249.98 feet to the true point of beginning; thence continuing South 26°23"06" East, along said west margin 60 feet; thence North 63° 36' 54" east, 25 feet; thence North 26°23'06" West, 60 feet, to a point which bears North 63°36'54" east from the true point of beginning; thence South 63°36'54" west to the true point of beginning; ALSO EXCEPTING THEREFROM, that portion of Government Lot 4 in Section 20, Township 25 North, Range 6 East, described as follows: beginning at the northeast corner of said Government Lot 4, thence north 89° 18' 33" west, along the north line of said Government Lot 4, a distance of 1200.34 feet to a point of intersection with the west margin of the Northern Pacific Railroad right of way; thence South 26° 23' 06" east, along said west margin, 309.98 feet to the true point of beginning; thence continuing South 26°23"06" East, along said west margin 84.95 feet; thence North 63° 36' 54" east, 25 feet; thence North 26°23'06" West, 84.95 feet, to a point which bears North 63° 36' 54" east, of 54" east, 30° 36' 54" east from the true point of beginning; thence South 63° 36' 54" west to the true point of beginning; also,

All of Lots 1 through 68, inclusive, Block 9, according to the plat of the Town of Inglewood, as recorded in Volume 3 of Plat Books, page 169, records of King County, Washington, lying Westerly of a line drawn parallel with and 50.0 feet Easterly, as measured at right angles from said Main Track centerline, also,

Those portions of Lots 19, 20, 21, 22, 23 and 24, Block 6, according to the plat of the Town of Inglewood, as recorded in Volume 3 of Plat Books, page 169, records of King County, Washington, lying Westerly of a line drawn concentric with and distant 50.0 feet Easterly, as measured radially from said Main Track centerline; also,

Those portions of Lots 1 through 22, inclusive, Block 4, Lots 1 through 22, inclusive, Block 5, and Lots 11 through 22, inclusive, Block 3, all according to the plat of the Town of Inglewood, as recorded in Volume 3 of Plat Books, page 169, records of King County, Washington, lying Easterly of a line drawn parallel and concentric with and distant 50.0 feet Westerly, as measured at right angles and radially from said Main Track centerline; also,

Those portions of Lots 1, 2 and 8, Block 3, according to said plat of the Town of Inglewood, King County, Washington, lying Easterly of a line drawn parallel and concentric with and distant 50.0 feet Westerly, as measured at right angles and radially from said Main Track centerline; also,

Those portions of Lots 9, 10, 12, 13, 16, 17, 18, 19, 20, 21 and 22, Block 2, according to said plat of the Town of Inglewood, King County, Washington, lying Easterly of a line drawn parallel and concentric with and distant 50.0 feet Westerly, as measured at right angles and radially from said Main Track centerline, also,

All of Lots 1 through 41, Block 14, according to said plat of the Town of Inglewood, King County, Washington, EXCEPTING THEREFROM, those portions of said Lots 26 through 41 lying Easterly of a line drawn parallel and concentric with and distant 50.0 feet Easterly, as measured at right angles and radially from said Main Track

centerline, ALSO, EXCEPTING THEREFROM, those portions of said Lots 9, 10 and 11, lying Westerly of a line drawn concentric with and distant 25.0 feet Westerly, as measured radially from said Main Track centerline, ALSO, EXCEPTING THEREFROM, those portions of Lots 18 through 27 lying Westerly of a line drawn concentric with and distant 25.0 feet Westerly, as measured radially from said Main Track centerline, ALSO, EXCEPTING THEREFROM, those portions of Lots 28 and 29 sold to John and Elizabeth Hayden by Quitclaim Deed filed for record as King County Recording No. 9212311137 in and for said County, ALSO, EXCEPTING THEREFROM, those portions of Lots 24 and 25, lying Easterly of a line drawn concentric with and distant 25.0 feet Easterly, as measured radially from said Main Track centerline, ALSO, EXCEPTING 7 a line drawn for said County, ALSO, EXCEPTING 7 a line drawn concentric with and distant 25.0 feet Easterly, as measured radially from said Main Track centerline, also,

Those portions of Lots 0 through 7, inclusive, and Lots 11 through 16, inclusive, Block 1, according to said plat of the Town of Inglewood, King County, Washington, lying Easterly of a line drawn parallel and concentric with and distant 50.0 feet Westerly, as measured at right angles and radially from said Main Track centerline; also,

That portion, if any, of said Railway Company's Branch Line right of way lying Westerly of Lots 1 through 68, Block 9, Lots 19 through 24, Block 6, and Lots 1 through 41, Block 14; and lying Easterly of Lots 1 through 22, Block 4, Lots 1 through 22, Block 5, Lots 1 through 22, Block 3, Lots 1 through 22, Block 2, and Lots 0 through 20, Block 1, Town of Inglewood, as recorded in Volume 3 of Plats, page 169, records of King County, Washington, bounded on the North and South by the North and South lines of said Town of Inglewood; also

All that portion of said Railway Company's 100.0 foot wide Branch Line right of way, being 50.0 feet wide on each side of said Main Track centerline upon, over and across Government Lots 1, 2, 3 and 4 of the NE¼SW¼ of Section 32, Government Lot 2 of Section 31, all in Township 25 North, Range 6 East, and Government Lots 1, 2 and 3 and the NW¼NE¼SE¼ of Section 6, Township 24 North, Range 6 East, bounded on the North by the North line of said Section 32, Township 25 North, Range 6 East, and bounded on the South by the South line of said Government Lot 3 of Section 6, Township 24 North, Range 6 East, EXCEPTING THEREFROM, that portion sold to Arthur and Sallyann Holmboe by Quitclaim Deed dated August 17, 1994, described as follows:

Commencing at the Northeast corner of said Government Lot 1 of Section 32; thence West along the North line of said Government Lot 1 a distance of 91.75 feet to the Westerly line of said 100.0 foot wide Branch Line right of way; thence South 06°23'29" West along said Westerly line 932.07 feet to the True Point of Beginning; thence continuing South 06°23'29" West along said Westerly line 143.20 feet; thence South 89°17'01" East 25.12 feet to a point being 25.0 feet Westerly, as measured at right angles from said Main Track centerline, thence North 06°23'29" East 143.20 feet; thence North 89°17'01" West 25.12 feet to the True Point of Beginning.

ALSO EXCEPTING THEREFROM, that portion of Government Lot 1, in Section 32, township 25 North, Range 6 East, W.M., described as follows: beginning at the Northeast corner of that portion of the South 243 feet of said Government Lot 1 lying West of the Northern Pacific Railway right of way, as measured along said west right of way line (per survey recorded under A.F. # 9002228003 in volume 71 of surveys, page 72, records of King County, Washington); thence South 89°17'01" East a distance of 25.12 feet to a point which lies 25.00 feet westerly from the centerline of said Northern Pacific Railway as measured at right angles; thence South 06°23'29" West parallel with the centerline of said Northern Pacific Railway a distance of 142.03 feet to the beginning of a curve tangent to said line, thence continuing southerly, parallel with said Northern Pacific Railway, 106.66 feet along a curve to the right having a radius of 1327.69 feet and a central angle of 04°36'10" the chord of which bears South 08°41'34" west a distance of 108.83 feet to a point on the South line of said Government Lot 1 which lies 25.00 feet westerly from the centerline of said Northern Pacific Railway as measured at right angles; thence North 89°03'58" West along said South line a distance of 25.40 feet to the Southeast corner of said South 243 feet of Government Lot 1 lying West of said Northern Pacific Railway; thence Northerly 109.08 feet along a non-tangent curve to the left having a radius of 1302.69 feet and a central angle of 04°47'52" the chord of which bears North 08°47'25" East a distance of 109.05 feet, thence North 06°23'29" East tangent to said curve a distance of 139.55 feet to the POINT OF BEGINNING.

9809181252

ALSO, EXCEPTING THEREFROM, that portion of the hereinabove described 100.0 foot wide Branch Line right of way, situated in said Government Lot 3 of Section 6, Township 24 North, Range 6 East, sold to Patrick and Vicki Burns by Quitclaim Deed filed for record September 18, 1996, as King County Recording No. 9701221277 described as follows:

Commencing at an iron stake at the intersection of the centerline of a private road with the shoreline of Lake Sammamish as shown on blueprint filed with deed recorded under King County Recording No. 1748265, said iron stake marking the Northwest corner of a track of land conveyed to W.C. Dahl by deed recorded under King County Recording No. 2808278; thence South 61°02' East to the Northwesterly line of the hereinabove described 100.0 foot wide Branch Line right of way; thence Southwesterly along said Northwesterly line on a curve concave to the Southeast having a radius of 766.78 feet a distance of 51.27 feet to the True Point of Beginning; thence continuing Southwesterly along said Northwesterly line 50.59 feet; thence South 61°02' East 25 feet, more or less, to a point being 25.0 feet Northwesterly, as measured radially from said Main Track centerline; thence Northeasterly along a curve concave to the Southeast having a radius of 741.78 feet and concentric with said Main Track centerline to a point which bears South 61°02' East from the True Point of Beginning; thence North 61°02' West 25 feet, more or less, to the True Point of Beginning; thence North 61°02' West 25 feet, more or less, to the True Point of Beginning; thence North 61°02' West 25 feet, more or less, to the True Point of Beginning; thence North 61°02'

ALSO EXCEPTING THEREFROM, that portion of Government Lot 1, in Section 6, Township 24 North, Range 6 East, W.M., adjoining the Easterly line of the belowdescribed Parcel "A" and described as follows: Beginning at the Northeasterly corner of the below-described Parcel "A"; Thence S 69°49'12" E along a radial line to a curve in

the railroad right-of-way for a distance of 25.00 feet to a point on a curve with radius of 5,754.65 feet and center point lying Southeasterly at S $69^{\circ}49'12"$ E; Thence Southerly and Westerly along said curve, parallel to the Westerly line of said railroad right-of-way and 25.00 feet Southeasterly as measured at right angles to said Westerly line, for an arc length distance of 250.79 feet through a central angle of $2^{\circ}29'49"$ to a point of tangency with a line bearing S $17^{\circ}40'59"$ W; Thence S $17^{\circ}40'59"$ W along said line for a distance of 59.90 feet; Thence N $72^{\circ}19'01"$ W for a distance of 25.00 feet to the Southeasterly corner of said Parcel "A"; Thence along the Easterly line of said Parcel "A" through the following courses; Thence N $17^{\circ}40'59"$ E for a distance of 59.90 feet to a point of tangency with a curve to the right having a radius of 5,779.65 feet; Thence Northerly and Easterly along said curve for an arc length distance of 251.88 feet through a central angle of $2^{\circ}29'49"$ to the Point of Beginning.

Parcel "A" Description

A portion of tracts 15 to 19 in the replat of Mason's Lakeside, according to the plat thereof recorded in Volume 37 of plats on page 55, records of King County, Washington, lying Easterly and Southeasterly of a line described as follows:

Beginning at the Northwest corner of said Tract 19; Running thence Easterly along the North line of said tract for 42.10 feet to the True Point of Beginning; Thence S 16°14'00" W for 152.70 feet; Thence S 51°34'00" W for 108.90 feet to an iron pipe on the shoreline of Lake Sammamish and on the line between Tracts 14 and 15 in said replat.

ALSO,

All that portion of said Railway Company's 200.0 foot wide Branch Line right of way, being 100.0 feet wide on each side of said Main Track centerline upon, over and across Government Lot 4 of said Section 6, Township 24 North, Range 6 East, bounded on the North and South by the North and South lines of said Government Lot 4; also,

All that portion of said Railway Company's 50.0 foot wide Branch Line right of way, being 25.0 feet wide on each side of said Main Track centerline upon, over and across Government Lot 1 of Section 7, Township 24 North, Range 6 East, bounded on the North and South by the North and South lines of said Government Lot 1; also,

All that portion of said Railway Company's 100.0 foot wide Branch Line right of way, being 50.0 feet wide on each side of said Main Track centerline upon, over and across Government Lot 2 of said Section 7, Township 24 North, Range 6 East, bounded on the North by the North line of said Government Lot 2, and bounded on the Southeast by the hereinafter described "Line A", EXCEPTING THEREFROM, the Westerly 30.0 feet of said 100.0 foot wide Branch Line right of way across Tract 6, Lake Sammamish Waterfront Tracts to Monohan, according to the plat thereof, lying between two lines drawn concentric with and distant, respectively, 20.0 feet and 50.0 feet Westerly, as measured radially from said Main Track centerline, ALSO, EXCEPTING

THEREFROM, the Westerly 30.0 feet of said 100.0 foot wide Branch Line right of way across Tracts 9 and 10, Lake Sammamish Waterfront Tracks to Monohan, according to the plat thereof, lying between two lines drawn parallel with and distant, respectively, 20.0 feet and 50.0 feet Westerly, as measured at right angles from said Main Track centerline, ALSO, EXCEPTING THEREFROM, the Southwesterly 25.0 feet and the Northeasterly 25.0 feet of said 100.0 foot wide Branch Line right of way, lying between lines drawn parallel and concentric with and distant, respectively, 25.0 feet and 50.0 feet from and on each side of said Main Track centerline, lying within the following described tract of land;

9809181252

Commencing at the East quarter corner of said Section 7; thence South 00°10' East along the East line of said Section 7 a distance of 74.4 feet to the present meander post on the shore of Lake Sammamish; thence North 79°51' West 490.0 feet; thence North 68°30' West 177.4 feet; thence North 54°45' West 298.6 feet; thence North 52°23' West 208.4 feet to a post set on the shore of Lake Sammamish; thence North 43°33' West 187.68 feet; thence North 48°00 East 40.60 feet to a point on the Southwesterly line of the hereinabove described 100.0 foot wide Branch Line right of way and the True Point of Beginning; thence continuing North 48°00' East 102.10 feet to a point on the Northeasterly line of the hereinabove described 100.0 foot wide Branch Line right of way; thence Northwesterly along said Northeasterly right of way line on a curve concave to the Northeast having a radius of 744.27 feet, central angle of 02°45'57" a distance of 35.93 feet; thence North 26°48'39" West, tangent to said curve, 100.07 feet; thence South 48°00" West 103.62 feet to said Southwesterly right of way line; thence South 26°48'39" East along said Southwesterly right of way line 72.92 feet to a point of curve; thence Southeasterly along a tangential curve concave to the Northeast having a radius of 844.27 feet a distance of 62.72 feet to the True Point of Beginning.

"Line A" Description

Commencing at the East quarter corner of said Section 7; thence South 00°10'

East along the East line of said Section 7 a distance of 74.4 feet to the present meander post on the shore of Lake Sammamish; thence North 79°51' West 490.0 feet; thence North 68°30' West 177.4 feet; thence North 54°45' West 147.7 feet to the True Point of Beginning; thence North 10°35' East to the intersection with the Southerly line of the "Issaquah to Redmond" County Road and there terminating.

All of said Railway Company's Branch Line right of way, yarying in width on each side of said Main Track centerline upon, over and across said Government Lot 2 of Section 7, Township 24 North, Range 6 East, described as follows:

ALSO,

Beginning at the intersection with a line drawn concentric with and distant 50.0 feet Northeasterly, as measured radially from said Main Track centerline with the hereinabove described "Line A"; thence Southeasterly along the last described concentric line 72 feet, more or less, to the intersection with a line drawn parallel with and distant

70.0 feet Easterly, as measured at right angles from said "Line A"; thence South 10°35" West along the last described parallel line to a point being 25.0 feet Northeasterly, as measured radially from said Main Track centerline; thence Southeasterly along a line drawn concentric with and 25.0 feet Northeasterly, as measured radially from said Main Track centerline 145 feet, more or less, to the intersection with the hereinafter described "Line B"; thence North 10°35' East along said hereinafter described "Line B" to a point being 50.0 feet Northeasterly, as measured radially from said Main Track centerline; thence Southeasterly along a line drawn concentric with and 50.0 feet Northeasterly, as measured radially from said Main Track centerline 19 feet, more or less, to the intersection with a line drawn parallel with and distant 54.79 feet Westerly, as measured at right angles from the hereinafter described "Line C"; thence South 12°35'40" West along the last described parallel line 18 feet, more or less, to a point being 36.0 feet Northeasterly, as measured radially from said Main Track centerline; thence Southeasterly along a line drawn concentric with and 36.0 feet Northeasterly, as measured radially from said Main track centerline 52 feet, more or less, to the intersection with the hereinafter described "Line C", thence North 12°35'40" East along said "Line C" to a point being 50.0 feet Northeasterly, as measured radially from said Main Track centerline; thence Southeasterly along a line drawn concentric and parallel with and 50.0 feet Northeasterly, as measured radially and at right angles from said Main Track centerline 490 feet, more or less, to the East line of said Section 7; thence South 00°10' East along said East line 68 feet, more or less, to a point being 15.0 feet Southerly, as measured radially from said Main Track centerline; thence Westerly along a line drawn concentric and parallel with and 15.0 feet Southerly, as measured radially and at right angles from said Main Track centerline 221 feet, more or less, to the intersection with the hereinafter described "Line D"; thence South 10°35' West along the hereinafter described "Line D" to a point being 50.0 feet Southerly, as measured at right angles from said Main Track centerline; thence Westerly along a line drawn parallel and concentric with and distant 50.0 feet Southerly, as measured at right angles and radially from said Main Track centerline 280 feet, more or less, to the intersection with the hereinafter

described "Line C"; thence North 12°35'40" East along said hereinafter described "Line

9809181252

C" to a point being 18.0 feet Southerly, as measured radially from said Main Track centerline; thence Westerly along a line drawn concentric with said Main Track centerline 54 feet, more or less, to the intersection with a line drawn parallel with and distant 54.79 feet Westerly, as measured at right angles from the hereinafter described "Line C"; thence South 12°35'40" West along the last described parallel line to a point being 50.0 feet Southwesterly, as measured radially from said Main Track centerline; thence Westerly along a line drawn concentric with said Main Track centerline; thence Westerly along a line drawn concentric with said Main Track centerline 18 feet, more or less, to the intersection with the hereinafter described "Line B"; thence North 10°35' East along the hereinafter described "Line B" to the intersection with a line drawn concentric with and distant 15.0 feet Southwesterly, as measured radially from said Main Track centerline; thence Northwesterly along the last described concentric line 220 feet, more or less, to the intersection with the hereinabove described "Line A", thence North 10°35' East along said "Line A" 68 feet, more or less, to the Point of Beginning.

"Line B" Description

Commencing at the East quarter corner of said Section 7; thence South 00°10' East along the East line of said Section 7 a distance of 74.4 feet to the present meander post on the shore of Lake Sammamish; thence North 79°51' West 490.0 feet; thence North 68°30' West 97.1 feet to the True Point of Beginning; thence North 10°35' East to the intersection with the Southerly line of the "Issaquah to Redmond" County Road and there terminating.

"Line C" Description

Commencing at the East quarter corner of said Section 7; thence South 00°10' East along the East line of said Section 7 a distance of 74.4 feet to the present meander post on the shore of Lake Sammamish; thence North 79°51' West 490.0 feet; thence North 68°30' West 30.81 feet to the True Point of Beginning; thence North 12°35'40" East 189.7 feet to the intersection with the Southerly line of the "Issaquah to Redmond" County Road and there terminating

"Line D" Description

Commencing at the East quarter corner of said Section 7; thence South 00°10' East along the East line of said Section 7 a distance of 74.4 feet to the present meander post on the shore of Lake Sammamish; thence North 79°51' West 237.1 feet to the True Point of Beginning; thence North 10°35' East 100 feet, more or less, to the intersection with the Southerly line of the "Issaquah to Redmond" County Road and there terminating.

ALSO,

All that portion of said Railway Company's 200.0 foot wide Branch line right of way, being 100.0 feet wide on each side of said Main Track centerline upon, over and across Government Lot 1 and the SW!/SW!/NW!/4 of Section 8, Township 24 North, Range 6 East, bounded on the Northwest by the West lines of said Government Lot 1 and the SW!/4SW!/4NW!/4, and bounded on the Southeast by the East line of said Government Lot 1; also,

All that portion of said Railway Company's 100.0 foot wide Branch Line right of way, being 50.0 feet wide on each side of said Main Track centerline upon, over and across Government Lot 2 of said Section 8, Government Lots 1, 2 and 3 of Section 17, Government Lots 1 and 2 and the E½SW¼ of Section 16, the E½NE¼NW¼ and the E½ of Section 21, and that portion of the E½ NE¼ of Section 28 lying Northerly of the Southerly right of way margin of Northwest Gilman Boulevard (State Road No. 2, Renton-Issaquah Road), all in Township 24 North, Range 6 East.

EXHIBIT 3

1				
2				
3				
4				
5				
6				
7				
8	UNITED STATES DISTRICT COURT WESTERN DISTRICT OF WASHINGTON			
9	AT SEATTLE			
10	THOMAS E. HORNISH AND	CASE NO. C15-284-MJP		
11	SUZANNE J. HORNISH JOINT LIVING TRUST, et al.,	ORDER ON CROSS-MOTIONS FOR		
12	Plaintiffs,	SUMMARY JUDGMENT		
13	v.			
14	KING COUNTY,			
15	Defendant.			
16				
17	The above-entitled Court, having received and reviewed:			
18	1. Defendant King County's Motion for Summary Judgment (Dkt. No. 46), Plaintiffs'			
19	Response (Dkt. No. 54), and Defendant's Reply (Dkt. No. 56);			
20	2. Plaintiffs' Motion for Summary Judgment (Dkt. No. 55), Defendant's Response (Dkt.			
21	No. 61), and Plaintiffs' Reply (Dkt. No. 62);			
22	$\frac{2}{2}$ all attached exhibits and declarations, and relevant portions of the record, and having heard oral			
23	argument, rules as follows:			
24				

IT IS ORDERED that Plaintiffs' motion for summary judgment is DENIED.

IT IS FURTHER ORDERED that Defendant's motion for summary judgment is GRANTED; Plaintiff's claims are ordered DISMISSED with prejudice.

Background

At issue in this lawsuit is a strip of land formerly utilized as a railroad corridor in King County, Washington ("the Corridor"). The Corridor was created in the late 1800s by the Seattle, Lake Shore & Eastern Railway Company (the "SLS&E") through a combination of federal land grants, homesteader deeds and adverse possession, resulting in a strip of property comprised of both easements and fees simple. *See* <u>Beres v. United States</u>, 104 Fed. Cl. 408, 412 (2012).

The Hornish property is adjacent to land acquired by SLS&E through a quit claim deed in 1887 ("the Hilchkanum Deed"). (Decl. of Nunnenkamp, Ex. E.) When Hilchkanum sold the remainder of his property, he excluded the Corridor from the property description. (Id., Ex. F.) There are no original deeds for the portions of the Corridor adjacent to the remaining Plaintiffs. The property surrounding the Corridor in these areas was owned by the Northern Pacific Railroad by means of an 1864 land grant. (Id., Ex. G.) In 1889, Northern Pacific conveyed the land surrounding the Corridor to Mr. Middleton (without mentioning the Corridor; <u>id.</u> at Ex. H); Defendant claims that tax assessment rolls from 1895, however, exclude the 100 foot Corridor from Middleton's property. In the 1909 Pierce County probate action following Middleton's death, the Corridor was expressly excluded. (Decl. of Hackett, Ex. C. at 4, 8.) SLS&E eventually became part of Burlington Northern & Santa Fe ("BNSF"). In 1997,

SLS&E eventually became part of Burlington Northern & Santa Fe ("BNSF"). In 1997,
BNSF conveyed its interest in the Corridor to The Land Conservancy ("TLC") via quit claim
deed. (Decl. of Nunnenkamp, Ex. I.) Later that year, TLC petitioned the Surface Transportation
Board ("STB") to abandon the use of the Corridor for rail service and King County declared its

Case 2:15-cv-00284-MJP Document 65 Filed 04/20/16 Page 3 of 16

intention to assume financial responsibility for the area as an "interim trail sponsor," a process
 created by the Trails Act known as "railbanking." *See* 16 U.S.C. § 1247(d).

On September 16, 1998, STB issued a Notice of Interim Trail Use ("NITU"). <u>The Land</u>
<u>Conservancy of Seattle and King County – Abandonment Exemption – in King County, WA</u>,
No. AB-6 (SUB 380X), 1998 WL 638432, at *1 (Sept. 16, 1998). As part of TLC's arrangement
with the County to take over as trail sponsor, the County was granted all TLC's ownership
interest in the Corridor, which was memorialized by a Quitclaim Deed recorded in King County.
(Decl. of Nunnenkamp, Ex. J.) The County then constructed a soft surface public trail and is in
the process of constructing a paved trail the length of the Corridor. (Mtn., at 4.)

10

Discussion

11 Hornish Plaintiffs' property

The County presents federal and state authority supporting its position that it owns a fee
interest in this part of the Corridor. In <u>King County v. Rasmussen</u>, 299 F.3d 1077, 1087 (9th Cir.
2002), the Ninth Circuit Court of Appeals found that "Hilchkanum intended to convey a fee
simple interest in the strip of land described;" the "strip of land" being a 100-foot corridor
granted to SLS&E (which interest was later conveyed to the County). Two years later, the state
court reached a similar conclusion (citing the reasoning in <u>Rasmussen</u> with approval) in <u>Ray v.</u>
<u>King County</u>, 120 Wn.App. 564, 589 (2004).

Plaintiffs cite two cases as well. First, <u>Brown v. State</u>, 130 Wn.2d 430 (1996), which laid
out a series of factors to be considered when determining whether an easement or fee was
intended to be conveyed in a railroad right of way. Second, <u>Kershaw Sunnyside Ranches, Inc. v.</u>
<u>Interurban Lines</u>, 156 Wn.2d 253 (2006) which held that "whether by quitclaim or warranty
deed, language establishing that a conveyance is for right of way or railroad purposes
presumptively conveys an easement..." Id. at 269.

Case 2:15-cv-00284-MJP Document 65 Filed 04/20/16 Page 4 of 16

1 The Court remains unpersuaded that Plaintiffs' authority stands for the proposition they 2 assert (that the Hilchkanum Deed conveyed an easement). First of all, the Washington Supreme Court in Kershaw qualified their holding as follows: "[W]hen the granting document uses the 3 4 term 'right of way' as a limitation or to define the purpose of the grant, it operates to 'clearly and expressly limit[] or qualify[y] the interest conveyed." Id. at 265 (citation omitted). The 5 Hilchkanum Deed does not use the phrase "right of way" to describe or limit the purpose of the 6 7 grant, an impression which is bolstered by the habendum language in the conveyance indicating that SLS&E is "[t]o have and to hold the said premises with the appurtenances unto the said 8 9 party of the second part and its successors and assigns forever." (Decl. of Nunnenkamp, Ex. E at 10 2.) There are no conditions of use imposed on the grant. Had the Hilchkanums intended to limit the purpose of the grant, presumably they would not have assigned it unconditionally and forever 11 12 to their grantee.

Second of all, even if the Court were to follow <u>Kershaw</u> to the point of entertaining the presumption that an easement was conveyed, the courts in <u>Rasmussen</u> and <u>Ray</u> went through the same analysis of the <u>Brown</u> factors that the Washington Supreme Court did in <u>Kershaw</u> and concluded that the grant intended to convey an interest in fee simple; i.e., the presumption was successfully rebutted. Plaintiffs have given us no reason to overturn that ruling. Indeed, neither <u>Rasmussen</u> nor <u>Ray</u> were overturned in the wake of <u>Kershaw</u>, and <u>Rasmussen</u> remains controlling precedent for this district.

Mention must be made (as both sides do) of <u>Beres v. United States</u>, 104 Fed. Cl. 408
(Fed.Cl. 2012), in which the Federal Claims Court examined the Hilchkanum Deed in the light of
<u>Kershaw</u> and came to the exact opposite conclusion as the Ninth Circuit in <u>Rasmussen</u>; i.e., that
the Deed conveyed an easement, not a fee interest. <u>Id.</u> at 430-31. The Federal Claims Court

Case 2:15-cv-00284-MJP Document 65 Filed 04/20/16 Page 5 of 16

conducted an exhaustive analysis of the Deed and the case law concerning the proper
 interpretation of such conveyances. In the final analysis, the most that can be said is that
 reasonable jurists disagreed: the Ninth Circuit arrived at one conclusion and the Federal Claims
 Court arrived at another. This Court is bound by Ninth Circuit ruling, and on that basis finds that
 the County owns the portion of the Corridor abutting the Hornish Plaintiffs' property in fee
 simple. The County's summary judgment motion in that regard is GRANTED.

8 The remaining Plaintiffs

7

9 <u>Nature of the railroad easements and the Trails Act</u>

The County seeks the authority to exercise <u>all</u> the rights in the Corridor that the railroads
had. Plaintiffs interpose two interrelated arguments that they should not be allowed to do so.
Plaintiffs' first argument is that the Trails Act preserves the right of the railroad to
reactivate its easement *for future purposes only*; another way Plaintiffs phrase this is by arguing
that railbanking is not a "current railroad purpose" and that railbanking extinguishes the railroad
easement. This is relevant to the County's argument that it has the power to exercise all the
rights the railroad had under its railroad easement.

The weight of authority favors Defendant's position that railbanking does not extinguish, suspend or otherwise operate as an abandonment of the railroad easement. The Supreme Court has held that "interim use of a railroad right-of-way for trail use, when the route itself maintains intact for future railroad purposes, shall not constitute an abandonment of such rights-of-way for railroad purposes." <u>Presault v. Interstate Commerce Commission</u>, 494 U.S. 1, 8-9 (1990) (quoting <u>H.R. Rep. No. 98-28</u> at 8-9 (1983)).

Nor does the language of the Trails Act lend itself to Plaintiffs' interpretation.

Case 2:15-cv-00284-MJP Document 65 Filed 04/20/16 Page 6 of 16

[I]n furtherance of the national policy to preserve established railroad rights-of-way for future reactivation of rail service... in the case of interim use of any established railroad rights-of-way pursuant to donation, transfer, lease, sale, or otherwise in a manner consistent with this chapter... such interim use shall not be treated, for the purposes of any law or rule of law, as an abandonment of the use of such rights-of-way for railroad purposes.

1

2

3

4

5 16 U.S.C. § 1247(d)(emphasis supplied). As U.S. District Judge Coughenour of this district has
6 pointed out in a similar case, (1) "preserve" means ""[t]o keep in its original or existing state: ...
7 to maintain or keep alive" (Oxford English Dictionary, 3d ed.) and (2) the statute says
8 "preserve... *for* future reactivation," not "preserve *upon* future reactivation." <u>Kaseburg v. Port</u>
9 of Seattle, 2015 WL 4508790 at *3-4 (W.D. Wash. July 24, 2015).

10 For their second argument on this point, Plaintiffs cite to a 1986 Washington case which 11 held that the change in use (from rails to trails) of a railroad right-of-way constituted 12 abandonment of the railroad easement. Lawson v. State of Washington, 107 Wn.2d 444, 452 13 (1986). But <u>Lawson</u> is not a case involving the federal Trails Act and thus that court was not 14 guided (or constrained) by the language in the Trails Act indicating exactly the opposite. 15 Plaintiffs also quote the language of the Federal Circuit court in a later Presault case (Presault v. 16 United States, 100 F.3d 1525, 1554 (1996); "Presault II") that railbanking is not a "current 17 railroad purpose" and in fact constitutes abandonment of such purpose. What Plaintiffs fail to 18 point out is that the language is from a <u>concurring</u> opinion and has no precedential power. 19 The County takes its "no abandonment, no extinguishment" argument one step further 20 and maintains that, by virtue of its quitclaim deeds from BNSF, it acquired all of BNSF's 21 property interests in the Corridor. Decl. of Nunnenkamp, Ex's I and J. Judge Coughenour's 22 Kaseburg order sides with the County on this issue, finding that "the Trails Act preserves 23 railroad easements and [] a trail sponsor may own and exercise the rights inherent to the railroad 24

Case 2:15-cv-00284-MJP Document 65 Filed 04/20/16 Page 7 of 16

easement." <u>2015 WL 4508790</u> at *4. The <u>Kaseburg</u> court found support for this holding in <u>State</u>
<u>v. Presault</u> (63 Vt. 38, 42 (1994))("The fact that the defendants' excavation activities do not
present a threat to the bicycle and pedestrian path is irrelevant because these activities impinge
on the original railroad easement.") and a Federal Claims case which held that "a trail sponsor
must have the same control over the entire right-of-way corridor that would be held by a
railroad..." <u>Illig v. United States</u>, 56 Fed.Cl. 619, 631 (2003).

Secondarily, the County cites the "incidental use" doctrine, which "states that a railroad may use its easement to conduct not only railroad-related activities, but also any other incidental activities that are not inconsistent and do not interfere with the operation of the railroad."
Kershaw Sunnyside Ranches, Inc. v. Yakima Interurban Lines Assoc., 121 Wn.App. 714, 731
(2004), *reversed on other grounds*, 156 Wn.2d 253, 274 (2006)(citation omitted). Railroads are public highways under Washington law and, "[i]n Washington, the owners of public highway
easements retain exclusive control over uses incidental to their easements." <u>Kaseburg</u>, 2015 WL
6449305 at *8 (W.D. Wash., Oct. 23, 2015)(citation omitted).

As part of its claimed right to "incidental uses," the County seeks confirmation of its subsurface and aerial rights pursuant to its interest in the Corridor. It claims these as coextensive with the "railroad easement" rights it asserts were acquired in the quitclaim deed from TLC. There is evidence in <u>Kaseburg</u> that "BNSF regraded parts of the corridor, built trestles over water, dug culverts, and built signaling equipment overhead ([C14-0784JCC] Dkt. No. 126 at 2-5.)" <u>Id.</u> at *7. The Court takes judicial notice of those "incidental uses" exercised under the railroad's easement powers prior to conveying the Corridor, and adopts the finding in <u>Kaseburg</u>:

24

Case 2:15-cv-00284-MJP Document 65 Filed 04/20/16 Page 8 of 16

Because the scope of trail easements under the Trails Act is coextensive with railroad easements, <u>Illig</u>, 58 Fed.Cl. At (*sic*) 63, the Court now holds that the Corridor Easements provide exclusive subsurface, surface, and aerial rights in the corridor for railroad and trail purposes."

It is the finding of this Court that the railroad easement survives, that the County's rights are coextensive with the railroad's and that it "is entitled to the exclusive use and possession of the area on, above, and below the surface of the Corridor for railroad purposes and incidental uses permitted by Washington law, including use as a recreational trail." (Mtn., at 1.)

9 The Court finds further support for this ruling in the language of the Trails Act itself:
10 "[I]n furtherance of the national policy to preserve established railroad rights-of-way for future
11 reactivation of rail service..." (16 U.S.C. § 1247(d).) The County would be unable to "preserve
12 establish railroad rights-of-way for future reactivation of rail service" if it could not employ and
13 protect the full range of rights which the railroad possessed in the Corridor (and which it may yet
14 possess again). Summary judgment will be granted in favor of the County on this issue.

Width of the Corridor

Preliminarily, the Court disposes of the undisputed matters concerning this particular issue:

 Although the County seeks a declaration that the Corridor is 100 feet wide, it acknowledges that BNSF entered into "prior property transactions" (specifically, with the Morels, Menezes and Vanderwendes Plaintiffs) which decrease the size of the Corridor in certain parcels (50 feet adjacent to the Morels, 75 feet adjacent to the Menezes and Vanderwendes; *see* Decl. of Nunnenkamp, ¶¶ 21, 23-24).

15

16

17

18

1

2

3

4

Id.

Case 2:15-cv-00284-MJP Document 65 Filed 04/20/16 Page 9 of 16

1	2. There are no original deeds delineating the nature of the property interest originally
2	acquired by SLS&E/BNSF and conveyed to TLC and the County. This means that the
3	property rights which the County seeks to establish must be analyzed as those emerging
4	from an easement by prescription (as opposed to an easement arising from claim of title).
5	There is a marked distinction between the extent of an easement acquired under a
6	claim of right and the scope of one acquired under color of title. When one seeks to acquire an easement by prescription under a claim of right, user and possession
7	govern the extent of the easement acquired. It is established only to the extent necessary to accomplish the purpose for which the easement is claimed.
8	<u>Northwest Cities Gas Co. v. Western Fuel Co.</u> , 17 Wn.2d 482, 135 P.2d 867 (1943).
9 10	On the other hand, however, where one's occupancy or adverse use is under color of title that is a matter of public record, possession or user of a portion is regarded as coextensive with the entire tract described in the instrument under which
11	possession is claimed. <u>Omaha & Republican Valley R. v. Rickards</u> , 38 Neb. 847, 57 N.W. 739 (1894).
12	
13	Yakima Valley Canal Co. v. Walker, 76 Wn.2d 90, 94 (1969)
14	In keeping with the finding that the County possesses an interest and property rights
15	coextensive with the railroad easement, Defendant's rights pursuant to a prescriptive easement
16	would be those necessary for the operation of a railroad, and the boundaries of the Corridor
17	would be the amount of property (up to 100 feet) required to accomplish that. The County
18	presents ample evidence that railroad operations require boundaries that extend further than
19	simply the width of the railroad tracks (Def Mtn at 20-22), including declarations from railroad
20	personnel that a 100 foot wide corridor is required
21	
22	• As a "safety buffer to ensure minimum setbacks between freight trains and residential
23	development, to prevent nearby construction and development activities that could
24	undermine the stability of the steep slopes above and below the tracks, and to provide

Case 2:15-cv-00284-MJP Document 65 Filed 04/20/16 Page 10 of 16

access for maintenance activities, such as tie replacement, that require significant clearance on one or both sides of the track." (Decl. of Nuorala, ¶ 8, Decl. of Hackett, Ex. J.)

To provide space between each of the rails, side clearance, drainage of the slope, a drainage ditch, and access for maintenance and emergencies (such as derailments).
 (Decl. of Sullivan, ¶¶ 4-5, 8-9.)

The only Plaintiffs who bring forward any evidence that the 100 foot Corridor does not represent the extent necessary for railroad operations are the Morels, who present proof that at one point the house which originally stood on their property (from 1920-2000) was within the right of way now claimed by the County, as well as walkways and trees planted well within the Corridor. (Decl. of Morel, Ex. B.)

13 The Morel evidence does not suffice to create a disputed issue of material fact. First, the 14 "extent of the right is fixed and determined by the user in which it originated" (NW Cities Gas 15 Co. v. Western Fuel Co., 17 Wn.2d 482 486 (1943)(citation omitted)), in this case by the SLS&E 16 in the 1890s. The Morels do not hold themselves out to be experts in railroad operations, do not 17 rebut what Defendant's railroad experts say about the extent necessary for operations and do not 18 create a disputed issue of material fact. Furthermore, the County has conceded that the Corridor 19 narrows to 50 feet abutting the Morels' property line (a transaction in which the quitclaim deed 20 acknowledged that the Morels were purchasing "a portion of BNSF's 100.0 foot wide 21 Snoqualmie Line right of way;" Quitclaim Deed, Decl. of Nunnenkamp, Ex. O) and the Morels' 22 current house is outside that 50 foot strip.

23 24

1

2

3

4

5

6

7

8

9

10

11

Case 2:15-cv-00284-MJP Document 65 Filed 04/20/16 Page 11 of 16

None of the other Plaintiffs provide similar evidence of encroachments upon the
 Corridor, but even had they done so the above analysis would apply. Plaintiffs' inability to
 provide any expert testimony rebutting Defendant's evidence of the necessity of a 100 foot wide
 corridor for railroad operations entitles the County to summary judgment on this issue.

RCW 7.28.070

5

6

BNSF executed a quitclaim deed to TLC in 1997 that included a complete description of 7 the 100 foot-wide Corridor (with the exceptions noted above). (Decl. of Nunnenkamp, Ex. I.) 8 The following year, TLC conveyed that same property (with the identical legal description) to 9 King County. (Id., Ex. J.) Both deeds were recorded. Since assuming title to the property, the 10 County has paid all fees and taxes on the Corridor, including fees for surface water management, 11 noxious weed control, and conservation futures. Decl. of Sweany, $\P 3.^1$ 12 RCW 7.28.070 provides: 13 14 Every person in actual, open and notorious possession of lands or tenements under claim and color or title, made in good faith, and who shall for seven successive years continue 15 in possession, and shall also during said time pay all taxes legally assessed on such lands or tenements, shall be held and adjudged to be the legal owner of said lands or tenements, 16 to the extent and according to the purport of his or her paper title. 17 In addition to holding the Corridor "under claim or color of title" since the 1998 quitclaim deed 18 and paying taxes on the property since that time, the County has been in "open and notorious" 19 possession of the Corridor by recording the deed, appearing as trail sponsor in public 20 21

 ¹ The Morels claim to have paid taxes on the Corridor. (*See* Pltf Response, Ex. B., Dkt. No. 54-2 at 4-5,
 10.) Their claims about their 1971 taxes (which actually appear to include portions of the Corridor) are irrelevant as they predate the County's acquisition of the property in 1998. Their assertions regarding their "Current Property Taxes" (p. 10) appear to indicate that, although they did not pay taxes based on a property line that includes the County's acquisition of the property in the property line that includes the taxes.

Corridor, their property's assessed value was based in part on improvements which encroach upon the Corridor.
 This is not the same thing as paying taxes on the Corridor and does not refute the County's claim to have done so

 $^{24 \}parallel$ since the 1998 conveyance.

Case 2:15-cv-00284-MJP Document 65 Filed 04/20/16 Page 12 of 16

1	proceedings before the STB, removing the old railroad tracks, installing a soft-surface trail and		
2	requiring adjacent landowners to apply for permits for crossings or other encroachments on the		
3	Corridor. (Decl. of Nunnenkamp, ¶¶ 2-11, 18.)		
4	The Washington Supreme Court has held that color of title exists when a deed		
5	"sufficiently describes the property in question and purports to convey it to the [movants]."		
6	<u>Scramlin v. Warner</u> , 69 Wn.2d 6, 8 (1966). By recording the deed, the titleholder "dispenses		
7			
8	with the need for other proof of a hostile or adverse claim color of title itself establishes those		
9	elements." <u>Fies v. Storey</u> , 21 Wn.App. 413, 422 (1978). Finally,		
10	[W]here one's occupancy or adverse use[] is under color of title that is a matter of public		
11	record possession or use[] of a portion is regarded as coextensive with the entire tract described win the instrument under which possession is claimed.		
12	Yakima Valley Canal Co. v. Walker, 76 Wn.2d 90, 94 (1969).		
13	Plaintiffs make no substantive response to this argument, interposing instead an argument		
14			
15	that they had "inadequate notice" (under FRCP 8(a)) that Defendant intended to assert claims		
16	that the Corridor was 100 feet wide or that the County claimed title by virtue of adverse		
17	possession. It is not a persuasive argument. Defendant's counterclaims included allegations that		
	"Plaintiffs have interfered with King County's property rights in the ELSRC by erecting and		
18	maintaining various unauthorized improvements that impede King County's access to its		
19	property, its exclusive control, and prevent public enjoyment" (Answer, Dkt. No. 32,		
20	Counterclaim ¶ 3) and that "[u]nder RCW 7.28, title to any disputed portions of the corridor		
21	should be quieted in King County." (Id. at \P 4.) The Court finds it difficult to believe that, in a		
22			
	dispute about property lines, a party was not on notice that the actual size of the property was		
23	dispute about property lines, a party was not on notice that the actual size of the property was going to be an issue.		

Case 2:15-cv-00284-MJP Document 65 Filed 04/20/16 Page 13 of 16

1 Plaintiffs also claim that "King County's request for summary judgment on the width issue... attempts to circumvent this Court's prior order remanding the issue to the Washington 2 State court." (Pltf Response at 12.) Again, this fails to persuade. First, this Court did not 3 4 remand "the width issue" to the Washington State court, but remanded the Neighbors v. King County case (C15-1358MJP) on Plaintiffs' motion. At no time have Plaintiffs moved to have 5 this case stayed or remanded on the basis of that decision and they will not be allowed to cherry-6 7 pick an issue while proceeding forward with the remainder of this case. Either this case (and all its issues) is properly before this court or it is not. Additionally, the Hornish Plaintiffs are not a 8 9 party to the Neighbors case, so their claims can only be adjudicated in this proceeding. 10 Standing under the centerline presumption doctrine 11 This is the resumption of an argument the Court addressed in June 2015. (Dkt. No. 19, 12 Order re: Motion to Dismiss for Lack of Standing.) Roeder County v. Burlington Northern, 105 13 Wn.2d 567 (1986) is the Washington case which established the "centerline presumption" 14 doctrine: 15 16 Generally then, the conveyance of land which is bounded by a railroad right of way will give the grantee title to the center line of the right of way if the grantor owns so far, unless the grantor has expressly reserved the fee to the right of way, or the grantor's 17 intention to not convey the fee is clear. 18 Id. at 576. However, the Washington Supreme Court set two restrictions on the presumption. 19 The first restriction states: 20 When, however, a deed refers to the right of way as a boundary but also gives a metes and bounds description of the abutting property, the presumption of abutting landowners 21 taking to the center of the right of way is rebutted. A metes and bounds description in a 22 deed to property that abuts a right of way is evidence of the grantor's intent to withhold any interest in the abutting right of way, and such a description rebuts the presumption

24

23

that the grantee takes title to the center of the right of way.

1	Id. at 577. The Court's previous ruling (that Plaintiffs' deeds contained metes and bounds
2	descriptions that used the railroad right of way as a boundary) is the law of the case.
3	The second restriction concerns chain of title:
4 5 6	The presumption that the grantor intended to convey title to the center of the right of way is inapplicable where the adjoining landowner presents no evidence of having received his or her property from the owner of the right of way. A property owner receives no interest in a railroad right of way simply through ownership of abutting land.
7	Id. at 578. Plaintiffs also claim they have established chain of title back to the original grantor.
8	First, their failure to establish the first prong of the centerline presumption test renders their
9	proof in this regard moot. Second, they do not succeed in establishing the chain of title
10	Defendant presents evidence that in the probate of the original grantor (Middleton), the Corridor
11	was specifically excluded. (Decl. of Hackett, Ex. C at 4, 8.) It is, at the very least, a disputed
12	issue of material fact but (as mentioned) the Court is not convinced that proof one way or the
13	other would be determinative of the issue.
14	In rebuttal, Plaintiffs file a declaration from an "expert witness," a civil engineer with
15	purported expertise in "identifying source deeds that Railroads used in acquiring specific
16	property and determining what rights were conveyed to the Railroad." (Decl. of Rall, Dkt. No.
17	54-4, \P 1.) The expert makes no mention of having examined the Middleton probate document
18	which excludes the Corridor. More critically, Plaintiffs offer no authority supporting their right
19	to offer expert testimony on the legal interpretation of a deed. On the contrary, "expert
20	testimony [regarding] the interpretation of a contract [is] an ultimate question of law upon which
21	the opinion of an expert may not be given." <u>PMI Mortgage Ins. Co. v. Amer. Int'l Specialty</u>
22	Line Ins. Co., 291 Fed.Appx. 40, 41 (9th Cir. 2008). The Court has not considered the expert's
22 23	Line Ins. Co., 291 Fed.Appx. 40, 41 (9th Cir. 2008). The Court has not considered the expert's opinion in reaching its conclusion on this issue.

Case 2:15-cv-00284-MJP Document 65 Filed 04/20/16 Page 15 of 16

Ultimately, the Court finds the issue of the centerline presumption to be nondeterminative of the issues presented by this case. In the first place, it is only a presumption and
a ruling one way or the other would not foreclose the losing party from presenting evidence to
rebut the presumption. Secondly (and more to the point), the Court's rulings on the other issues
presented establish the parties' respective rights to a degree which renders the centerline
presumption doctrine inapplicable.

Conclusion

The Court GRANTS summary judgment to King County on the following issues:

- 1. "Railbanking" under the Trails Act preserved all rights formerly held by the railroad easement owners.
 - 2. King County holds all of BNSF's property rights (besides the trail rights created by the Trails Act); i.e., King County holds a "railroad easement" and a "trails easement."
- 3. As holders of a "railroad easement," the County has subsurface, surface and aerial rights in the Corridor to extent permitted by Washington law.
- 4. The County owns the portion of the Corridor adjacent to the Hornish property in fee.
- 5. Except where narrowed by prior transactions, the County owns a 100 foot-wide easement adjacent to Plaintiffs' property.
- 6. Even if the County had not acquired the 100 foot Corridor from BNSF, it acquired the same through the operation of RCW 7.28.070.
- 7. Plaintiffs lack standing under the centerline presumption doctrine to challenge the County's property rights.

ORDER ON CROSS-MOTIONS FOR SUMMARY JUDGMENT- 15

8

9

10

11

12

13

14

15

16

17

18

19

20

21

22

23

Case 2:15-cv-00284-MJP Document 65 Filed 04/20/16 Page 16 of 16

The above rulings necessarily operate to DENY Plaintiffs' motion for summary
 judgment.

From the Court's reading of Plaintiffs' amended complaint, this ruling resolves the issues raised by their litigation. If there are issues remaining to be decided, the parties are invited to bring them to the Court's attention. If not, Defendant is directed to submit a judgment reflecting the outcome of these dispositive motions and terminating the lawsuit.

The clerk is ordered to provide copies of this order to all counsel.

Dated this 20th day of April, 2016.

Maeshuf Helens

Marsha J. Pechman United States District Judge

EXHIBIT 4

1		THE HONORABLE MARSHA J. PECHMAN
2		
3		
4		
4 5		
6		
7		
-		
8	UNITED STATES D WESTERN DISTRICT	OF WASHINGTON
9	AT SEA	TTLE
10	THOMAS E. HORNISH AND SUZANNE J. HORNISH JOINT LIVING TRUST, TRACY	
11	AND BARBARA NEIGHBORS, ARUL MENEZES AND LUCRETIA	No. 2:15-cv-00284-MJP
12	VANDERWENDE, LAKE SAMMAMISH 4257 LLC, HERBERT MOORE AND ELYNNE	JUDGMENT QUIETING TITLE TO KING COUNTY
13	MOORE, AND EUGENE MOREL AND ELIZABETH MOREL,	
14	Plaintiffs,	
15		
16	V.	
17	KING COUNTY, a home rule charter county,	
18	Defendant.	
19	This action came to consideration before th	e Court. The issues have been considered and a
20	decision has been rendered.	
21	The Court granted summary judgment to	Defendant King County in accordance with the
22	April 20, 2016 Order on the Parties' Cross-Mo	tions for Summary Judgment. The Plaintiffs'
23	August 14, 2015 Amended Complaint is DISM	ISSED in its entirety, with prejudice. King
24	County's counterclaims for a declaratory judgment	and quiet title are GRANTED.
	JUDGMENT QUIETING TITLE TO KING COUNTY Page 1	_

|| No. 15-cv-00284 MJP

It is hereby ORDERED:

1. King County is granted a decree quieting title free and clear from all claims by the Plaintiffs and/or their successors in interest to any portions of the land conveyed by the September 18, 1998 quit claim deed from The Land Conservancy to King County (recording No. 9809181252), which is attached as **Exhibit A** to this judgment. The Plaintiffs, King County, and their successors in interest shall recognize in perpetuity the boundary lines described in Exhibit A.

2. Title is quieted confirming that King County owns a fee interest in the portions of the property described in Exhibit A that are derived from the May 9, 1887 deed from Bill and Mary Hilchkanum to the Seattle, Lake Shore and Eastern Railway, which is attached as **Exhibit B** to this judgment. Consistent with the boundaries of the property conveyed by the Hilchkanum Deed, King County owns a fee interest in all portions of Government Lots 1, 2, and 3 of Section 6, Township 24 N, Range 6 E that are described in Exhibit A.

3. Title is quieted confirming that King County owns a prescriptive easement in the portions of the property described in Exhibit A that are derived from the August 26, 1889 deed from the Northern Pacific Railway Company to Samuel Middleton (recording No. 44096), which is attached as **Exhibit C** to this judgment. Consistent with the boundaries of the property conveyed by the Middleton Deed, King County owns an easement interest in all portions of Government Lot 2 of Section 7, Township 24 N, Range 6 E and Government Lots 1 and 3 of Section 17, Township 24 N, Range 6 E that are described in Exhibit A. King County is entitled to exercise its easement rights in any manner consistent with the April 20, 2016 Order.

JUDGMENT QUIETING TITLE TO KING COUNTY – Page 2 No. 15-cv-00284 MJP

Case 2:15-cv-00284-MJP Document 67 Filed 05/13/16 Page 3 of 4

This order constitutes a final judgment resolving all remaining issues in this case. DATED this _13th_ day of _May_, 2016.

1

2

3

4

Page 3

No. 15-cv-00284 MJP

Maeshuf Helena

ge

5	Maesluf Helens
6	Marsha J. Pechman
7	United States District Judge
8	Presented by:
9	DANIEL T. SATTERBERG
10	King County Prosecuting Attorney
11	By: <u>s/ David J. Hackett</u> DAVID HACKETT, WSBA #21236
12	Senior Deputy Prosecuting Attorney
13	By: <u>s/ H. Kevin Wright</u> H. KEVIN WRIGHT, WSBA #19121
14	Senior Deputy Prosecuting Attorney
15	By: <u>s/Peter G. Ramels</u>
16	PETER G. RAMELS, WSBA #21120 Senior Deputy Prosecuting Attorney
17	
18	By: <u>s/ Barbara Flemming</u> BARBARA A. FLEMMING, WSBA #20485
19	Senior Deputy Prosecuting Attorney
20	King County Prosecuting Attorney's Office 500 Fourth Ave., 9th Floor
21	Seattle, WA 98104
22	Telephone: (206) 296-8820 / Fax: (206) 296-8819 Email: david.hackett@kingcounty.gov
23	kevin.wright@kingcounty.gov pete.ramels@kingcounty.gov <u>barbara.flemming@kingcounty.gov</u>
24	
	JUDGMENT QUIETING TITLE TO KING COUNTY –

Case 2:15-cv-00284-MJP Document 67 Filed 05/13/16 Page 4 of 4

	By: <u>s/ Emily J. Harris</u>
1	EMILY J. HARRIS, WSBA #35763
2	DAVID I. FREEBURG, WSBA #48935 Special Deputy Prosecuting Attorneys
3	Corr Cronin Michelson Baumgardner Fogg & Moore LLP
4	1001 Fourth Avenue, Suite 3900
5	Seattle, WA 98154 Telephone: (206) 625-8600 / Fax: (206) 625-0900
6	Email: eharris@corrcronin.com
7	dfreeburg@corrcronin.com
8	Attorneys for Defendant King County
9	
10	
11	
12	
13	
14	
15	
16	
17	
18	
19	
20	
21	
22	
23	
24	
	JUDGMENT QUIETING TITLE TO KING COUNTY – Page 4 No. 15-cv-00284 MJP

Case 2:15-cv-00284-MJP Document 67-1 Filed 05/13/16 Page 1 of 12

Exhibit A



08/18/980

E1638991

Recording Requested By And When Recorded Mail To:

King County Water and Lands Resources Division Office of Open Space 506 Second Avenue, Suite 708 Seattle, WA 98104

QUITCLAIM DEED

Grantor [Seller]: The Land Conservancy of Seattle and King County, a non-profit corporation

Grantee [Buyer]: King County, a political subdivision of the State of Washington
Legal Description (abbreviated): Portions of Section 12, T.25N., R.5E.; Sections 7, 18, 19, 20, 29, 31 and 32, T.25N., R.6E.; blocks 1, 2, 3, 4, 5, 6, 9 and 14, Town of Inglewood, Vol. 3, Pg. 169; Sections 6, 7, 8, 16, 17, 21 and 28, T.24N., R.6E.; Tr. 15-19, Mason's Lakeside, Vol. 37, Pg. 55

Additional legal(s) on: Pages 5 through 12

980918125

Assessor's Tax Parcel ID#: 202506-9023-05, 122505-9265-03, 292506-9007-06, 072506-9126-08, 212406-9020-08, 082406-9021-04, 272406-9203-01, 172406-9007-01, 182506-9015-09, 062406-9013-06, 322506-9015-01, 162406-9017-00,

Project [Area]: East Lake Sammamish Trail

THE LAND CONSERVANCY OF SEATTLE AND KING COUNTY, a non-profit corporation organized and existing under the laws of the State of Washington, with its principal office at 615 Second, Avenue, Suite 525, Seattle, Washington 98104, hereinafter called "Grantor," for and in consideration of Ten and No/100 Dollars (S10.00) and other good and valuable consideration, in hand paid, conveys and quitclaims, without any covenants of warranty whatsoever and without recourse to the Grantor, its successors or assigns, to KING COUNTY, WASHINGTON, a political subdivision of the State of Washington with its principal office at 506 Second Avenue, Seattle, Washington 98104, hereinafter called "Grantee," all its right, title and interest, if any, in the rail line and rail line corridor situate between Milepost 7.30 ncar Redmond and Milepost 18.2 near Issaquah, King County, State of Washington, together with all after acquired title of Grantor therein, described more particularly in Exhibit "A", consisting of eight pages, attached hereto and made a part hereof.

BODDER-TS23 DI-St-DO HA KINC COUNTY RECORDS DOS THE

SUBJECT, however, to all existing interests, including but not limited to all reservations, rights-of-way and easements of record or otherwise.

TO HAVE AND TO HOLD the same unto the said Grantee, its successors and assigns, forever.

IN WITNESS WHEREOF, the said Grantor caused this instrument to be signed by its authorized representative.

> THE LAND CONSERVANCY OF SEATTLE AND KING COUNTY

Carol Jame

President

STATE OF WASHINGTON)

COUNTY OF KING

On this $B^{\underline{K}}$ day of $\underline{\bigcirc PTEMBEL}$, 1998, before me, the undersigned, a Notary Public in and for the State of Washington, duly commissioned and sworn, personally appeared $\underline{\bigcirc CAROL}$, $\underline{\sub SAMES}$, to me known to be the $\underline{\bigcirc PRESIDENT}$ of The Land Conservancy of Seattle and King County, a non-profit tax-exempt corporation organized and existing under the laws of the State of Washington that executed the foregoing instrument, and acknowledged the said instrument to be the free and voluntary act and deed of said corporation, for the uses and purposes therein mentioned, and on oath stated that she was authorized to execute the said instrument and that the seal affixed is the corporate seal of said corporation.

·) ss.

9809181252

Witness my hand and official seal hereto affixed the day and year first above

written.

(Typed or printed name) NOTARY PUBLIC in and for the State of Washington, residing at $\underline{SEATTVE}$ My appointment expires <u>06-09-2001</u>

(Signature)

CCEPTED:

RON

Ву

Name:

Title:

KING COUNTY, WASHINGTON

STATE OF WASHINGTON

KING COU

COUNTY OF

On this 18° day of, before me personally appeared, to me known to be the <u>Ronald C.Sino</u> of KING COUNTY, WASHINGTON, the political subdivision that executed the within and foregoing instrument, and acknowledged said instrument to be the free and voluntary act and deed of said entity, for the uses and purposes therein mentioned, and on oath stated that _____ was authorized to execute said instrument.

ERECENVE

In witness whereof I have hereunder set my hand and affixed my official seal the day and year first above written.

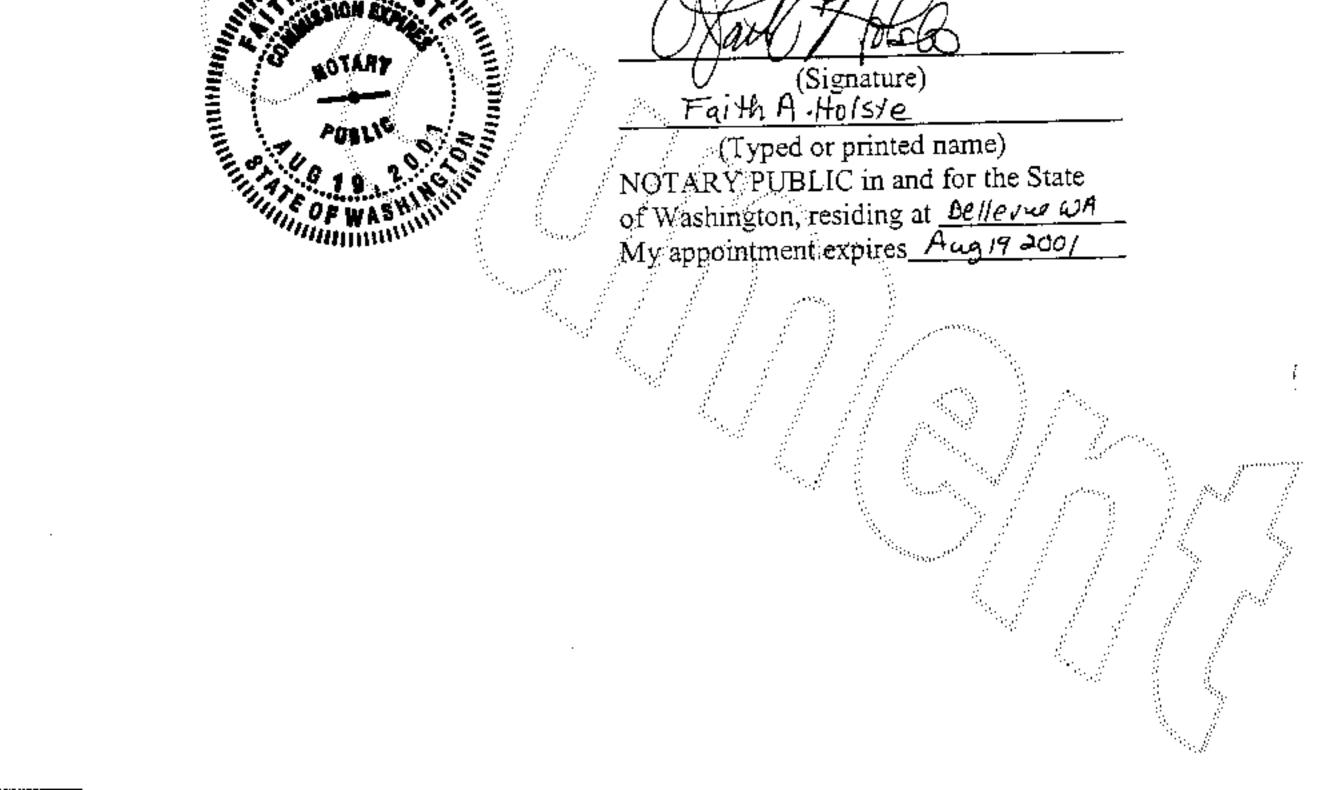


EXHIBIT "A"

Quitclaim Deed from The Land Conservancy of Seattle & King County to King County, Washington

All that portion of The Burlington Northern and Santa Fe Railway Company's (formerly Northern Pacific Railway Company) Snoqualmie Branch Line right of way, varying in width on each side of said Railway Company's Main Track centerline, as now located and constructed between Redmond (Milepost 7.3) to Issaquah (Milepost 18.2), King County, Washington, more particularly described as follows, to-wit:

All that portion of said Railway Company's 100.0 foot wide Branch line right of way, being 50.0 feet wide on each side of said Main Track centerline upon, over and across the S½NE¼ and the E½SE¼ of Section 12, Township 25 North, Range 5 East, Government Lots 3 and 4 of Section 7, and Government Lots 1, 2, 3, and 4 of Section 18, all in Township 25 North, Range 6 East, bounded on the Northwest by the West line of said S½NE¼ of Section 12, Township 25 North, Range 5 East, and bounded on the South by the South line of said Government Lot 4 of Section 18, Township 25 North, Range 6 East, also,

All that portion of said Railway Company's 50.0 foot wide Branch Line right of way, being 25.0 feet wide on each side of said Main Track centerline upon, over and across Government Lot 5 of said Section 18, and Government Lot 1 of Section 19, all in Township 25 North, Range 6 East, bounded on the North by the North line of said Government Lot 5 of Section 18, and bounded on the South by the South line of said Government Lot 1 of Section 19, also,

All that portion of said Railway Company's 100.0 foot wide Branch Line right of way, being 50.0 feet wide on each side of said Main Track centerline upon, over and across Government Lot 2 of said Section 19, Government Lots 1, 2, 3, 4 of Section 20 and Government Lots 1 and 2 of Section 29, all in Township 25 North, Range 6 East, bounded on the North by the North line of said Government Lot 2 of Section 19, and bounded on the South by the South line of said Government Lot 2 of Section 29, EXCEPTING THEREFROM, that portion described in Quitelaim Deed from Burlington Northern Railroad Company to Donald and Eleanor Stahl dated April 19, 1994, being the Westerly 25.0 feet of said 100.0 foot wide right of way, lying between two lines drawn concentric with and distant, respectively, 25.0 feet and 50.0 feet Westerly, as measured radially from said Main Track centerline, bounded by two lines drawn parallel with and distant, respectively, 900.0 feet and 1,000.0 feet North, as measured at right angles from the South line of said Government Lot 2 of Section 29; ALSO EXCEPTING THEREFROM, that portion of Government Lot 4 in Section 20, Township 25 North, Range 6 East, described as follows: beginning at the northeast corner of said Government Lot 4, thence North 89°18'33" West, along the north line of said Government Lot 4, a distance of 1200.34 feet to a point of intersection with the west margin of the Northern Pacific Railroad right of way; thence South 26°23'06" east, along

9809181252

said west margin, 249.98 feet to the true point of beginning; thence continuing South 26°23"06" East, along said west margin 60 feet; thence North 63° 36' 54" east, 25 feet; thence North 26°23'06" West, 60 feet, to a point which bears North 63°36'54" east from the true point of beginning; thence South 63°36'54" west to the true point of beginning; ALSO EXCEPTING THEREFROM, that portion of Government Lot 4 in Section 20, Township 25 North, Range 6 East, described as follows: beginning at the northeast corner of said Government Lot 4, thence north 89° 18' 33" west, along the north line of said Government Lot 4, a distance of 1200.34 feet to a point of intersection with the west margin of the Northern Pacific Railroad right of way; thence South 26° 23' 06" east, along said west margin, 309.98 feet to the true point of beginning; thence continuing South 26°23"06" East, along said west margin 84.95 feet; thence North 63° 36' 54" east, 25 feet; thence North 26°23'06" West, 84.95 feet, to a point which bears North 63° 36' 54" east, of 54" east, 30° 36' 54" east from the true point of beginning; thence South 63° 36' 54" east form the true point of beginning; thence South 63° 36' 54" east form the true point of beginning; thence South 63° 36' 54" east to the true point of beginning; also,

All of Lots 1 through 68, inclusive, Block 9, according to the plat of the Town of Inglewood, as recorded in Volume 3 of Plat Books, page 169, records of King County, Washington, lying Westerly of a line drawn parallel with and 50.0 feet Easterly, as measured at right angles from said Main Track centerline, also,

Those portions of Lots 19, 20, 21, 22, 23 and 24, Block 6, according to the plat of the Town of Inglewood, as recorded in Volume 3 of Plat Books, page 169, records of King County, Washington, lying Westerly of a line drawn concentric with and distant 50.0 feet Easterly, as measured radially from said Main Track centerline; also,

Those portions of Lots 1 through 22, inclusive, Block 4, Lots 1 through 22, inclusive, Block 5, and Lots 11 through 22, inclusive, Block 3, all according to the plat of the Town of Inglewood, as recorded in Volume 3 of Plat Books, page 169, records of King County, Washington, lying Easterly of a line drawn parallel and concentric with and distant 50.0 feet Westerly, as measured at right angles and radially from said Main Track centerline; also,

Those portions of Lots 1, 2 and 8, Block 3, according to said plat of the Town of Inglewood, King County, Washington, lying Easterly of a line drawn parallel and concentric with and distant 50.0 feet Westerly, as measured at right angles and radially from said Main Track centerline; also,

Those portions of Lots 9, 10, 12, 13, 16, 17, 18, 19, 20, 21 and 22, Block 2, according to said plat of the Town of Inglewood, King County, Washington, lying Easterly of a line drawn parallel and concentric with and distant 50.0 feet Westerly, as measured at right angles and radially from said Main Track centerline, also,

All of Lots 1 through 41, Block 14, according to said plat of the Town of Inglewood, King County, Washington, EXCEPTING THEREFROM, those portions of said Lots 26 through 41 lying Easterly of a line drawn parallel and concentric with and distant 50.0 feet Easterly, as measured at right angles and radially from said Main Track

centerline, ALSO, EXCEPTING THEREFROM, those portions of said Lots 9, 10 and 11, lying Westerly of a line drawn concentric with and distant 25.0 feet Westerly, as measured radially from said Main Track centerline, ALSO, EXCEPTING THEREFROM, those portions of Lots 18 through 27 lying Westerly of a line drawn concentric with and distant 25.0 feet Westerly, as measured radially from said Main Track centerline, ALSO, EXCEPTING THEREFROM, those portions of Lots 28 and 29 sold to John and Elizabeth Hayden by Quitclaim Deed filed for record as King County Recording No. 9212311137 in and for said County, ALSO, EXCEPTING THEREFROM, those portions of Lots 24 and 25, lying Easterly of a line drawn concentric with and distant 25.0 feet Easterly, as measured radially from said Main Track centerline, ALSO, EXCEPTING 7 a line drawn for said County, ALSO, EXCEPTING 7 a line drawn concentric with and distant 25.0 feet Easterly, as measured radially from said Main Track centerline, also,

Those portions of Lots 0 through 7, inclusive, and Lots 11 through 16, inclusive, Block 1, according to said plat of the Town of Inglewood, King County, Washington, lying Easterly of a line drawn parallel and concentric with and distant 50.0 feet Westerly, as measured at right angles and radially from said Main Track centerline; also,

That portion, if any, of said Railway Company's Branch Line right of way lying Westerly of Lots 1 through 68, Block 9, Lots 19 through 24, Block 6, and Lots 1 through 41, Block 14; and lying Easterly of Lots 1 through 22, Block 4, Lots 1 through 22, Block 5, Lots 1 through 22, Block 3, Lots 1 through 22, Block 2, and Lots 0 through 20, Block 1, Town of Inglewood, as recorded in Volume 3 of Plats, page 169, records of King County, Washington, bounded on the North and South by the North and South lines of said Town of Inglewood; also

All that portion of said Railway Company's 100.0 foot wide Branch Line right of way, being 50.0 feet wide on each side of said Main Track centerline upon, over and across Government Lots 1, 2, 3 and 4 of the NE¼SW¼ of Section 32, Government Lot 2 of Section 31, all in Township 25 North, Range 6 East, and Government Lots 1, 2 and 3 and the NW¼NE¼SE¼ of Section 6, Township 24 North, Range 6 East, bounded on the North by the North line of said Section 32, Township 25 North, Range 6 East, and bounded on the South by the South line of said Government Lot 3 of Section 6, Township 24 North, Range 6 East, EXCEPTING THEREFROM, that portion sold to Arthur and Sallyann Holmboe by Quitclaim Deed dated August 17, 1994, described as follows:

Commencing at the Northeast corner of said Government Lot 1 of Section 32; thence West along the North line of said Government Lot 1 a distance of 91.75 feet to the Westerly line of said 100.0 foot wide Branch Line right of way; thence South 06°23'29" West along said Westerly line 932.07 feet to the True Point of Beginning; thence continuing South 06°23'29" West along said Westerly line 143.20 feet; thence South 89°17'01" East 25.12 feet to a point being 25.0 feet Westerly, as measured at right angles from said Main Track centerline, thence North 06°23'29" East 143.20 feet; thence North 89°17'01" West 25.12 feet to the True Point of Beginning.

ALSO EXCEPTING THEREFROM, that portion of Government Lot 1, in Section 32, township 25 North, Range 6 East, W.M., described as follows: beginning at the Northeast corner of that portion of the South 243 feet of said Government Lot 1 lying West of the Northern Pacific Railway right of way, as measured along said west right of way line (per survey recorded under A.F. # 9002228003 in volume 71 of surveys, page 72, records of King County, Washington); thence South 89°17'01" East a distance of 25.12 feet to a point which lies 25.00 feet westerly from the centerline of said Northern Pacific Railway as measured at right angles; thence South 06°23'29" West parallel with the centerline of said Northern Pacific Railway a distance of 142.03 feet to the beginning of a curve tangent to said line, thence continuing southerly, parallel with said Northern Pacific Railway, 106.66 feet along a curve to the right having a radius of 1327.69 feet and a central angle of 04°36'10" the chord of which bears South 08°41'34" west a distance of 108.83 feet to a point on the South line of said Government Lot 1 which lies 25.00 feet westerly from the centerline of said Northern Pacific Railway as measured at right angles; thence North 89°03'58" West along said South line a distance of 25.40 feet to the Southeast corner of said South 243 feet of Government Lot 1 lying West of said Northern Pacific Railway; thence Northerly 109.08 feet along a non-tangent curve to the left baying a radius of 1302.69 feet and a central angle of 04°47'52" the chord of which bears North 08°47'25" East a distance of 109.05 feet, thence North 06°23'29" East tangent to said curve a distance of 139.55 feet to the POINT OF BEGINNING.

9809181252

ALSO, EXCEPTING THEREFROM, that portion of the hereinabove described 100.0 foot wide Branch Line right of way, situated in said Government Lot 3 of Section 6, Township 24 North, Range 6 East, sold to Patrick and Vicki Burns by Quitclaim Deed filed for record September 18, 1996, as King County Recording No. 9701221277 described as follows:

Commencing at an iron stake at the intersection of the centerline of a private road with the shoreline of Lake Sammamish as shown on blueprint filed with deed recorded under King County Recording No. 1748265, said iron stake marking the Northwest corner of a track of land conveyed to W.C. Dahl by deed recorded under King County Recording No. 2808278; thence South 61°02' East to the Northwesterly line of the hereinabove described 100.0 foot wide Branch Line right of way; thence Southwesterly along said Northwesterly line on a curve concave to the Southeast having a radius of 766.78 feet a distance of 51.27 feet to the True Point of Beginning; thence continuing Southwesterly along said Northwesterly line 50.59 feet; thence South 61°02' East 25 feet, more or less, to a point being 25.0 feet Northwesterly, as measured radially from said Main Track centerline; thence Northeasterly along a curve concave to the Southeast having a radius of 741.78 feet and concentric with said Main Track centerline to a point which bears South 61°02' East from the True Point of Beginning; thence North 61°02' West 25 feet, more or less, to the True Point of Beginning; thence North 61°02' West 25 feet, more or less, to the True Point of Beginning; thence North 61°02' West 25 feet, more or less, to the True Point of Beginning; thence North 61°02'

ALSO EXCEPTING THEREFROM, that portion of Government Lot 1, in Section 6, Township 24 North, Range 6 East, W.M., adjoining the Easterly line of the belowdescribed Parcel "A" and described as follows: Beginning at the Northeasterly corner of the below-described Parcel "A"; Thence S 69°49'12" E along a radial line to a curve in

the railroad right-of-way for a distance of 25.00 feet to a point on a curve with radius of 5,754.65 feet and center point lying Southeasterly at S $69^{\circ}49'12"$ E; Thence Southerly and Westerly along said curve, parallel to the Westerly line of said railroad right-of-way and 25.00 feet Southeasterly as measured at right angles to said Westerly line, for an arc length distance of 250.79 feet through a central angle of $2^{\circ}29'49"$ to a point of tangency with a line bearing S $17^{\circ}40'59"$ W; Thence S $17^{\circ}40'59"$ W along said line for a distance of 59.90 feet; Thence N $72^{\circ}19'01"$ W for a distance of 25.00 feet to the Southeasterly corner of said Parcel "A"; Thence along the Easterly line of said Parcel "A" through the following courses; Thence N $17^{\circ}40'59"$ E for a distance of 59.90 feet to a point of tangency with a curve to the right having a radius of 5,779.65 feet; Thence Northerly and Easterly along said curve for an arc length distance of 251.88 feet through a central angle of $2^{\circ}29'49"$ to the Point of Beginning.

Parcel "A" Description

A portion of tracts 15 to 19 in the replat of Mason's Lakeside, according to the plat thereof recorded in Volume 37 of plats on page 55, records of King County, Washington, lying Easterly and Southeasterly of a line described as follows:

Beginning at the Northwest corner of said Tract 19; Running thence Easterly along the North line of said tract for 42.10 feet to the True Point of Beginning; Thence S 16°14'00" W for 152.70 feet; Thence S 51°34'00" W for 108.90 feet to an iron pipe on the shoreline of Lake Sammamish and on the line between Tracts 14 and 15 in said replat.

ALSO,

All that portion of said Railway Company's 200.0 foot wide Branch Line right of way, being 100.0 feet wide on each side of said Main Track centerline upon, over and across Government Lot 4 of said Section 6, Township 24 North, Range 6 East, bounded on the North and South by the North and South lines of said Government Lot 4; also,

All that portion of said Railway Company's 50.0 foot wide Branch Line right of way, being 25.0 feet wide on each side of said Main Track centerline upon, over and across Government Lot 1 of Section 7, Township 24 North, Range 6 East, bounded on the North and South by the North and South lines of said Government Lot 1; also,

All that portion of said Railway Company's 100.0 foot wide Branch Line right of way, being 50.0 feet wide on each side of said Main Track centerline upon, over and across Government Lot 2 of said Section 7, Township 24 North, Range 6 East, bounded on the North by the North line of said Government Lot 2, and bounded on the Southeast by the hereinafter described "Line A", EXCEPTING THEREFROM, the Westerly 30.0 feet of said 100.0 foot wide Branch Line right of way across Tract 6, Lake Sammamish Waterfront Tracts to Monohan, according to the plat thereof, lying between two lines drawn concentric with and distant, respectively, 20.0 feet and 50.0 feet Westerly, as measured radially from said Main Track centerline, ALSO, EXCEPTING

THEREFROM, the Westerly 30.0 feet of said 100.0 foot wide Branch Line right of way across Tracts 9 and 10, Lake Sammamish Waterfront Tracks to Monohan, according to the plat thereof, lying between two lines drawn parallel with and distant, respectively, 20.0 feet and 50.0 feet Westerly, as measured at right angles from said Main Track centerline, ALSO, EXCEPTING THEREFROM, the Southwesterly 25.0 feet and the Northeasterly 25.0 feet of said 100.0 foot wide Branch Line right of way, lying between lines drawn parallel and concentric with and distant, respectively, 25.0 feet and 50.0 feet from and on each side of said Main Track centerline, lying within the following described tract of land;

9809181252

Commencing at the East quarter corner of said Section 7; thence South 00°10' East along the East line of said Section 7 a distance of 74.4 feet to the present meander post on the shore of Lake Sammamish; thence North 79°51' West 490.0 feet; thence North 68°30' West 177.4 feet; thence North 54°45' West 298.6 feet; thence North 52°23' West 208.4 feet to a post set on the shore of Lake Sammamish; thence North 43°33' West 187.68 feet; thence North 48°00 East 40.60 feet to a point on the Southwesterly line of the hereinabove described 100.0 foot wide Branch Line right of way and the True Point of Beginning; thence continuing North 48°00' East 102.10 feet to a point on the Northeasterly line of the hereinabove described 100.0 foot wide Branch Line right of way; thence Northwesterly along said Northeasterly right of way line on a curve concave to the Northeast having a radius of 744.27 feet, central angle of 02°45'57" a distance of 35.93 feet; thence North 26°48'39" West, tangent to said curve, 100.07 feet; thence South 48°00" West 103.62 feet to said Southwesterly right of way line; thence South 26°48'39" East along said Southwesterly right of way line 72.92 feet to a point of curve; thence Southeasterly along a tangential curve concave to the Northeast having a radius of 844.27 feet a distance of 62.72 feet to the True Point of Beginning.

"Line A" Description

Commencing at the East quarter corner of said Section 7; thence South 00°10'

East along the East line of said Section 7 a distance of 74.4 feet to the present meander post on the shore of Lake Sammamish; thence North 79°51' West 490.0 feet; thence North 68°30' West 177.4 feet; thence North 54°45' West 147.7 feet to the True Point of Beginning; thence North 10°35' East to the intersection with the Southerly line of the "Issaquah to Redmond" County Road and there terminating.

All of said Railway Company's Branch Line right of way, varying in width on each side of said Main Track centerline upon, over and across said Government Lot 2 of Section 7, Township 24 North, Range 6 East, described as follows:

ALSO,

Beginning at the intersection with a line drawn concentric with and distant 50.0 feet Northeasterly, as measured radially from said Main Track centerline with the hereinabove described "Line A"; thence Southeasterly along the last described concentric line 72 feet, more or less, to the intersection with a line drawn parallel with and distant

70.0 feet Easterly, as measured at right angles from said "Line A"; thence South 10°35" West along the last described parallel line to a point being 25.0 feet Northeasterly, as measured radially from said Main Track centerline; thence Southeasterly along a line drawn concentric with and 25.0 feet Northeasterly, as measured radially from said Main Track centerline 145 feet, more or less, to the intersection with the hereinafter described "Line B"; thence North 10°35' East along said hereinafter described "Line B" to a point being 50.0 feet Northeasterly, as measured radially from said Main Track centerline; thence Southeasterly along a line drawn concentric with and 50.0 feet Northeasterly, as measured radially from said Main Track centerline 19 feet, more or less, to the intersection with a line drawn parallel with and distant 54.79 feet Westerly, as measured at right angles from the hereinafter described "Line C"; thence South 12°35'40" West along the last described parallel line 18 feet, more or less, to a point being 36.0 feet Northeasterly, as measured radially from said Main Track centerline; thence Southeasterly along a line drawn concentric with and 36.0 feet Northeasterly, as measured radially from said Main track centerline 52 feet, more or less, to the intersection with the hereinafter described "Line C", thence North 12°35'40" East along said "Line C" to a point being 50.0 feet Northeasteriy, as measured radially from said Main Track centerline; thence Southeasterly along a line drawn concentric and parallel with and 50.0 feet Northeasterly, as measured radially and at right angles from said Main Track centerline 490 feet, more or less, to the East line of said Section 7; thence South 00°10' East along said East line 68 feet, more or less, to a point being 15.0 feet Southerly, as measured radially from said Main Track centerline; thence Westerly along a line drawn concentric and parallel with and 15.0 feet Southerly, as measured radially and at right angles from said Main Track centerline 221 feet, more or less, to the intersection with the hereinafter described "Line D"; thence South 10°35' West along the hereinafter described "Line D" to a point being 50.0 feet Southerly, as measured at right angles from said Main Track centerline; thence Westerly along a line drawn parallel and concentric with and distant 50.0 feet Southerly, as measured at right angles and radially from said Main Track centerline 280 feet, more or less, to the intersection with the hereinafter described "Line C"; thence North 12°35'40" East along said hereinafter described "Line C" to a point being 18.0 feet Southerly, as measured radially from said Main Track centerline; thence Westerly along a line drawn concentric with said Main Track centerline 54 feet, more or less, to the intersection with a line drawn parallel with and distant 54.79 feet Westerly, as measured at right angles from the hereinafter described "Line C"; thence South 12°35'40" West along the last described parallel line to a point being 50.0 feet Southwesterly, as measured radially from said Main Track centerline; thence Westerly along a line drawn concentric with said Main Track centerline 18 feet, more or less, to the intersection with the hereinafter described "Line B"; thence North 10°35' East along the hereinafter described "Line B" to the intersection with a line drawn concentric with and distant 15.0 feet Southwesterly, as measured radially from said Main Track centerline; thence Northwesterly along the last described concentric line 220 feet, more or less, to the intersection with the hereinabove described "Line A", thence North 10°35' East along said "Line A" 68 feet, more or less, to the Point of Beginning."

7

18/46 Page 11 of 12

9809181252

"Line B" Description

Commencing at the East quarter corner of said Section 7; thence South 00°10' East along the East line of said Section 7 a distance of 74.4 feet to the present meander post on the shore of Lake Sammamish; thence North 79°51' West 490.0 feet; thence North 68°30' West 97.1 feet to the True Point of Beginning; thence North 10°35' East to the intersection with the Southerly line of the "Issaquah to Redmond" County Road and there terminating.

'Line C"/Description

Commencing at the East quarter corner of said Section 7; thence South 00°10' East along the East line of said Section 7 a distance of 74.4 feet to the present meander post on the shore of Lake Sammamish; thence North 79°51' West 490.0 feet; thence North 68°30' West 30.81 feet to the True Point of Beginning; thence North 12°35'40" East 189.7 feet to the intersection with the Southerly line of the "Issaquah to Redmond" County Road and there terminating

"Line D" Description

Commencing at the East quarter corner of said Section 7; thence South 00°10' East along the East line of said Section 7 a distance of 74.4 feet to the present meander post on the shore of Lake Sammamish; thence North 79°51' West 237.1 feet to the True Point of Beginning; thence North 10°35' East 100 feet, more or less, to the intersection with the Southerly line of the "Issaquah to Redmond" County Road and there terminating.

ALSO,

All that portion of said Railway Company's 200.0 foot wide Branch line right of way, being 100.0 feet wide on each side of said Main Track centerline upon, over and across Government Lot 1 and the SW!4SW!4NW!4 of Section 8, Township 24 North, Range 6 East, bounded on the Northwest by the West lines of said Government Lot 1 and the SW!4SW!4NW!4, and bounded on the Southeast by the East line of said Government Lot 1; also,

All that portion of said Railway Company's 100.0 foot wide Branch Line right of way, being 50.0 feet wide on each side of said Main Track centerline upon, over and across Government Lot 2 of said Section 8, Government Lots 1, 2 and 3 of Section 17, Government Lots 1 and 2 and the $E_{2}^{\prime}SW_{4}^{\prime}$ of Section 16, the $E_{2}^{\prime}NE_{4}^{\prime}NW_{4}^{\prime}$ and the E_{2}^{\prime} of Section 21, and that portion of the $E_{2}^{\prime}NE_{4}^{\prime}$ of Section 28 lying Northerly of the Southerly right of way margin of Northwest Gilman Boulevard (State Road No. 2, Renton-Issaquah Road), all in Township 24 North, Range 6 East.

Case 2:15-cv-00284-MJP Document 67-2 Filed 05/13/16 Page 1 of 8

Exhibit B

Case:120B3evv00072554NMBHP Document 20923 Hided035127161 Hzage:2206188

Bill Hilchkanum & Mary Hilchkanum

to

Right of Way Deed

}

S. L. S. and E. R.'Y Co.

In Consideration of the benefits and advantages to accrue to us from the location construction and operation of the Seattle, Lake Shore and Eastern Railway in the County of King in Washington territory we do hereby donate grant and convey unto said Seattle Lake Shore and Eastern Railway Company a right of way one hundred (100) feet in width through our lands in said County described as follows to wit: Lots one (1) two (2) and three (3) in section six (6) township 24 North of Range six (6) East.

Such right of way strip to be fifty (50) feet in width on each side of the center line of the railway track as located across our said lands by the Engineer of said Railway Company which location is described as follows to wit:

Commencing at a point 410 feet West from North East corner of Section six (6) township 24 N, R. 6 East and running thence on a one (1) degree curve to the left for 753 3/10 feet thence South 16 degrees and 34 min. West 774 2/10 feet thence with a 3 degree curve to the right for 700 feet thence with an 8 degree curve to the right for 260 4/10 feet thence South 58 degrees and 24 minutes West 259 6/10 feet thence with an 8° curve to the left for 564 4/10 feet thence South 13° 15' W 341 4/10 feet thence with a 6° curve to the right for 383 3/10 feet thence S 36° 15 W 150 feet to South boundary of lot 3 of said Sec. 6 which point is 1320 feet North and 2170 feet west from SE corner of said Sec. 6.

And the said Seattle Lake Shore and Eastern Railway Company shall have the right to go upon the land adjacent to said line for a distance of two hundred (200) feet on each side thereof and cut down all trees dangerous to the operation of said road. To have and to hold the said premises with the appurtenances unto the said party of the second part and to its successors and assigns forever.

In witness whereof the parties of the first part have hereunto set their hands and seals this 9th day of May A.D. 1887.

Signed Sealed and delivered in the presence of

B.J. Tallman	}	Bill [his mark] Hilchkanum.	[Seal]
D.T. Denny	}	Mary [her mark] Hilchkanum.	[Seal]
Territory of Washington County of King	} } SS		

I hereby certify that on this 9th day of May A.D. 1887 before me a Notary Public in and for Washington Territory personally came Bill Hilchkanum and Mary Hilchkanum to me known to be the individuals described in and who executed the within instrument and acknowledged that they signed and sealed the same as their free and voluntary act and deed for the uses and purposes therein mentioned.

And the said Mary Hilchkanum, wife of said Bill Hilchkanum, upon an examination by me separate and apart from her said husband when the contents of said instrument were by me fully made known unto her and she was by me fully apprised of her rights and the effect of signing the within instrument did freely and voluntarily separate and apart from her said husband sign and acknowledge the same acknowledging that she did voluntarily of her own free will and without the fear of or coercion from her husband execute the same.

Witness my hand and official seal the day and year in this certificate first above written.

B.J. Tallman {seal} Notary Public in and for Washington Territory

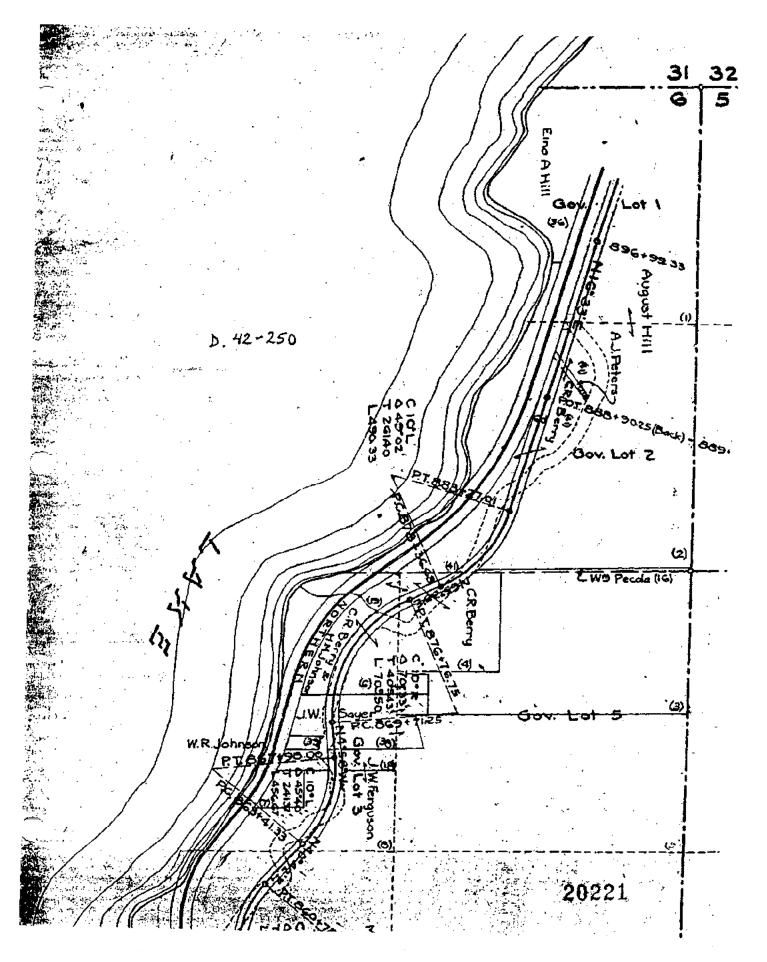
Casse 120135 ev V 007854 MBHP Document 20923 Hited 095/137/161 Hagge 44 of 188

Filed for record at the request of Burk and Haller, May 9th A.D. 1887 at 6 mins. past 1 PM.

Lyman Wood County Auditor

1

:



Case 120B 5 cv + 007854 MBHP Document 10923 Hited 0351 1371 61 Hzage 66 co f88

- prime of y Jaleman ____ Young Anderson. TUT Waller territory of Martin form? former for Journa I himby certing that on this 6th day of they distant before me a totany public in and for Washington consu_ 20ans. and non the the Runn to be the scribed in and the executed the perthin instrum that he pioned and realed the sume as under the wetting and and such for the uses and The Mitness my hand and official peak the day and Marshi the certificate fust above mitting B Sallman - - No fortain Public in and for Martinista Forting hiered at the require of Burk and Waller. Asay 9th a. 5 1882 Takers musikar for & tu Lyman Wood Dorinty auditor 34491 Bill Voild Raman and ye Bight of Way Deed 6 . R. M. Co. In Consideration of the haupt and advantages to accrue to us from the bration construction attom of the Sulthe Date plane and costine Randway a in Malminoran timery we do hereby doniet with fait Gette Sake Thou and Cartin million ing the of way one hundred (100) fort in with through an lande in para bounty described as follows to wit 2 Sother One (1)_tro (2) and there (3) in perton per (6) Multi 24 South of Rouse Sig (6) East . Side of the cutte line of the martway trade or broated across our is by the triguese of point routway bourgang which breation is duration as follows. It wat. 20222 Vol. 42 Pg. 250

communing at a fourt to get went from tout is comes of destron fig. (6) township 24 is to tast ma muning there on a one (1) degree cure is the left for 7533 feet. there is 724 2 gul the degrees and 34 minutes Weiter 724 2 gul there of write a dargen curve to the right for for ful time with an targe eners to the reaght for 260. to feet there south 58 augues and 24 min work 259 to feet thence with an Secure to the left in 564 1/ July trunce truth 13, 15' mr. 341 for July there with a bound In the night for 383 for ful theman & 36. 15. W 150 feet to south formal of late 3 of pour Sice 6. which former is 1320 fer North and 2120 f while from the Come of Danie See 6 and the fact restrice backer there and takting harmony contrany phalls have the maple to go when the land adjoin sand line you dustance of two tundered (200) get on each sale there and ent down all the innerious to the operation of band to have and to have the card primine with the apprention with the fand party of the ferred part and to its successory and assigns. Erwa En mint daar van en star parte star parte fand hand band here she was a second a second) Bill the Hick Roman un prenerier on Ry Jallman Wang & Hildataman . s fr 55 Juny Journa of Marlinister Normity of Herry . I benerg certitying that on this ? " dring a a 5.1332. hope me a bottomy - Cublice in and for Wardington Fariton personally council. Bill you which have made Many . Bills u-iit to me know to be the quaintainale described in and tide the within mitture and adminical ged that they promise our process the pame as the gue and work and and area for the une and furtores then this the parde Many Hild Minute proport same - attom by me perpensite and apart from Bur farme Russin when the contrictor of bard matter while show by swing alling alling 20223

wh

Case 120B Serve 0072554 MBHP Document 20923 Filded 0551 271 51 Frage 80 of 18

252 mini with his ound plus was by me fully appress of her my esting signing the within instrument and give - alfettationand alpart from Bur bound husband per -actimitedia tu pun acknow ging that the dist when vely of the owner free will and without the fear of a concin Prinstornal execute the pame Mitness. my liques and peal_the day in this entryicate first above written - B. J. Sallana ____ trosting & utter in and 2n Vicilington tout agat the right of Buck & Waller Wo 9th a + 1882 we have I Fills Lipman Wood 10 ounty anditon 50. Alfred Pearson + min 34 - A - A -Bight of Way bear Mini Nei 24 5. S. Sature & R. M. Co. Ini Considucation of the militand advantages to accure to us from attoil of the sealthe Sake Thre and Eastern with attention bolisity of King in Wardington - Jerritry we as hereby donate grant and one when mits pard - hister Revenue Bartin Railway Company a mapt of way Contraction as follows to with a land with ment quarter of North West quarter etter suger (26) tourishing sweet pix (26) toute wer (5) Luns -Such make of many strike to be fifter (50) nou of the suiter "Time of the waiter on the _... ... paid lands by the enquires of band -intuctor breation we discribed as follow Boundering at a point 1030 feet due both fine quanter system Semile of werts touriday of Section Ergen (t) touriship tunuty six ((216) - Touter of Rouse five (5) East time also station S. S. F. line and muning theme with 772 - 330t ್ರು 20224

Case 2:15-cv-00284-MJP Document 67-3 Filed 05/13/16 Page 1 of 6

Exhibit C

the said Rec P. Carroll. sary other Deriffith Rus P Daniels (ual) i bija ma. State of Trashington as 2 at a reg-County of King S. P.O. Carroll notary Public in and ty held in for said County and State do hereby artify that on this 18 day up described of December AD 1889 personally appeared before me Rees P mama Daniels to me known to be the individual described in and rted articles who executed the within instrument and acknowledged that Trian Chum he signed and sealed the same as his free and voluntary articles act and deed for the uses and purposes there in mentionet of said Swen under my hand and official seal this is day of ied by December AD 1889 folkte of OPbarroll. rast by Filed for record at request Rees Daniels Decigners at 11 min porter tionofthe WRAnnik ud party County auditor and conve 2 County Acputy 3 44096 northern Pacific RR Co 2 ch bu vista may or Samuel & middleton. iled in Pacific Devision corner of Deed Nol 1892 Contract No 5474 5 the Sown Northurn Pacific Railroad Company. Billderia This Indenture made the Twenty sixth day of august in Kigen ig the bound of our Lord one thousand eight hundred and eighty mice the there in and between the Northern Pacific Railroad Companya and ft to the poration created by and existing under an act of the bin four (4) gress of the United States of america entitled an activementer ty feet Lands to aid in the Construction of a Railroad and Selegra terly direc Line from Lake Superior to Puget Sound, on the Pacific Cond officity by the Northern Route "approved July ander party of the first I land part, the Contral Frust Company of tew york, a corporation frontage existing under the laws of the Stale of new york truster, and and to dera certain indeseture of mortgage or Died of Inst made abyteriase by the said party of the first part and bearing date the Witness first day of January AD one thousand eight hundardan set his eighty one, party of the second part and Samuel onthe detter of the loty of Onoma with County of Preace

Case 2:15-cv-00284-MJP Document 67-3 Filed 05/13/16 Page 3 of 520 Territory of Machington party of the third part Whereas the said an party of the first part, under and by vistue of the said act o the. Conques became and to the eestam lands ato in m the Verritory of Washington, and dia lives to the saw the pasty of the second past a mortgage inter alia of the dlands of: in trust for the purposes there we mentioned anna isst nos anuary AD. las filed and recorde in the all Und Whereas At. 16)1 in said morta usua o tal terfirst part shall as times beat liberty to Rev at any parcel or arcels of said 2 mile An him actent shall sum reasonable te a b moti bel there of approved by the said party of the second past, and that sig apondeposit, of the proceedo of such sale or sales off Hi anid hadu by the second bo 15Whithis muhous brother to Witter lhe its authors orattornum heliage the and and d the and haid for from the said trasty of hi Kar not hart has contracte west the said harty of te third hart. the harcelo of the said an and which are hereinen tendescribed. free ronut ъf. brame of the said mon fre acque for the price renua him not less than maisal there a approved lse atter of the acound hart; and the said Strue hasbecomera am harts here to 3 or the husbore of releasing the said land hereby Rai said encumbrance so second, 6 dor Mind hast his heirs and assigns sho aar ne same free from any her existing by reason of sa it. his Indenture Witness eth That the are id hatter iset and this wyms said howers in said mortgage expressed ofa dotallo Ters no tates a the themises and for and in some hA i tionof this Boucand hundred twenty Jours and 23 (14 the said party of the first wh part, and he hast, well and truly paid, at and befo Car galinaassa lovery of these presents corf the seccist of which and have granted barganed and sold a řeli co , these to grant bargain

Case 2:15-cv-00284-MJP Document 67-3 Filed 05/13/16 Page 4 of 6 521 asthe said and sell alien release convey and confirm unto the said party of idact of the third part his heirs and assigns the following descubed tract situate in or parcels of land aituate and being in the bounty of King in cento the said the desistory of thachington that is to say the north east quarter said lands of north east quarter and the Lot numbered drug a) of section to the first no seven (7) and the Lots mumbered one (1) and three (3) and north d lighty and east quaster of north east quarter of section no reventioner the Interior all in Cownship no Swenty four (24) north of Range to six und covenant (6) east of the Willamette meridian containing according d partyo to the United States Government survey one hundred think act forthe seven and the (1379 garres more or two Gogether with all and price or singular the hereditaments and appentenances there with ppraisal belonging or in anywise appertaining and all the estat andthat right title interest property claim and demand whatsoever with the of the said parties of the first and second parts and of and reach bond Athen respectively in law equity or otherwise, of in and to the same and every part thereof or have and to beld rexecuted the said granted and conveyed lands and premine with the land the appartenances unto the said party of the third parts. rd Whereas his heirs and assigns, forever, free and clean of the line land con and encumbrance of the said badentiere of mortgoingen thesaid of all the trusts therein or thereby declared or contration Lenaun Free and clear of all other hins charges and en unit minos s specifie except taxes and assessments if any levied or assessed the said since the Swenty six the day of august the weg and the ecome a said party of the first part for itself and its concerne d hereby does by these presents covenant and agree to and with aid party said party of the third part his heirs and assigns nd hold it shall and will Morriard and Defend the title the long raid mont granted premises unto the said party of the third part ties of the his heirs and assigns forever against the lawful dame varia. of all persons whomsoever except for taxes orasses must ed estates as aforesaid; and as to which if any the said party of the of love third part hereby assumes to pay the same In Witness allars unto where of the said parties of the first and second parts has arty of the caused these present to be realed with their respectives lingand corporate seals the day and year first above written acknowl Northean Pdaific Railsond Company leased, con Ry Jaures 13 William the baraam.

e 5 of 6 522Sial Assistant Secretary allet beard Barl prov Central Invist Company of new york Just fixed By EArances Hyde 2nd vice President thesa Seal attest Cot Babcock Secritar thorit Sealed and delivered in presence of . hesia L Roudder 8 Hra Frank & Barl ann State of Rewyork. ao. Cants bity and bounty of Arevelork Be it remembered that on ham this thirty first day of Detoder ADone thousand eight hundred useda and eighty mine before me personally appeared fames B Trillians have with whom I am personally acquainted and who is known atmi to me to be the Vice President of the northern Pacific Railroad. afore Company the corporation that is described in and that execut Eburs ed the foregoing instrument as the party of the first part this Seal. to; and who being by me duly sworn said that he knows Filed the corporate seal of said bompany; that the seal affired to the foregoing instrument as such is said corporate seal that The same was affixed to the foregoing instrument by authority of the Board of Directors of baid Company and hat 44320 Mest recigned the said instrument by like authority and the said James B Hilliams at the same time acknowledged the John oregoing instrument to be the act and deed of the said north This c in Pacicif Railroad Company and that said Company The St. executed the same freely and volustarily for the uses and incor purposes therein expressed In Witness Where of I have herewat of the at my hand and affired my official real at my office in the past. bity of Trew york the day and year last aforesaid Alcon. tontos. mart L R. Hudder Seal. Commissioner of Deeds in Auvijork for Servitory of Theshington Dolld State of Rew York. hereby City and County of Towoforth. secone Be it remembered that on this seventh day of November AD one thousand eight hundred and ing de eighty mue before me personally appeared & Francos Hydewith ing M hom I am personally acquainted and who is known to me titula to fathe Second Vice President of the bentral Frust Company Lot in Seten york the corporation that is described in and that evewith a ted the foregoing instrument as the party of the second part appur. and who being the me duly sworm said, that he taini

23start Secretary mnows the es oporate seal of said bompany; that the seal of of new York Fruster fixed to the foregoing instrument as such is said or porate seal that 2nd vice President The same was officed to the foregoing instrument by aun Secretary thority of the Board of Directors of said company and that he signed the said instrument by the authority and the said & Francis Hyde at the acome line acknowledged the fore going instrument to be the act and deed of the said the Central Drust Company of New york and that said con red that on pany executed the same freely and voluntarily for the st hundred used and purposes therein expressed on Witness Where of melo BThillian have herewits set my hand and affired my official seal 20 is known at my office in the bity of new york the day and year last e Railwood aforesaid. Burs d that execut L R. Kidder Seal Commissioner of Deeds in Auvyork for Servitory of the hund Filed for record at sequest brante Dec 19th song at 20 min past 1 min. WRADINE iset part there the knows al affired County auditor horate seal Deputy strumentby 44320 Wheit Ceast Sup Co. Harranty Deed. and and that ty and the John F Lloyd. wledged the This Indenture, made the 23rd day of December 1009 between the said north The West board Improvement Conipany, a corporationed 1. Company incorporated, organized and existing under and type the uses and of the laws of thashing tow Cerritory, the party of the fun ave hereunts part, and John Chard of Seattle Wash the party of the fice in the second part; Witnesseth that the said party of the first part for and in consideration of two hundred and ten Pollars to it haid by the said party of the second part, does itory of the shington hereby grant, bargdin sell and convey to said party of the second part and to his heirs and assigns forever, the follow. hat on this ing described tracts or parcels of real estate, lying and be undred and ing in the boundy of King, Firitory of Trachington and par cos by dewith ticularly bounded and described as follows; to wit all of enous to me Lot fifteen (10) in Block thirty five (00) Gilman Park Together t Company with all and singular the tenements, here ditaments and d that eveappurtenances there with belonging, or in anyevice apper alcond part taining, and also, all the estate, right title and inte that the

EXHIBIT 5

C KeyCite Yellow Flag - Negative Treatment Declined to Follow by Haggart v. United States, Fed.Cl., December 18, 2012

299 F.3d 1077 United States Court of Appeals, Ninth Circuit.

KING COUNTY, a political subdivision of the State of Washington, Plaintiff–counter–defendant–Appellee, v. John RASMUSSEN; Nancy Rasmussen, husband

and wife, and their marital community, Defendants–counter–claimants–Appellants.

No. 01–35610.

Argued and Submitted June 13, 2002.

Filed Aug. 9, 2002.

County filed suit to quiet title to 100-foot-wide strip of land that bisected landowners' property and to obtain declaration of its rights to use former railroad right of way for public trail. Landowners filed counterclaims and removed action. The United States District Court for the Western District of Washington, Barbara J. Rothstein, Chief District Judge, 143 F.Supp.2d 1225, entered summary judgment for county, and landowners appealed. The Court of Appeals, Betty B. Fletcher, Circuit Judge, held that: (1) action was properly removed under federal question jurisdiction; (2) original homesteader of surrounding tract had power to convey either easement or fee simple title at time of conveyance to railroad; (3) under Washington law, landowner conveyed fee simple title and thus landowners had no reversionary interest when railway was abandoned; (4) district court did not have authority to review action of Surface Transportation Board (STB) under Rails to Trails Act; (5) county did not violate First or Second Amendment rights of landowners; and (6) landowners due process and rights to compensation for taking of land were not violated.

Affirmed.

West Headnotes (23)

[1] Removal of Cases

Cases Arising Under Laws of United States

Quiet title action was properly removed where it could have been originally brought in district court under federal question jurisdiction, inasmuch as plaintiff based a legal right to strip of land in question on federal Rails to Trails Act. 16 U.S.C.A. § 1247(d).

2 Cases that cite this headnote

[2]

Federal Civil Procedure Matters considered in general Federal Civil Procedure Matters considered

Overlength portions of pro se parties' briefs in response to opposing party's motions were properly struck pursuant to local rule, as were legal arguments contained in separate declaration filed in response to motion to dismiss. U.S.Dist.Ct.Rules W.D.Wash., Rule 7.

6 Cases that cite this headnote

[3]

Federal Courts Summary judgment

A grant of summary judgment is reviewed de novo.

Cases that cite this headnote

[4]

Railroads

Fitle, estate, or interest acquired

Homesteader who had perfected his title to homestead property before he conveyed interest in strip of land to railway had power to convey either easement or fee simple title, even though homesteader had not yet received patent for land. Act March 3, 1873, § 1, 17 Stat. 602.

Cases that cite this headnote

[5] Railroads

Fitle, estate, or interest acquired

law, Under Washington homesteaders' right-of-way deed to railroad conveyed fee simple interest, not easement; although deed anticipated that right of way would be used to operate railroad, deed did not actually condition conveyance on such use, deeds from other landowners in same year contained additional language to explicitly restrict grant for railroad purposes, and homesteaders' conduct in excepting out right-of-way in subsequent conveyances was inconsistent with conveyance of mere easement.

10 Cases that cite this headnote

[6]

Railroads

Fitle, estate, or interest acquired

Under Washington law, a conveyance of a right of way to a railroad may be in fee simple, or it may be an easement.

1 Cases that cite this headnote

^[7] Deeds

Erection by deed in general

Under Washington law, intent of the parties is of paramount importance in determining what interest a deed conveyed.

Cases that cite this headnote

[8] **Deeds** ←Language of instrument

Deeds

Extrinsic circumstances

Under Washington law, to ascertain the intent of the parties to a deed, one must look to the language of the deed as well as the circumstances surrounding the deed's execution and the subsequent conduct of the parties.

Cases that cite this headnote

^[9] Deeds

Extrinsic circumstances

Under Washington law, a finding of ambiguity in the language of the deed is not required to consider extrinsic evidence of the surrounding circumstances and the subsequent conduct of the parties.

Cases that cite this headnote

^[10] Railroads

Fitle, estate, or interest acquired

Under Washington law, fact that grantors received no monetary consideration in return for conveyance of right of way to railroad was of little weight in determining whether deed was intended to convey easement or fee simple title to strip of land.

4 Cases that cite this headnote

[11] Railroads

-Title, estate, or interest acquired

Under Washington law, whether the parties to railroad right of way deed used a statutory form deed is a significant factor in determining their intent to convey fee simple as opposed to easement; if parties utilized statutory warranty form deed and granting clauses convey definite strips of land, grantors intended to convey fee

simple title unless additional language in deeds clearly and expressly limits or qualifies the interest conveyed.

9 Cases that cite this headnote

[12] Railroads

Fitle, estate, or interest acquired

Under Washington law, deed of railroad right of way did not give rise to presumption that deed conveyed fee simple interest where it did not follow statutory warranty deed form.

3 Cases that cite this headnote

^[13] Easements

Mature and elements of right

Use of the term "right of way" in the granting clause of deed as a limitation or to specify the purpose of the grant generally creates only an easement.

1 Cases that cite this headnote

^[14] Easements

Nature and elements of right
 Railroads
 Conveyances to or for Railroad Company
 Railroads
 Title, estate, or interest acquired

Term "right of way" in deed can have two purposes: (1) to qualify or limit the interest granted in a deed to the right to pass over a tract of land (an easement), or (2) to describe the strip of land being conveyed to a railroad for the purpose of constructing a railway.

1 Cases that cite this headnote

[15] Easements

-Nature and elements of right

Under Washington law, circumstances surrounding execution of deed were relevant in determining whether it was intended to convey fee simple interest or easement.

1 Cases that cite this headnote

[16] Federal Courts

Dismissals for failure to state claim are reviewed under de novo standard. Fed.Rules Civ.Proc.Rule 12(b)(6), 28 U.S.C.A.

1 Cases that cite this headnote

[17] Federal Courts

Dismissals for lack of subject matter jurisdiction are reviewed de novo. Fed.Rules Civ.Proc.Rule 12(b)(1), 28 U.S.C.A.

1 Cases that cite this headnote

^[18] Eminent Domain

Real property in general

Landowners had no claim for just compensation for taking of strip of land for bikeway where fee simple interest, not easement, in land had been conveyed by landowners' predecessor to county's predecessor, railroad, such had they had no ownership interest. U.S.C.A. Const.Amend. 5; West's RCWA Const. Art. 1, § 16.

1 Cases that cite this headnote

[19] Federal Courts —Railroads; national trail system

District court did not have subject matter jurisdiction to consider challenge to authority of Surface Transportation Board to apply National Trail System Act to rail spur line; judicial review of order could only be obtained directly from a Court of Appeals. National Trails System Act, § 8(d), 16 U.S.C.A. § 1247(d); 28 U.S.C.A. §§ 1336(b), 2321(a).

2 Cases that cite this headnote

[20] Civil RightsProperty and housing

and housing

In absence of any allegation that county violated any local policy, practice, or custom, county could not be held liable under § 1983 for alleged violation of landowners' rights to petition government for redress of grievances for allegedly refusing to communicate further with landowners protesting use of railroad right of way for public trail. U.S.C.A. Const.Amend. 1; 42 U.S.C.A. § 1983.

5 Cases that cite this headnote

^[21] Civil Rights

Governmental Ordinance, Policy, Practice, or Custom

Counties are liable for constitutional violations under § 1983 only if the individual officer who committed the violation was acting pursuant to a local policy, practice, or custom. 42 U.S.C.A. § 1983.

7 Cases that cite this headnote

^[22] Civil Rights

Governmental Ordinance, Policy, Practice, or Custom

Failure to allege that the violation occurred pursuant to a county custom or practice precluded any claim that county violated citizen's Second Amendment right to bear arms when it obtained order prohibiting him from possessing gun. U.S.C.A. Const.Amend. 2; 42 U.S.C.A. § 1983.

1 Cases that cite this headnote

[23]

Constitutional Law Real property in general Eminent Domain Easements and other rights in real property

Landowners who had no reversionary interest in railroad right of way were not deprived of property right without due process of law and did not suffer condemnation without compensation when right of way was converted to public trail. U.S.C.A. Const.Amends. 5, 14; National Trails System Act, § 8(d), 16 U.S.C.A. § 1247(d)

Cases that cite this headnote

Attorneys and Law Firms

***1079** J. Jarrette Sandlin, Sandlin Law Firm, Zillah, WA, for the defendants-counter-plaintiffs-appellants.

Howard P. Schneiderman and Scott Johnson, King County Prosecuting Attorney's Office, Seattle, WA, for the plaintiff-counter-defendant-appellee.

Appeal from the United States District Court for the Western District of Washington; Barbara J. Rothstein, Chief District Judge, Presiding. D.C. No. CV-00-01637-BJR.

Before B. FLETCHER and GOULD, Circuit Judges, and MURGUIA, District Judge.¹

OPINION

BETTY B. FLETCHER, Circuit Judge.

This case arises from a dispute over a 100–foot–wide strip of land running along a portion of the eastern shore of Lake Sammamish in King County, Washington, ***1080** that was formerly used as part of a railway corridor. King County filed suit against the Rasmussens to quiet title over this strip of land, which bisects the Rasmussens' property, and to obtain a declaratory judgment that it is entitled to quiet enjoyment of the strip.

King County claims it owns a fee simple estate in the strip. The Rasmussens, in turn, claim that their predecessors in interest granted only an easement over the strip and that the rights in the easement have reverted to the Rasmussens so that they now have fee simple title to the strip. The district court granted summary judgment in favor of King County and dismissed the Rasmussens' counterclaims. Because we conclude that no genuine issues of material fact exist for trial and that King County holds the strip in fee simple, we affirm.

I.

Factual and Procedural Background

In 1876, homesteaders Bill Hilchkanum and Mary Hilchkanum claimed property along the eastern shore of Lake Sammamish in King County, Washington. They received their final ownership certificate in 1884 and their fee patent in 1888. On May 9, 1887, the Hilchkanums conveyed an interest in the strip to the Seattle Lake Shore and Eastern Railway Company ("the Railway"). The text of the "Right of Way Deed" is as follows:

In consideration of the benefits and advantages to accrue to us from the location construction and operation of the Seattle Lake Shore and Eastern Railway in the County of King in Washington Territory, we do hereby donate grant and convey unto said Seattle Lake Shore and Eastern Railway Company a right of way one hundred (100) feet in width through our lands in said County described as follows to wit

Lots one (1) two (2) and three (3) in section six (6) township 24 North of Range six (6) East.

Such right of way strip to be fifty (50) feet in width on

each side of the center line of the railway track as located across our said lands by the Engineer of said railway company which location is described as follows to wit [legal description in metes and bounds].

And the said Seattle Lake Shore and Eastern Railway Company shall have the right to go upon the land adjacent to said line for a distance of two hundred (200) feet on each side thereof and cut down all trees dangerous to the operation of said road.

To have and to hold the said premises with the appurtenances unto the said party of the second part and to its successors and assigns forever.

The deed was handwritten by a notary public.

Mary Hilchkanum later conveyed lots 1 and 3 of the homestead property to her husband by quitclaim deed. The conveyance is "less (3) acres right of way of Rail Road." Bill Hilchkanum then conveyed lot 1 to Chris Nelson "less three (3) acres heretofore conveyed to the Seattle and International Railway for right of way purposes." The deed by which the Hilchkanums conveyed lot 2 of their homestead property did not contain an exception for the railroad right of way. The Rasmussens claim that the right of way bisects portions of lots 2, 3, and 5.²

The Railway, and its successor Burlington Northern, built a track on the strip of ***1081** land and used the track regularly for rail service until approximately 1996. In 1997, Burlington Northern sold its railway corridor, including the Hilchkanum strip, to The Land Conservancy of Seattle and King County ("TLC").

On June 11, 1997, TLC petitioned the United States Surface Transportation Board ("STB") to abandon use of the corridor for rail service under the National Trail System Act, 16 U.S.C. § 1247(d) ("Rails to Trails Act"). The STB approved interim trail use of the corridor—called railbanking—by King County and issued a Notice of Interim Trail Use. The County then purchased the corridor from the TLC and obtained title to the right of way carved from the Hilchkanum property.³

The Rasmussens oppose King County's efforts to railbank the right of way and claim that King County has no right to use the right of way as a trail because the Railway and its successors held only an easement for railroad purposes. As a result, King County brought this action in state court to quiet title and to obtain a declaration of its rights in the strip. The Rasmussens removed the action to federal court and counterclaimed with allegations that King County violated their First, Second, Fifth, and

Fourteenth Amendment rights and violated 16 U.S.C. § 1267(d), 42 U.S.C. § 1983, 28 U.S.C. § 1358, and Article 1, Section 16 of the Washington state constitution.

King County moved for summary judgment on its claim to the property and moved to dismiss the Rasmussens' counter-claims for failure to state a claim and for lack of subject matter jurisdiction. In response to these motions, the Rasmussens filed two over-length briefs and a declaration from Mr. Rasmussen containing several additional pages of legal argument. King County filed its reply and moved to strike the over-length portions of the Rasmussens' briefs and the legal arguments in Mr. Rasmussen's declaration. They also moved to strike inadmissible evidence from the briefs and the declaration. The Rasmussens filed a brief in response to King County's motion to strike as well as a separate surrebuttal brief. King County moved to strike the surrebuttal brief.

In a published opinion, the district court struck the over-length portions of the Rasmussens' response brief as well as the legal arguments in Mr. Rasmussen's declaration. *See King County v. Rasmussen*, 143 F.Supp.2d 1225, 1227 (W.D.Wash.2001). It also struck a paragraph in the response brief that indicated that Bill Hilchkanum was a Native American and was illiterate; the Rasmussens cited no evidence in support of this assertion in their brief to the district court. *Id.* at 1227–28. The district court also agreed to strike the surrebuttal brief. *Id.* at 1228. Finally, it granted King County's motion for summary judgment and dismissed the counterclaims. *Id.* at 1231. The Rasmussens appeal.

II.

Jurisdiction

^[1] The district court had jurisdiction over this removal action if King County ***1082** could have brought the case in federal court in the first place. 28 U.S.C. § 1441(a). King County could have brought this action in federal court initially because the district court would have had federal question jurisdiction pursuant to 28 U.S.C. § 1331. King County's complaint included an allegation that it had a legal right to the strip of land in question even if the original deed conveyed only an easement. King County relied on 16 U.S.C. § 1247(d) as the source of this right. Thus, there was a federal question on the face of the well-pleaded complaint. *See Patenaude v. Equitable Life Assurance Soc'y of United States*, 290 F.3d 1020, 1023

(9th Cir.2002) ("The presence or absence of federal-question jurisdiction is governed by the well-pleaded complaint rule" (quoting *Caterpillar, Inc. v. Williams,* 482 U.S. 386, 392, 107 S.Ct. 2425, 96 L.Ed.2d 318 (1987)) (internal quotation marks omitted)).

This court has appellate jurisdiction over the district court's summary judgment pursuant to 28 U.S.C. § 1291.

III.

Motions to Strike

^[2] The Rasmussens argue that we should consider materials struck by the court below. The district court struck the over-length portions of the Rasmussens' briefs in response to King County's motions for summary judgment and to dismiss the counterclaims. It also struck legal arguments contained in John Rasmussen's declaration as well as the Rasmussens' surrebuttal brief.

The district court struck these materials on the basis of Western District of Washington Local Civil Rule 7, which limits the length of summary judgment briefs to twenty-four pages, limits the length of briefs relating to other motions to eight pages, and makes no allowance for surrebuttal briefs. Parties may file over-length briefs if they obtain prior permission from the court. The Rasmussens violated this rule by filing two thirty-four-page briefs without obtaining prior permission.⁴ Mr. Rasmussen's declaration added further briefing well beyond the twenty-four-page limit. Declarations, which are supposed to "set forth facts as would be admissible in evidence," should not be used to make an end-run around the page limitations of Rule 7 by including legal arguments outside of the briefs. Fed.R.Civ.P. 56(e). As for the surrebuttal brief, the Rasmussens claim that it merely contained a response to the motion to strike. This is not so. It contains legal arguments on the motion to dismiss the counterclaims. The Rasmussens filed a separate response to the County's motion to strike, which the district court considered. Thus, the district court acted properly in granting King County's motions to strike.

For the most part, however, the fact that this material has been struck will not affect our review. The final pages of the summary judgment response brief do not contain separate legal arguments that are waived because they were not raised in the first twenty-four pages of the brief.

Instead, they contain comparisons between the facts of this case and the facts of a Washington Court of Appeals case dealing with a railroad right of way. We must consider the effect of any case relevant to the arguments raised, regardless of whether the Rasmussens briefed the particular case.

As for the counterclaims, the only claims not addressed in the first twenty-four ***1083** pages of the brief opposing Rule 12(b) dismissal are the Rasmussens' takings claims. However, the district court did not consider these claims waived and instead dismissed them for failure to state a claim. *Rasmussen*, 143 F.Supp.2d at 1231 (disposing of Fifth Amendment and state constitutional takings claims). Thus, we will address all of the Rasmussens' counterclaims.

IV.

Summary Judgment

A. Standard of Review

^[3] A grant of summary judgment is reviewed *de novo*. *Devereaux v. Abbey*, 263 F.3d 1070, 1074 (9th Cir.2001). This court must determine, viewing the evidence in the light most favorable to the nonmoving party, whether there are any genuine issues of material fact and whether the district court correctly applied the relevant substantive law. *Id*. All reasonable inferences from the evidence must be drawn in favor of the nonmoving party. *Orin v. Barclay*, 272 F.3d 1207 (9th Cir.2001).

B. Validity of Conveyance Prior to Obtaining Fee Patent^[4] The Rasmussens claim that Bill Hilchkanum did not have the power to convey anything more than an easement to the Railway because he had not perfected his title to the homestead when he made the conveyance in 1887. Under the Act of March 3, 1873, ch. 266, 17 Stat. 602 (1873),⁵ a homesteader could convey a right of way to a railroad before perfecting his title. The use of the term "right of way" in the statute may have limited a homesteader to conveying only an easement, not a fee simple, to a railroad.

However, we need not answer this question to decide this case because Bill Hilchkanum perfected his title to the homestead property in 1884, three years before he conveyed the interest in the strip of land to the Railway in

1887. He entered the subject property in 1876 and took up residence there. The Homestead Act of 1862 provided that he could receive a certificate or patent at the expiration of five years from the date of entry if he provided proof that he had resided or cultivated the land for these five years, that he had not alienated any of the land, and that he had borne true allegiance to the United States. See Homestead Act, ch. 75, 12 Stat. 392 (1862). Bill Hilchkanum submitted the necessary proof and obtained his certificate of ownership in 1884. Since he had fulfilled all the necessary conditions of ownership, his title was perfected in 1884. As a result, he did not need to act within the restrictions of the Act of March 3, 1873 to alienate his property nor did he need to include an after-acquired property clause in his conveyances; he had title free and clear and could convey to the Railway whatever he wished.

Although Hilchkanum did not obtain his patent deed until 1888, the Rasmussens cite no authority suggesting that the certificate of ownership did not perfect his title, ***1084** and their own expert opined that Hilchkanum obtained "unqualified and perfect fee simple ownership" in 1884. Graddon Decl. Ex. 1, § 1 at 2. We affirm the district court's conclusion that there are no genuine issues of fact as to whether Hilchkanum had the power to convey a fee simple interest to the Railway in 1887.

C. Easement or Fee Simple

^[5] King County claims that under Washington state law the Hilchkanum deed conveyed a fee simple estate in the strip of land to the Railway. The Rasmussens argue that, even if Hilchkanum had the power to convey a fee simple estate to the Railway, he intended to convey only an easement. The district court agreed with King County, as do we.

^[6] ^[7] ^[8] ^[9] A conveyance of a right of way to a railroad may be in fee simple, or it may be an easement. Veach v. Culp, 92 Wash.2d 570, 599 P.2d 526, 527 (Wash.1979). The intent of the parties is of paramount importance in determining what interest the deed conveyed. Brown v. State, 130 Wash.2d 430, 924 P.2d 908, 911 (Wash.1996). It has been said that it is a factual question to determine the intent of the parties. Veach, 599 P.2d at 527. But the intent of parties to a deed as well as the legal consequences of that intent are in reality mixed questions of law and fact: legal rules of deed interpretation determine how the underlying facts reflect the intent of the parties. See Brown, 924 P.2d at 912 (determining intent from undisputed underlying facts on summary iudgment). To ascertain the intent of the parties, one must look to the language of the deed as well as the

circumstances surrounding the deed's execution and the subsequent conduct of the parties.⁶ *Id.* However, the parties must "clearly indicate" an intent to make a conveyance conditional. *King County v. Hanson Inv. Co.*, 34 Wash.2d 112, 208 P.2d 113, 119 (1949) (cited in *Brown*, 924 P.2d at 912).

^[10] The Washington Supreme Court provided its most recent guidance on this issue in *Brown*.⁷ The *Brown* court identified various factors to consider in determining whether a deed conveyed a fee simple or an easement:

[W]e have relied on the following factors: (1) whether the deed conveyed a strip of land and did not contain additional language relating to the use or purpose to which the land was to be put, or in other ways limiting the estate conveyed; (2) whether the deed conveyed a strip of land and limited its use to a specific purpose; (3) whether the deed conveyed a right of way over a tract of land, rather than a strip thereof; (4) whether the deed granted only the privilege of constructing, operating, or maintaining a railroad over the land; (5) whether the deed contained a clause providing that if the railroad ceased to operate, the land conveyed would revert to the grantor; (6) whether the consideration expressed was substantial or nominal;⁸ (7) whether the convevance *1085 did or did not contain a habendum clause, and many other considerations.

Brown, 924 P.2d at 912.

^[11] The *Brown* court further explained that whether the parties to a railroad right of way deed used a statutory form deed is a significant factor in determining their intent. *Brown*, 924 P.2d at 912; *see Roeder Co. v. K & E Moving & Storage Co.*, 102 Wash.App. 49, 4 P.3d 839, 841 (Wash.Ct.App.2000). The court ruled that "where the original parties utilized the statutory warranty form deed and the granting clauses convey definite strips of land, we must find that the grantors intended to convey fee simple title unless additional language in the deeds clearly and expressly limits or qualifies the interest conveyed."²⁹ *Brown*, 924 P.2d at 912.

^[12] In this case, however, the Hilchkanum deed did not follow the statutory warranty form. The statutory form is as follows:

The grantor (here insert the name or names and place of residence) for and in consideration of (here insert consideration), in hand paid, convey and warrant to (here insert the grantee's name) the following described real estate (here insert description), situated in the county of _____, state of Washington.

Laws of 1886, § 3, pp. 177–78. The Hilchkanum deed used a slightly different form:

In consideration of (here insert consideration), grantor (here insert name of grantor) does hereby donate grant and convey unto grantee (here insert name of grantee) the following described right of way (here insert description).

As a result, the Hilchkanum deed does not give rise to the presumption that the deed conveyed a fee simple. *See Roeder*, 4 P.3d at 843; *Veach*, 599 P.2d at 527 (no presumption that quitclaim deed conveyed fee simple). A failure to use the statutory warranty deed form, however, does not necessarily mean that the parties did not intend to convey a fee simple. The court must consider whether other factors indicate that the parties intended a fee simple.

^[13] ^[14] Another factor on which the *Brown* court focused was if and how the deed uses the term "right of way." The court noted that use of the term in the granting clause as a limitation or to specify the purpose of the grant generally creates only an easement. *Brown*, 924 P.2d at 913. The term "right of way," however, can have two purposes: "(1) to qualify or limit the interest granted in a deed to the right to pass over a tract of land (an easement), or (2) to describe the strip of land being conveyed to a railroad for the purpose of constructing a railway." *Id.* at 914.

In *Brown*, the term "right of way" appeared only in each deed's legal description or in the description of the railroad's obligations, instead of in the granting or habendum clauses. The court concluded that "used in this manner, right of way" merely describes a strip of land acquired ***1086** for rail lines." *Brown*, 924 P.2d at 914. Since the term did not qualify or limit the interest expressly conveyed in the granting and habendum clauses of the deeds at issue, the court concluded it did not indicate an intent to grant an easement only.¹⁰

Here the term "right of way" appears in the granting clause as well as in the legal description.¹¹ In this sense, the Hilchkanum deed suggests a possible intent to create only an easement in a way the deeds at issue in *Brown* did not. However, neither the granting nor the habendum clauses contains language clearly limiting the use of the land to a specific purpose. In virtually all cases where

Washington courts have found only an easement, the granting or the habendum clauses contained such language. See Swan v. O'Leary, 37 Wash.2d 533, 225 P.2d 199, 199 (Wash.1950) (granting premises "for the purpose of a Railroad right-of-way"); Morsbach v. Thurston County, 152 Wash. 562, 278 P. 686, 687 (Wash.1929) (conveying a "right of way for the construction of said company's railroad"); Pacific Iron Works v. Bryant Lumber & Shingle Mill Co., 60 Wash. 502, 111 P. 578 (Wash.1910) (holding that deed providing "to have and to hold the said premises ... for railway purposes, but if it should cease to be used for a railway the said premises shall revert to said grantors" granted easement); Reichenbach v. Washington Short Line Ry. Co., 10 Wash. 357, 38 P. 1126 (Wash.1894) (construing deed which provided "so long as the same shall be used for the operation of a railroad" as an easement); King County v. Squire Inv. Co., 59 Wash.App. 888, 801 P.2d 1022, 1022 (Wash.Ct.App.1990) (granting premises to railroad "so long as said land is used as a right-of-way by said railway Company, Expressly reserving to said grantors their heirs and assigns all their riparian rights"). Without such additional language, the use of the term "right of way" merely "begs the question" since a railroad could own a right of way either as an easement or in fee. Brown, 924 P.2d at 914.

The Hilchkanum deed contained precatory language indicating that the parties expected that the right of way would be used to construct and operate a railroad, but it did not actually condition the conveyance on such use.¹² *Brown*, 924 P.2d at 912–13. Also, in *Brown*, the court noted that identifying the general purpose of a conveyance, i.e., for railroad purposes, is not helpful in discerning intent because it does not clarify whether the right of way is an easement or a fee. *Id.* at 913.

One Washington case, *Veach*, supports the Rasmussens' contention that the mere use of the term "right of way" in the granting clause of the Hilchkanum deed, without additional language conditioning the use of the interest, creates an easement. 599 P.2d at 527. In *Veach*, the 1901 deed stated:

*1087 The said party of the first part, for and in consideration of the sum of Two Hundred and Twenty-five Dollars, ... do by these presents remise, release, and forever quit claim unto said party of the second part, and to its assigns, all that certain lot, piece or parcel of land situated in Whatcom County ... to-wit: "*A right of way* one hundred feet wide, being fifty feet on each side of the center line of the B.B. & Easter R.R. To have and to hold, all and singular, said premises, together with the appurtenances unto the said party of the second part, and to its assigns forever."

Id. Like the Hilchkanum deed, the language in the *Veach* deed did not expressly limit the use to a particular purpose. However, the district court distinguished *Veach* on the basis of other language in the Hilchkanum deed and extrinsic evidence indicating an intent to convey a fee simple estate, neither of which was present in *Veach. Rasmussen*, 143 F.Supp.2d at 1230 n. 4.

First, the district court compared the Hilchkanum deed's language granting an interest in the strip of land with its language granting the Railway the right to enter the adjacent land to cut trees:

The deed grants a "strip" of land described in metes and bounds rather than merely a right "over" the land (as it does with the tree-cutting grant). The deed uses the word "convey" when granting the strip, which is associated with fee transfers (notably, "convey" is absent in the tree-cutting grant). *See Hanson*, 208 P.2d at 119.

Id. We agree with the district court that these factors indicate that Hilchkanum intended to convey a fee simple interest in the strip of land described. Furthermore, the fact that he explicitly limited the purpose of the Railway's right to enter the adjacent land demonstrates that he was aware of the distinction between an easement and a fee simple conveyance.¹³

[5] The district court also looked to the behavior of the parties after the execution of the deed to the Railway, which bolsters the conclusion that the deed conveyed the right of way in fee. *Rasmussen*, 143 F.Supp.2d at 1230. Some of the deeds that the Hilchkanums subsequently used to convey the rest of their property explicitly excepted the strip of land belonging to the Railway. The deeds conveyed the surrounding property "less (3) acres right of way of Rail Road." By excepting the right of way in terms of acres of land, the conveyances betray an understanding that the Railway owned the strip of land and did not merely have a right to enter the strip.

The Rasmussens point out that the Hilchkanums did not mention the railroad right of way in the deed conveying lot 2, which is where most of the strip to which the Rasmussens lay claim is located. However, this does not bring into dispute the fact that the Hilchkanums intended a fee simple. Had they used other language in conveying lot 2 that recognized the Railway's right of way as only an easement, then a factual finding reconciling the contradictory positions might be necessary. ***1088** But the

total failure to except the land subject to the right of way in the lot 2 deed is not significantly probative of whether or not the parties intended to convey a fee simple estate. *Addisu v. Fred Meyer, Inc.,* 198 F.3d 1130, 1134 (9th Cir.2000) (noting that a scintilla of evidence or evidence that is not significantly probative does not present a genuine issue of material fact).

^[15] Finally, the district court properly looked to the circumstances surrounding the execution of the Hilchkanum deed and concluded that they confirmed the parties' intent to convey a fee simple estate. Rasmussen, 143 F.Supp.2d at 1230. Deeds to the Railway from other landowners executed in the same year as the Hilchkanum deed used the same form but contained additional language explicitly restricting the grant to railroad purposes and providing that the interest would revert to the grantor if the railroad ceased to operate. See Squire, 801 P.2d at 1023; Northlake Marine Works, Inc. v. City of Seattle, 70 Wash.App. 491, 857 P.2d 283, 286-87 (Wash.Ct.App.1993). The differences in these deeds reflected the common practice of the railroads of using fee simple form deeds and adding language to include limitations requested by landowners. See Danava C. Wright & Jeffrey M. Hester, Pipes, Wires, and Bicycles: Rails-to-Trails, Utility Licenses, and the Shifting Scope of Railroad Easements From the Nineteenth to the Twenty-First Century, 27 Ecology L.Q. 351, 378 (2000). The deed in question here suggests that the Hilchkanums requested no such limitations.

In conclusion, "[t]he language of the deed, the behavior of the parties, and the circumstances converge to show the Hilchkanums' intent to convey a fee simple." *Rasmussen*, 143 F.Supp.2d at 1230–31. The underlying facts are undisputed, and, viewing these facts in the light most favorable to the Rasmussens, as we must on summary judgment, we conclude that King County, as the Railway's successor, possesses a fee simple in the strip of land.¹⁴ We, therefore, affirm the district court's summary judgment in favor of King County.

v.

Counterclaims

^[16] ^[17] The district court dismissed all of the Rasmussens' counter-claims either for failure to state a claim under Federal Rule of Civil Procedure 12(b)(6) or for lack of subject matter jurisdiction under Federal Rule of Civil

Procedure 12(b)(1). We review these dismissals *de novo*, *see Zimmerman v. City of Oakland*, 255 F.3d 734, 737 (9th Cir.2001) (reviewing 12(b)(6) dismissal *de novo*); *La Reunion Francaise SA v. Barnes*, 247 F.3d 1022, 1024 (9th Cir.2001) (reviewing 12(b)(1) dismissal *de novo*), and we affirm.

A. Takings

^[18] The Rasmussens argue that they are entitled to just compensation for the ***1089** taking of their land by the government under the state constitution and the Fifth Amendment. *See* Wash. Const., Art. 1, § 16. Their takings claim requires a finding that the Rasmussens own the strip of land. Because King County owns the strip of land in fee simple, the Rasmussens' land was not taken, and they can state no claim for which relief can be granted.

B. Spur Line Arguments

^[19] The Rasmussens argue that King County's title to the right of way is invalid because the STB lacked subject matter jurisdiction to order interim trail use over the railroad right of way. They claim the rail line in question is a spur line over which the STB has no jurisdiction. As the district court wrote, "[b]y challenging the STB proceedings, the Rasmussens are asking the court to reverse an STB order." The courts of appeals have exclusive jurisdiction over any proceeding "to enjoin or suspend, in whole or in part, a rule, regulation, or order of the STB...." 28 U.S.C. § 2321(a); *Dave v. Rails-to-Trails Conservancy*, 79 F.3d 940, 942 (9th Cir.1996) (finding that district court has no jurisdiction to hear claims that have the practical effect of seeking review of an ICC (now STB) order).

No authority supports the Rasmussens' proposition that, in spite of 28 U.S.C. § 2321, the district court had jurisdiction to consider the subject matter jurisdiction of the STB. The Rasmussens cite *Powelson v. United States*, 150 F.3d 1103, 1105 (9th Cir.1998), which holds that a statute may create subject matter jurisdiction yet not waive sovereign immunity. They then argue that, because it is not clear whether Congress has waived sovereign immunity of the STB deliberations, there must be subject matter jurisdiction. This argument has no merit. The non-waiver of sovereign immunity does not supply subject matter jurisdiction.

The Rasmussens also rely on 28 U.S.C. § 1336(b), which allows a district court to refer a question or issue to the STB and to exercise "exclusive jurisdiction of a civil action to enforce, enjoin, set aside, annul, or suspend, in

whole or in part, any order of the STB arising out of such referral." This case involves no such referral, and § 1336(b) does not give the district court any power to refer a question that challenges the STB's jurisdiction to issue an order that it has already issued. The STB implicitly has answered this question by asserting jurisdiction over the rail line; judicial review of the order must be obtained directly from a court of appeals as provided by 28 U.S.C. § 2321(a).

C. First Amendment

^[20] The Rasmussens contend that their First Amendment right to petition the government for redress has been violated because King County refused to communicate with them. In the Rasmussens' Answer and Counterclaim and in their briefing to the district court, the Rasmussens also argued that King County had violated their right to free speech. They argued that a letter from King County officials threatening to bring criminal harassment charges against Mr. Rasmussen constituted an impermissible prior restraint on his ability to say that "he shall defend his life and his property, and that he shall arm himself." The letter apparently arose after Mr. Rasmussen threatened county employees who entered the railroad right of way bisecting his land. The Rasmussens now focus only on their right to petition the government for redress of grievances.

^[21] Counties are liable for constitutional violations under § 1983 only if the individual officer who committed the violation was acting pursuant to a local policy, practice or custom. *Monell v. Dep't of* ***1090** *Soc. Serv.*, 436 U.S. 658, 98 S.Ct. 2018, 56 L.Ed.2d 611 (1978). The Rasmussens have failed to allege any local policy, practice or custom here. They attempt no response to this argument in their briefing to this court. The First Amendment claim was properly dismissed for failure to state a claim.

D. Second Amendment

^[22] John Rasmussen contends that King County violated his Second Amendment right to bear arms when it obtained an order prohibiting Rasmussen from possessing a gun. This claim must fail for the same reason the First Amendment claim fails—the failure to allege that the violation occurred pursuant to a county custom or practice. *Id.*

Domain

^[23] The Rasmussens argue that they have lost their property right in the railroad right of way without due process of law and that their property has been condemned by the government. They also claim that King County owes them compensation for the wrongful exercise of the federal government's power of eminent domain through the STB. These claims presume that the Rasmussens held a reversionary interest in the right of way because the original deed conveyed only an easement. Because we affirm the district court's holding that the original deed conveyed a fee simple, the Rasmussens have no rights in the subject property on which to base a due process or eminent domain claim. The district court properly dismissed these claims.

F. Violations of Local Ordinances

The Rasmussens contend that King County violated various local ordinances in using the railroad right of way. These claims do not appear in the Rasmussens' Answer, Affirmative Defenses and Counterclaims. The Rasmussens never amended their counterclaims to include these new claims. The district court did not consider them. Neither will we.

VI.

CONCLUSION

We affirm summary judgment in favor of King County because there are no genuine issues of fact that disparage King County's claim to a fee simple estate in the strip of land formerly used as a railroad right of way. Further, the district court properly dismissed the Rasmussens' counterclaims under Federal Rule of Civil Procedure 12(b).

AFFIRMED.

All Citations

299 F.3d 1077, 02 Cal. Daily Op. Serv. 7242, 2002 Daily Journal D.A.R. 9108

E. Fourteenth Amendment Due Process and Eminent

Footnotes

- ¹ The Honorable Mary H. Murguia, United States District Court Judge for the District of Arizona, sitting by designation.
- ² To the extent a portion of the right of way bisects lot 5, that portion is not at issue in this quiet title action. King County bases its claim on the Hilchkanum deed conveying a right of way bisecting lots 1, 2, and 3 to the Railway. The County presented no deed conveying a right of way across lot 5 to the Railway.
- ³ The Rasmussens contend that King County has not provided evidence that it has an interest in a significant portion of the strip of land bisecting the Rasmussens' property. They claim that the only evidence provided by the County is a title insurance document that refers solely to the portion of the strip on Government Lot 3; only 3% of the subject strip is on Government Lot 3. However, King County has also provided the quitclaim deed by which TLC transferred its interest to King County. This deed indicates that the portion of the strip on Government Lot 2 was also conveyed; the Rasmussens assert that 96% of the strip lies on Government Lot 2. Thus, King County has submitted undisputed evidence that it has an interest in the subject property.
- ⁴ The Rasmussens claim that their failure to obtain prior approval to file over-length briefs was due to a miscommunication with the district court's law clerk. However, Rule 7 unambiguously requires prior approval to file briefs exceeding the page limitations set forth in the rule.
- ⁵ The Act provides that:

[A]ny person who has already settled or hereafter may settle on the public lands of the United States, either by pre-emption, or by virtue of the homestead law or any amendments thereto, shall have the right to transfer by warranty, against his or her own acts, any portion of his or her said pre-emption or homestead for church, cemetery, or school purposes, or for the *right of way of railroads* across such pre-emption or homestead, and the transfer for such public purposes shall in no way vitiate the right to complete and perfect the title to their pre-emptions or homesteads.

Act of March 3, 1873, ch. 266, 17 Stat. 602 (1873) (emphasis added). This statute remains on the books, in slightly altered form, at 43 U.S.C. § 174.

- ⁶ A finding of ambiguity in the language of the deed is not required to consider extrinsic evidence of the surrounding circumstances and the subsequent conduct of the parties. *Brown*, 924 P.2d at 912; *Roeder Co. v. K & E Moving & Storage Co.*, 102 Wash.App. 49, 4 P.3d 839, 841 (Wash.Ct.App.2000).
- ⁷ The *Brown* court examined deeds created from 1906 to 1910.
- ⁸ The Washington courts in recent years have not given much weight to the amount of consideration in determining the intent of the parties, particularly if the record does not establish the consideration typically paid for easements as opposed to fee simple estates. For example, the *Brown* court did not give this factor much weight because it could not be ascertained from the record whether the consideration paid for the conveyances represented the value of an easement or a fee simple. *Brown*, 924 P.2d at 914. Likewise, in *Roeder*, 4 P.3d at 842, the Washington Court of Appeals noted that the fact that nominal consideration was paid did not reveal much because railroads paid significant amounts for both easements and fee simple purchases. In this case, the Hilchkanums received no monetary consideration here reveals little about the Hilchkanums' intent. Both an easement and a fee simple would have had monetary value, but the Hilchkanums declined to require any payment.
- ⁹ Washington Revised Code § 64.04.030 states that every deed that follows the statutory warranty deed form "shall be deemed and held a conveyance in fee simple to the grantee, his heirs, and assignes...." This rule originated in 1886. *Roeder*, 4 P.3d at 841 n. 8.
- ¹⁰ In a previous case, the Washington Supreme Court had held that the legal description of the interest conveyed is part of the granting clause. *Veach*, 599 P.2d at 527. But *Brown* distinguished the language used in the legal description from the language used in the granting clause. *Brown*, 924 P.2d at 914.
- ¹¹ The Hilchkanum deed is also captioned as a "Right of Way Deed." However, the *Brown* court rejected the contention that use of the term "right of way" in the caption would preclude a holding that a deed conveyed a fee simple interest. *Brown*, 924 P.2d at 915.

- ¹² The deed provided: "In consideration of the benefits and advantages to accrue to us from the location construction and operation of the Seattle Lake Shore and Eastern Railway in the County of King in Washington Territory, we do hereby donate grant and convey unto said Seattle Lake Shore and Eastern Railway Company a right of way one hundred (100) feet in width through our lands...." DeGoojer Decl. Ex. 1 (emphasis added).
- ¹³ The Rasmussens provided evidence to the district court that Hilchkanum could not read or write the English language, suggesting that he was not aware of the wording in the deed and its effect. While the district court struck this argument from their response brief, the evidence itself was not struck. We have considered the evidence since it is part of the district court record. Nevertheless, the evidence indicates that Hilchkanum relied on friends in transacting his business. With the help of his friends, he was able to comply with the Homestead Act and make numerous conveyances of property. There is no evidence that his friends did not assist him with the transaction with the Railway such that he understood the deed's language and could reflect his intent therein.
- ¹⁴ The Rasmussens argue that the Hilchkanum deed incorrectly describes the boundaries of the right of way on which the railroad tracks lie. This does not alter King County's right to the strip of land in question. According to *DD & L, Inc. v. Burgess,* 51 Wash.App. 329, 753 P.2d 561, 564 (Wash.Ct.App.1988), "[t]hough the monument referred to in a deed does not actually exist at the time the deed was drafted, but is afterward erected by the parties with the intention that it shall conform to the deed, it will control." The Hilchkanum deed describes the location of the railroad right of way by referring to railroad tracks not yet erected but which were erected with the intention that the location of the tracks would conform to the deed. Thus, the location of the tracks bisecting the Rasmussens' property controls.

End of Document

© 2016 Thomson Reuters. No claim to original U.S. Government Works.

EXHIBIT 6

KeyCite Yellow Flag - Negative Treatment Declined to Follow by Haggart v. United States, Fed.Cl., December 18, 2012

120 Wash.App. 564 Court of Appeals of Washington, Division 1.

Gerald L. RAY and Kathryn B. Ray, husband and wife, Appellants, v. KING COUNTY, a political subdivision, Respondent.

> No. 50105-4-I. March 15, 2004.

Synopsis

Background: Landowners, as successors in interest to grantors who conveyed an interest by deed to railway in 1887, brought an action to quiet title against county, as railway's successor in interest, to determine whether the deed conveyed fee title or an easement with regard to a 100-foot-wide strip of land. County counterclaimed, and on cross motions for summary judgment, the Superior Court, King County, Catherine Shaffer, J., quieted title in the county. Landowners appealed.

Holdings: The Court of Appeals, Cox, Acting C.J., held that:

^[1] deed conveyed fee title rather than an easement, and

^[2] the fact that railroad tracks were not placed within area described in deed did not divest railway of the interest conveyed by deed.

Affirmed.

Baker, J., dissented and filed an opinion.

West Headnotes (14)

A party seeking to quiet title must succeed on the strength of his or her own title, not on the weakness of the other party's title.

1 Cases that cite this headnote

[2] **Railroads**

Title, Estate, or Interest Acquired

Where a deed conveys a right of way to a railroad, the conveyance may be in fee simple or may be an easement only.

6 Cases that cite this headnote

[3] **Railroads**

-Title, Estate, or Interest Acquired

The interpretation of whether a deed conveying a right of way to a railroad results in a conveyance in fee simple or an easement only is a mixed question of fact and law; it is a factual question to determine the intent of the parties, and courts must then apply the rules of law to determine the legal consequences of that intent.

6 Cases that cite this headnote

[4]

Easements

Nature and Elements of Right

Whether a conveyance is one of fee title or an easement is a conclusion of law as to the effect of a deed.

Cases that cite this headnote

[1] **Quieting Title**

Necessity of Having Title or Interest

Railroads

[5]

Conveyances to or for Railroad Company Railroads Title, Estate, or Interest Acquired

When construing a deed that conveys a right of way to a railroad, the following factors are used for determining intent of the parties: (1) whether the deed conveyed a strip of land, and did not contain additional language relating to the use or purpose to which the land was to be put, or in other ways limiting the estate conveyed; (2) whether the deed conveyed a strip of land and limited its use to a specific purpose; (3) whether the deed conveyed a right of way over a tract of land, rather than a strip thereof; (4) whether the deed granted only the privilege of constructing, operating, or maintaining a railroad over the land; (5) whether the deed contained a clause providing that if the railroad ceased to operate, the land conveyed would revert to the grantor; (6) whether the consideration expressed was substantial or nominal; and (7) whether the conveyance did or did not contain a habendum clause, and many other considerations suggested by the language of the particular deed.

2 Cases that cite this headnote

[6]

Railroads

Conveyances to or for Railroad Company Railroads
 Title, Estate, or Interest Acquired

When construing a deed that conveys a right of way to a railroad, in addition to the language of the deed, courts also look at the circumstances surrounding the deed's execution and the subsequent conduct of the parties.

2 Cases that cite this headnote

[7] **Railroads**

Fitle, Estate, or Interest Acquired

An 1887 deed to a railway conveyed fee title rather than an easement, as demonstrated by the language of the deed, the circumstances surrounding the deed's execution, and subsequent conduct of the parties; actual language of the deed conveyed a right of way "strip" of land so as to suggest a fee rather than an easement, the deed did not expressly restrict how the right of way was to be used, a clear distinction existed between this unrestricted right of way and a more limited right to cut trees on land adjacent to the strip that constituted an easement, and subsequent deeds by grantors excluded the previously conveyed right of way.

5 Cases that cite this headnote

^[8] Deeds

←Fee Simple

Where a statutory warranty form deed is used and the granting clause conveyed a definite strip of land, the court will conclude that the grantor intended to convey fee simple title unless additional language in the deed clearly and expressly showed otherwise.

3 Cases that cite this headnote

^[9] Deeds

Example 2 Constitutions Inconsistent with Grant of Fee in General

When a deed conveys a strip of land and there is no language relating to the purpose of the grant or limiting the estate conveyed, courts will construe the deed to convey fee simple title.

2 Cases that cite this headnote

^[10] Deeds

Intention of Parties
Deeds
Creation by Deed in General

When the court remains in doubt as to the parties' intent or as to the quantum of interests

conveyed in a deed, the deed will be construed against the grantor.

1 Cases that cite this headnote

^[11] Deeds

-Nature and Creation of Exceptions

The term "except" is generally meant to exclude the described property in a deed; an "exception" is properly the withdrawing of some part of a parcel of land from the conveyance.

2 Cases that cite this headnote

1 Cases that cite this headnote

^[14] Boundaries

Control of Natural Objects and Monuments Over Other Elements in General

If the description in a deed of land is fixed by ascertainable monuments and by courses and distances, the general rule is that the monuments will control the courses and distances if they are inconsistent with the monument calls.

1 Cases that cite this headnote

[12] Railroads Title, Estate, or Interest Acquired

The fact that railroad tracks were not placed within the area described in an 1887 deed conveying a 100-foot-wide right of way strip of land to a railway did not divest the railway of the interest conveyed by that deed; the railroad tracks, as constructed, constituted a monument that the deed referred to as the location of the centerline of the right of way conveyed on the deed, and the monument controlled over the conflicting distance calls in the deed, so that the strip of land conveyed in the deed was centered on the railroad tracks.

1 Cases that cite this headnote

[13]

Boundaries
Natural and Permanent Objects
Boundaries
Artificial Monuments and Marks

The term "monument" means a permanent natural or artificial object on the ground which helps establish the location of the boundary line called for.

Attorneys and Law Firms

****184 *568** John Maurice Groen, Groen Stephens & Klinge LLP, Bellevue, WA, for Appellants.

Scott David Johnson, King County Administration Building, Seattle, WA, for Respondent.

Kristopher Ian Tefft, Olympia, WA, for Amicus Curiae (Building Industry Assn. of Washington).

Opinion

COX, A.C.J.

This quiet title action presents two questions. First, did an 1887 deed to a railroad convey fee title or an easement? Second, did events subsequent to that conveyance divest the railroad of the interest conveyed by that deed?

We hold that Bill Hilchkanum and Mary Hilchkanum, grantors, conveyed fee title by deed dated May 9, 1887 to the Seattle Lake Shore and Eastern Railway ("the Railway"). ****185** We also hold that the location of the railroad tracks, as constructed, controls as a monument. Although the legal description of the location of that monument varies from the legal description of the right of way in the May 9, 1887 deed, there was no abandonment that divested the Railway of its fee title interest in the disputed strip. Accordingly, we affirm the summary judgment quieting title in King County, a successor in interest to the Railway.

*569 The facts are largely undisputed.¹ Gerald and Kathryn Ray own lakefront property near the eastern shore of Lake Sammamish in King County, Washington. The Rays are successors in interest to property formerly owned by Bill Hilchkanum and Mary Hilchkanum, husband and wife. The Rays acquired their interest by virtue of conveyances following the Hilchkanums' May 9, 1887 deed that is the focus of our inquiry in this case.² Likewise, King County is a successor in interest to the estate the Hilchkanums conveyed to the Railway by that deed.³

The basic dispute between the parties centers on their conflicting claims of ownership of the 100–foot–wide strip of land that the Hilchkanums conveyed in their May 9, 1887 deed to the Railway. The strip is adjacent to the property on which the Rays reside.

This strip of land is one segment of the East Lake Sammamish ("ELS") Corridor,⁴ which runs near the eastern shore of Lake Sammamish. For most of the last century, the ELS Corridor was known as "Northern Pacific Railroad Right of Way" because Northern Pacific acquired ownership from the Seattle Lake Shore and Eastern Railway.⁵ Burlington Northern and The Land Conservancy of Seattle were successors in interest to Northern Pacific to the strip and predecessors in interest to King County for that property.⁶

In 1998, the County purchased roughly 11 miles of the ELS Corridor from The Land Conservancy. The purchase ***570** included the property the Hilchkanums conveyed in their May 1887 deed.⁷

The Rays argue that the May 9, 1887 deed conveyed an easement only to the Railway, not fee title. They also claim that the subsequent construction of the railway line in early 1888 in a location that varied from the legal description of the right of way set forth in the May 1887 deed constituted an abandonment of the estate conveyed in the deed. For these reasons, they claim title to the strip of land vests in them.

King County disputes the Rays' claim to ownership of the strip. The County maintains that the May 9, 1887 deed, properly construed, conveyed to the Railway an estate in Bill Hilchkanum and wife)

fee title to the strip of land. The County further maintains that subsequent construction of the railway line between January and April 1888⁸ established a monument as the centerline of the 100–foot strip described in the deed. Finally, the County argues that it acquired fee title to that 100–foot wide strip of land as a successor in interest to the Railway, the grantee under the May 1887 deed.

The Rays commenced this quiet title action to enforce their ownership claim, and King County counterclaimed to enforce its position. On cross motions for summary judgment, the trial court quieted title in the County, confirming that the May 1887 deed conveyed fee title, not an easement. The trial court further decided that the railroad line, as built, established the monument defining the property the original grantors intended to convey by virtue of the May 1887 deed.

The Rays appeal.

**186 *571 CONVEYANCE: FEE SIMPLE TITLE OR EASEMENT?

^[1] ^[2] ^[3] ^[4] Our review of the grant of summary judgment below is governed by the usual standards: whether there are genuine issues of material fact and the moving party is entitled to judgment as a matter of law.⁹ A party seeking to quiet title "must succeed on the strength of his or her own title, not on the weakness of the other party's title."¹⁰ Where a deed conveys a right of way to a railroad, the conveyance may be in fee simple or may be an easement only.¹¹ The interpretation of such a deed is a mixed question of fact and law.¹² It is a factual question to determine the intent of the parties.¹³ Courts must then apply the rules of law to determine the legal consequences of that intent.¹⁴ Whether a conveyance is one of fee title or an easement is a conclusion of law as to the effect of a deed.¹⁵

The Hilchkanum deed is entirely handwritten, and states in relevant part:

to) Right of Way Deed

)

S.L.S. and E.R.Y. Co.

In consideration of the benefits and advantages to accrue to us from the location construction and operation of the Seattle Lake Shore and Eastern Railway in the County of King, in Washington territory, we do hereby donate grant and convey unto said Seattle Lake Shore and Eastern Railway Company a right of way one hundred (100) feet in width through our lands in said County described as follows to-wit

Lots one (1) two (2) and three (3) in section six (6) township 24 North of range six (6) East.

Such right of way strip to be fifty (50) feet in width on each side of the center line of the railway track as located across our said lands by the Engineer of said railway company which location is described as follows to-wit.

Commencing at a point 410 feet West from North East corner of Section six (6) township 24 N R 6 East and running thence on a one (1) degree curve to the left for 753 3/10 feet thence South 16 degrees and 34 minutes West 774 2/10 feet thence with a 3 degree curve to the right for 700 feet thence with an 8 degree curve to the right for 260 4/10 feet thence South 58 degrees and 24 minutes West 259 6/10 feet thence with an 8° curve to the left for 564 4/10 feet thence South 13° 15' W 341 4/10 feet thence with a 6° curve to the right for 383 3/10 feet thence S 36° 15 W 150 feet to South boundary of lot 3 of said Sec 6 which point is 1320 feet North and 2170 feet west from SE corner of said Sec 6

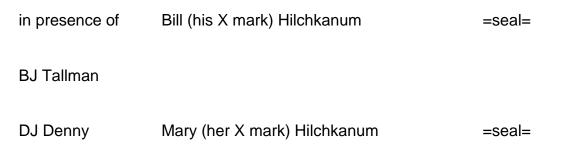
And the said Seattle Lake Shore and Eastern Railway Company shall have the right to go upon the land adjacent to said line for a distance of two hundred (200) feet on each side thereof and cut down all trees dangerous to the operation of said road.

Ray v. King County, 120 Wash.App. 564 (2004) 86 P.3d 183

To have and to hold the said premises with the appurtenances unto the said party of the second part and to its successors and assigns forever.

In witness whereof the parties of the first part have hereunto put their hands and seals this 9th day of May AD 1887

Signed Sealed and delivered



[16]

****187** In *Brown v. State*, our supreme court most recently articulated the principles governing resolution of the ***573** mixed questions of fact and law before us. There, the court resolved a dispute between property owners abutting the railroad right of way, who claimed reversionary interests in it, and the State, which purchased the right of way from a successor in interest to the original grantees of the strip under some 37 deeds. The deeds, which were dated between 1906 and 1910,¹⁷ were on preprinted forms with blank lines containing handwritten descriptions of the specific properties conveyed.¹⁸ The court ultimately held that the deeds conveyed fee simple title because they were "in statutory warranty form, expressly convey fee simple title, and

contain no express or clear limitation or qualification otherwise."¹⁹

^[5] ^[6] The court began its analysis by noting that the decisions dealing with conveyancing of rights of way to railroads in various jurisdictions "are in considerable disarray" and "turn on a case-by-case examination of each deed."²⁰ In Washington, the general rule is that when construing a deed, "the intent of the parties is of paramount importance and the court's duty to ascertain and enforce."²¹ The court then identified the following factors for determining intent:

(1) whether the deed conveyed a strip of land, and did not contain additional language relating to the use or purpose to which the land was to be put, or in other ways limiting the estate conveyed; (2) whether the deed conveyed a strip of land and limited its use to a specific purpose; (3) whether the deed conveyed a right of way over a tract of land, rather than a strip thereof; (4) whether the deed granted only the privilege of constructing, operating, or maintaining a railroad over the land; (5) whether the deed contained a clause providing that if the railroad ceased to operate, the land conveyed would revert to the grantor; (6) whether the consideration expressed was *574 substantial or nominal; and (7) whether the conveyance did or did not contain a habendum clause, and many other considerations suggested by the language of the particular deed. In addition to the language of the deed, we will also look at the circumstances surrounding the deed's execution and the subsequent conduct of the parties.[22]

The court also noted the special significance that has been accorded the term "right of way" in Washington deeds:

In Roeder, for example, one of the deeds provided, in part, the grantor: "conveys and warrants unto Bellingham and Northern Railway Company ... for all railroad and other right of way purposes, certain tracts and parcels of land...." Recognizing a railroad can hold rights of way in fee simple or as easements, we held the deed granted an easement based on the specifically declared purpose that the grant was a right of way for railroad purposes, and there was no persuasive evidence of intent to the contrary. We reached the same result in Morsbach v. Thurston County, 152 Wash. 562, 564, 278 P. 686 (1929) (deed granted "the right-of-way for the construction of said company's railroad in and over ..."); Swan, 37 Wash.2d at 534, 225 P.2d 199 (granted property "for the purpose of a Railroad right-of-way ..."); Veach, 92 Wash.2d at 572, 599 P.2d 526 (granted "[a] right-of-way one hundred feet wide ..."). See also Reichenbach v. Washington Short-Line Ry. Co., 10 Wash. 357, 358, 38 P. 1126 (1894) ("so long as the same shall be used for the operation of a railroad" ****188** construed as granting easement); Pacific Iron Works v. Bryant Lumber & Shingle Mill Co., 60 Wash. 502, 505, 111 P. 578 (1910) (deed providing "to have and to hold the said premises ... for railway purposes, but if it should cease to be used for a railway the said premises shall revert to said grantors" grants easement not determinable fee); King County v. Squire Inv. Co., 59 Wash.App. 888, 890, 801 P.2d 1022 (1990) ("grant and convey ... a right-of-way.... To Have and to Hold ... so long as said land is used as a right-of-way ..." grants easement), review denied, 116 Wash.2d 1021, 811 P.2d 219 (1991).[23]

^[7] ^[8] We begin our analysis of the Hilchkanum deed by determining its form. In *Brown*, the court emphasized the ***575** grantors' use of the statutory warranty form of deed.²⁴ Where such a statutory deed is used and the granting clause conveyed a definite strip of land, the court will conclude that the grantor intended to convey fee simple title unless additional language in the deed clearly and expressly showed otherwise.²⁵

At the time of the May 9, 1887 conveyance, there were three statutory forms of deed: warranty, bargain and sale, and quit claim deed.²⁶ Comparison of the language of the deed, which states in relevant part that the Hilchkanums "hereby **donate, grant and convey**" their property, with the statute then in effect shows that their deed is not substantially in the form of either a statutory warranty deed or a ***576** bargain and sale deed.²⁷ Consequently, no presumption arises that the deed conveyed fee simple title.²⁸ But, as the *Brown* court also indicated, determining the form of the deed does not end the analysis of intent.

We next focus on the actual language of the deed. The Rays argue that the Hilchkanum deed did not convey "land," but rather only a "right of way."²⁹ According to the Rays, the use of the latter term "invariably" means the grantors conveyed a mere easement.³⁰ We disagree.

****189** The granting provisions of the Hilchkanums' deed characterize the conveyed property first as a "right of way one hundred (100) feet in width *through* " [the Hilchkanums'] *lands*," and the property conveyed as a "right of way *strip*."³¹ The substance of this language is that the subject of the conveyance is a strip of land, not just the grant of some interest "over" the land, as the Rays state. Language conveying a strip of land suggests a fee, not a mere easement.³²

^[9] The Rays' argument that the use of the term "right of way" invariably means that only an easement is conveyed is overly simplistic. In Washington, as the *Brown* court observed, the use of that term as a limitation or to specify the purpose of the grant *generally* creates only an *577 easement.³³ Conversely, where there is no language relating to the purpose of the grant or limiting the estate conveyed, and the deed conveys a strip of land, courts will construe the deed to convey fee simple title.³⁴ In *Brown*, it was undisputed that the railroad had acquired its interest in the property under the deeds for railroad purposes. But significantly, the court went on to state:

Identifying the purpose of the conveyance, however, does not resolve the issue at hand because a railroad can own rights of way in fee simple or as easements.

Rather than identifying the purpose of the conveyances, we must conduct a deed-by-deed analysis to ascertain whether the parties clearly and expressly limited or qualified the interest granted, considering the express language, the form of the instrument, and the surrounding circumstances.^[35]

A careful comparison of the express language in the Hilchkanum deed with the language in deeds the courts have examined in other reported cases arising in this jurisdiction reveals few similarities. Only *King County v. Squire*³⁶ and *King County v. Rasmussen*³⁷ contain language involving a right of way that is substantially similar to that in the deed before us. For the reasons we discuss later in this opinion, *Squire* is not controlling, merely instructive. And *Rasmussen*, which construed the same deed now before this court, is consistent with *Brown* and the analysis and conclusions of this opinion.

*578 In *Veach v. Culp*,³⁸ the court construed language in the relevant portion of the deed, but did not consider the full range of factors that the supreme court in *Brown* later articulated for characterizing the nature of the interest conveyed. Thus, we do not read *Veach* as broadly as do the Rays.

In short, as the *Brown* court states, a narrow focus on the term "right of way simply begs the question of what interest [the railroad] acquired, because a railroad can own rights of way in fee simple if that is what the deed conveyed."³⁹ Recognizing that the use of the term does not end the analysis, we therefore examine further the factors guiding determination of intent so that we may properly characterize the nature of the interest conveyed.

The first few factors stated in *Brown* require consideration of whether the deed conveyed ****190** a strip of land and whether additional language limited the use of the land or the estate conveyed.⁴⁰ As we have already observed, the Hilchkanum deed conveyed a strip of land. Whether language in the deed limited the use of the land is the question. The language of the deed grants a right of way to the Railway without expressly *restricting* how that right of way was to be used.

Turning to the fourth factor, we note that nothing in the language of the Hilchkanum deed limits the grant to the "privilege of constructing, operating, or maintaining a railroad ***579** over the land."⁴¹ Rather, the granting clause expressly conveys "a right of way one hundred (100) feet in width through our lands," without any limitations of the type expressed in the fourth factor. This language is most consistent with the grant of fee title, not an easement.

Factor five examines whether or not a reverter clause is

contained in the deed.⁴² Presumably, the existence of such a clause suggests an easement was intended.⁴³ Here, there is no reverter clause. Rather, other language in the deed indicates that the conveyance is without any reservation of any estate in the Hilchkanums.⁴⁴

Factor six requires consideration of whether the expressed consideration for the conveyance is substantial or nominal. Here, the Hilchkanums described the consideration as "the benefits and advantages to accrue to us from the location construction and operation of the Seattle Lake Shore and Eastern Railway in the County of King, in Washington territory." This statement provides no information on whether the consideration is substantial or nominal. Thus, this factor is neutral.

Factor seven requires consideration of the existence and content of a habendum clause.⁴⁵ Here, there is such a clause, which states "To have and to hold the said premises ***580** with the appurtenances unto [the Railway] and to its successors and assigns forever." Such clarifying language does not limit the extent of the interest conveyed in the granting clause. Rather, it suggests no limitation—the grant of fee title, not merely an easement.

King County v. Squire Investment Co. illustrates the significance of the language in the habendum clause in determining whether a fee or an easement is granted in a deed conveying a right of way to a railroad. In Squire, the granting clause of the deed granted a "right-of-way Fifty (50) feet in width through said lands," while the habendum clause contained a handwritten addition, "or so long as said land is used as a right-of-way by said railway Company." While noting that the language of the granting clause could be understood to convey either a fee or an easement, this court concluded that the granting clause and habendum clause, read together, suggested that "the 'so long as' language was inserted by Squire to preclude the claim that he conveyed a fee simple to **191 the railroad, particularly since the habendum clause granted the interest to the railroad and 'to its successors and assigns forever'."46

In contrast, the habendum clause of the Hilchkanum deed contains no limiting language. This distinction supports the conclusion that the granting clause conveyed fee title, not, as in *Squire*, an easement.

Brown recognizes that other considerations suggested by the language of a deed may be helpful in determining whether a conveyance is in fee or merely an easement. The Hilchkanum deed contains such language in the provision following conveyance of the right of way to the Railway:

And the said Seattle Lake Shore and Eastern Railway Company shall have the right to go upon the land adjacent to said line for a distance of two hundred (200) feet on each side thereof and cut down all trees dangerous to the operation of said road.

***581** While the parties dispute the legal effect of this language, neither side appears to disagree that the "right" to go on property *adjacent* to the right of way to cut trees is an easement, not a fee interest in that adjacent property.⁴⁷ We agree that this "dangerous trees" provision conveys an easement—the right to cut trees that endanger the operation of the railway.

Moreover, an easement to cut trees on property adjacent to the right of way is a more limited right than the interest conveyed in the right of way itself—the strip of land. The grant of the interest in the strip was to the land itself, not an interest over the land. The lack of any limitation in the use of the strip starkly contrasts with the more limited right to cut trees only on the property adjacent to the strip. The clear distinction in the extent of rights conveyed supports the conclusion that the grant of the strip of land was in fee, not an easement similar to the more limited right to cut trees on land adjacent to the strip.

We reject as unreasonable the Rays' claim that the apparent overlap in coverage of the two provisions (both are measured from the centerline of the right of way) means that the right of way is merely an easement. This argument is based on the theory that the grant of the right to cut trees is inconsistent with the grant of a fee because the holder of a fee would not need such a grant. But the argument ignores other language in the "dangerous trees" provision that focuses on that right being granted for property *adjacent* to the right of way.

We turn next to the subsequent conduct of the parties, another factor the *Brown* court identified as indicative of intent. To the extent any uncertainty remains after consideration of the form and language of the May 1887 Hilchkanum deed, Bill Hilchkanum's exclusion of the right ***582** of way from subsequent deeds removes any doubt that the 1887 deed conveyed fee title to the Railway.⁴⁸

According to the record, the legal description of the Rays' property is:

That portion of *Government Lot 3*, Section 6, Township 24 North, Range 6 East, W.M., in King County, Washington, described as follows: (metes and bounds description)^[49]

In 1898, Bill Hilchkanum conveyed to his then wife Annie Hilchkanum "Lot one (1) *less three (3) acres right of way of railroad* and *lot three (3) less three and 25/100 acres right of way of railroad*, and all of lot five (5)....⁵⁰ Thus, the plain language of the 1898 deed excludes the previously conveyed right of way from the conveyance and explains why ("right of way of railroad"). The 1898 deed therefore clearly indicates that Hilchkanum's intent in 1887 was to convey the right of way to the Railway in fee, not as an easement. And there is no question that this exclusion of the right of way from the ****192** 1898 deed applied to Lot 3—the property the Rays now own.

Bill Hilchkanum's 1905 conveyance of another portion of Lot 3 to John Hirder provides further support for these conclusions. The deed describes the boundary of the property, in part, as running "thence in a Northeasterly direction *along the right of way of the Seattle Lake Shore and Eastern Railway.*"⁵¹ Hilchkanum's exclusion of the previously conveyed right of way is consistent both with his exclusion of the same right of way in the 1898 conveyance and the prior conveyance in fee of that same right of way in the May 9, 1887 deed to the Railway. There is no other reasonable explanation for him to have excluded the right of way from subsequent conveyances. Again, there is no *583 doubt that we again deal with Lot 3—the property the Rays now own.

A third conveyance by Hilchkanum is also consistent with the view that he intended to convey fee title to the right of way to the Railway. In 1904, Bill Hilchkanum conveyed to Chris Nelson lot number one, "*less three (3) acres heretofore conveyed to the Seattle and International (sic) Railway for right of way purposes.*"⁵² Again, there is no indication in this deed that the conveyance was "subject to" the right of way, an indication that the strip of land previously conveyed was an easement. Rather, the right of way is excluded from the conveyance entirely, an indication that the strip of land was previously conveyed in fee.

We are aware that in 1890, Bill Hilchkanum conveyed all of Lot 2 to Julia Curley without any exceptions.⁵³ But because the 1890 deed contains no reference whatsoever to the right of way, it is not probative of the grantors' intent in the 1887 deed.⁵⁴ In any event, Lot 3 is at issue in this appeal, not Lot 2, and the record before us establishes that Hilchkanum was entirely consistent in excluding the right of way and stating that no other encumbrances affected Lot 3.

In short, the deeds subsequent to the May 1887 deed consistently demonstrate that Hilchkanum conveyed the right of way to the Railway in fee, not as an easement.

The circumstances surrounding the execution of the deed may also affect determination of original intent. The Rays make several arguments based on this factor, none of which is persuasive.

They first argue that Hilchkanum must have intended to convey an easement in the 1887 deed because conveying fee title to a portion of his unpatented homestead claim would have violated federal homestead law. We disagree.

***584** On March 3, 1873, Congress passed a law, codified at Rev. Stat. § 2288, "providing that any bona fide settler might convey by warranty against his own act 'any part of his claim for church, school, and cemetery purposes and for a right of way for railroads." "⁵⁵ This statute governs where, as here, the grant of a right of way relates to homestead property.

The Rays argue that the United States Supreme Court's decision in *Great Northern Railway Company v. United States*⁵⁶ is dispositive here. But that decision interpreted a different law, the Act of March 3, 1875, which governed the grant of rights of way ****193** across *public lands* to railroads.⁵⁷ Private, not public, lands are at issue here. Thus, the United States Supreme Court's holding in the *Great Northern* is inapplicable here.

The Rays also cite two Department of the Interior decisions, which they argue support their contention. Again, we disagree.

In the first, *South Perry Townsite v. Reed*,⁵⁸ the Department considered whether the term "for the right of way of railroads," as used in section 2288 of the Revised Statutes, limited the size of the right of way that could be granted to the width of the track and cars, or could include "such space ***585** as is necessary for side tracks, stock yards, or other purpose incident to the proper business of a railroad as a common carrier."⁵⁹ This issue has no relevance here.

The second Department of the Interior case, *Lawson v*. *Reynolds*,⁶⁰ dealt with an agreement by a homestead applicant to allow construction of an electric plant on the land she was claiming as a homestead, before perfection of her entry. The Department concluded that the agreement was "not an alienation of any part of the land, but a mere lease of a portion of the premises and the grant

of an easement" and therefore did not bar consummation of her entry.⁶¹ This decision is completely inapposite, and the Rays do not explain how it bolsters their arguments.

We conclude that neither of these decisions by a federal agency, neither of which involved the interpretation of Washington real property law, is helpful in addressing the questions before us.

The Rays also look to a dictionary definition of the term "right of way" to support their claim that the 1887 deed conveyed only an easement, not fee title. As *Brown* states, a right of way may either be in fee or an easement.⁶² Thus, a dictionary definition is neither dispositive nor particularly helpful here. Moreover, that court expressly rejected the argument that use of the term "right of way" in the caption of a deed meant that the conveyance was an easement rather than fee simple.⁶³ Thus, parsing the language either in the body of a deed or its caption and looking to a dictionary for the meaning of such language adds little, if anything, that is useful to the analysis.

***586** The Rays also speculate that the Railway prepared the May 1887 deed.⁶⁴ Thus, they argue that we should construe ambiguities in that deed language against the Railway. We decline to do so because nothing in the record supports this argument.

First, the face of the deed shows that the Hilchkanums executed the deed by making their marks, not by signing the instrument. Of course, neither party disputes that the Hilchkanums could neither read nor write.⁶⁵

While we are mindful of the undisputed evidence that the Hilchkanums could neither read nor write, we are unaware of any rule that says that one who cannot do so lacks the capacity to understand the nature and extent of his or her property or the nature of a ****194** conveyance of such property. Nothing in the record before us indicates that the Hilchkanums failed to understand what they were doing in this particular transaction, a point counsel for the Rays appeared to concede at oral argument of this case.

^[10] Second, and more importantly, examination of the deed shows that it is entirely handwritten, apparently by the same person. Both the language of the main part of the deed, as well as the acknowledgment, is in the handwriting of the notary who acknowledged the signatures of the Hilchkanums, B.J. Tallman.⁶⁶ Nothing in the record before us indicates that he was the agent of the Railway. Absent such proof, we fail to see why we should construe ambiguities in the May 1887 deed against the Railway. Rather, to the extent we were to engage in applying a rule of construction to any perceived

ambiguities in the language of the ***587** Hilchkanum deed, we would construe the deed against the Hilchkanums, the grantors.⁶⁷

Third, the Rays also rely on the opinions of expert witnesses to support their position. Because courts decide the legal questions before us, not experts, we decline to give credence to these opinions.⁶⁸ Moreover, none of the designated experts to whom the Rays point has addressed the effect of the language in the very deed by which the Rays acquired title to their property:

That portion of *Government Lot 3*, Section 6, Township 24 North, Range 6 East, W.M., in King County, Washington, described as follows:

Beginning on the shore of Lake Sammamish at the northwest corner of a tract of land conveyed to W.C. Dahl by Henry M. Johnson by deed dated October 6, 1931, and recorded in Volume 1588 of Deeds, page 137, under King County Recording No. 2808278, records of King County, Washington; thence running southerly along the shore line of Lake Sammamish, a distance of 300 feet to the true point of beginning;

thence southerly along said shoreline of Lake Sammamish, a distance of 125 feet;

thence east to the westerly right of way of East Lake Sammamish Place S.E. (formerly Redmond Issaquah Road);

thence northerly along said right of way to a point due east of the true point of beginning; thence due west to the true point of beginning;

EXCEPT the Northern Pacific Railway Company's right of way.^[69]

^[11] ***588** The term "except" is generally meant to exclude the described property.⁷⁰ Here, the deed excludes the right of way at issue in this case, another indication that a successor in interest to the Hilchkanums believed that the right of way previously conveyed to the Railway was not part of the fee conveyed to the Rays. For these reasons, we do not rely on expert opinion to decide the questions before us.⁷¹

****195** The Rays also rely on a recent Division III case of this court, *Hanson Industries, Inc. v. Spokane County.*⁷² In *Hanson,* the court held that a series of 1903 and 1904 deeds conveying a right of way to a railroad and granted an easement rather than a fee simple estate. But *Hanson* is of little utility here beyond its reiteration of the principles stated in *Brown*.

First, as our supreme court explained in *Brown*, the language of the deed under scrutiny is of primary importance in determining the intent of the parties, and the cases turn on a case-by-case examination of such language. The *Hanson* court quoted little of the language of the deeds it examined. Thus, we cannot meaningfully compare the language of those deeds with the Hilchkanum deed.

Second, it is apparent from the court's analysis that the deeds in *Hanson* contained language conditioning the conveyances on the construction and operation of a railroad ***589** within two years, imposing obligations on the railroad to construct and maintain farm crossings, and releasing the railroad from liability for damages caused by railroad construction.⁷³ In addition, unlike the Hilchkanum deed, the *Hanson* deeds did not describe the right of way in metes and bounds.⁷⁴ The *Hanson* court found the foregoing factors to be significant in its determination that the deeds conveyed an easement. The Hilchkanum deed contains no comparable language.

Finally, as we explained above, we find the contrast between the language in the Hilchkanum deed conveying the right of way and the language conveying the right to cut dangerous trees on land adjacent to the right of way to be compelling evidence that the first conveyed a fee interest and the second an easement. The court in *Hanson* did not discuss any similar provisions in the deeds it examined, and we presume none existed. In addition, we concluded that Bill Hilchkanum's subsequent conduct, in expressly excluding the right of way in subsequent deeds, demonstrated his intent and understanding of the May 1887 deed as a grant of a fee interest in the right of way, not an easement. The subsequent conduct of the parties in *Hanson* did not include any analogous acts.⁷⁵

In sum, *Hanson* provides no support for the Rays' claim that the Hilchkanums' 1887 deed conveyed an easement rather than a fee simple estate.

In *King County v. Rasmussen*,⁷⁶ the Ninth Circuit Court of Appeals considered the very deed that is presently before us. There, King County sued to quiet title to a 100–foot–wide strip of land that bisected John and Nancy Rasmussen's property and to obtain a declaration of its rights to use the right of way for a public trail. After applying the *Brown* factors, the Ninth Circuit Court of Appeals concluded that ***590** the May 1887 deed conveyed fee title, not an easement, to the Railway. Our conclusion that the conveyance of the right of way in 1887 was in fee is consistent with the reasoning and conclusions in *Rasmussen*.

ABANDONMENT

^[12] Finally, the Rays argue that the deed cannot be understood to grant a right of way 100 feet wide in the location where the railroad was actually constructed because the actual location of the railroad is not the location described by the course and distance calls in the deed. Again, we disagree.

Here, the parties stipulated that the location of the railroad tracks, as constructed, "is ****196** not within the area described by the distance call stated in the Hilchkanum deed."⁷⁷ Mike Foley, a Senior Engineer for the King County Department of Transportation, attempted to determine the location of the centerline of the right of way as described in the deed. Because the deed was difficult to read, Foley surveyed the route using three different positions. In each of these surveys, the centerline did not match the actual centerline of the tracks, as constructed.⁷⁸ The distances between the test centerlines and the actual centerline were 119, 25, and 5 feet. The majority of the first of these three centerlines, at 119 feet from the actual centerline, would be located in Lake Sammamish.⁷⁹

^[13] ^[14] The County argues that the railroad tracks, as constructed, constitute a "monument" that determines the location of the property, which supercedes the course and distance calls outlined in the deed. "The term 'monument' means a permanent natural or artificial object on the ground which helps establish the location of the boundary ***591** line called for."⁸⁰ If the description in a deed of the land is fixed by "ascertainable monuments and by courses and distances, the well-settled general rule is that the monuments will control the courses and distances if they be inconsistent with the monument calls."⁸¹

This court considered this question in *DD* & *L*, *Inc. v. Burgess.* In that case, a dispute arose regarding the location of the northern boundary of a railroad right of way. The deed in that case described the location of the right of way as follows:

> A strip of land 100 feet in width, having 50 feet of such width on each side of the center line of the main track of the Chicago, Milwaukee and Puget Sound Railway Company, as the same is now surveyed, staked out and established ...; said center line being more particularly described

as follows, to-wit: Beginning at a point in the east line of said section 1, 1731.7 feet south 0 51' east of the northeast corner thereof ... ^[82]

Based on testimony by surveyors, the trial court found that the centerline of the railroad tracks, as constructed, was 17 feet from the distance call recited in the 1912 deed.⁸³ We held that the law and evidence supported the trial court's conclusion that the track, as built, was the monument intended for locating the boundary established by the 1912 deed, and that, because the track location conflicted with the distance calls in the 1912 deed, and because monuments control over distance calls, a survey based exclusively on the calls and distances was erroneous.⁸⁴

In this case, the railroad tracks, as constructed, constitute a monument that the deed refers to as the location of ***592** the centerline of the right of way conveyed in the deed.⁸⁵ The description of the location of the right of way in this case is similar to that considered in *DD & L*:

Such right of way strip to be fifty (50) feet in width *on* each side of the center line of the railway track as *located* across our said lands ... which location is described as follows to wit [legal description]^[86]

****197** Because the location of this monument conflicts with the distance calls in the deed, and because the monument controls over the distance calls, we hold that the strip of land conveyed in this deed is centered on the railroad tracks, as constructed.

The Rays argue that this case is distinguishable because the tracks in this case were built after the deed was signed. It appears from the language of the deed in DD & L that the tracks in that case were at least staked out when the deed was written. But this distinction is immaterial. As we noted in that case, "[t]hough the monument referred to in a deed does not actually exist at the time the deed was drafted, but is afterward erected by the parties with the intention that it shall conform to the deed, it will control."⁸⁷ The Rays cite no authority to the contrary. Nor do they claim any evidence of intent by the parties to place the tracks in Lake Sammamish, an unreasonable result.

The Rays argue that a Kansas case, *Aladdin Petroleum Corp. v. Gold Crown Properties, Inc.*,⁸⁸ and other cases that ***593** have relied on *Aladdin Petroleum*, support their position.⁸⁹ But these cases are entirely inapposite. Each of these cases considered the scope of the use of a right of way easement, not the location of property transferred in

fee simple by a deed. The rule quoted by the Rays, read in the contexts of these cases, is of no use to us here.

To summarize, application of the factors stated and applied by our supreme court in *Brown* supports the conclusion that the intent of the Hilchkanums and the Railway in May 1887 was to convey a fee simple interest in the strip of land right of way, not an easement. Moreover, the actual placement of the railroad tracks controls as a monument to determine the location of the right of way. Thus, the Railway did not abandon the right of way described in the deed. The trial court properly concluded that fee title vests in King County.

We affirm the summary judgment quieting title in King County.

SCHINDLER, J., concurs.

BAKER, J. (dissenting).

The majority concludes that the 1887 right of way deed between Bill Hilchkanum and Seattle Lake Shore and Eastern Railway conveyed fee title. For a number of reasons I disagree, and conclude that the deed only conveyed an easement.

First, contrary to the majority's conclusion, the evidence establishes that the handwritten deed was drafted by the railroad, and must therefore be construed against it. As King County concedes, Hilchkanum did not write the deed. Extrinsic evidence also supports concluding that the deed must be construed against the railroad. The language contained in the handwritten deed is identical to language used on pre-printed forms produced by the railroad. Hilchkanum's attorney, who signed as a witness, was an ***594** owner of the railroad. The Rays also provided an affidavit from their expert opining that the deed was drafted by the railroad.

The majority also mistakenly concludes that the Hilchkanum deed conveyed a strip of land.¹ But the deed expressly states that "we do hereby donate grant and convey ... a right of way one hundred (100) feet in width through our lands...." The term "right of way strip" is found only in the legal description, not in the granting provision.

The majority points to certain subsequent conduct by

Hilchkanum to support its conclusion that he intended to convey fee title to the railroad. But these subsequent conveyances only establish that Hilchkanum understood that the railway had a right of way across his lands. The majority ignores other ****198** conveyances by Hilchkanum which indicate that he only intended to convey an easement to the railroad.

When the language of the deed is properly construed against the railroad, the granting clause conveys only a right of way.

Language in the deed must be construed against the railroad

It is a well established principle that ambiguity must be construed against the grantor.² But as we explained in *Harris v. Ski Park Farms, Inc.*,³ when the grantee drafts the deed, this rule does not apply.⁴ Hilchkanum was illiterate and the handwritten deed contained identical ***595** language to that found in a contemporaneous pre-printed deed bearing the railroad's name. The Rays also submitted an affidavit from an expert who opined that "given the use of pre-printed deeds, and given Hilchkanum's illiteracy, there appears no doubt that Hilchkanum did not draft the deed; but rather, it was the product of the railroad company."

The majority states that because Hilchkanum must have understood the nature and extent of his conveyance, the fact that the deed was handwritten by someone else is of no consequence. And the majority holds that because there is nothing in the record indicating that the drafter was an agent of the railway, Hilchkanum must have been the drafter. This conclusion wrongly focuses on the identity of the grantor instead of the identity of the drafter of the deed. It is undisputed that the deed's language was taken from the railroad's standard deed. And the affidavit by the Rays' expert creates a material question of fact concerning who actually drafted the document. Taking this affidavit in a light most favorable to the Rays as the nonmoving party, any ambiguities in the deed must be construed against the railroad.⁵

Hilchkanum's use of the term "right of way" granted only an easement

Washington courts have given special significance to the words "right of way" in railroad deeds, explaining that the term "right of way" generally creates only an easement when used "as a limitation or to specify the purpose of the grant."⁶ In fact, most Washington cases have construed ***596** " right of way" language in such instruments as granting only an easement to the railroad.⁷

****199** The majority discounts *Veach v. Culp*⁸ because it did not consider the full range of factors later articulated in *Brown v. State.*⁹ But *Brown* cites *Veach* with approval. The majority's selective reading of our Supreme Court's precedent is unsupported by the *Brown* decision.

Veach clarified the rule set forth in the earlier case of *Morsbach v. Thurston County*,¹⁰ that merely using the term "right of way" in a granting clause is enough to establish that the original grantor intended only to convey an easement.¹¹ In *Brown*, our Supreme Court explained this holding by stating that a "deed in statutory form grants [an] easement where additional language in the deed expressly and clearly limits or qualifies the interest granted."¹²

***597** Conversely, when the deed contains no language relating to the purpose of the grant or limiting the estate conveyed, and it conveys a definite strip of land, the deed will be construed to convey fee simple title.¹³ Here, Hilchkanum did explain the purpose of the grant ("the location construction and operation of the Seattle Lake Shore and Eastern Railway") and limited the estate conveyed ("we do hereby donate grant and convey ... a right of way").

The majority opinion extensively analyzes various factors discussed in Brown, and concludes that conveyance of fee simple title was Hilchkanum's intent. But in Brown, the court analyzed prior case law and noted that "use of the term 'right of way' as a limitation or to specify the purpose of the grant generally creates only an easement."¹⁴ That term is used in the deed in question, both in its title and in its granting clause. In contrast, the deeds considered in Brown expressly conveyed fee title to definite strips of land. No such language appears in the Hilchkanum deed's granting clause. Further, although the deed does not explicitly limit the grant to railroad purposes, the consideration recited immediately above the right of way grant does state that to be the purpose of the deed. The majority ignores this language when concluding that there is nothing in the deed limiting the grant to operating a railroad.¹⁵

For example, in *Swan v. O'Leary*,¹⁶ the deed stated that the conveyance was "for the purpose of a Railroad."¹⁷ And in *Morsbach*, the deed explained that the right of way was "for the construction of said company's railroad."¹⁸ Here, although there are no explicit words limiting the right of ***598** way to railroad use, the Hilchkanum deed does

explain that the purpose of the grant was for "the location construction and operation of the Seattle Lake Shore and Eastern Railway."

A reversionary clause in not necessary to convey only an easement

The majority places great emphasis on the absence of a reversionary clause in the subject deed. But a railroad right of way deed need not contain a reverter clause to effect an automatic reversion to the grantor upon abandonment.¹⁹ As Hanson Industries, Inc. **200 v. County of Spokane²⁰ notes, railroad rights of way expire automatically upon abandonment.²¹ And in Veach, our Supreme Court found that a railroad owned only an easement, despite the absence of a limiting or reversionary clause.²² The Veach court explained that language intending to limit the grant was only "one element in examining the whole of the deed."23 Instead, the court focused on the use of "right of way" in the granting clause, and concluded that the original grantor intended to limit the right of way to only an easement.²⁴ In King County v. Squire Inv. Co,²⁵ we noted that the phrase "so long as" in the habendum arguably suggested conveyance of a fee simple determinable.²⁶ But because language in the granting clause strongly suggested conveyance of an easement, we concluded that Squire had *599 instead inserted this language to clarify that he was granting an easement.27

And in *Hanson Industries*, Division Three also found an easement despite the absence of a limiting or reversionary clause.²⁸ As a recent article explains, a reversionary clause is not necessary to conclude that the landowner only granted an easement:

If a railroad acquired a perpetual or general easement, then the easement exists in perpetuity, regardless of whether or not the company operates a railroad on the land. These rare perpetual or general easements are found only where no language in the grant specifies the type of use the railroad may make of the land.^[29]

It is clear that the Hilchkanum deed did not include a reversionary clause. But contrary to the majority's interpretation of the *Brown* decision, this does not necessarily mean that Hilchkanum intended to convey fee title.³⁰ As Wright and Hester explain, the fact that a grantor (Hilchkanum) did not limit the right of way to railroad use may only serve to make the grant an unconditional easement.³¹

Absence of exceptions or reservations is indicative of intent to grant an easement

Another important factor in the *Brown* deeds was the presence of reservations by the grantors. The court found ***600** these significant in establishing that the railroad had obtained fee simple title, because had the railroad only obtained an easement, the grantors would not have needed to explicitly reserve access crossings and irrigation ditches:

Several of the deeds reserve or except the right of the grantor to make some use of the land conveyed.... The reservation or exception of mineral or irrigation rights is consistent with the conveyance of a fee; it would not have been necessary to reserve such rights had the parties intended an easement because the grantors would have **201 retained use of the land. Similarly, the obligation to construct or maintain farm crossings or irrigation channels is consistent with the conveyance of fee simple title. These provisions secure easements to the grantors across the land conveyed to Milwaukee, and probably would unnecessary have been had Milwaukee only held the rights of way as easements.[32]

The Hilchkanums made no exceptions in their deed even though the granted right of way bisected their land. The majority fails to acknowledge that this factor supports concluding that Hilchkanum only granted an easement.

Language in Hilchkanum's deed conveying the right to cut dangerous trees is not evidence that Hilchkanum intended to grant fee title

The majority also holds that the "dangerous trees" easement supports concluding that the right of way deed granted fee title because the easement grant is more limited than the right of way grant in the same deed. Specifically, the deed grants the railway the right to "go upon the land adjacent to said line ... and cut down" dangerous trees within 200 feet of the centerline of the track.

were

corporations

But railroad

appropriating rights of way wider than 200 feet.³³ The railroad's right to cut trees extended outside of the right of way area ***601** allowed by the territorial code because the easement allowing the railroad the right to cut trees was distinct from its right of way. This secondary access grant was not exclusive, as the right of way was, and terminated if the railroad use terminated, whereas the railroad right of way was exclusive and akin to a street right of way.

Subsequent behavior by the parties is inconclusive to show intent

The majority also concludes that subsequent behavior by the parties supports a conclusion that the deed conveyed fee title.³⁴ The majority focuses on three subsequent deeds that acknowledge the presence of the railroad right of way, while ignoring an earlier deed that does not make any such reservations. The majority justifies this by explaining that Hilchkanum's failure to reserve the right of way is not probative of whether or not the parties intended to convey a fee simple estate.³⁵ But we should not selectively emphasize Hilchkanum's subsequent conveyances. Instead, we should conclude that the subsequent behavior of the parties does not aid our inquiry because it does not conclusively show that Hilchkanum intended to convey either an easement or fee title.

Moreover, Hilchkanum granted the deed omitting reference to the right of way in 1890, just three years after granting the railway right of way. The deeds that the majority focuses on were granted much later-Hilchkanum's grant to his wife was 11 years after the railway grant, and the other two several years after that. *602 While this is not conclusive evidence of Hilchkanum's intent, it is interesting that the deed closest in time to the subject conveyance omitted any reference to the railroad right of way. If that right of way was owned in fee by the railroad, the omission was strange indeed.

The majority concludes that the three later deeds show that Hilchkanum intended to convey the right of way as fee, and not as an easement. But if Hilchkanum had conveyed a fee to the railroad, he would not have used the term "right of way" and instead would ****202** have simply indicated that the land itself was previously conveyed to the railroad.

The second deed that the majority relies upon also uses the term "right of way," but as a point of reference forming one border of the property. Use of the term "right of way" in this manner has no bearing on whether Hilchkanum believed he had conveyed an easement or

from

prohibited

fee.

As with street easements, although the abutting owner might refer to the boundary as the adjacent street, this does not necessarily mean that the abutting owner does not also own to the centerline of the street. Because railroad easements—like street easements—are exclusive, referencing them in the deed as a right of way does not establish that the owner transferred fee title to the railroad.

I acknowledge that in King County v. Rasmussen.³⁶ a federal district court interpreted the Hilchkanum deed and held that it conveyed fee simple title to the right of way.³⁷ On appeal, the Ninth Circuit recognized that the term "right of way" appeared in the Hilchkanum deed's granting clause as well as in the legal description. But the court did not find the phrase determinative of intent, because the language did not clearly limit the use of the land to a specific purpose.³⁸ The court went on to explain that in "virtually all cases" finding that the term "right of way" only *603 granted an easement, the granting or habendum clause contained language clearly limiting the use of the land to a specific purpose.³⁹ The court concluded that Hilchkanum's deed did not restrict the conveyance by designating a specific purpose, limiting use of the land, or adding a reversionary clause.40 Noticeably absent from the court's discussion on this

Footnotes

- ¹ Certain facts are set forth in a written stipulation of the parties ("Stipulation"). Clerk's Papers at 12–13.
- ² Stipulation. Clerk's Papers at 12–13.
- ³ Stipulation. Clerk's Papers at 12.
- ⁴ Clerk's Papers at 89.
- ⁵ Clerk's Papers at 89.
- ⁶ Clerk's Papers at 89–90.
- ⁷ Clerk's Papers at 89–90. The United States Surface Transportation Board (STB) approved interim trail use (railbanking) of the ELS corridor under the National Trails System Act (16 U.S.C. § 1247(d)) and the STB's implementing regulations (49 CFR § 1552.29). The STB ruling authorized removal of the rails, ties, and spikes, and conversion of the ELS corridor for a recreational trial as a means of preserving the corridor for future use. Clerk's Papers at 17.
- ⁸ Clerk's Papers at 13.
- ⁹ CR 56(c); *Brown v. State*, 130 Wash.2d 430, 437, 924 P.2d 908 (1996).

issue was any reference to Veach.

On appeal, the Ninth Circuit distinguished *Veach* on the basis of (1) other language in the Hilchkanum deed and (2) extrinsic evidence indicating an intent to convey a fee simple estate, neither of which was present in *Veach*.⁴¹ For reasons discussed above, I disagree with the *Rasmussen* court's analysis.

Conclusion

Use of the term "right of way" in the granting clause of the Hilchkanum deed did not conclusively establish that Hilchkanum only granted the railroad an easement. But because Washington courts give great weight to the term "right of way" when it is used in the granting clause, and nothing else establishes that Hilchkanum instead intended to grant the railroad fee title, I conclude that the conveyance granted only an easement. I therefore dissent.

All Citations

120 Wash.App. 564, 86 P.3d 183

- ¹⁰ Northlake Marine Works, Inc. v. City of Seattle, 70 Wash.App. 491, 499, 857 P.2d 283 (1993).
- ¹¹ Brown, 130 Wash.2d at 439–40, 924 P.2d 908; Morsbach v. Thurston County, 152 Wash. 562, 568, 278 P. 686 (1929).
- ¹² Veach v. Culp, 92 Wash.2d 570, 573, 599 P.2d 526 (1979).
- ¹³ *Veach*, 92 Wash.2d at 573, 599 P.2d 526.
- ¹⁴ Veach, 92 Wash.2d at 573, 599 P.2d 526 (citing Vavrek v. Parks, 6 Wash.App. 684, 690, 495 P.2d 1051 (1972); Warren v. Atchison, Topeka & Santa Fe Ry., 19 Cal.App.3d 24, 35, 96 Cal.Rptr. 317 (1971)).
- ¹⁵ *Veach,* 92 Wash.2d at 573, 599 P.2d 526.
- 16 Clerk's Papers at 92–94. See also King County v. Rasmussen, 299 F.3d 1077, 1080 (9th Cir.2002), cert. denied, 538 U.S. 1057, 123 S.Ct. 2220, 155 L.Ed.2d 1106 (2003).
- ¹⁷ Brown, 130 Wash.2d at 433, 924 P.2d 908.
- ¹⁸ *Brown,* 130 Wash.2d at 434, 924 P.2d 908.
- ¹⁹ *Brown,* 130 Wash.2d at 433, 924 P.2d 908.
- ²⁰ Brown, 130 Wash.2d at 436–437, 924 P.2d 908.
- ²¹ Brown, 130 Wash.2d at 437, 924 P.2d 908 (citing Swan v. O'Leary, 37 Wash.2d 533, 535, 225 P.2d 199 (1950); Zobrist v. Culp, 95 Wash.2d 556, 560, 627 P.2d 1308 (1981)).
- Brown, 130 Wash.2d at 438, 924 P.2d 908 (citations omitted).
- ²³ Brown, 130 Wash.2d at 438–39, 924 P.2d 908 (citations omitted). (emphasis in original).
- ²⁴ *Brown,* 130 Wash.2d at 437, 924 P.2d 908.
- Brown, 130 Wash.2d at 437, 924 P.2d 908. Washington case authority generally classifies the choices in railroad rights of way cases as between either fee simple title or easement. See Reichenbach v. Washington Short–Line Ry. Co., 10 Wash. 357, 358–360, 38 P. 1126 (1894) (construing a conveyance in the form of a bargain and sale deed as conveying an easement, not fee title). No case holds that a defeasible fee was intended.
- ²⁶ Laws of 1885–6, p. 177–79. The statute governing conveyances of real estate and providing for the form of deeds stated, in relevant part:

SEC. 3. That **warranty deeds** for the conveyance of land, may be substantially in the following form: The grantor ... for and in consideration of ... in hand paid, **convey and warrant** to ... the following described real estate.... Every deed in substance in the above form, when otherwise duly executed, shall be deemed and held a **conveyance in fee simple** to the grantee, his heirs and assigns, ...

SEC. 4. **Bargain and sale deeds** for the conveyance of land may be substantially in the following form: The grantor ... for (and) in consideration of ... in hand paid, **bargain, sell and convey** to ... the following described real estate.... Every deed in substance in the above form shall **convey to the grantee**, his heirs or other legal representatives and estate of inheritance **in fee simple**,

SEC. 5. Quit-claim deeds may be in substance in the following form: The grantor ... for the consideration ... convey and quit-claim to ... all interest in the following described real estate.... Every deed in substance in form prescribed in this section, when otherwise duly executed, shall be deemed and held a good and sufficient conveyance, release

and quit-claim to the grantee, his heirs and assigns **in fee** of all the then existing legal or equitable rights of the grantor, in the premises therein described, but shall not extend to the after acquired title unless words are added expressing such intention. (emphasis added).

- 27 (Emphasis added.)
- See Brown, 130 Wash.2d at 437, 924 P.2d 908. The Hilchkanum deed contains neither the language nor the warranties of the statutory warranty or bargain and sale form of deeds. Arguably, this conveyance is substantially in the form of a quit claim deed, the third form of statutory deed existing at the time of the conveyance. We note that all three forms of statutory deed convey fee title according to the plain words of the governing statute. Nevertheless, the case authority indicates that the form of conveyance is but one of many factors in analyzing instruments like the one before us.
- ²⁹ Appellants' Opening Brief at 6.
- ³⁰ Appellants' Opening Brief at 6.
- 31 (Emphasis added.)
- ³² Brown's third factor considers "whether the deed conveyed a right of way **over** a tract of land, **rather than a strip** thereof." Brown, 130 Wash.2d at 438, 924 P.2d 908 (emphasis added).
- ³³ Brown, 130 Wash.2d at 439, 924 P.2d 908 (emphasis added).
- ³⁴ *Brown,* 130 Wash.2d at 439–40, 924 P.2d 908.
- ³⁵ Brown, 130 Wash.2d at 440, 924 P.2d 908 (emphasis added) (citations omitted).
- ³⁶ 59 Wash.App. 888, 890, 801 P.2d 1022 (1990), *review denied*, 116 Wash.2d 1021, 811 P.2d 219 (1991) (construing a deed conveying "a right-of-way Fifty (50) feet in width through said lands ...").
- ³⁷ 299 F.3d 1077 (9th Cir.2002), *cert. denied*, 538 U.S. 1057, 123 S.Ct. 2220, 155 L.Ed.2d 1106 (2003).
- ³⁸ Veach, 92 Wash.2d at 572, 599 P.2d 526 (construing a deed quit-claiming "A right-of-way one hundred feet wide, being fifty feet on each side of the center line of the B.B. & Eastern R.R. as now located ..."); see also Reichenbach, 10 Wash. at 358, 38 P. 1126 (construing deed conveying "right of way for said railroad, twelve feet in width ...").
- ³⁹ *Brown,* 130 Wash.2d at 442, 924 P.2d 908.
- ⁴⁰ These factors are: "(1) whether the deed conveyed a strip of land, and did not contain additional language relating to the use or purpose to which the land was to be put, or in other ways limiting the estate conveyed; (2) whether the deed conveyed a strip of land and limited its use to a specific purpose." *Brown*, 130 Wash.2d at 438, 924 P.2d 908.
- ⁴¹ This factor questions "whether the deed granted only the privilege of constructing, operating, or maintaining a railroad over the land." *Brown*, 130 Wash.2d at 438, 924 P.2d 908.
- ⁴² The fifth factor is "whether the deed contained a clause providing that if the railroad ceased to operate, the land conveyed would revert to the grantor." *Brown*, 130 Wash.2d at 438, 924 P.2d 908.
- ⁴³ Squire, 59 Wash.App. at 894, 801 P.2d 1022 (holding that the clause "so long as said land is used as a right-of-way by said railway Company" supports the conveyance of an easement).
- ⁴⁴ That language states "To have and to hold the said premises with the appurtenances *unto [the Railway] and to its successors and assigns forever.*" (emphasis added).

- ⁴⁵ Black's Law Dictionary defines the term habendum clause as the "clause usually following the granting part of the premises of a deed, which defines the extent of the ownership in the thing granted to be held and enjoyed by the grantee." Further, "the habendum may lessen, enlarge, explain, or qualify, but not totally contradict or be repugnant to, estate granted in the premises." Black's Law Dictionary 710 (6th ed.1990).
- ⁴⁶ *Squire,* 59 Wash.App. at 894, 801 P.2d 1022.
- ⁴⁷ Appellants' Reply Brief at 18 (arguing that the use of the term "right" in this provision of the deed conveys an easement).
- ⁴⁸ Bill Hilchkanum was a party to each of the subsequent deeds in the record before us. Mary Hilchkanum, the other grantor under the 1887 deed, was not a party to any.
- ⁴⁹ Clerk's Papers at 66 (emphasis added).
- ⁵⁰ Clerk's Papers at 57 (emphasis added).
- ⁵¹ Clerk's Papers at 63 (emphasis added).
- 52 (Emphasis added.)
- ⁵³ Clerk's Papers at 449.
- ⁵⁴ See King County v. Rasmussen, 299 F.3d at 1087–88.
- ⁵⁵ Minidoka & Southwestern Railroad Company v. United States, 235 U.S. 211, 216, 35 S.Ct. 46, 59 L.Ed. 200 (1914) (quoting Rev. Stat. § 2288). Rev. Stat. § 2288 states in full: Any person who has already settled or hereafter may settle on the public lands, either by pre-emption, or by virtue

of the homestead law or any amendments thereto, shall have the right to transfer, by warranty against his own acts, any portion of his pre-emption or homestead for church, cemetery, or school purposes, or for the right of way of railroads across such pre-emption or homestead, and the transfer for such public purposes shall in no way vitiate the right to complete and perfect the title to their preemptions or homesteads.

- ⁵⁶ 315 U.S. 262, 62 S.Ct. 529, 86 L.Ed. 836 (1942).
- ⁵⁷ *Great Northern*, 315 U.S. at 274–75, 62 S.Ct. 529. *See also Minidoka*, 235 U.S. at 216, 35 S.Ct. 46 ("[The Act of 1875], however, by its very terms, applies only to 'public lands,' and hence cannot be construed to empower the Secretary to authorize the building of roads across lands which had been segregated from the public domain by the entry and possession of homesteaders or preemptors.").
- ⁵⁸ 28 Pub. Lands Dec. 561 (1899).
- ⁵⁹ South Perry, 28 Pub. Lands Dec. at 562.
- ⁶⁰ 28 Pub. Lands Dec. 155 (1899).
- ⁶¹ *Lawson,* 28 Pub. Lands Dec. at 159–60.
- ⁶² *Brown,* 130 Wash.2d at 439, 924 P.2d 908.
- ⁶³ Brown, 130 Wash.2d at 444, 924 P.2d 908; Conaway v. Time Oil Co., 34 Wash.2d 884, 889, 210 P.2d 1012 (1949) (observing that the term which is applied to a document by the parties thereto does not necessarily determine the

nature of the grant).

- ⁶⁴ Appellants' Reply Brief at 7.
- ⁶⁵ We note that the Rays characterize Bill Hilchkanum as "a Native American who could not read or write." Appellants' Opening Brief at 16. They also state in their brief that he was "an illiterate Native American." *Id.* at 26. The use of the term "Native American" in these characterizations adds nothing that is analytically useful. To the extent that the Rays imply something more than his illiteracy by the use of the term, such implication is improper.
- ⁶⁶ Clerk's Papers at 92–94.
- ⁶⁷ "When the court remains in doubt as to the parties' intent or as to the quantum of interests conveyed, a deed will be construed against the grantor." 17 William B. Search Term Begin Stoebuck, *Washington PracticeSearch Term End: Real Estate: Property Law* § 7.9 at 463 (1995) (citing *Wright v. Olsen,* 42 Wash.2d 702, 257 P.2d 782 (1953); *Cook v. Hensler,* 57 Wash. 392, 107 P. 178 (1910)).
- ⁶⁸ State v. Olmedo, 112 Wash.App. 525, 49 P.3d 960 (2002), review denied, 148 Wash.2d 1019, 64 P.3d 650 (2003) ("Under ER 704, a witness may testify as to matters of law, but may not give legal conclusions.").
- ⁶⁹ Clerk's Papers at 66 (emphasis added).
- ⁷⁰ "An 'exception' is properly the withdrawing of some part of a parcel of land from the conveyance, such as a deed that conveys Lot 4, block 2, *except* for the east 20 feet thereof." 17 William B. Search Term Begin Stoebuck, *Washington PracticeSearch Term End: Real Estate: Property Law* § 7.9 at 463 (1995) (emphasis in original).
- The dissent appears to rely on an expert opinion by Stephen J. Graddon to support the view that the Railway drafted the deed and that we should construe ambiguities in that deed against the railroad. Dissent at 198. Graddon opines that the railroad drafted the deed because, among other things, the deed's language tracks language in other railroad deeds, a witness signing the deed was associated with the Railway, and Hilchkanum was illiterate. Clerk's Papers at 233–34. No one disputes that Hilchkanum could not have drafted the deed. But neither Graddon's declaration nor anything else in the record before us contests that B.J. Tallman, the notary who acknowledged the deed, drafted it. Likewise, nothing in the record shows that he did so at the direction of the Railway. Neither the status of a witness to the deed nor the alleged similarity in language with other deeds fills this gap. Thus, Graddon's declaration fails either to create a presumption that the Railway drafted the deed or to create a material issue of fact precluding summary judgment.
- ⁷² 114 Wash.App. 523, 58 P.3d 910 (2002), *review denied*, 149 Wash.2d 1028, 78 P.3d 656 (2003).
- ⁷³ *Hanson,* 114 Wash.App. at 532, 58 P.3d 910.
- ⁷⁴ *Hanson,* 114 Wash.App. at 534, 58 P.3d 910.
- ⁷⁵ *Hanson,* 114 Wash.App. at 535, 58 P.3d 910.
- ⁷⁶ 299 F.3d 1077 (9th Cir.2002).
- 77 Clerk's Papers at 13.
- ⁷⁸ Clerk's Papers at 222–23.
- ⁷⁹ Clerk's Papers at 222. Foley mistakenly stated in his opinion that the centerline would be located "in Lake Washington." Presumably, he meant Lake Sammamish.
- ⁸⁰ DD & L, Inc. v. Burgess, 51 Wash.App. 329, 331 n. 3, 753 P.2d 561 (1988).

- ⁸¹ *Matthews v. Parker,* 163 Wash. 10, 14, 299 P. 354 (1931).
- ⁸² DD & L, 51 Wash.App. at 331 n. 2, 753 P.2d 561.
- ⁸³ DD & L, 51 Wash.App. at 333, 753 P.2d 561.
- ⁸⁴ DD & L, 51 Wash.App. at 336, 753 P.2d 561.
- ⁸⁵ "[T]o interpret the words, 'from the center line of the ... Railroad,' as referring to the center of the track, is to strengthen the descriptive part of the deed by fixing an easily recognized monument.... The words 'center line of the railroad' refer to the center of the track, and indicate the track as a monument which aids in determining a certain boundary." *DD & L*, 51 Wash.App. at 335, 753 P.2d 561 (quoting *Peoria P.U. Ry. Co. v. Tamplin*, 156 III. 285, 294–95, 40 N.E. 960, 962 (1895)).
- ⁸⁶ Clerk's Papers at 92 (emphasis added).
- ⁸⁷ DD & L, 51 Wash.App. at 335, 753 P.2d 561 (citing 6 G. Thompson, Real Property § 3044 (1962 repl.); Makepeace v. Bancroft, 12 Mass. 469 (1815); cf. W. Robillard & L. Bouman, A Treatise on the Law of Surveying and Boundaries § 26.11 (5th ed.1987) (a road as constructed becomes the monument and controls)).
- ⁸⁸ 221 Kan. 579, 561 P.2d 818 (1977).
- ⁸⁹ See, e.g., Consolidated Amusement Co., Ltd. v. Waikiki Business Plaza, Inc., 6 Haw.App. 312, 719 P.2d 1119 (1986); Andersen v. Edwards, 625 P.2d 282 (1981); Lindhorst v. Wright, 616 P.2d 450 (1980).
- ¹ Majority Op. at 189–190.
- ² *Hodgins v. State,* 9 Wash.App. 486, 492, 513 P.2d 304 (1973).
- ³ 62 Wash.App. 371, 814 P.2d 684 (1991), *aff'd*, 120 Wash.2d 727, 844 P.2d 1006 (1993).
- Harris, 62 Wash.App. at 376, 814 P.2d 684 (holding that rule that ambiguities in deed are to be interpreted most favorably to grantee and most strictly against grantor did not apply where alleged ambiguity arose in language incorporated in deed from purchase and sale agreement drafted by grantee); see also Hanson Indus., Inc. v. County of Spokane, 114 Wash.App. 523, 531, 58 P.3d 910 (2002) rev. denied, 149 Wash.2d 1028, 78 P.3d 656 (2003) (recognizing that ambiguities must be construed against railroad because it drafted deed).
- ⁵ See Hanson Indus., 114 Wash.App. at 531, 58 P.3d 910.
- ⁶ Brown v. State, 130 Wash.2d 430, 439, 924 P.2d 908 (1996).
- See, e.g., Roeder Co. v. Burlington N., Inc., 105 Wash.2d 567, 569, 716 P.2d 855 (1986) (holding that deed granted an easement based on the specifically declared purpose that the grant was a right of way for railroad purposes, and there was no persuasive evidence of intent to the contrary); Morsbach v. Thurston County, 152 Wash. 562, 564, 278 P. 686 (1929) (deed granted "the right-of-way for the construction of said company's railroad in and over...."); Swan v. O'Leary, 37 Wash.2d 533, 534, 225 P.2d 199 (1950) (granted property "for the purpose of a Railroad right-of-way..."); Veach v. Culp, 92 Wash.2d 570, 572, 599 P.2d 526 (1979) (granted "[a] right-of-way one hundred feet wide...."). See also Reichenbach v. Washington Short–Line Ry. Co., 10 Wash. 357, 358, 38 P. 1126 (1894) ("so long as the same shall be used for the operation of a railroad" construed as granting easement); Pacific Iron Works v. Bryant Lumber & Shingle Mill Co., 60 Wash. 502, 505, 111 P. 578 (1910) (deed providing "to have and to hold the said premises ... for railway purposes, but if it should cease to be used for a railway the said premises shall revert to said grantors" grants easement not determinable fee); Hanson Indus., 114 Wash.App. at 536, 58 P.3d 910 (holding that right of way deed

conveying strip of land over and across grantor's lands conveyed easement); *King County v. Squire Inv. Co.,* 59 Wash.App. 888, 890, 801 P.2d 1022 (1990) (holding that "grant and convey ... a right-of-way.... To Have and to Hold ... so long as said land is used as a right-of-way" grants easement).

- ⁸ 92 Wash.2d 570, 572, 599 P.2d 526 (1979).
- ⁹ 130 Wash.2d 430, 439, 924 P.2d 908 (1996); Majority Op. at 189–190.
- ¹⁰ 152 Wash. 562, 565–66, 278 P. 686 (1929).
- 11 Veach, 92 Wash.2d at 574, 599 P.2d 526. In Veach, the court held that the legal description is part of the granting clause. Although *Brown* appears to contradict this, the court in *Brown* cited Veach with approval for the proposition that the term "right of way" in the granting clause limits the estate conveyed. *Brown*, 130 Wash.2d at 437–38, 924 P.2d 908.
- ¹² Brown, 130 Wash.2d at 438, 924 P.2d 908 (citing Veach, 92 Wash.2d at 570, 599 P.2d 526).
- ¹³ Brown, 130 Wash.2d at 439–40, 924 P.2d 908 (citing Swan, 37 Wash.2d at 536, 225 P.2d 199; 65 Am.Jur.2d Railroads § 76 (1972); Urbaitis v. Commonwealth Edison, 143 III.2d 458, 159 III.Dec. 50, 575 N.E.2d 548, 552 (1991)).
- ¹⁴ *Brown,* 130 Wash.2d at 439, 924 P.2d 908 (emphasis added).
- ¹⁵ Majority Op. at 189–190.
- ¹⁶ 37 Wash.2d 533, 534, 225 P.2d 199 (1950).
- ¹⁷ *Swan,* 37 Wash.2d at 534, 225 P.2d 199.
- ¹⁸ *Morsbach*, 152 Wash. at 564, 278 P. 686.
- Hanson Indus., 114 Wash.App. at 533, 58 P.3d 910; Veach, 92 Wash.2d at 572–73, 599 P.2d 526; Lawson v. State, 107 Wash.2d 444, 452, 730 P.2d 1308 (1986); see also Morsbach, 152 Wash. at 567, 278 P. 686.
- ²⁰ 114 Wash.App. 523, 531, 58 P.3d 910 (2002) *rev. denied*, 149 Wash.2d 1028, 78 P.3d 656 (2003).
- ²¹ Hanson Indus., 114 Wash.App. at 533, 58 P.3d 910 (citing Lawson, 107 Wash.2d at 452, 730 P.2d 1308).
- ²² See Veach, 92 Wash.2d at 573, 599 P.2d 526 (reciting deed language).
- ²³ *Veach*, 92 Wash.2d at 574, 599 P.2d 526.
- ²⁴ *Veach*, 92 Wash.2d at 574, 599 P.2d 526.
- ²⁵ 59 Wash.App. 888, 801 P.2d 1022 (1990).
- ²⁶ *Squire Inv. Co.,* 59 Wash.App. at 894, 801 P.2d 1022.
- ²⁷ Squire Inv. Co., 59 Wash.App. at 894, 801 P.2d 1022.
- ²⁸ *Hanson Indus.,* 114 Wash.App. at 533, 58 P.3d 910.

- ²⁹ Danaya C. Wright and Jeffrey M. Hester, *Pipes, Wires, and Bicycles: Rails–to–Trails, Utility Licenses, and Shifting Scope of Railroad Easements From the Nineteenth to the Twenty–First Centuries,* 27 Ecology L.Q. 351, 382 (2000).
- ³⁰ See, e.g., Hanson Indus., 114 Wash.App. at 533, 58 P.3d 910 ("A railroad right-of-way deed need not, however, contain a reverter clause to effect an automatic reversion to the grantor upon abandonment") (*citing Veach*, 92 Wash.2d at 572–73, 599 P.2d 526; *Lawson*, 107 Wash.2d at 452, 730 P.2d 1308; and *Morsbach*, 152 Wash. at 567, 278 P. 686).
- ³¹ Even the conclusion that the easement is unconditional is not necessarily true. As *Hanson Industries* recently explained, "A railroad right-of-way need not, however, contain a reverter clause to effect an automatic reversion to the grantor upon abandonment." *Hanson Indus.*, 114 Wash.App. at 533, 58 P.3d 910.
- ³² Brown, 130 Wash.2d at 442 n. 9, 924 P.2d 908 (citation omitted).
- ³³ Code of 1881, § 2456 provides:

Such corporation may appropriate so much of said land as may be necessary for the line of such road or canal, or the site of such bridge, *not exceeding two hundred feet in width*, besides a sufficient quantity thereof for toll-houses, work-shops, materials for construction, a right of way over adjacent lands to enable such corporation to construct and repair its road, canal, or bridge, and to make proper drains; and in the case of a railroad, to appropriate sufficient quantity of such lands, in addition to that before specified in this section, for the necessary side tracks, depots, and water stations (emphasis added).

- ³⁴ *King County v. Rasmussen,* 299 F.3d 1077, 1087–88 (9th Cir.2002), *cert. denied,* 538 U.S. 1057, 123 S.Ct. 2220, 155 L.Ed.2d 1106 (2003).
- ³⁵ Majority Op. at 192.
- ³⁶ 143 F.Supp.2d 1225 (W.D.Wash.2001) *aff'd*, 299 F.3d 1077 (9th Cir.2002).
- ³⁷ *Rasmussen,* 143 F.Supp.2d at 1230.
- ³⁸ *Rasmussen,* 299 F.3d at 1086.
- ³⁹ *Rasmussen,* 299 F.3d at 1086.
- ⁴⁰ *Rasmussen,* 143 F.Supp.2d at 1229.
- ⁴¹ *Rasmussen,* 299 F.3d at 1087 (citing *Rasmussen,* 143 F.Supp.2d at 1230 n. 4).

End of Document

© 2016 Thomson Reuters. No claim to original U.S. Government Works.

EXHIBIT 7

KeyCite Yellow Flag - Negative Treatment Distinguished by <u>Miami County Bd. of Com'rs v. Kanza Rail-Trails</u> <u>Conservancy, Inc., Kan., June 10, 2011</u>

> 361 F.Supp.2d 1260 United States District Court, W.D. Washington, At Seattle.

FRIENDS OF THE EAST LAKE SAMMAMISH TRAIL, Cascade Land Conservancy, Robert W. & Bente K. Pasko, Plaintiffs,

v.

CITY OF SAMMAMISH, Defendant, and East Lake Sammamish Community Association, Intervenor–Defendant.

No. C03–2793C. | Jan. 5, 2005. | Order Denying Reconsideration Feb. 14, 2005.

Synopsis

Background: Non-profit organizations and their members brought action against municipality claiming that ordinance's "practical alternative" public agency utility exception (PAUE) requirement was preempted by National Trails Systems Act (NTSA). Homeowners association intervened. Organizations brought motion for summary judgment.

Holdings: The District Court, <u>Coughenour</u>, J., held that:

[1] plaintiffs demonstrated injury in fact in order to have standing;

[2] grievance could not be barred on prudential grounds;

[3] county was not indispensable party;

[4] county was not necessary party;

[5] exhaustion of administrative remedies was not required for court to hear conflict preemption challenge;

[6] Pullman abstention doctrine did not apply;

[7] conflict between NTSA and ordinance required preemption of ordinance; and

[8] Younger abstention was not required.

Motion granted.

West Headnotes (31)

[1] <u>Railroads</u>

Remedies of parties or persons interested

Non-profit organizations and their members demonstrated "injury in fact." order in to have standing in lawsuit against municipality claiming that ordinance's "practical alternative" public agency utility exception (PAUE) requirement, which stymied county's efforts to

implement trail, was preempted by National Trails Systems Act (NTSA), on plaintiffs' allegations that they used trail, their activities and pastimes were affected by proposed trail development plans, and their economic and property interests, due to their investment in development of trail, and their contractual interest in right-ofway, would have been affected if county failed in its efforts to develop trail due to PAUE. U.S.C.A. Const. Art. 6, cl. 2; National Trails System Act, § 8(d), 16 U.S.C.A. § 1247(d).

Cases that cite this headnote

[2] <u>Federal Civil Procedure</u>

- In general; injury or interest

The party who asserts federal jurisdiction has the burden of establishing the elements of standing; to meet this burden, the litigant must clearly and specifically set forth facts sufficient to satisfy those Article III standing requirements.

Cases that cite this headnote

[3] Federal Civil Procedure

- In general; injury or interest

Federal Civil Procedure

Causation; redressability

The elements of standing are: (1) the plaintiff has suffered an injury in fact, i.e., an invasion of a

judicially cognizable interest which is concrete and particularized and actual or imminent, not conjectural or hypothetical; (2) there must be a causal connection between the injury and the conduct complained of, i.e., the injury must be fairly traceable to the challenged action of the defendant, and not the result of the independent action of some third party not before the court; and (3) it be likely, as opposed to merely speculative, that the injury will be redressed by a favorable decision.

2 Cases that cite this headnote

[4] Federal Civil Procedure

In general; injury or interest

On a claim of a lack of standing, a plaintiff must show that he has sustained, or is immediately in danger of sustaining, some direct injury as the result of the challenged official conduct and the injury or threat of injury must be both real and immediate, not conjectural or hypothetical.

2 Cases that cite this headnote

[5] <u>Federal Civil Procedure</u>

In general; injury or interest

In order to have standing, a plaintiff's complaint must specifically allege that he or she has personally suffered an injury. Cases that cite this headnote

[6] <u>Railroads</u>

<u>Remedies of parties or persons</u> <u>interested</u>

Fact that other residents of county and municipality might have claimed injury based upon inability to use proposed trail did not mean that grievance by non-profit organizations and their members should have been barred on prudential grounds, in lawsuit against municipality claiming that ordinance's "practical alternative" public agency utility exception requirement, (PAUE) which county's efforts stymied to implement trail, was preempted by National Trails Systems Act (NTSA), since organizations and their members had alleged legally cognizable injury, which inherently required conclusion that plaintiffs' injuries were personal, not merely general. U.S.C.A. Const. Art. 6, cl. 2; National Trails System Act, § 8(d), <u>16 U.S.C.A. § 1247(d)</u>.

Cases that cite this headnote

[7] Federal Civil Procedure

<u>Rights of third parties or</u>
 <u>public</u>

The prohibition against generalized grievances prevents individuals from suing if their only injury is as a citizen.

Cases that cite this headnote

[8] <u>Federal Civil Procedure</u>

<u>Rights of third parties or</u>
 <u>public</u>

The existence of a generalized grievance is not determined simply by the number of people affected; rather, a generalized grievance is where the plaintiffs sue solely as citizens concerned with having the government follow the law.

Cases that cite this headnote

[9] <u>Federal Civil Procedure</u>

Governmental bodies and officers thereof

County was not "indispensable party" to litigation between non-profit organizations and municipality, and homeowners' association as intervenor, claiming ordinance's "practical that alternative" public agency utility exception (PAUE) requirement, which stymied county's efforts to implement trail, was preempted by National Trails Systems Act (NTSA), since ruling from court would have provided complete relief among those already parties to suit and defendants' concern related solely to avoidance of multiple litigation. U.S.C.A. Const. Art. 6, cl. 2; National Trails System Act, § 8(d), 16 U.S.C.A. § <u>1247(d);</u> Fed.Rules Civ.Proc.Rule <u>19(a), 28 U.S.C.A</u>.

1 Cases that cite this headnote

[10] Federal Civil Procedure

Mecessary Joinder

Under the rule governing the compulsory joinder of parties, a court must decide whether the absentee is a necessary party; if the court finds that the absentee is a necessary party, then it must consider whether the absentee can be joined, and if not, whether in equity and good conscience the action should be dismissed. <u>Fed.Rules Civ.Proc.Rule 19(a), 28</u> U.S.C.A.

Cases that cite this headnote

[11] Federal Civil Procedure

🦇 Nonjoinder in general

Under the rule governing the compulsory joinder of parties, the burden of proving that a case should be dismissed for failure to join a necessary party falls to the moving party. <u>Fed.Rules</u> <u>Civ.Proc.Rule 19(a), 28 U.S.C.A.</u>

Cases that cite this headnote

[12] Federal Civil Procedure

Mecessary Joinder

The "complete relief" clause of the rule governing the compulsory joinder of parties is to be interpreted narrowly; the concern is in rendering complete justice among those already joined, not in finding an absentee is necessary simply to avoid multiple litigation. <u>Fed.Rules Civ.Proc.Rule 19(a), 28</u> <u>U.S.C.A</u>.

Cases that cite this headnote

[13] Federal Civil Procedure

Governmental bodies and officers thereof

County. as property owner. project permit applicant, entity financially responsible for railbed pursuant to Notice of Interim Trail Use (NITU), and ultimate operator of trail, was not "necessary party," in lawsuit municipality against claiming ordinance's "practical that alternative" public agency utility exception (PAUE) requirement was preempted by National Trails Systems Act (NTSA), since interest in subject matter alone did not make county necessary party and county was aware of litigation and chose to entrust non-profit organization and its members to adequately litigate issue of federal preemption. U.S.C.A. Const. Art. 6, cl. 2; National Trails System Act, § 8(d), 16 U.S.C.A. § 1247(d); Fed.Rules Civ.Proc.Rule 19(a), 28 U.S.C.A.

Cases that cite this headnote

[14] Federal Civil Procedure

Governmental bodies and officers thereof

State court decision that rejected county's preemption claims did not subject plaintiff non-profit organizations and their members and defendant municipality and intervenor homeowner association to inconsistent obligations, in lawsuit under National Trails Systems Act (NTSA) claiming that ordinance's "practical alternative" public agency utility exception (PAUE) requirement was preempted, since state court held that county waived right to litigate preemption issue, plaintiffs were not parties to that action and were not bound by it, decision in instant litigation had broader import, and joining county in instant litigation would not have obviated risk of inconsistent obligations. U.S.C.A. Const. Art. 6, cl. 2; National Trails System Act, § 8(d), 16 U.S.C.A. § 1247(d); Fed.Rules Civ.Proc.Rule 19(a), 28 U.S.C.A.

Cases that cite this headnote

[15] <u>Municipal Corporations</u>

- Political Status and Relations

<u>Railroads</u>

Abandonment and Forfeiture of Land or Rights

National Trails System Act (NTSA) preempted ordinance's

"practical alternative" public agency utility exception (PAUE) requirement each and every time that requirement was used to prevent development of trail on railbanked right-of-way. <u>U.S.C.A.</u> <u>Const. Art. 6, cl. 2</u>; National Trails System Act, § 8(d), <u>16 U.S.C.A. §</u> <u>1247(d)</u>.

2 Cases that cite this headnote

[16] <u>Railroads</u>

<u>Remedies of parties or persons</u> <u>interested</u>

Exhaustion of administrative remedies was not required court conflict for hear to preemption under challenge Trails Systems National Act (NTSA) to ordinance's "practical alternative" public agency utility exception (PAUE) requirement. U.S.C.A. Const. Art. 6, cl. 2; National Trails System Act, \S 8(d), <u>16 U.S.C.A. § 1247(d)</u>.

Cases that cite this headnote

[17] <u>Federal Courts</u>

Pullman abstention

Only in exceptional cases may a court abstain from resolving claims that are within its jurisdiction; however, abstention is appropriate under <u>Pullman</u> when resolution of a state issue would terminate a controversy and allow constitutional adjudication to be avoided.

Cases that cite this headnote

[18] <u>Federal Courts</u>

Pullman abstention doctrine. which prevented federal court's resolution of federal constitutional question if case could be resolved on questions of state law. did not apply to lawsuit against municipality which claimed that ordinance's "practical alternative" public agency utility exception (PAUE) requirement was preempted by National Trails Systems Act (NTSA); case was not about how ordinance applied, it was about constitutionality of ordinance in light of Supremacy Clause. U.S.C.A. Const. Art. 6, cl. 2; National Trails System Act, § 8(d), 16 U.S.C.A. § 1247(d).

Cases that cite this headnote

[19] <u>Municipal Corporations</u>

- Political Status and Relations

The preemption doctrine is a corollary of the Supremacy Clause of the United States Constitution, and in general provides that any municipal law that is inconsistent with federal law is without effect. U.S.C.A. Const. Art. 6, cl. 2.

Cases that cite this headnote

[20] <u>Municipal Corporations</u>

- Political Status and Relations

<u>Railroads</u>

← <u>Abandonment and Forfeiture</u> of Land or Rights

Conflict between ordinance's "practical alternative" public agency utility exception (PAUE) requirement and National Trails Systems Act (NTSA) required preemption of ordinance to any railbanked railroad rightof-way, since federal regulation railroads of was pervasive and comprehensive, railbanked corridors remained part of national rail transportation system subject to jurisdiction of Surface Transportation Board (STB), STB entered order declaring that interim trail use could be implemented, and safety, land use, and zoning regulation on recreation trails could be applied only to extent that they did not frustrate development of trail on railbanked right of way. U.S.C.A. Const. Art. 6, cl. 2; National Trails System Act, § 8(d), <u>16 U.S.C.A. §</u> 1247(d).

4 Cases that cite this headnote

[21] <u>States</u>

<u>Conflicting or conforming laws</u> <u>or regulations</u>

Conflict preemption applies where a state law stands as an obstacle to the accomplishment and execution of the full purposes and objectives of Congress; it can exist even when Congress has chosen to include an express preemption clause in a statute. <u>U.S.C.A. Const. Art. 6, cl.</u> <u>2</u>.

1 Cases that cite this headnote

[22] <u>Railroads</u>

Abandonment and Forfeiture of Land or Rights

Under the National Trails Systems Act (NTSA), railbanked corridors remain part of the national rail transportation system subject to the jurisdiction of the Surface Transportation Board (STB).

Cases that cite this headnote

[23] <u>Federal Courts</u>

➡ Burford abstention

<u>Burford</u> abstention is appropriate where a case involves an unclear state law question of vital local concern, which must be addressed though a centralized unified state administrative system.

1 Cases that cite this headnote

[24] Federal Courts

Carriers and Public Utilities

<u>Burford</u> abstention, which prevented federal court involvement if case addressed unclear state law question of vital local concern that had to be addressed though centralized unified state administrative warranted. system. was not in lawsuit against municipality claiming that ordinance's "practical alternative" public agency utility exception (PAUE) requirement was preempted by National Trails Systems Act since case involved (NTSA), question of preemption under federal law, not question of state law. U.S.C.A. Const. Art. 6, cl. 2; National Trails System Act, \S 8(d), 16 U.S.C.A. § 1247(d).

1 Cases that cite this headnote

[25] <u>Federal Courts</u>

Younger abstention

Abstention under the principles of <u>Younger</u> is required upon demonstration of three factors: (1) there is an on-going state proceeding; (2) important state interests are implicated; and (3) the federal litigant is not barred from litigating federal constitutional issues in that proceeding.

Cases that cite this headnote

[26] Federal Courts

- Carriers and Public Utilities

<u>Younger</u> abstention, which prevents a federal court from interfering with an ongoing state proceeding that implicates important state interests, was

required, lawsuit not in municipality claiming against ordinance's that "practical alternative" public agency utility exception (PAUE) requirement was preempted by National Trails Systems Act (NTSA), since issue at stake concerned regulation of railroads. which included regulation of railbanked rightsof-way, and there was pervasive federal regulation in that field. U.S.C.A. Const. Art. 6, cl. 2; National Trails System Act, § 8(d), <u>16 U.S.C.A. § 1247(d)</u>.

Cases that cite this headnote

[27] Federal Courts

Younger abstention

When considering <u>Younger</u> abstention, which prevents a federal court from interfering with an ongoing state proceeding that implicates important state interests, a court must look to the importance of the generic proceedings to the state rather than inquiring into the substantiality of the state's interest in the outcome of the particular case.

Cases that cite this headnote

[28] <u>Federal Courts</u>

- Colorado River abstention

Factors relevant to a court's decision to abstain under <u>Colorado</u> <u>River</u> include: (1) whether the state court or the federal court has assumed jurisdiction over the res or property; (2) which forum is more convenient to the parties; (3) whether abstention would avoid piecemeal litigation; (4) which court obtained jurisdiction first; and (5) whether federal law or state law provides the basis for the decision on the merits.

Cases that cite this headnote

[29] <u>Federal Courts</u>

Colorado River abstention

Mere potential for conflict in the results of adjudications is not the kind of interference that merits federal court abstention under *Colorado River*.

Cases that cite this headnote

[30] Federal Courts

- Carriers and Public Utilities

Colorado River abstention, which permits a federal court to refrain from exercising its jurisdiction when the litigation would be duplicative of а concurrent foreign or state court proceeding, was not required, in lawsuit municipality against claiming that ordinance's "practical alternative" public agency utility exception (PAUE) requirement was preempted by National Trails Systems Act (NTSA), since there was no extensive involvement of state law in claims before parallel state and federal proceedings and there was no congressional policy to avoid piecemeal litigation in adjudicating issue. <u>U.S.C.A.</u> <u>Const. Art. 6, cl. 2</u>; National Trails System Act, § 8(d), <u>16 U.S.C.A. §</u> <u>1247(d)</u>.

Cases that cite this headnote

[31] <u>Railroads</u>

Abandonment and Forfeiture of Land or Rights

Fact that there was only one railbanked right-of-way in municipality did not convert facial challenge to ordinance's "practical alternative" public agency utility exception (PAUE) requirement into an "as applied" challenge under National Trails Systems Act (NTSA). <u>U.S.C.A. Const. Art. 6,</u> <u>cl. 2; National Trails System Act, §</u> 8(d), <u>16 U.S.C.A. § 1247(d)</u>.

1 Cases that cite this headnote

Attorneys and Law Firms

*1264 <u>Darwin P. Roberts</u>, <u>Matthew Cohen</u>, Heller Ehrman White & McAuliffe, *1265 <u>Peter R. Goldman</u>, Washington Forest Law Center, Seattle, WA, for Plaintiffs.

Bruce Laurence Disend, Kenyon Disend PLLC, Issaquah, WA, for Defendant.

Michael P. Witek, Helsell Fetterman LLP, <u>Peter J. Eglick</u>, Gordon Thomas Honeywell Malanca Peterson & Daheim, Seattle, WA, for Plaintiff and Intervenor–Defendant.

ORDER

COUGHENOUR, District Judge.

This matter has come before the Court on Plaintiffs' Motion for Summary Judgment (Dkt. No. 24), Intervenor–Defendant's Motion for Summary Judgment (Dkt. No. 39), and Defendant's Cross Motion for Summary Judgment (Dkt. No. 41). The Court has considered the papers submitted by the parties in support of and in opposition to the motions and determined that oral argument is not necessary. For the reasons set forth in this Order, Plaintiffs' Motion is hereby GRANTED, Intervenor– Defendant's Motion is hereby DENIED, and Defendant's Cross Motion is likewise DENIED.

I. BACKGROUND

This action concerns the development of a recreational trail along a seven-mile section of the former Burlington Northern Santa Fe railroad right-of-way that runs along the east shore of Lake Sammamish.¹ Plaintiffs, the non-profit organizations Friends of the East Lake Sammamish Trail ("Friends") and the Cascade Land Conservancy ("CLC"), and Robert and Bente Pasko, residents of the City of Sammamish and members of Friends, support development of the East Lake Sammamish Trail on the right-

of-way. Defendant City of Sammamish Intervenor-Defendant East Lake and Sammamish Community Association ("ELSCA"), an association of Sammamish residents, many of whom reside along the east shore of Lake Sammamish along the former railbed, (hereinafter collectively "Defendants") contest development of the trail. On September 11, 2003, Plaintiffs instant action, filed the challenging the constitutionality of the "practical alternative" prong of Interim Sammamish Development Code § 21A.24.070 and the identical Sammamish Municipal Code § $21A.50.070(2)(a)^2$ by arguing that it is preempted by the National Trails Systems Act, 16 U.S.C. § 1247(d).

II. FACTS

In the late 1880s the Seattle Lake Shore & Eastern Railroad built a rail line from Issaquah north along the east shore of Lake Sammamish to Woodinville. The line. known as the Issaquah spur, eventually became part of the Burlington Northern/ Santa Fe Railroad ("BNSF") system. In 1996, BNSF ceased operations on its tracks through the East Lake Sammamish corridor and a year later CLC acquired BNSF's interests in the railbed by quit *1266 claim deed. CLC commenced Surface Transportation Board ("STB") proceedings to railbank $\frac{3}{2}$ the right-of-way. The STB issued its Notice of Interim Trail Use ("NITU")^{$\frac{4}{2}$} in September 1998. The NITU Decision provides in relevant part that "[i]f an agreement for interim trail use/ railbanking is reached by the 180th day after service of this decision and notice, interim

trail use may be implemented." (Ex. 1 to Roberts Decl. in Supp. of Pls.' Mot. for Summ. J. ("Roberts Decl.").) CLC then quit claimed its interests in 10.9 miles of the railbanked railbed to King County on September 18, 1998. On December 15, 2000, the King County Council unanimously adopted an ordinance and appropriated funds for development of a soft surface trail on the railbanked East Lake Sammamish right-of-way.

King County then applied to the cities of Issaquah, Redmond, and Sammamish for land use permits to construct a gravel trail on the existing crushed rock surface of the rail corridor. On May 7, 1999, King County filed a grading permit application for its trail. Since parts of the proposed trail would pass through areas classified as "wetland" and "wetland buffer" under SMC ch. 21A.50, King County had to apply for a Public Agency Utility Exception ("PAUE") to proceed with the trail's development. The Sammamish PAUE ordinance does not permit destruction or alteration of sensitive areas for public agency and utility projects unless it is shown that there is no practical alternative with less impact to sensitive areas:

> The Department shall review the [PAUE] application based upon the following criteria: (a) there is no other practical alternative to the proposed development with less impact on the sensitive area; and (b) the proposal

minimizes the impact on sensitive areas.

SMC § 21A.50.070.

King County filed a PAUE application with the City of Sammamish on April 13, 2001. On April 12, 2002, the City of Sammamish Planning Director issued an initial City decision on the PAUE application, authorizing King County to pour a new gravel surface on the railbed, and requiring King County to offset and mitigate the loss of wetland buffer by preserving and enhancing other wetland areas within the railroad right-of-way. ELSCA appealed the City's decision, and King County and Mark Cross and Bente Pasko (both members of Friends) filed their own cross-appeals.

The City of Sammamish appointed a pro tem hearing examiner to conduct the appeal. On April 24, 2003, following discovery and a seven-day trial on the appeals, the hearing examiner issued his decision reversing the City's decision and denying the requested PAUE based on his findings and conclusions that practical alternatives existed $\frac{5}{2}$ with fewer impacts on protected environmentally sensitive areas than would *1267 occur with the County's proposed railbed-only trail alignment.

King County and ELSCA appealed the hearing examiner's decision to the Snohomish County Superior Court. On March 16, 2004, the court reversed certain elements of the PAUE decision and remanded the case to the City for further proceedings. It appears that the case is still pending before the City. Of note is the Superior Court's finding that King County was precluded from raising the issue of federal preemption because it had failed to raise the issue before the hearing examiner. Despite this finding the court went on to find that even if the issue could be raised, the argument would fail as there is no federal preemption.

The PAUE for which King County applied would authorize only construction of a soft surface trail on the East Lake Sammamish rail corridor. The County is currently planning for a permanent paved trail to replace the interim trail. Should the County apply to build the permanent trail on the railbanked right-of-way, all parties to this litigation agree that the permanent trail will require another PAUE from the City of Sammamish that satisfies the requirements of SMC § 21A.50.070. Thus, this issue is still ripe for review.

As of April 2004, the soft surface East Lake Sammamish Trail was completed and open to the public in Redmond, Issaquah and unincorporated King County. The middle seven miles through Sammamish, however, remained closed.

III. ANALYSIS

Currently before the Court is Plaintiffs' Motion for Summary Judgment, which argues that the federal railbanking statute, <u>16 U.S.C. § 1247(d)</u>, and the STB Order which authorized King County to develop an interim trail on the inactive railroad right-of-way, preempt the application of the "practical alternative"

prong of SMC § 21A.50.070(2)(a) to any railbanked railroad right-of-way. Defendant City of Sammamish filed a Cross Motion for Summary Judgment, countering that Plaintiffs lack standing to bring this claim. Intervenor-Defendant ELSCA also sets forth multiple grounds for summary judgment against Plaintiffs in its own Motion for Summary Judgment, including Plaintiffs' failure to join an indispensable party (King County), failure to state a claim upon which relief can be granted, and failure to exhaust administrative remedies. Alternatively, ELSCA proposes that the Pullman abstention doctrine dictates that this Court abstain from deciding the federal preemption issue set forth in Plaintiffs' Complaint. The Court will address Defendants' procedural and jurisdictional arguments first.⁶

A. Summary Judgment

Rule 56 of the Federal Rules of Civil Procedure governs summary judgment motions, and provides in relevant part, that "[t]he judgment sought shall be rendered forthwith if the pleadings, depositions, answers to interrogatories, and admissions on file, together with the affidavits, if any, show that there is no genuine issue of material fact and that the moving party is entitled to a judgment as a matter of law." Fed.R.Civ.P. 56(c). In determining whether an issue of fact exists, the court must view all evidence *1268 in the light most favorable to the non-moving party and draw all reasonable inferences in that party's favor. Anderson v. Liberty Lobby, Inc., 477 U.S. 242, 248-50, 106 S.Ct. 2505, 91 L.Ed.2d

202 (1986); *Bagdadi v. Nazar*, 84 F.3d 1194, 1197 (9th Cir.1996). A genuine issue of material fact exists where there is sufficient evidence for a reasonable fact-finder to find for the non-moving party. *Anderson*, 477 U.S. at 248, 106 S.Ct. 2505. The moving party bears the burden of showing that there is no evidence which supports an element essential to the non-movant's claim. *Celotex Corp. v. Catrett*, 477 U.S. 317, 322, 106 S.Ct. 2548, 91 L.Ed.2d 265 (1986). The parties all assert that there are no material facts at issue, thus this matter is particularly well suited for decision by summary judgment. The Court agrees.

B. Standing

[1] Defendants challenge Plaintiffs' standing to bring this action by characterizing their interest as a mere desire for speedier construction of a recreational trail, and by arguing that Plaintiffs cannot demonstrate that they have suffered an injury to a legally protected interest. Defendants further argue that prudential limitations bar Plaintiffs' suit.

[2] [3] A showing of standing is an essential predicate to federal jurisdiction. *Florida Audubon Soc'y v. Bentsen*, 94 F.3d 658, 663 (D.C.Cir.1996). The Plaintiffs in this case, as the parties asserting federal jurisdiction, have the burden of establishing the elements of standing. *Los Angeles County Bar Ass'n v. Eu*, 979 F.2d 697, 701 (9th Cir.1992). "To meet this burden, the litigant must clearly and specifically set forth facts sufficient to satisfy those Article III standing requirements." *Whitmore v. Arkansas*, 495 U.S. 149, 155–56, 110 S.Ct. 1717, 109

L.Ed.2d 135 (1990). Those requirements are as follows:

the (1)that plaintiff have suffered an "injury in fact"-- an invasion of a judicially cognizable which interest is (a) concrete and particularized (b) actual and or imminent, not conjectural or hypothetical; (2) that there be a causal connection between the injury and the conduct complained of—- the injury must be fairly traceable to the challenged action of the defendant. and not the result of the independent action of some third party not before the court; and (2) that it be likely, as opposed to merely speculative, that the injury will be redressed by a favorable decision.

Bennett v. Spear, 520 U.S. 154, 167, 117 <u>S.Ct. 1154, 137 L.Ed.2d 281 (1997)</u> (citing *Lujan v. Defenders of Wildlife*, 504 U.S. 555, 560–61, 112 S.Ct. 2130, 119 L.Ed.2d 351 (1992)). Since Defendants only challenge the existence of an "injury in fact" and the applicability of prudential limitations, the Court will only address these two aspects of standing.

1. Injury in Fact

Plaintiffs must show that they have [4] "sustained or [are] immediately in danger of sustaining some direct injury as the result of the challenged official conduct and the injury or threat of injury must be both real and immediate, not conjectural or hypothetical." City of Los Angeles v. Lyons, 461 U.S. 95, 101-102, 103 S.Ct. 1660, 75 L.Ed.2d 675 (1983). To support their argument that Plaintiffs have failed to assert a cognizable injury, Defendants rely on Sierra Club v. Morton, 405 U.S. 727, 92 S.Ct. 1361, 31 L.Ed.2d 636 (1972). In that case the Supreme Court found that the Sierra Club's asserted interest in "the ***1269** conservation and the sound maintenance of the national parks, game refuges, and forests of the country" was insufficient for standing purposes because there was no allegation any of the Sierra Club members ever used the area in question. The Supreme Court stated:

> The Sierra Club failed to allege that it or its members would be affected in any of their activities or pastimes by the...development. Nowhere in the pleadings or affidavits did the Club state that its members use Mineral King for any purpose, much less that they use it in a way that would be significantly affected by the proposed actions of respondents.

<u>Id. at 735, 92 S.Ct. 1361.</u> See also <u>Lujan</u> <u>v. National Wildlife Federation, 497 U.S.</u> <u>871, 883, 110 S.Ct. 3177, 111 L.Ed.2d</u> <u>695 (1990)</u> (finding that plaintiffs were

not entitled to standing unless they could demonstrate that they used specific federal lands that were being mined under the new federal regulations). The case at bar, however, cannot fail on these same grounds since Plaintiffs have alleged that they do use the area in question, and that their activities and pastimes have been affected by the proposed trail development plans. (See Pasko Decl. in Supp. of Pls.' Mot. for Summ. J. ¶ 2-4; Duvernoy Decl. in Supp. of Pls.' Mot. for Summ. J. ¶ 3-4.) Defendants' argument also ignores CLC's economic and property interests through its investment in the development of the trail, and its contractual interest in the right-ofway, should King County fail in its efforts to develop the trail. (See Duvernoy Decl. ¶ 3.) See, e.g., Tyler v. Cuomo, 236 F.3d 1124, 1132 (9th Cir.2000) (finding standing based on plaintiffs' property interests).

In contrast to Sierra Club, the Court [5] finds United States v. Students Challenging Regulatory Agency Procedures (SCRAP), 412 U.S. 669, 93 S.Ct. 2405, 37 L.Ed.2d 254 (1973), to be more on-point. In SCRAP the Supreme Court upheld the standing of a group of students who maintained that their enjoyment of the forests, streams, and mountains in the Washington D.C. areas would be lessened as a result of an increase in railroad freight costs that would then have a domino effect of discouraging the use of recycled goods due to higher shipping costs which would lead to more use of natural resources, including more mining and pollution in the immediate area. Id. at 688, 93 S.Ct. 2405. See also Friends of the Earth v. Laidlaw Envtl. Servs.,

Inc., 528 U.S. 167, 120 S.Ct. 693, 145 L.Ed.2d 610 (2000) (holding plaintiffs had standing to challenge environmental harm because they alleged that they used the affected areas for recreational purposes). The lesson from these cases is that a plaintiff's complaint must specifically allege that he or she has personally suffered an injury. Plaintiffs, by alleging personal injuries, demonstrate that they understand this lesson. (See, e.g., Compl. ¶ 2.1-2.3.) In sum, the Court finds that Plaintiffs have demonstrated "injury in fact" through an inability to use and enjoy the trail as a result of its stymied development allegedly due to the City of Sammamish's PAUE permitting requirements.

2. Prudential Limitations

Defendants also object that [8] [6] [7] Plaintiffs lack standing based on prudential limitations invoked to guard against generalized grievances. The prohibition against generalized grievances prevents individuals from suing if their only injury is as a citizen. Warth v. Seldin, 422 U.S. 490, 499, 95 S.Ct. 2197, 45 L.Ed.2d 343 (1975). The existence of a generalized *1270 grievance is not determined simply by the number of people affected. Desert Citizens Against Pollution v. Bisson, 231 F.3d <u>1172, 1177 n. 5 (9th Cir.2000)</u>. Rather, a generalized grievance is where the plaintiffs sue solely as citizens concerned with having the government follow the law. Northern Plains Res. Council v. Lujan, 874 F.2d 661, 668 (9th Cir.1989). As the Court has already found, however, Plaintiffs have alleged a legally cognizable injury, which inherently requires a conclusion that Plaintiffs' injuries

are personal, not merely general. The fact that other King County and Sammamish residents might also claim injury based on the inability to use the proposed trail does not mandate that the Court find Plaintiffs' grievance to be too general to support standing. To the contrary, the Court finds that Plaintiffs have alleged an "injury in fact" and that prudential limitations do not apply. As a matter of law Defendants' standing arguments must fail. Plaintiffs have the standing necessary to bring this suit.

C. Necessary and Indispensable Party

[9] Defendants further argue that King County, as the trail proponent and property owner, is a necessary party under $\underline{Fed.R.Civ.P.}$ 19(a), that King County cannot be joined because it lacks standing to sue, and that King County should be deemed "indispensable" under the four factor test in $\underline{Fed.R.Civ.P.}$ 19(b), forcing dismissal of this action.

Fed.R.Civ.P. 19 ("Rule 19") governs the compulsory joinder of parties needed for just adjudication. In general, "necessary" refers to those absentees who should be joined in the pending case; if joinder is infeasible, the present action can continue without a necessary party. 4 James W. Moore et al., *Moore's <u>Federal Practice and Procedure</u> § 19.02[2][c] (3d ed.1997). "Indispensable" refers to those absentees who must be joined in the pending case if it is to go on; if joinder is infeasible the present action must be dismissed. <i>Id.* In federal question cases, such as the case at bar,⁷ federal law governs whether any party is "necessary" or "indispensable." 7 Charles A. Wright, Arthur R. Miller & Mary Kay Kane, *Fed. Prac. and Proc.: Civil 3d* § 1603 at 30.

[10] [11] Analysis under Rule 19 is a two-step process. First the Court must decide whether King County, the absentee, is a "necessary party" under <u>Rule 19(a)</u>. If the Court finds that King County is a necessary party, then it must consider whether King County can be joined, and if not, whether "in equity and good conscience the action...should be dismissed." Washington v. Daley, 173 F.3d 1158, 1169 (9th Cir.1999). The burden of proving that a case should be dismissed for failure to join a necessary party falls to the moving party. Makah Indian Tribe v. Verity, 910 F.2d 555, 558 (9th Cir.1990).

1. Is absentee needed for just adjudication? An absent party is a necessary party if a court finds any of the following requisites have been met:

> (1) in the person's absence complete relief cannot be accorded among those already *1271 parties, or (2) the person claims an interest relating to the subject of the action and is so situated that the disposition of the action in the person's absence may (i) as a practical matter impair or impede the person's ability to protect that interest, or (ii) leave any of the persons

already parties subject to a substantial risk of incurring double, multiple, or otherwise inconsistent obligations by reason of his claimed interest.

Fed.R.Civ.P. 19(a).

[12] Defendants argue that complete relief cannot be accorded in the County's absence since King County would not be bound by a decision from this Court adverse to Plaintiffs. The purpose of the "complete relief" clause is to avoid duplicative litigation. See Northrop Corp. v. McDonnell Douglas Corp., 705 F.2d 1030, 1043 (9th Cir.), cert. denied, 464 U.S. 849, 104 S.Ct. 156, 78 L.Ed.2d 144 (1983). It is to be interpreted narrowly, which is to say that the concern is in rendering complete justice among those already joined, not in finding an absentee is necessary simply to avoid multiple litigation. Id. at 1046. The Court finds that a ruling from this Court would provide complete relief among those already parties to this suit. Defendants' concern that King County would not be bound by a decision in Defendants favor is both irrelevant given the Court's findings on the federal preemption issue, see discussion infra at 14-15, and relates solely to the avoidance of multiple litigation.

[13] Defendants further argue under <u>Rule 19(a)(2)(i)</u> that King County is a necessary party because it is the property owner, project permit applicant, the entity financially responsible for the railbed pursuant to the NITU, and will ultimately operate the trail. It is unquestionable that

King County has an interest in the case at bar. However, interest in the subject matter alone does not make one a necessary party. Given that King County is aware of this litigation and has chosen to entrust Plaintiffs to adequately litigate the issue of federal preemption (*see* Decl. of Ron Sims in Opp. to ELSCA's Mot. for Summ. J. ¶ 10), it would make little sense for the Court to find that King County's absence would impair its ability to protect its interest.

[14] Finally, Defendants express concern that the current parties could be subjected to inconsistent obligations in light of the state court decision rejecting the County's preemption claims. The Snohomish County Superior Court held that King County waived the right to litigate the preemption issue by failing to raise it before the hearing examiner. Plaintiffs were not parties to that action and are not bound by it. Therefore, a decision in this matter would simply moot that portion of the state court's order requiring application of the "practical alternative" requirement in SMC § 21A.50.070(2)(a) on remand. It does not subject Defendants to inconsistent obligations. See Delgado v. Plaza Las Americas, Inc., 139 F.3d 1, 3 (11th Cir.1998). Moreover, a ruling in Plaintiffs' favor by this Court does not limit the application of SMC § 21A.50.070(2)(a) to the East Lake Sammamish Trail alone-it limits its application to all railbanked rights-ofway approved for interim trail use by the STB. Finally, even if there were a risk of inconsistent obligations, which there is not, joining King County in this litigation would

not obviate that risk. King County is not a necessary party.

In light of this finding, the Court need not proceed to the second step of the *1272 <u>Rule 19</u> analysis. Defendants' "necessary and indispensable party" arguments fails as a matter of law.

D. Failure to state a claim

[15] Defendants argue that Plaintiffs' "purported facial challenge to a local ordinance based upon conflict preemption" does not state a claim upon which relief can be granted. Additionally, Defendants argue that Plaintiffs' failure to exhaust administrative remedies, which they avoid by characterizing this as a "facial challenge" instead of an "as applied" challenge, also bars Plaintiffs' complaint.

Plaintiffs have raised a conflict [16] preemption challenge essentially arguing that since the STB has designated the East Lake Sammamish right-of-way for development of a recreational trail, it is therefore beyond the power of the City of Sammamish to require King County to secure the right to develop a trail on the right-of-way, as opposed to near the rightof-way. The Court understands this to mean Plaintiffs are arguing that any application of the City's "practical alternatives" PAUE requirement goes above and beyond merely imposing safety, land use, or zoning regulations on a trail developed on railbanked land, and thus is per se preempted by the federal Rails to Trails Act. Cf. California Coastal Comm'n v. Granite Rock, 480 U.S. 572, 580, 107 S.Ct. 1419, 94 L.Ed.2d

577 (1987). This clearly states a claim upon which relief can be granted. There are no administrative remedies requiring exhaustion before the Court can hear Plaintiffs' conflict preemption challenge. As a matter of law, the Court cannot grant summary judgment on this issue.

E. Abstention

[17] [18] Defendants also argue that the *Pullman* abstention doctrine precludes this Court from reviewing Plaintiffs' claim. Only in exceptional cases may a court abstain from resolving claims that are within its jurisdiction. *United States v. Morros, 268* F.3d 695, 703 (9th Cir.2001). However, abstention is appropriate when resolution of a state issue would terminate a controversy and allow constitutional adjudication to be avoided. *Railroad Comm'n of Texas v. Pullman Co., 312 U.S. 496, 501, 61 S.Ct. 643, 85 L.Ed. 971 (1941).*

Defendants' argument that the Pullman abstention doctrine applies ignores clear Ninth Circuit precedent stating that in preemption cases Pullman abstention is inappropriate.^{$\underline{8}$} See Fireman's Fund Ins. Co. v. City of Lodi, 302 F.3d 928, 940 n. 12 (9th Cir.2002) (stating that preemption, as a federal question, is not considered a constitutional issue); Morros, 268 F.3d at 704 (same); Hotel Employees and Rest. Employees Int'l Union v. Nevada Gaming Com'n, 984 F.2d 1507, 1512 (9th Cir.1993) (same); Knudsen Corp. v. Nevada State Dairy Com'n, 676 F.2d 374, 377 -378 (9th Cir.1982) (same). Moreover, Defendants characterization of this case as a land

use case is not an accurate description of the preemption issue before this Court. The controversy has not been terminated following remand to the City of Sammamish by the Snohomish County Superior Court *1273 since this case is not about how the ordinance *applies*, it is about the *constitutionality* of the ordinance. Once a definitive ruling has been issued on whether the ordinance is preempted, then the City and the state courts are free to decide how it applies to the East Lake Sammamish Trail.

F. Preemption

[19] The preemption doctrine [20] [21] is a corollary of the Supremacy Clause $\frac{9}{2}$ of the United States Constitution, and in general provides that any municipal law that is inconsistent with federal law is without effect. Of the three types of preemption, explicit, field, and conflict preemption, this case only concerns the latter. Conflict preemption applies where a state law "stands as an obstacle to the accomplishment and execution of the full purposes and objectives of Congress." Young v. Coloma-Agaran, 340 F.3d 1053, 1056 (9th Cir.2003) (quoting Freightliner Corp. v. Myrick, 514 U.S. 280, 287, 115 S.Ct. 1483, 131 L.Ed.2d 385 (1995)). It can exist "even when Congress has chosen to include an express preemption clause in a statute." Nathan Kimmel, Inc. v. DowElanco, 275 F.3d 1199, 1204 (9th Cir.2002) (citing Freightliner, 514 U.S. at 287, 115 S.Ct. 1483). See also Geier v. American Honda Motor Co., 529 U.S. 861, 869, 120 S.Ct. 1913, 146 L.Ed.2d 914 (2000).

[22] It is without question that federal regulation of railroads is both pervasive and comprehensive. See, e.g., Chicago & N.W. Transp. Co. v. Kalo Brick & Tile Co., 450 U.S. 311, 318, 101 S.Ct. 1124, 67 L.Ed.2d 258 (1981)In amending the National Trails System Act Congress sought to effect two purposes: (1) to "preserve established railroad rights-of-way for future reactivation of rail service, to protect rail transportation corridors, and to encourage energy efficient transportation use," and (2) to "encourage the development of additional trails" and "assist recreation[al] users by providing opportunities for trail use on an interim basis." Preseault v. Interstate Commerce Comm'n, 494 U.S. 1, 17-18, 110 S.Ct. 914, 108 L.Ed.2d 1 (1990). The section of the Act at issue in this case, 16 U.S.C. § 1247(d), provides as follows:

> The Secretary of Transportation, the Chairman of the Surface Transportation Board, and Secretary the of the Interior, in administering the Railroad Revitalization Regulatory Reform and 1976. Act of shall State encourage and local agencies and private interests to establish appropriate trails using the provisions of such programs. Consistent with the purposes of that Act, and in furtherance of the national policy established preserve to railroad rights-of-way for

future reactivation of rail service, to protect rail transportation corridors. and to encourage energy efficient transportation the case use. in of interim use of anv established railroad rightsof-way...such interim use shall not be treated, for purposes of any law or rule of law, as an abandonment of the use of such rights-ofway for railroad purposes.

It is therefore clear that railbanked corridors remain part of the national rail transportation system subject to the jurisdiction *1274 of the STB. <u>Preseault,</u> 494 U.S. at 5–6 n. 3, 110 S.Ct. 914; <u>Good v. Skagit County, 17 P.3d 1216, 1219</u> (Wash.App.2001).

Moreover, Congress has determined every inactive railroad right of that appropriate for trail way is use. See Citizens Against Rails-To-Trails v. Surface Transp. Bd., 267 F.3d 1144, 1153 (D.C.Cir.2001); Idaho N. & Pacific R.R. Co., 1998 WL 146208, *8 (1998) (quoting IOWA S. R.R. CO. -EXEMPTION-ABANDONMENT IN <u>POTTAWATTAMIE, MILLS, FREMONT</u> AND PAGE COUNTIES, IA, 1989 WL 239065, 5 I.C.C.2d 496, 502–503 (1989)). While all parties agree that state and local governments have the right "to impose appropriate safety, land use, and zoning regulation on recreation trails," see IOWA SOUTHERN, 1989 WL 239065, 5 I.C.C.2d at 505, Plaintiffs argue that these regulations

apply only to the extent that they do not frustrate development of a trail on the railbanked right of way. $\frac{10}{10}$ This Court agrees. The purpose of the Rails to Trails Act is not to encourage the development of recreational trails near inactive railroad rights of way-it is to encourage the transition of these railbeds into recreational trails, and to preserve the right-of-way for possible future railroad reactivation.¹¹ In the case at bar, the STB has entered an order declaring that "interim trail use may be implemented" over the section of railbanked land at issue. (See Ex. 1 to Roberts Decl.) That the hearing examiner overturned the PAUE on the grounds that there are practical alternatives to location of the trail on the right-of-way demonstrates that this provision of the SMC "stands as a obstacle to the accomplishment and execution of the full purposes and objectives of Congress." As a result, the Court finds that 16 U.S.C. \S 1247(d) preempts the application of SMC § 21A.50.070(2)(a) to any railbanked railroad right-of-way. Summary judgment in Plaintiffs' favor is necessitated as a matter of law.

IV. CONCLUSION

In sum, the Court finds and rules as follows:

- Plaintiffs have standing to bring suit. Defendant City of Sammamish's Motion for Summary Judgment is DENIED.
- *1275 (2) King County is not a necessary party, Plaintiffs have stated a claim upon which relief can be granted, and application of the *Pullman* abstention

doctrine is inappropriate. Defendant– Intervenor ELSCA's Motion for Summary Judgment is DENIED.

- U.S. Const. (3) art. VI, cl. 2, 16 U.S.C. § 1247(d), and the 16, September 1998 decision of the Surface Transportation Board in The Burlington Northern and Santa Fe Railway Company—Abandonment Exemption—In King County, WA., STB Docket No. AB-6 (Sub. No. 380X) preempt the application to any railbanked railroad right-of-way of those portions of Sammamish Municipal Code § 21A.50.070 that require an applicant for a Public Agency Utility Exception to show that "there is no practical alternative to the proposed development with less impact on sensitive areas." Plaintiffs' Motion for Summary Judgment is GRANTED.
- (4) The Clerk is directed to enter judgment accordingly.

ORDER

This matter comes before the Court Intervenor-Defendant East Lake on Sammamish Community Association's Motion for Reconsideration (Dkt. No. 73). ELSCA challenges the Court's January 5, 2005 Order granting summary judgment in favor of Plaintiffs. Specifically, ELSCA argues that the Court committed manifest error in declining to abstain, or, alternatively, that the Court erred by applying the incorrect legal standard

to Plaintiffs' preemption challenge to the Sammamish Municipal Code § 21A.50.070. For the following reasons, ELSCA's Motion for Reconsideration is hereby DENIED.

ELSCA asserts that it was [23] [24] manifest error for the Court to limit its abstention analysis solely to the doctrine set forth in Railroad Commission of Texas v. Pullman Company, 312 U.S. 496, 61 S.Ct. 643, 85 L.Ed. 971 (1941).¹ Yet, even if the Court had considered the other myriad abstention doctrines, the result would have been the same. For example, had the Court considered <u>Burford v. Sun Oil Company</u>, 319 U.S. 315, 63 S.Ct. 1098, 87 L.Ed. 1424 (1943), it would have found abstention to be inappropriate in the case at bar. Burford abstention is appropriate where a case involves an unclear state law question of vital local concern, which must be addressed though a centralized unified state administrative system. Id. at 332, 63 S.Ct. 1098. It does not take a thorough recitation of the facts to realize that Burford is inapposite. It is simply enough to observe that, rather than involving a question of state law, the parties' dispute involved a question of preemption under federal law, thus it fails the first part of the Burford test. See New Orleans Pub. Serv., Inc. v. New Orleans, 491 U.S. 350, 362, 109 S.Ct. 2506, 105 L.Ed.2d 298 (1989) (finding that adjudication of plaintiff's federal preemption claim "would not disrupt the State's attempt to ensure uniformity in the treatment of an 'essentially local problem,' [citation omitted]."); U.S. v. Commonwealth *1276 of Kentucky, 252 F.3d 816, 827 (6th Cir.2001) (finding Burford abstention not warranted where case

involved a question of preemption under federal law, not a question of state law).

Younger v. Harris, 401 U.S. 37, 91 S.Ct. 746, 27 L.Ed.2d 669 (1971), and its progeny would have likewise been inappropriate. Abstention under the principles of Younger is required upon demonstration of three factors: (1) there is an on-going state proceeding; (2) important state interests are implicated; and (3) the federal litigant is not barred from litigating federal constitutional issues in that proceeding. Gilbertson v. Albright, 381 F.3d 965, 978 (9th Cir.2004). "Direct interference" with the state court proceeding is no longer required as a condition of Younger abstention. Id. Here the first factor is satisfied since there is no dispute that the state court action was on-going when Plaintiffs filed this federal action. However, despite ELSCA's attempt to characterize the underlying issue as one affecting a state's land use decisions (an important state interest), the Court must look to the "importance of the generic proceedings to the state" rather than inquiring "into the substantiality of the State's interest in the outcome of the particular case." NOPSI, 491 U.S. at 365, 109 S.Ct. 2506 (emphasis in original). Upon such inquiry it becomes clear that the true issue at stake concerns regulation of the railroads, which includes regulation of railbanked rights-of-way. Given the pervasive federal regulation in this field, $\frac{2}{2}$ this case clearly implicates important federal interests, rather than important state interests. Cf. NOPSI, 491 U.S. at 365, 109 S.Ct. 2506 (reiterating that regulation of

utilities is "one of the most important of the functions traditionally associated with the police power of the States"). Because [25] [26] [27] Moreover, abstention under Younger abstention principles do not mandate abstention when the dispute does not implicate "important state interests" as refined by NOPSI, the Court did not err in declining to abstain from reaching the merits of Plaintiffs' federal preemption claim.

> [28] [29] [30] Finally, even consideration of Colorado River Water Conservation District v. United States, 424 U.S. 800, 96 S.Ct. 1236, 47 L.Ed.2d 483 (1976), shows that abstention in this matter is not appropriate. Colorado River, and subsequent caselaw, emphasizes the discretionary nature of a federal court's decision to abstain from exercising validly conferred jurisdiction. See id. at 817, 96 S.Ct. 1236. Factors relevant to a court's decision to abstain include: (1) whether the state court or the federal court has assumed jurisdiction over the res or property; (2) which forum is more convenient to the parties; (3) whether abstention would avoid piecemeal litigation; (4) which court obtained jurisdiction first; and (5) whether federal law or state law provides the basis for the decision on the merits. See Moses H. Cone Mem'l Hosp. v. Mercury Constr. Corp., 460 U.S. 1, 15-16, 23, 103 S.Ct. 927, 74 L.Ed.2d 765 (1983). However, the "mere potential for conflict in the results of adjudications is not the kind of 'interference' that merits federal court abstention." Green v. City of Tucson, 255 F.3d 1086, 1097 (9th Cir.2001) (citing Colorado River, 424 U.S. at 816, 96 S.Ct. 1236) (internal quotations omitted). Important to the Supreme Court's holding

in *Colorado River* were its findings of the extensive involvement *1277 of state water rights in the claims before the parallel state and federal proceedings, and the existence of federal legislation reflecting a congressional policy to avoid piecemeal litigation in adjudicating water rights. <u>Colorado River</u>, 424 U.S. at 819–20, 96 S.Ct. 1236. Similar factors are notably absent from the case at bar. It would be inappropriate for the Court to rely on *Colorado River* as supporting abstention in this case.

[31] Alternatively, ELSCA argues that the Court "overlooked the significant difference between a 'facial' and an 'as applied' challenge to legislation," (Mot. for Recons. at 5), thus the Court's Order was in manifest error. ELSCA correctly points out that the standard applied to a "facial" constitutional challenge is different from the standard used in an "as applied" constitutional challenge. (ELSCA's Mot. for Summ. J. at 14–16.) However, in granting summary judgment in favor of Plaintiffs, the Court found that the National Trails System Act, <u>16 U.S.C. §</u> <u>1247(d)</u>, preempts the practical alternatives prong of the Sammamish Municipal Code § 21A.50.070 *each and every time* that requirement is used to prevent development of a trail on a railbanked right-of-way. In reaching this conclusion the Court appropriately focused on the standard applicable to a facial challenge. The fact that there may be only one railbanked right-ofway in the City of Sammamish does not convert Plaintiffs' facial challenge into an "as applied" challenge. The Court applied the correct legal standards in its preemption analysis.

In sum, the Court finds no error in its January 5, 2005 Order. For the aforementioned reasons, ELSCA's Motion for Reconsideration is DENIED.

All Citations

361 F.Supp.2d 1260

Footnotes

- <u>1</u> The right of way, which varies from 50 to 200 feet wide, traverses parts of Redmond, Sammamish and Issaquah. Approximately 7.2 miles of the corridor lie within the City of Sammamish.
- 2 The City of Sammamish recodified its ordinances on October 7, 2003. Former Interim Sammamish Development Code ("ISDC") § 21A.24.070 is now recodified, without change, at Sammamish Municipal Code ("SMC") § 21A.50.070. The Court will refer to the recodified Public Agency and Utility Exception Ordinance, SMC § 21A.50.070, in the Analysis and Conclusion sections of this Order.
- <u>3</u> "Railbanking" describes the process of preserving inactive railroad rights-of-way as recreational trails.
- A NITU authorizes potential interim use of a railbed for trail purposes subject to a trail manager's assuming financial responsibility for the property and subject to possible future reconstruction and reactivation of the right-of-way for rail service under <u>49 C.F.R. § 1152.29</u>.
- 5 The hearing examiner agreed with ELSCA that its plan (named the Rundle–Haro Plan), which detoured for various segments away from the wetland areas on the railbanked right-of-way, was a practical alternative with fewer impacts.
- 6 Although the City of Sammamish did not specifically join in ELSCA's Motion for Summary Judgment, both parties presumably desire the same outcome—an entry of summary judgment against Plaintiffs. Therefore, for ease of reference, the Court will refer to the various arguments as arising collectively from "Defendants" rather than identify which party set forth which argument.

- This matter does not, as Defendants suggest, arise out of King County's property interest in the railbanked right-of-way. Rather, the cause of action is federal preemption, and thus arises "under the Constitution, laws, or treaties of the United States." See <u>28 U.S.C. § 1331</u>.
- <u>8</u> Perhaps that is why Defendants have abandoned the argument in their Reply and argue instead that the Court should abstain under the *Colorado River* Doctrine. Defendants raise the specter of *Colorado River* abstention for the first time in their reply brief. As such, the matter is not appropriately before the Court, and Plaintiffs' Surreply Motion to Strike (Dkt. No. 53) is therefore GRANTED.
- <u>9</u> The Supremacy Clause provides: "[t]his Constitution and the laws of the United States which shall be made in pursuance thereof; in all treaties made, or which shall be made, under the authority of the United States, shall be the supreme law of the land." U.S. Const. art. VI, <u>cl. 2</u>.
- 10 Defendants attempt to discredit Plaintiffs preemption argument by pointing out several instances throughout the PAUE permitting process during which King County committed to complying with all state and local permitting requirements is unavailing. Implicit in these statements is a commitment to comply with all environmental regulations as they might be applied to the railbanked land. Indeed this is still a commitment Plaintiffs appear willing to make. (See Pls.' Mot. at 2:10–2:12, 16 n. 4.) By agreeing to comply with all permitting requirements as they relate to development of the trail on the railbanked land, Plaintiffs have not ceded their right to argue federal preemption of parts of these regulations that might require the County to locate the proposed trail elsewhere.
- 11 This decision squares with the reasoning of our sister court in Idaho, who addressed a strikingly similar set of facts. In Blendu v. Friends of the Weiser River Trail, Inc., Civ. No. 98–0311–S–BLW, 1999 WL 33944266 (D. Idaho June 10, 1999) (Ex. 10 to Roberts Decl.) opponents of a proposed trail sought to enjoin trail use of a railbanked right-of-way on grounds that recreational use of the corridor was inconsistent with a county zoning ordinance. The district court held, "[t]he STB has...clearly indicated its intention to cede back to states and local governments the right to impose zoning and safety regulations on the trails so long as those regulations do not interfere with (1) the railroad's right to convert the corridor back into a railway at some point in the future and (2) the trail managers's right and ability to maintain the right-of-way as a recreational trail in the interim" (emphasis added). Id. at 11.
- 1 This argument is based on the Ninth Circuit's reference in <u>Gilbertson v. Albright</u>, <u>381 F.3d 965 (9th Cir.2004)</u>, to the Supreme Court's observation that "the various types of abstention are not rigid pigeon-holes into which Federal Courts must try to fit cases [...]." <u>New Orleans Pub. Serv., Inc. v. New Orleans</u>, <u>491 U.S. 350, 359, 109 S.Ct. 2506, 105 L.Ed.2d</u> <u>298 (1989)</u> (internal citation omitted). (See Mot. for Recons. at 3.)
- 2 See, e.g., Chicago v. N.W. Transp. Co. v. Kalo Brick & Tile Co., 450 U.S. 311, 318, 101 S.Ct. 1124, 67 L.Ed.2d 258 (1981).

End of Document

© 2016 Thomson Reuters. No claim to original U.S. Government Works.

EXHIBIT 8

10.	9.	. [∞]	7.	б.		4.		2.	1.	
357530-0460	357530-0370	357530-0365	357530-0340	357530-0260	082406-9214	072406-9004	062406-9013	322506-9015	292506-9007	King County Parcel Number
Inglewood Parking Lot Parcel owned by King County Parks	King County-Parks	King County-Parks	King County-Parks	King County-Parks	King County-Parks	Owner on Record with King County Assessor				
EXH 26 - Bark-Jensen Deed 2002	EXH 2 - TLC to KC Deed 199809181252	EXH 2 - TLC to KC Deed 199809181252	EXH 2 - TLC to KC Deed 199809181252	EXH 2 - TLC to KC Deed 199809181252	EXH 2 - TLC to KC Deed 199809181252	Relevant Deed				
N/A	N/A	N/A	N/A	N/A	EXH 16 - Land Grant	EXH 17 – Tibbetts Deed EXH 18 – Fuller Deed EXH 19 – Fuller Deed	EXH 15 – Hilchkanum Deed EXH 16 – Land Grant	EXH 11 - Davis Deed EXH 12 – Yonderpump Deed EXH 13 – Sbedzuse Deed EXH 14 - Tahalthkut Deed	EXH 9 - Hutchinson Deed EXH 10 – Reeves Deed	Railroad Conveyance Deed
N/A	N/A	N/A	N/A	N/A			EXH 20 - Reinhardsen EXH 21- Rogalski EXH 22- Ivanhoff (Lunsford) EXH 23 - Pickering EXH 23 - Buck			Easements

472 under my hand and official wat this 20th day of July A 7 1889 9 W Yancy Siled for Record at request of CC Calkins July 24 def gat 22 my part 19. By all himidy 353,52 J MP. R. R. Co Durd. J. Paul Hulchinson John L. Ayer and & Eugene Chapin Pacific Division Contract No 4153 Northern Pacific Railroad Company Led No & 1090 This in deuture made the fourth day of April in the year of new lord me Housand sight hundred and eighty nine by and between the Northern Pacific Rastried. Company a corporation or caled by and existing under an Act of the long res of the Amiled States of America sulilled " du all granting ands to aid in the con. Struction of a Railroad and Selegraph line from Lake Superior to Tuget Sound en the Pacific Coast by the North orn Route" ap proved July 2. 1164 purty of the first part the Contral Torust Company of New York a corporation existing under the laces of the State of New York Trustee under a contain inductive of Mortgage or deed of trust made by the said party of the first part and bearing date the ford day of January & I one thousand eight hundred and eighty one party of the se and part and Paul Hutchinson John & Ager and C Eugene Chapin of the City of Seattle in the County of King and Servicery of Warlington parties of the third part Whereas the said party of the first part under and by wirthe of the said tel of Congress became and is the grantee of certain lands siduale in the Sere lory of Warking low and did in cente and deliver to the sand party of the second port a mortgage inder alia of the said lands in trast for the purposes therein mentioned and bearing date the first day of January & Done thousand eight header and eighty one and duly filed and recorded in the Office of the Secretary of the Interior in the City of Washington And schereas It is provided and cornerts in said mortgage among other things that the said party of the first part dall at all times be at liberty to contract for the sale of any purced or parcels of said land at such porce or prices as to it shall seem reasonable not below the appraisal thereof approved by the said party of the second part and that up on de point of the proceeds of such sale or sales with the said party of the second part whither the same he inverse bounds coupons or other securities it shall by deidor

de de executed by it or its authorized allorney or allorney or clease the land so sold and pard for from the lien or aled thereby and Whereas the said party of the first part has contracted to sell and convey to the said parties of the hird part the parcels of the said lands which are hereinafter described free from the encumbrance of the said mortgage for the price hour mafter specified being not less than the appraisal thereof approved by the sard party of the second part and the said Trustee has become a party hereto for the purpose of selening the ad land hereby conveyed from the sard encumbrance so that the sard parties of the third part their heirs and assigns shall I se and hold the same fre from any lien eriding by mason of said mortgage Now this indeuture witness the that the said parties of the first and second parts by motive of the said powers -- in said mort gage upressed and of all others their powers and estates in the premises and for and in consideration of the sum of One thousand live hundred thirteen and " no (\$ 1213 100) dollars unto the said party of the first part and by it unto the said party of the second part well and truly pard aband before the sealing & deliving of these presents the receipt of which is hereby acknowledged have granted burgained and sold aliened released conveyed and confirmed and by these pres. ents do grant bargain and sell alsen release convey and confirm unto the said parties of the third part their heirs and assigns the following described hasts or parcels of land situale and being in the County of King in the Tenritory of Waiting low that is to say The Lots Mumbered Three (3) and four (4) and Southeast quarter of Section No twenty more (29) in Socons lip No Sweety five (25) North of Mange of 413 (6) East of the Willamette Mardian containing according to the United Hate government survey One hundred eighly sis and to (186 10) acres more or les to gether with all and singular the here ditaineeds and approvilenances there unto belonging or in any will apportaining and all the estate right little interest. property claim and domand whats sever of the said parties of the first and the and pants and of each of them respectively in law squity or othersonse of in and to the same and every part thereof Johave and to held the said granted and courses lands and premises with the appointenances unto the said parties of the thord part their heirs and assigns forever free and clear of the lien and encumile rance of the sain Industive of flort gage and of all the brusts therein or thereby declared or mater and free and clean of all other liens charges and encumbrances deept lars and assessments if any levied or assessed since the Touring first dag of March 19 m And the said party of the first part for stall fand its encousers dow by the cormand and agree to and with the said parties of the third part their hard assigns that it shall and will warrand and defend the litle to the said granted por

isca unto the sand parties of the third part their herrs and assigns forence against the lawful claims of all persons whom so cover except for lances or assessments as afor said and as to which if any the said parties of the third part hereby assume topy the same In Watness where of the said parties of the first and second parts have caused these prevents to be sealed with their respective corporate seals the day and you Northern Pacific Salroad Company first above wori Hew Ecorporates by Janues Williams Vie Provident Must Seo H Carl Assistant Jurdary Peris al Ircist Company of Aus york chanter (deal } by & Francis Hyde 2" mere President Mut CHP Babcock Lieretary Sealed and delivered in the presence of I R Hidden Frank & Earch State of New York . (18 Best remembered that on this third day of May City and County of New York & AD one Housand eight hundred and eighty mine before me personally appeared fances B. Williams with schow and personally acquainted and whe is renown to me to be the Rice President of the Northern Practice Railroad Company the corporation that is described in and that executed the forgoing instrument as the party of the first part therito and who being by me duly devorw said that he knows the corporate seal of said Company that the seal offered to the foregoing instrument as such is said corporate seat that the same seas affered to the foregoing initariment by authority of the Board of Directors of said longang and that he signed the said instrument by like authority And the said fame by Millians at the sume time acknowledged the foregoing instrument to be the act of deed of the said Morth en Pacific Railroad Company and that said Company coccule the same fruly and volundarily for the uses and purposes therein expressed in Abilities s where of I have herewite set my hand and affixed my official seal at a my office in the City of New York the day and year laid aforward 2 R. Anda Commissioner of deeds in dew York for Curitory of Maring ton is Beit remembered that on this leath day of May State of New York City and County of New York). Done thousand engle hundred and erghly nine befor nee porsonally appeared & Francis Hyde with whom Same personally acquainted and solo is renovor to me to be the second Wise Presidend of the Partral Societ Company of New York the surporation that is described in and that exceeded the foregoing on strumcut as the party of the second part thereto and whe being by me duly swarm " that he revous the corporate seat of said Company that the seal affired to the forgoing

instrument as such is said corporate seat that the same was affired to the foregoing instrument by authority of the Board of Directors of ourd Company and that he signed the said instrument by like authority and the said & Francis Hyde at the same time acknowled ged the foregoing instrument to be the act and deed, of the said the Partral. Toust Company of New York and that said Company executed the same freely and vet undanily for the uses and purposes therein expressed in this incis where of there have hereinto sel my hand and affixed my official seal at my office in the City of Mue for the day and year last aforward Elommero. 3 & R. Midder Commissiona of deeds in New York for Secritory of Warking tow Siled for record at request of JP. Hetchinson July 25.6 3 1889 at 12 mino part 10 Aul MR Jornet County Miditor g Clarkindy Septity 35363 West Coast Smip Company Mananty deed John Cherry This in deuture made the 25th day of July 1839 between the West Coast improvement Company a corporation duly incorporated organized and existing under and by virtue of the laws of Warking tow Servitory the party of the first part and John Cherry the party of the second part Milnesseth that the said party of the first party for and in consideration of Soo hundred dollars to it paid by the said party of the second. part does here hereby grant bargain sell and coursey to said party of the second part and to his heirs and assigns forever the following described tracks or parcels of reales tale lying and being in the County of Thing Severtory of Marking towand particulto ly bounded and described as follows to with All of Not beauty inght (35) of Block. Sweety four (111. in Gilman Parts Sogethin with all and singular the terman hardistaments and approved in ances there will bebonging or in any will apportain ing bud also all the estate org It till and interest at law and in equity therew or there to Jo have and to hold the said promises to the said party of the second part and to his hours and assigns forwar and the said party of the first part does revenant with the said party of the second part and his legal representatives forcer that the said premises are free from all incumbrances and that said party of the first part will and its successors and assigns shall warrant and defend the same to the sand party of the second part his here and any que fore con agained the law fullation and demands of all persons whats over In Witnessschurcof the said party of the first pand has caused these presents de besult

J.D. Reeves et ux. to

Quit Claim Deed

Northern Pacific Railway Company }

This Indenture made this third day of June in the year of our Lord one Thousand nine hundred and four, Between J.D. Reeves and Elizabeth Jane Reeves, his wife, the parties of the first part and the Northern Pacific Railway Company, a corporation, the party of the second part, Witnesseth: That the said parties of the first part for and in consideration of the sum of One hundred and Fifty dollars of the United States to them in hand paid by the said party of the second part, the receipt whereof is hereby acknowledged do by these presents, remise, release, and forever quit claim unto the said party of the second part and to its assigns all right, title and interest and estate of said first parties in and to all that certain lot, piece or parcel of land, situate lying and being in the County of King, State of Washington, and particularly bounded and described as follows, to wit:

The interest of said grantors in and to a tract of Land lying within lines drawn parallel with with [sic] the center of the main Line track and fifty feet from said center of the Seattle, Lake Shore & Eastern Railway, now the Northern Pacific Railway, through the Townsite of Inglewood, King County, State of Washington, and running from Ash Street to Willow Streets and through the following Blocks in said Townsite; Blocks One, Two, Three, Four, Five, Six, Seven, Eight, Nine, Twelve, Thirteen and fourteen according to the plat of said Town of Inglewood as recorded in Volume three, of Plat Books, page 169 records of King County, Washington; the intention being to convey herein a right of way fifty feet on each side of said track through any lots or blocks conveyed to the Grantor J.D. Reeves by grant of date, November 13, 1903, from King County, Washington, said lots being as follows, Lots 1 to 20 inclusive in Block 1, Lots 1 to 10 inclusive, 12, 13, and 16 to 22 inclusive in Block 2; Lots 1, 2, 8, and 11 to 22 inclusive in Block 3; Lots 1 to 22 inclusive, being all of block 4; Lots 1 to 22 inclusive in Block 5; Lots 1 to 8 inclusive & 20 to 27 inclusive, in Block 6; Lots 1 to 68 inclusive being all of Block 9; and all of Lots 1 to 41 inclusive, being all of Block 14,

Together will all and singular the tenements, hereditaments and appurtenances thereunto, belonging, or in anywise appertaining, and the reversions, remainder and remainers, rents, issues and profits thereof.

To have and to hold all and singular the said premises together with the appurtenances, unto said party of the second part and to its heirs and assigns forever. In witness whereof, The said parties of the first part have hereunto set hands and seals the day and year first above written.

Signed, Sealed and Delivered,

in the presence of

H.S. Frye	}	J.D. Reeves	[Seal]
Clay Allen	}	Elizabeth Jane Reeves	[Seal]
State of Washington County of King	} } ss		

I Herman S. Frye, a Notary Public in and for the State of Washington residing at Seattle in the above named County and State, duly commissioned and sworn and qualified, do hereby certify that on this Third day of June, A.D. 1904, before me personally appeared J.D. Reeves and Elizabeth Jane Reeves, his wife, to me known to be the individuals described in, and who executed the within instrument, and acknowledged to me that they signed and sealed the same as their free and voluntary act and deed for the uses and purposes therein mentioned.

And the said Elizabeth Jane Reeves, wife of said J.D. Reeves upon an examination by me


separate and apart from her said husband, when the contents of said instrument were by me fully made known unto her, and she was by me fully apprised of her rights and the effect of signing the within instrument did freely and voluntarily, separate and apart from her said husband, acknowledge the same, acknowledging that she did voluntarily, of her own free will and without the fear of or coercion from her husband, execute the same as her free and voluntary act and deed for the uses and purposes therein mentioned. Given under my hand and official seal this third day of June A.D. 1904.

{H.S.F.Herman S. Frye{Notarial Seal }Notary Public in and for the State of Washington,{Com. Exp.residing at Seattle, in said County.{Dec. 4-7}

Filed for record at request of Jay Sedgwick, July 29, 1904 at 45 min. past 9 A.M.

Geo B. Lamping County Auditor

part & Million County liver for A STATISTICS IN CONTRACTOR 4. 9 Ruser utur 305/11 10 and the second Quit Elaim ! ... Voia Nuviatre? And Fair Land Montes can opposite d'One Thousann Lo we we we we we we have Kuren Constantly Vacin Fred Lay Stratan 9-a corporation, The 12 7 Mil Decond par for and in consideration of the sum of the contraderation of the sum of and have de flips No class of the Uneud & Tates to Them haid by Earld party of the second me.T. receipt almost chireby acknowleaged, as Calendary Contract of the second parts of the and the first of t when and the tratent ndeligning without stime drawn parallel with -of still reasonalment and and with card center of the cattle , aske if hore show way, now then other Pacific. Rucium, the meile of ontelewood fing County, 2 Ta anotrenand recording from ask Street in the Streetward through the following Biver site Blocke Oner Live, Three, Free, Free, Sur Eight Nine Tweton Thirtein and Fourtee accord The plat of scald Town of Inglewood as second Volume Three, of Plat Booke, page 169, success County Washington, the inter an being neices a sight of the fifty fut on ener 24673 40



Case 1:03-cv-00785-MBH Document 109-8 Filed 05/17/11 Page 7 of 7

STATISTICS IN CONTRACTOR 1 M. Pleite Rep. D. Harrison san fored allow operated in the ment were be all fully made know patto cher ly apprised of his ne The second secon the effect The thein Fart Martaid farty of the first to -Weterceed) en consubtration of the seens of Cars. Devery star fill money of the lineted is the 24675

000040

George Davis et ux. to

Right of Way Deed

S. L. S. and E. R.'Y Co.

In Consideration of the benefits and advantages to accrue to us from the location, construction and operation of the Seattle, Lake Shore and Eastern Railway in the County of King in Washington Territory we do hereby donate, grant and convey unto said Seattle, Lake Shore and Eastern Railway Company a right of way one hundred (100) feet in width through our lands in said County, described as follows, to wit:

George Davis (Lot 1 and N.W.1/4 of the N.E. 1/4 Section 32, T. 25 N. R. 6 E.)

Such right of way strip to be fifty (50) feet in width on each side of the center line of the railway track as located across our said lands by the Engineer of said Railway Company, which location is described as follows, to wit:

Beginning at a point 1320 feet south and 300 feet west from 1/4 section corner on north boundary of Section 32 T. 25 N. R. 6 E. and running thence with a 4° curve to the left for 75 feet, thence North 4° 36' W. 1265 feet to a point 110 feet west from 1/4 section corner on north boundary of said Sect. 32.

And the said Seattle, Lake Shore and Eastern Railway Company shall have the right to go upon the land adjacent to said line for a distance of two hundred (200) feet on each side thereof and cut down all trees dangerous to the operation of the said road.

To Have and to Hold the said premises with the appurtenances unto the said party of the second part, and to its successors and assigns forever.

In Witness whereof the parties of the first part have hereunto set their hands and seals this 6th day of May, A.D. 1887.

Signed Sealed and delivered in Presence of

B. J. Tallman	}	George [his mark] Davis.	[Seal]
G.M. Haller	}	Elizabeth [her mark] Davis.	[Seal]

Territory of Washington } County of King } ss

I Hereby certify that on this 6th day of May A.D. 1887 before me a Notary Public in and for Washington Territory personally came George Davis and Elizabeth Davis, his wife, to me known to be the individuals described in and who executed the within instrument and acknowledged that they signed and sealed the same as their free and voluntary act and deed for the uses and purposes therein mentioned.

And the said Elizabeth Davis wife of said George Davis upon an examination by me separate and apart from her said husband when the contents of said instrument were by me fully made known unto her and she was by me fully apprised of her rights and the effect of signing the within instrument did freely and voluntarily separate and apart from her said husband sign and acknowledge the same and acknowledging that she did voluntarily of her own free will and without the fear of or coercion from her husband execute the same.

Witness my hand and official seal the day and year in this certificate first above written.

B.J. Tallman {seal}

Notary Public in and for Washington Territory

Filed for record at the request of Burke & Haller May 9th A.D. 1887 at 12 mins. past 1 PM.

Lyman Wood County Auditor

and Amation of the reader Late Ime and corten Railway in the county of Doing in Marhington Ferritory we so hereby donate In consideredies of the murity Europe source (Sor 1 and N m 14 of the re Railway Company a right of way one hundred (190) fedand advantages to accure to us from the breaking construction Mede furne 14 pretion corners on most thindary of Sustin Right of nay seed Suction 32 + 25 2. 6. 8.) S. S. S. and G. R. 3 co George Davis is up follows to with 134 55

26008

Sur miterus when my the parties of the first have have humb At the left for 15 feet on the route the adam of Section It the left for 15 feet theme route 10 36' Mr. 1265 feet to a points 110 fur while form 14 pretion corner on worth boundary " Deal ~ To have and to luca the faid primine with the appenand the pride Leather Laker Show and Cantern Railway hide thereof and ear own all the samprous to the operation of " Jan" -trunces what the eard party of the preside part and to its Contained that have the right to go when the land agreent to Elizabelle In Fairs Gerrage Kin Favris Gingues Geared and delivered The sources in pursues of the paral road of para Lick 32 26009

ł

200 who executed the within within with and submerceded that " " une entity that on this it day of the will and withink the pair of a currene frind hur human them have baid turband when the controls of build instrument lieved and furled the pure so their fer and whenter view by me fully made know with her and she was by me bern and adamated my trut phe air vernitarily of hur our his with a new horner to the the the invirtance deverties in and Jupuatione apout turn we said involving time and achumbered the act and duct for the was and purphy a three muteres fully apprired of his right and the appear of signing the Territy purmuly error error same rul turnet same Burn where an economication to me pupulate above aparts at 1819 When me a second Buttie in and for Wardington within with with did fully and roundaring 1 territory of Washington Her.

down and adamned with the ple dis verifatily of her own qui day of Money in the riser of an Erond one Thousand eight hundred and Eight perus But Butwen Grouge Mr Noarros and Eren 5 rearros in wife of Latter Wing bounty still for record at the maput of Burk & Hours of a & 1882 this & mountered Maran this. day and year in this withede fintator with mardine the territory elecute the parme · Nuch 10 months auditer Lyman wood By solution -Nerveuty Beed George my Houvers & wife Holm. Ho We Eraun 158 26011 Ň

000019

Jim Yonderpump et ux. to

Right of Way Deed

S. L. S. and E. R.'Y Co.

In Consideration of the benefits and advantages to accrue to us from the location, construction and operation of the Seattle, Lake Shore and Eastern Railway in the County of King, in Washington Territory we do hereby donate, grant and convey unto said Seattle, Lake Shore and Eastern Railway Company a right of way one hundred (100) feet in width through our lands in said County, described as follows, to wit: Jim Yonderpump (Lot 2 and S.W.)/4 of N.E. 1/4 Section 32. T. 25 N. R. 6 E.) Such right of way strip to be fifty (50) feet in width on each side of the center line of the railway track as located across our said lands by the Engineer of said Railway Company, which location is described as follows, to wit: Beginning at a point 3760 feet west from 1/4 section corner on east boundary of Section 32, township 25 N. R. 6 E. and running thence N 36° 36' E. 850 feet thence with a 4° curve to the left for 730 feet to north boundary of lot 2, said Section 32, which point is 1320 feet south and 300 feet west from 1/4 section corner on north boundary of Section 32, said line beginning in lot 2 of said Section 32. And the said Seattle, Lake Shore and Eastern Railway Company shall have the right to go upon the land adjacent to said line for a distance of two hundred (200) feet on each side thereof and cut down all trees dangerous to the operation of said road. To Have and to Hold the said premises, with the appurtenances, unto the said party of the second part, and to its successors and assigns forever. In Witness whereof, the parties of the first part have hereunto set their hands and seals this 6th day of May, A.D. 1887.

Signed Sealed and delivered in Presence of

B. J. Tallman	}	Jim [his mark] Yonderpump.	[Seal]
G.M. Haller	}	Alice [her mark] Yonderpump.	[Seal]
Territory of Washington	}		
County of King	} ss		

I Hereby certify that on this 6th day of May A.D. 1887 before me a Notary Public in and for Washington Territory personally came Jim Yonderpump and Alice Yonderpump, his wife, to me known to be the individuals described in and who executed the within instrument, and acknowledged that they signed and sealed the same as their free and voluntary act and deed for the uses and purposes therein mentioned.

And the said Alice Yonderpump wife of said Jim Yonderpump upon an examination by me separate and apart from her said husband when the contents of said instrument were by me fully made known unto her, and she was by me fully apprised of her rights, and the effect of signing the within instrument, did freely and voluntarily separate and apart from her said husband sign and acknowledge the same and acknowledging that she did voluntarily, of her own free will and without the fear of or coercion from her husband, execute the same.

Witness my hand and official seal, the day and year in this certificate first above written.

{Notarial	}	B.J. Tallman
{seal	3	Notary Public in and for Washington Territory

Filed for record at the request of Burke and Haller May 9th A.D. 1887 at ten 10 minutes past 1 PM.

Lyman Wood County Auditor

1 X I By rue, Separate and apart from her said bushand, when the contints of Said another meants more by some firstly and to know weath here, and the some by and fully of privat of her eight and the effect of signing the atthic instrument. diet friety and & deveturily separate and sport from her soid Greet and Sign and acknowledge the second and a down tartying that the dist soluntarily, of sec own for will and without the four of or coursing from her husband, execute the Same. Wateress muy beand and official Seal, this day and your in this certificate first above waither. Big, Jakanan (Netwin 1) Carland E. Notray Static is and for Washington The sistery . Filed for second at the request of Burks and Spaller May 9 th t. D. 1947 at 8 minutes part 1 P.M. Lynian wood presenting the dillor fin Goudespring stars. 8453 Right of thing Dord. S. L. S. and G. Ry for In formsicheration of the formfils and advantages tracen to as from the location, construction and operation of the South Seats Shore and Santon Railway, in the Soundly of him, in Wishington for itery, wester landy. Sectionate, grant and convey ante Laid South Sin to Store and Gastin Rading Varisfarry & a ight of way our tranched was feel in width through our lande in Sand Goundy, Accorded as follows, toward fin Souderpring Chet and S. W. Sof N. E. & Dection 82 4.25 N.K. 4 En Seach sight fevry dis of to de fifty to se fullie willthe on each side of the wester dine of the Kailway track as to cated acres our said lands by the prograces of said Brilery Company, which tecaline is described as follows, to wit Beginning at a point stor fort west from to Section conversion on east foundary of dection \$2, troublif 25, N.R. 9%, and Arounding thence 136" 36 18. 150 feet thence with a 48 custe to the Sift for 13 of cet in servite downdary of lut 2. Sand Lection 32, which print is 139. Si fort double and Bor feat soist from to dection conner on south toundary. of Section 32, Said line beginning in lits of said Section 82. Sund the said Seattle, Stake Shore and Eastine Railway Company Shall Sore the right to To upon the land adjutent to Said time for a distance of the hundred (200) fut as each Lide thereof and out down all taud daugtions to the openition 1 to be to she with primines, with the apportant 000027

26795

÷

÷

ź.

antine. A LAND THE THE STATE DUNNER THE STATE AND THE ÷. Service States and the second s <u>_____</u> -ALL ALL AND ALL 1.1.1.1.1.1.1.1 WHY WHEN and the second AND DESCRIPTION OF THE OWNER OF T a dine 1.85.716 L'I SURCES TRYING COMMENCE · (11 m Sector Content and Prov STUDIES (2 STUDIE LINE FOR FILL FOR STUDIES THE SHARE STAT AT AKER ARE AND A STANT SERVICE 1.261 ATTERAL DE LA THE FUEL AND -----ILITER COMPANY AND A COMPANY CRUTER REPERT 1 A HICKNELLER TENSATIS STATES and an other states

- 22. 1.218/18

tire.

Contract of the Number

CP LILLIS 1. C. S. L. S. J.

STATISTICS MERICIPALITY

Case 1:03-cv-00785-MBH Document 109-6 Filed 05/17/11 Page 5 of 6

Case 1:03-cv-00785-MBH Document 109-6 Filed 05/17/11 Page 6 of 6

TATE OF THE PARTY UT -7 0 3

Bill Sbedzuse et ux to

Right of Way Deed

S. L. S. and E. R.'Y Co.

In Consideration of the benefits and advantages to accrue to us from the location, construction and operation of the Seattle, Lake Shore and Eastern Railway in the County of King, in Washington Territory, we do hereby donate, grant and convey unto said Seattle Lake Shore and Eastern Railway Company a right of way one hundred (100) feet in width through our lands in said County described as follows, to wit:

Lot 3 and N.E. 1/4 of S.W. 1/4 Section 32 T. 25 N., R. 6 E.

Such right of way strip to be fifty (50) feet in width on each side of the center line of the railway track as located across our said lands by the Engineer of said Railway Company, which location is described as follows, to wit:

Beginning at a point 3760 feet West from 1/4 section corner on East boundary of Section 32, T. 25 N. R. 6 E. and running thence S. 36° 36' W. 1710 feet to South boundary of lot 3 of said Section 32 said township, said range, which point is 1320 feet north and 350 feet East from S.W. corner of said Section 32, said line is in lot 3 and NE. 1/4 of SW 1/4 of said Section 32.

And the said Seattle Lake Shore and Eastern Railway Company shall have the right to go upon the land adjacent to said line for a distance of two hundred (200) feet on each side thereof and cut down all trees dangerous to the operation of said road.

To have and to hold the said premises with the appurtenances unto the said party of the second part and to its successors and assigns forever.

In Witness Whereof the parties of the first part have hereunto set their hands and seals this 6^{th} day of May A.D. 1887.

Signed Sealed and delivered in presence of

B.J. Tallman	}	Bill [his mark] Sbedzuse.	[Seal]
G.M. Haller	}	Lucinda [her mark] Sbedzuse.	[Seal]
Territory of Washington County of King	} } ss		

I Hereby certify that on this 6th day of May A.D. 1887 before me a Notary Public in and for Washington Territory personally came Bill Sbedzuse and Lucinda Sbedzuse, his wife, to me known to be the individuals described in and who executed the within instrument and acknowledged that they signed and sealed the same as their free and voluntary act and deed for the uses and purposes therein mentioned.

And the said Lucinda Sbedzuse wife of said Bill Sbedzuse upon an examination by me separate and apart from her said husband when the contents of said instrument were by me fully made known unto her and she was by me fully apprised of her rights and the effect of signing the within instrument did freely and voluntarily separate and apart from her said husband sign and acknowledge the same and acknowledging that she did voluntarily of her own free will and without the fear of or coercion from her husband execute the same.

Witness my hand and official seal the day and year in this certificate first above written.

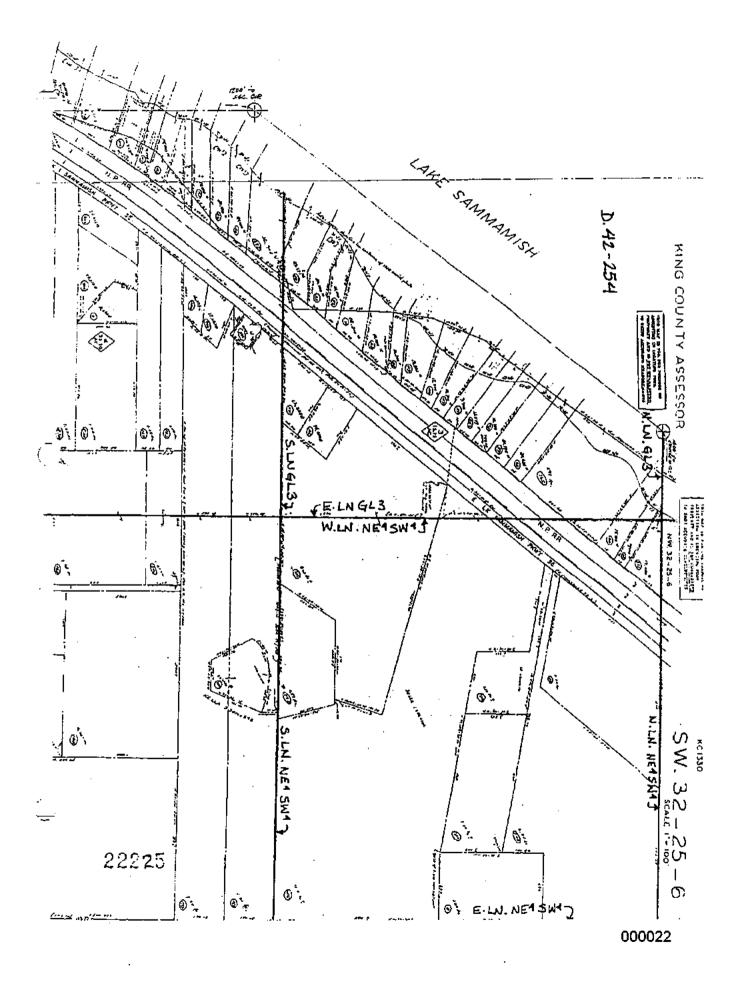
B.J. Tailman {seal}

Notary Public in and for Washington Territory

Filed for record at the request of Burke & Haller May 9th A.D. 1887 at 9 min past 1 PM.

Lyman Wood County Auditor

z



and about lunin his - Dard husberrade prone and askerradedar. Ho Vane and aspennededaying that you dide velouvered in orm - ไรวม-เหรี่ไม่ ละครรามแห้ง-เปล ไห้มี ประกาศ คร Amband - mercules that banne I

. Moritis me fande wee site ente hat the day wee

A second conception and almost contraction of the second conception of J- 7 Am frier Pills

Var. 40 114274

Separan Ward-bount and and and a solution of the least solution of the least of th

and Another of the Salah Units and Eastern Containing in the Constrainty of Name in Institute Salah Units and Eastern Containing in pour contractions and the Salah Units Salah Units and Salah Units and Salah Units Salah Units and Salah Units and Salah Units Salah Units Salah Units Salah Units and Salah Units and Salah Units Salah Units Salah Units Salah Units and Salah Units and Salah Units Salah Units Salah Units Salah Units and Salah Units and Salah Units Salah Units Salah Units Salah Units and Salah Units and Salah Units Salah Units Indide Units and Salah Units and Internet Constants disputitions and Alasta Indide Units of the Salah Units and Internet Constants disputitions and Alasta Indide Units of the Salah Units and Internet Salah Units Indide Units and Salah Units and Internet Salah Units Internet Salah Units and Salah Units and Internet Salah Units Salah Units and Salah Units and Internet Salah Units Internet Salah Units and Internet Salah Units and Internet Salah Units Internet Salah Units and Internet Salah Units and Internet Salah Units Internet Salah Units and Internet Salah Units and Internet Salah Units Internet Salah Units and Internet S

1. Decolories and an average pour stands sound to little Manager of Barb 1 - Consider and which water a decision as follows the Beginning at a print 32.60 Jul Merer 4

Lowing conversion laire townshare of Lection 320 + 25 de res 6 & and muring trimer \$ 36" 36" 36" millio gut-le Je G B Je Winder Structure of the state of

Vol. 42 Pg. 254

000023

Case 1:03-cv-00785-MBH Document 109-5 Filed 05/17/11 Page 6 of 6

Intruces of the martened (200) time in each time thing - rede out among alli tus damanes to the duration of ward, words The lower second by Robert When Lange & American Specific Hit on hand

antique deuxes. Sin Artitune Internet the partient of the partie to be and the second

......

human interna and verse this internal in the second of the that then Wanted and Walles the Vanie on this fur and the and and deere the the wes and fingues there hintomas.

Bill Gradyne upon and gammation by me perinder and apart for bur raide Burtonie roling the contents of barde mitorerando more by more fully marces kumon auto the and the was by mis fully appressed of his rights and the and the Distant Willowing I that a will be pepinete and aparts form his paide hulping chimmenting the power and a change water that Entry of the own free will mid the free from of our . Witness my hand and prive wate the door and was we

Min antiqueene fine article warten Korny Ruthing un anderen Mart

10 Non Currie and In Charles and In Charles and the Contract of the Contract o 1922 at 1 min part 1 ers 1 tood

Louis Tahalthkut et ux. to

Right of Way Deed

S. L. S. and E. RY. Co.

In Consideration of the benefits and advantages to accrue to us from the location, construction and operation of the Seattle, Lake Shore and Eastern Railway in the County of King in Washington Territory we do hereby donate, grant and convey unto said Seattle, Lake Shore and Eastern Railway Company a right of way one hundred (100) feet in width through our lands in said County, described as follows, to wit: Louis Tahalthkut- (Lot 4 and S.E.1/4 of S.W. 1/4 Sec. 32. T. 25 N. R. 6 E.) Such right of way strip to be fifty (50) feet in width on each side of the center line of the railway track as located across our said lands by the Engineer of said Railway Company, which location is described as follows, to wit: Beginning at a point 410 feet west from S.W. corner of Sec. 32, T. 25 N. R. 6 E. and running thence on a 1° curve to the right for 1300 feet, thence N. 36° 36' E 215 feet to point on north boundary of Lot 4 said Sec. 32, 1320 feet north and 350 feet east from S.W. corner of said Section 32. And the said Seattle, Lake Shore and Eastern Railway Company shall have the right to go upon the land adjacent to said line for a distance of two hundred (200) feet on each side thereof and cut down all trees dangerous to the operation of said road. To Have and to Hold the said premises, with the appurtenances, unto the said party of the second part, and to its successors and assigns forever. In Witness Whereof the parties of the first part have hereunto set their hands and seals this 6th day of May, A.D. 1887. Signed Sealed and delivered in Presence of

B. J. Tallman	}	Louis [his mark] Tahalthkut.	[Seal]
	}		10 11
G. M. Haller	}	Mary [her mark] Tahalthkut.	[Seal]

Territory of Washington } County of King } SS

I Hereby certify that on this 6th day of May A.D. 1887 before me a Notary Public in and for Washington Territory personally came Louis Tahalthkut and Mary Tahalthkut, his wife, to me known to be the individuals described in and who executed the within instrument, and acknowledged that they signed and sealed the same as their free and voluntary act and deed for the uses and purposes therein mentioned.

And the said Mary Tahalthkut wife of said Louis Tahalthkut upon an examination by me separate and apart from her said husband when the contents of said instrument were by me fully made known unto her, and she was by me fully apprised of her rights and the effect of signing the within instrument did freely and voluntarily, separate and apart from her said husband, sign and acknowledge the same, and acknowledging that she did voluntarily, of her own free will and without the fear of or coercion from her husband, execute the same.

Witness my hand and official seal the day and year in this certificate first above written.

{Notarial	}	B.J. Tallman
(Seal)	Notary Public in and for Washington Territory	

Filed for record at the request of Burke & Haller May 9th A.D. 1887 at 8 minutes past 1 PM.

Lyman Wood County Auditor

36' & 215 feet to point on worth boundary of Cott said sec 32, 1320 track as to eated acors our said lands by the Congress of said Rail feet north and 355 feet east from S. M. corner of said dection 32, In Amidenation of the benefits and odeantoges to accoun to clonate, grant and consignents said Firth Gak, Chor and Gastine Rail. way toinhawy a sight of way our luendred (100) feet in with through our (4+ + and 8. 8. 4 of d' 4: 4 de = 32, 4, 25 N. R. 6 6.) One and night of way stay To be fifier (30) feet in wath on each se de of this center line of the valuar way formpass, which to certion is described as follows, to with Beginia According there in a l'curre to the right for 1300 feet, there N. 360 A sed the Said Is attle, Look Ohors and Castern Railway Company us from the Arcetion and operation of the Prettle Garts and Partin. at a point & is feet west from d. W. corner of dec 32, 4, 25 - N, R, 4 & and Railway, an the County of Surry in Rechington Jeresting we do here by lands we said tourity, described as follows, to with forces Ichalth but Right of May, Duel. fair gabalthat et us Lun K H. . Is a < 0, 2, 0 & 6 6. R'& Vor. しまど

26068

Ichal the het wife of said Goues Jahal the hat upon an examination the within sustanness, and asknowledged that this squed we shall bross the sight to go upon the band adpacent to said live for Mhear of the parties of the first part base here were set their Gands and personally came Gonis Iahal thent and mary Salallabut, wie wife to net known to be the issoli or der described no and who executed a distance of two hundred (200) feeton each side theory and art Now all true dangerous to the operation of daid ward, " Hour and to Hold I aled the dame as their face and bole with act and dud for the Country of Hing 121 I dans by bestily that on this of day of hay t. D. Seuls this 4 the day of May, A D. 1887 Origand Centred and delivered the said parmises, with the approximances, unto the said party of the becored past, and to its ducensors and assigns forever, In Witness 1887 before me a Notary Tublic see and for Mashington Survitory. uses and purposes therein mentioned, And the Said Mary Deel Moury in and Schaltheit, Generatory of Washington D. J. Sallman. an Besence of

s. S to us from the location or struction and operation of the Peutle State Char and In Consideration of this here fits and advantages to accou orver face will and without the fear of or corrector from her husband, secul the Sume, Wateress muy band and officiel deal, this duy and year in this certificate ded freely and both withinky, defas att and about from hindaid hurdand sign and acknowledge the server, oud a chnowledging that the did beliniturily, of the fully appoined of his orghin and the effect of signing the within instances the instrument wish by sur fully assuds known wate berg and dhe was by me by me, deparate and apart from herdaid burband, when the contexts of said "It is for severed and the request of source court frances have for his is at Notary Riblic in and for Reshington Jessitory. Lynam word County truchiton Right of Way Deed. IS, f. Jallinan C. L. S. and G. R'y Cur Gen Gonderfunde et un. S minutes part 1 P.M. first above waithen Wotewind deal. 13453

26070

000006

EXHIBIT 15

Bill Hilchkanum & Mary Hilchkanum to

Right of Way Deed

ł

}

S. L. S. and E. R.'Y Co.

In Consideration of the benefits and advantages to accrue to us from the location construction and operation of the Seattle, Lake Shore and Eastern Railway in the County of King in Washington territory we do hereby donate grant and convey unto said Seattle Lake Shore and Eastern Railway Company a right of way one hundred (100) feet in width through our lands in said County described as follows to wit: Lots one (1) two (2) and three (3) in section six (6) township 24 North of Range six (6) East.

Such right of way strip to be fifty (50) feet in width on each side of the center line of the railway track as located across our said lands by the Engineer of said Railway Company which location is described as follows to wit:

Commencing at a point 410 feet West from North East corner of Section six (6) township 24 N, R. 6 East and running thence on a one (1) degree curve to the left for 753 3/10 feet thence South 16 degrees and 34 min. West 774 2/10 feet thence with a 3 degree curve to the right for 700 feet thence with an 8 degree curve to the right for 260 4/10 feet thence South 58 degrees and 24 minutes West 259 6/10 feet thence with an 8° curve to the left for 564 4/10 feet thence South 13° 15' W 341 4/10 feet thence with a 6° curve to the right for 383 3/10 feet thence S 36° 15 W 150 feet to South boundary of lot 3 of said Sec. 6 which point is 1320 feet North and 2170 feet west from SE corner of said Sec. 6.

And the said Seattle Lake Shore and Eastern Railway Company shall have the right to go upon the land adjacent to said line for a distance of two hundred (200) feet on each side thereof and cut down all trees dangerous to the operation of said road. Ball Salt Schemer 1

in the second second

المحمور من من يتركون على عالمات المعادي بالتينية المراجع بالمحمول التركو المحمولة التي المعتقات وأن المراجع المحمور بها مراجع أن أنه الأليان الأليان الأليان المحمول التي العالم عالي المحمولة التي المعتقات ال وما المولية عن المحمولية المحمولية المحمولية المحمولية المحل على التي العالم المحل المحلة المحمولية المحمولية ا الما المعالم معلومات التين المحمولية المحمولية المحمولية المحل على التي المحل التي المحلولة المعتقات المحلولية ا الما المعالم معلومات التين المحلولية المحمولية المحمولية المحل التي المحلولية المحلولة المحلولة المحلولية الم الما المعالم التين المحلولية المحلولية المحلولية المحلولية المحلولية المحلولية المحلولية المحلولة المحلولة المحلولية المحلولة المحلولة المحلولية المحلولة المحلولة المحلولية المحلولة المحلولية المحلولية ال المحلولية ال

and a stand of the second and the estimate programme for the former of the second and the second and the second second

na da serie de la constante de Reconstante de la constante de l

To have and to hold the said premises with the appurtenances unto the said party of the second part and to its successors and assigns forever.

In witness whereof the parties of the first part have hereunto set their hands and seals this 9th day of May A.D. 1887.

Signed Sealed and delivered in the presence of

B.J. Tallman	}	Bill [his mark] Hilchkanum.	[Seal]
D.T. Denny	}	Mary [her mark] Hilchkanum.	[Seal]
Territory of Washington County of King	} } SS		

I hereby certify that on this 9th day of May A.D. 1887 before me a Notary Public in and for Washington Territory personally came Bill Hilchkanum and Mary Hilchkanum to me known to be the individuals described in and who executed the within instrument and acknowledged that they signed and sealed the same as their free and voluntary act and deed for the uses and purposes therein mentioned.

And the said Mary Hilchkanum, wife of said Bill Hilchkanum, upon an examination by me separate and apart from her said husband when the contents of said instrument were by me fully made known unto her and she was by me fully apprised of her rights and the effect of signing the within instrument did freely and voluntarily separate and apart from her said husband sign and acknowledge the same acknowledging that she did voluntarily of her own free will and without the fear of or coercion from her husband execute the same.

Witness my hand and official seal the day and year in this certificate first above written.

B.J. Tallman {seal} Notary Public in and for Washington Territory

:

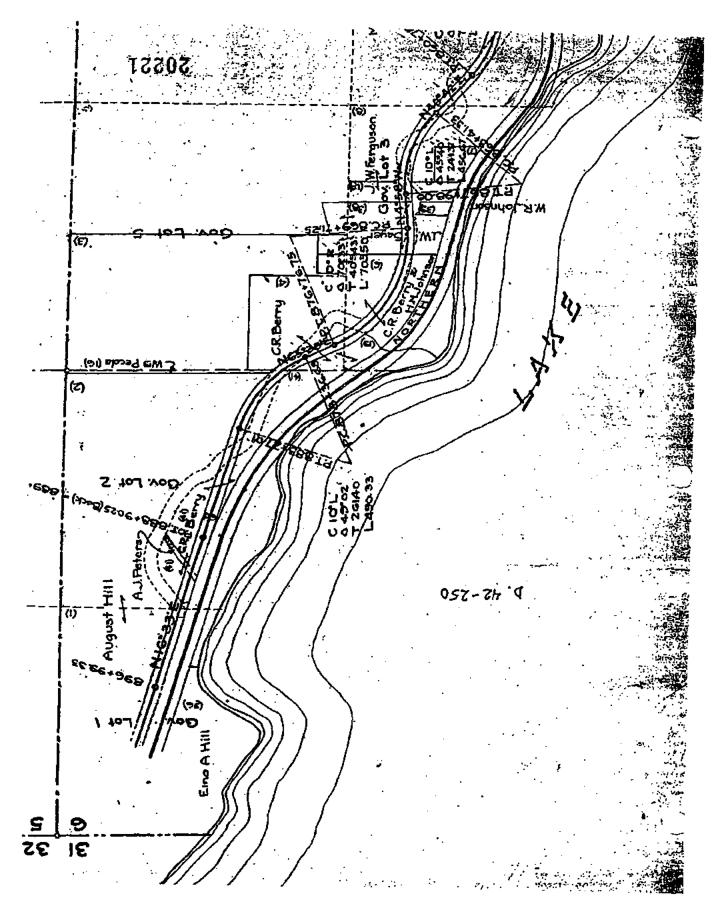
Filed for record at the request of Burk and Haller, May 9th A.D. 1887 at 6 mins. past 1 PM.

Lyman Wood County Auditor

1

12

· .



Case 1:03-cv-00785-MBH Document 109-3 Filed 05/17/11 Page 5 of 8

Case 1:03-cv-00785-MBH Document 109-3 Filed 05/17/11 Page 6 of 8

The prime of Taleman ____ Yours induson. int it souling) territory of markington } 22 - Joins _ I fundy certify that on this 6th day of Man and for Manington in and for Washington Territory personally came Hours anderson to me kinnon to be the discribed in and the executed the portion instrument Ettat he projude: and realed the pinner as Prise frie and wohntang ask and deed for the uses and purpresentation muitored Matures my hand and official peak the day and with above mittin cutificate first above written -By Callman - Dials -Kotan Putris in and for Wartington Tomos wind all the request of Burk and Soaller. Away 9th 0. 5 1882 The Sume hast of B W Lyman Wood brinky anditor 3449_ BUL Voildekannen and vye.) . { Bight of Way Deed The LE ST ---- S - S - mar - & - R & co -... In Consideration of the tempts and advantages to accrue to us from the bration construction and direction of the Suttle Sake pure and Eastern Row way within mult of theme in Walkington territory we do hereby donest the Renteman contraining a right of way our bundled (100) fut in with Sots - One (1) - the (2) and three (3) in picture pip (6) Jouriship 24 Touth of Rouce Six (6) East _ Bude of the centre line of the martway trade or beatter around our said lands by the Eugeneur of ward row way bourgany which breation is ducintia as follows to writ. 20222 And the second second Vol. 42 Pg. 250

Case 1:03-cv-00785-MBH Document 109-3 Filed 05/17/11 Page 7 of 8

commencing at a faut two fet wast from toste lawcomes of wation fige (6) township 24 is it is issue and muning there on a one (1) degree came 15 the left for 7533 feet there is notion to degree and 34 minutes Weiter 774 = get time write a dauger curve to the rough you in fut then write an taige enves to the right for 260. to fut theme South 58 degues and 24 min weit 259 1 fut trunce with an 8 curve to the life in. 564 1 juli time bruth 13" 15' m. 341 7 Jul theme with a b'anne I the right for 383 for ful thenew & 36° 15 m . 150 lut to pout form of lat_3. of pride the b. which first is 1320 feet tout _ and Sizo ; while from the bonner of Danie See 6 Wide the finds Destlie Bake Three and Eastern Railway contrange phalls have the right to go where the sand adjacent to bands line your distance of two tundered (200) get on earth sale threef and cut down all thes imagerous to the operation of band -- 13 (2 k لمحجب to have and to be when the cane promises with the appearing unto the face party of the fermed part and to its anserson, and arrisens. form En mitmilie unes the parties of the first parts have herements set them hands and since this " the dray of those a & 1882 بمسولدك الباديدة مصطمك فصليتهم Bill & Hildelikan un perceise of Ry Jallman Mary y Hickbam 55 sunny territing of Marlinson bounding steiner I hereby certify that on this ?" day of May a S. 1282 . Lifere me a dotany - Cublics. m. and for Workington Territory personally came ... Bill Heldhamme and Many. Bilch to me known . The the Sudwidenale described a the the within withmuch and adamared ged. that they projucto and piacede the pane as them gue and - volu and and deed for the une and furposes think - And the parde. Money Heldeliterinerin pricipan some ejan ation by me pyperate and apart from low former fourt in when the contractor of parts untrunking some figure filling that 20223

000012

Case 1:03-cv-00785-MBH Document 109-3 Filed 05/17/11 Page 8 of 8

552 40 know that het ourd plusions by me fully apprend of her might string diaming the writin instrument and give and there roluntancy superate and apart from her boud hus hand figu and ackimmiteday the fame astrumbedaying that the dist when a from his bustoinde execute the pame Witness now house and peal the day and year withis entryieale first store written. rely of his own for well and without the fear of a concion for the function of the request of Burk & Walle Moon 9th a 1882 - torsary Rublic in and you Martington toritory W V WILL HOW - 1 - CM Ayman Wood ---- bountz anditor 134:50 - Hyril Pearson + min Bight of Way Devi 1 5 . S. S. S. attie & R. Y. Co. "In Consideration of the Hundla and advantages to accruce to us from the location constru time and operation of the seattle Sake Thre and Eastern Rule the the Dowing of King in warhington - Jerritery we as herily donate grant an L. convey_ mits_ pard - Lester Bake Mineraud Barton Railway Company In _our lands in pard funte auculide as follows to wit 1) South ment quarter of North West quarter 1) Section Scale (2) Township - twenty fix (-26) - toute of 1) Marine (5) Early - twenty fix (-26) - toute of 1) Marine (5) Early - twenty fix (-26) - toute of 1) Marine (5) Early - twenty of the fits (5) Sugle right of way strip to be fifty (50) ion of the entre time of the railing the --in paid lands by the enqueer of band minutude bration is discribed as follow that ... Concurrency at a fromt 630 feet and Iroth from granter Automiseralie of west trinday of Section Graph (8) township turing fix 1(20) - 1 outer of Rouse fine (5) East ting also water 172 - 33of 3 22- 5 Ry live and muning theme with a 20224

1000

000013

(\$Å)/-

EXHIBIT 16

44

The United States of America To all to whom these Presents shall come, Greeting:

Certificate } No. 15260 } **Whereas** William H. Cowie of King County, Washington

has deposited in the General Land Office of the United States, a Certificate of the Register of the Land Office at Seattle Washington, whereby it appears that full payment has been made by the said William H. Cowie according to the provisions of the Act of Congress of the 24th of April, 1820, entitled "An act making further provision for the sale of the Public Lands" and the acts supplemental thereto, for the Lot numbered four and the South East quarter of the South East quarter of Section six in Township twenty four North of Range six East of Willamette Meridian in Washington containing sixty three acres

according to the Official Plat of the Survey of the said Lands, returned to the General Land Office by the Surveyor General, which said Tract has been purchased by the said William H. Cowie.

Now know ye, That the United States of America, in consideration of the premises, and in conformity with the several Acts of Congress in such case made and provided, have given and granted, and by these presents do give and grant unto the said William H. Cowie and to his heirs, the said Tract above described; To have and to hold the same, together with all the rights, privileges, immunities, and appurtenances, of whatsoever nature, thereunto belonging, unto the said William H. Cowie and to his heirs and assigns forever; subject to any vested and accrued water rights for mining, agricultural, manufacturing, or other purposes, and rights to ditches and reservoirs used in connection with such water rights, as may be recognized and acknowledged by the local customs, laws, and decisions of courts, and also subject to the right of the proprietor of a vein or lode to extract and remove his ore therefrom, should the same be found to penetrate or intersect the premises hereby granted, as provided by law.

In testimony whereof, I, Benjamin Harrison

President of the United States of America, have caused these letters to be made Patent, and the seal of the General Land Office to be hereunto affixed. Given under my hand, at the City of Washington, the eleventh day of January, in the year of our Lord one thousand eight hundred and ninety two, and of the Independence of the United States the one hundred and sixteenth

> By the President: Benjamin Harrison By E. Macfarland, Asst. Secretary D.P. Roberts, Recorder of the General Land Office

146503	United States	}	Patent
	То	}	
Northern Pacific Railroad Company		}	

The United States of America. To all to whom these presents shall come, Greeting: Whereas, by the act of congress approved July 2, 1864 entitled "An act granting lands to aid in the construction of a Railroad and telegraph line from Lake Superior to Puget's Sound on the Pacific Coast by the Northern Route and the joint resolution of May 31, 1870 there was granted to the Northern Pacific Railroad Company its successors and assigns for the purpose of aiding with the construction of said railroad and telegraph line to the Pacific Coast and branch every alternate section of public land not mineral, designated by odd numbers to the amount of twenty alternate sections per mile on each side of said railroad line as said Company may adopt through the territories of the United States and ten alternate sections of land per mile on each side of said railroad whenever it passes through any state and whenever on the line thereof the United States have full title not reserved sold granted or otherwise appropriated and free from prescription or other claims or rights at the time the line of said railroad is definitely fixed and aplat thereof filed in the office of the Commission of the General Land Office and whereas official statements from the Secretary of the Interior have been filed in the General Land Office showing that the Commissioners appointed by the President under the provisions of the fourth section of the first named act have reported to him that the said Northern Pacific Railroad and Telegraph line and branch, excepting that portion between Wallula Washington, and Portland Oregon, declared forfeited by the act of September 29, 1890 have been constructed and fully completed and equiped in the manner prescribed by the act relative thereto, and the same accepted by the President. And whereas certain tracts have been listed under the acts aforesaid by the duly authorized agent of said Northern Pacific Railroad Company as shown by his original lists approved by the local officers and on file in this office. And whereas the said tracts of land lie coterminous to the constructed line of road and are particularly described as follows, to wit North of base line and West of Willamette Meridian State of Washington, ...

[legal descriptions follow for the these township-ranges: 20-1, 21-1, 17-2, 19-2, 20-2, 21-2, 22-2, 15-3, 19-3, 20-3, 21-3, 22-3, 13-4, 19-4, 20-4, 21-4, 22-4, 19-5, 20-5, 21-5, 19-6, 20-6, 21-6, 17-1, 18-1, 19-1, 20-1, 21-1, 16-2, 17-2, 18-2, 19-2, 20-2, 21-2, 16-3, 17-3, 18-3, 19-3, 21-3, 17-4, 18-4, 19-4, 20-4, 21-4, 22-4, 23-4, 19-5, 20-5, 21-5, 22-5, 23-5, 24-5, 25-5, 26-5, 16-6, 17-6, 18-6, 19-6, 20-6, 21-6, 22-6, 23-6. 24-6 begins on page 48.]

...Township Twenty four Range Six all of Section three containing six hundred and two acres and Thirty six hundredth of an acre, all of section five containing six hundred and two acres and sixty six hundredths of an acre, all of section seven containing eighty six acres and seventy five hundredths of an acre / All of Section nine containing five hundred and sixty five acres and five hundredths of an acre. The lots numbered one two and three and the northeast quarter of the northeast quarter of section seventeen containing ninety four acres and ninety hundredths of an acre. The northwest quarter of the northeast quarter, the south half of the northeast quarter, The southeast quarter and the fractional west half of section nineteen containing six hundred and four acres and twenty two hundredths of an acre. The east half of the northeast quarter and the east half of the southeast quarter of section twenty

one, containing one hundred and sixty acres. The south half of the southeast quarter and the west half of section of section twenty nine, containing four hundred acres. The south half of the northeast quarter. The southeast quarter of the northwest quarter. The west half of the northwest quarter and the south half of section thirty one containing five hundred and twenty one acres and eighty two hundredths of an acre...

[legal descriptions follow for other township-ranges until the last page.]

...Now know ye that the United States of America in consideration of the premises and pursuant to the said acts of Congress, have given and granted and by these presents so give and grant unto the said Northern Pacific Railroad Company its successors and assigns, the tracts of land selected as aforesaid and embraced in the foregoing yet excluding and excepting all mineral lands should any such be found in the tracts aforesaid but this exclusion and exception according to the terms of the Statute shall not be construed to include coal and iron land "To have and to hold the said Northern Pacific Railroad Company its successors and assigns forever. In Testimony whereof I, Grover Cleveland, President of the United States of America have caused these letters to be made patent and the seal of the General Land Office to be hereunto affixed. Given under my hand at the City of Washington this the tenth day of May in the year of our Lord one thousand eight hundred and ninety five and of the Independence of the United States the one hundred and nineteenth

{General Land	}	By the F	Presider	nt: Grover Cleveland
{Office seal	}			M. McKean Secretary
			LGC La	mar
			Record	er of the General Land Office
Recorded Vol 17 pages	62 to 170 inclusiv	'e	}	Nathan Berman
Filed for record at request of Thomas Cooper		oper	}	County Auditor
Feby 10, 1896, at 30 min page 3p.m.			}	

1x60p3 -United States

 $\{ v_{i} \}$

Patent

49

There there Parifiel Partier & Company The third At a les of American to and to so kow there ? presents what is easily treatings there as , by theart of congress approved states, 18 led cutil let "In act. granting lands toaid in the construction of a Railroak and the graphi dice formata he Superior faitugets sound on the Daripic Cash by the Parthan Aren'te are do the forest content of may 21,1870 there - was gracited to the Host Chard Pacific tailaca & Company site successors and assigns for the perpose of aiding? with row o buckion of said sail and rud telemaph. first to the pacific Constrand branch " consequentionale Section sof public land not monoral, due gratedby additionabers to the record, of loventy allements wertions per uniteron each and oppoind a directions surveyed Company any adopt through the instances af the strate & Italia and tensellenate werdence plant personal on a charderopea chrailooak wheneve with process through any state and whencon an the dear think The structed attack for our first little mot sever I and quaited son otherwise appropriated, and free from an implience. Other clains any ghts at the time the line of vois non A in definitely fix the auch applant there of fitch in the Replice of the Commission cu of the Second Fred & flice Bud to hereas, oppiced attatements procenthe precidence of The Interior have been filed with Furnal law Office If sharing that the Commissioners appointed by the headent. funder the provisiona of the fourth we at on of the filety mand act have reported to her that the said Forthern Maripie Railron Space bille graph dine and Grano haspeep ting that portion detuden The Eluca March Sugar with Bar Hand Cregon destands proported by the act of the teacher of 1890 know frend construction of fully sconpleter and quiped with mannes presented by The act rulation the day and the saccia accepted by the Treacher h. Club 10 hours a Containdracts have deen sugter under the actuators and the declinanthe read and

sof said Horthern Cacific Jachroad Company as chown 60 -by his Original lists approved by The local officers Soud on files with is office and Whereas the said tracts of laced " lie coterminous to the constructed divers of road and are particularly described as follows, to with North of base luce and Mestop Mif WM Fillamette Meridian Stale of Mashington ! 2.0-1- Clownship Amenty, Pangeld ne athe lotenumbered. Que, two thace and five, The northwest quarter of the Mosth east quarter, The south half of the north Hast quarter and the south Eastquarter officition one containing four Rundred acid eighteen acres and flighty five hundred the of an acre, all ofsection Three containing six hundred and fiftig seven acree and thirty hundred the of an acress lota Succeedered one two, four, and five of section five Containing one Accided and forty aerea and geventy three hundreather of an acre, The lots much been one stern and three of section seven containing tunety scoon acres and twenty two hundredths of an acres allo prection fline, Containing say hundred and twenty seven acres and twenty hundred the ap an acre, The that half of the north East-quarters The abouth task quarter and the West half of section Fleven, containing five hundred and sufty acres The lot mumbered two, The cash half of the north East quarter, The Theat half of the north Theat quarter, The Fact half of the South Heat-quarter quarter and the East half of the douth East quarter of section Thirteen, Containing Three Hundred and fifty one acies and fifty hundred the of an acre The South took quarter and the north-half of section fifteen containing four hundred and lighty acres The lots numbered one and two, the north-west quarter of the north west quarter, The south East quarter of the couth West quarter, and the stest half of the South tast-quarter of section Minetean Containingtwo hundred and thirty seven serve and fifty two hum died the and and meser the clout West quarter. The

[Pages intentionally omitted and available from Counsel upon request]

Thirty five containing sur hundred and forty and. Cloumship Sweetity The Jange Six allof Section Thee containing sur Auntred and five acres and thirty tundred the of an acre alloplection fire containing dir hundred and sighteen acres and dirty four decudre litra of an aere all of filection peron containing six hundred and fifty one acres and forty two Aundred the offau / acre/ allof Dection nine Containring dig hundred and forly deres. Allo felection fifting Containing dis tended and forty acres She North half of the South west quarter the north half of the South cart quarter has the north half of section Deventeen Contaning for hundred and eighty acres the loto numbered and scocal eight mil and tere the month talf of the north east quarter and the north contractor of the mosth week quarter of getection multeen con-Tauing the tundrest and fifteen acres and slipty four houndred the of an acre the clouth cost quarter of the north west quarter the north east quarter of the South west quarter, He South half of The port Rest quarter cand the cast half of section twenty our Containing four timbred audeighty acrestallof Section twenty three containing shir hundred and fortyanes. allos Section twenty fire Containing dis hundred and fortigacres allof Section twenty Seven Containing dry Hundred and forty acres. The lots numbered firs eight nine and ten, the north half of the north east quarter the North east-quarteriog the mosth west quarter, The South west quarter of the South west-quarter the north Talf of the douth east quarter and the douth east quarter of the South cost quarter of tection twenty nine con-Taining Three hundred and Steventy Seven acres and Eighty hundred the of an acrespall of election thirty our Containing five hundred and forty our area addreventeen hundred the of awacre allog section Thirty Three containing Sig hundred and docuty. Thee marco, allof Section Firty five Containing Dix hundred and forty acres. Township Twenty four Gauge dis Allog Section Shill Containing sig hundred and two acres and

96

23-6

Muly six Roudredthe of an deres a Clopestection for Containing the hundred and two age sand the ty sig hundred the of an acre allo plantion Seven containing eighty sut acres and Seventy for tendre atte of an a care allof section mus arritaning pior tundred auch dryty firs derex and prox duraded the of an acrel the lots numbered and two and Thele and the most cast quarter of the north east quarter of section decenteral containing multip four acres and such hundredths of an acre/ Ste north Thead quarter of the 210 oth east quarter, The south talf of The clot the car Equarter, the elouth coal quarter and The practional stear half of election multerns con taining sig hundred, and four were and twenty two dundred the open ace. The Easthalf of The Morthcast quarter and The east half of he South east quarter of Seation leven ty one pourtaining one hundred and Clipty deres The South half of the Southeast quarter aud the Spear half of federation twenty nive containing fourtheundred acres, The about dalpop the north east quarter. The South cast guarter of the north-week. quarter the thest half of the north west quarter and The South - half of Section Thirty Que, Containing for e- Hundred and twenty and acres and lighty two Auntred the of an acres Store ship Twenty five faugestig. Allog Section and Containing this hundred and toenty four acres and fifty and hundred the of an acre Allof Section the containing dis hund edand twenty mus acres and twenty sig hundred the of an acref the lots mumbered and two othe douth half of the northcost quarter and the South half of Section for Con Tauny four hundred and Saccity Deven acres and Phintip eight hundred the of an ane the east half of The north West quarter, The east half of the solouth Weat quarter and the east half of section peven comlaining four hundred and eighty acres allopelection tring Containing slip hundred, and forty a eres, allop Duction cleven; Containing Diy hundred, and forty deres allog Dutton Thirtien containing By hundred and forty acres allof Dection

15-6

91

[Pages intentionally omitted and available from Counsel upon request]

audefinity. By acres and thirty neve hundred the of an acres the north Meet quarter oged cettors Containing one hundred and fifty seven acres aced nighty for hundred the ofan acre. The said tracks of law as described in the fore going make the aggregate area of (972075:25 > Minehundred and placenty two thousand and eleventy first acres gud twenty five Rundred the of a macrel Now ynow ye, That the United attates of America in consideration of the parentees and parenante to the shared acts of Congress, Have Siven and Chanted and by these presents do gue and grand unto The stored northern Casific Gailroad Empany its successors and assigns, the tracts ofland selected as a foresaid and centraced in The foregoing Get-excluding and excepting allommeral lands should any such be found with tragets a foresaid but this exclusion and exception according to the terms of the altatute shall not be construed to include Doal and inon land "To traveaund Good the staid tracts with the appointenance thereof units the said Morthern Cacific Pailroad Company its successors and assigns forever. In Scattmony where of Trover Cleveland Presiden of the United States of america have caused these letters to be and despatent and the seal of the Ceneral Land Office to be hereunto a prized. Given under my hand at the City of Mashington This the tenth day of may with year of an Tord one hoasand eight hundred and nine ty firs and of the Independence of the United States theone hundred Sub-mineteenth By the hesident; Grover Cleveland Joneral Lainda M. M. Stean Decretary office sealing I G. O. Lamail \bigcirc \bigcirc Gecorder of the Teneral Land Office Gerorded Voling pagesbrito inclusive Siled for record at request of Phomas Coper & Matheau Co Jeby10. 1896 at 30 min part 30mm

159

490

The United States of America To all to whom these Presents shall come, Greeting:

Certificate } No. 12198 } Whereas John Anderson of King County, Washington Territory

has deposited in the General Land Office of the United States, a Certificate of the Register of the Land Office at Seattle Washington Territory, whereby it appears that full payment has been made by the said John Anderson according to the provisions of the Act of Congress of the 24th of April, 1820, entitled "An act making further provision for the sale of the Public Lands" and the acts supplemental thereto, for the Lot numbered one and the South West quarter of the North West quarter of Section eight in Township twenty four North of Range six East of Willamette Meridian in Washington Territory containing seventy one acres and thirty hundredths of an acre

according to the Official Plat of the Survey of the said Lands, returned to the General Land Office by the Surveyor General, which said Tract has been purchased by the said John Anderson.

Now know ye, That the United States of America, in consideration of the premises, and in conformity with the several Acts of Congress in such case made and provided, have given and granted, and by these presents do give and grant unto the said John Anderson and to his heirs, the said Tract above described. To have and to hold the same, together with all the rights, privileges, immunities, and appurtenances, of whatsoever nature, thereunto belonging, unto the said John Anderson and to his heirs and assigns forever; subject to any vested and accrued water rights for mining, agricultural, manufacturing, or other purposes, and rights to ditches and reservoirs used in connection with such water rights, as may be recognized and acknowledged by the local customs, laws, and decisions of courts, and also subject to the right of the proprietor of a vein or lode to extract and remove his ore therefrom, should the same be found to penetrate or intersect the premises hereby granted, as provided by law. And there is reserved from the lands hereby granted, a right of way thereon for ditches or canals constructed by the authority of the United States.

In testimony whereof, I, Benjamin Harrison

President of the United States of America, have caused these letters to be made Patent, and the seal of the General Land Office to be hereunto affixed. **Given** under my hand, at the City of Washington, the twenty fourth day of August, in the year of our Lord one thousand eight hundred and ninety one, and of the Independence of the United States the one hundred and sixteenth.

> By the President: Benjamin Harrison By Ellen Macfarland, Asst. Secretary I.R. Connell, Recorder of the General Land Office, ad interim

EXHIBIT 17

62143

Geo. W. Tibbetts et al } to } Seattle Lake Shore and Eastern Railway }

Right of Way Deed

In consideration of the benefits and advantages accruing to Geo W. Tibbetts and R.A. Tibbetts his wife, W.E. Langdon and Stella Langdon his wife from the location, construction and operation of the Seattle Lake Shore and Eastern Railway in the County of King in the State of Washington and in the further consideration of the sum of One Hundred Dollars in Gold coin of the United States to them in hand paid by the Seattle Lake Shore and Eastern Railway Company a consideration formed and existing under and by virtue of the law of Washington Territory (now State of Washington) the accepted whereof is hereby acknowledged they do by these presents give, grant, bargain, sell and convey unto the Seattle Lake Shore and Eastern Railway Company its succession and assigns forever the following described strip of real estate situate in said County of King and being a part of the Lot One (1) of Section number Seven (7) in Township number Twenty Four (24) North Range number Six (6) East Willamette Meridian. Said strip of land herein conveyed being more particularly described as follows to wit: All that portion of the above described lands that lie within a distance of Twenty Five (25) feet on each side of the center line of the railway of said Company as the same is now located and staked out upon and across the first above described lands or land adjacent thereto and containing 1 7/10 acres more or less. Together with all their right title or interest therewith or thereto, so that neither they or any person or persons claiming by, through or under these shall have any claims or demand either in law or equity against said Railway Company because of the construction, operation or maintenance of its said railway through said lands or appertaining to said strip of land through and out of the said first above described lands. And the said Geo W. Tibbetts, R.A. Tibbets his wife, W.E. Langdon, Stella Langdon his wife for themselves and for their heirs, executors and administrators do by their presents consent and agree with the said Railway Company that they, the said Geo W. Tibbetts, R.A. Tibbets his wife, W.E. Langdon & Stella Langdon are the owners in fee simple of all of the above described lands that the same are free and clear of all incumberances and that they and their heirs, executors and administrators will and shall forever warrant and defend the title to the said strip of land against all lawful claims whatsoever. And the said Railway Company, its successors or assigns shall have the rights to go upon the land adjacent to said center line-200-on each side thereof and cut down all trees dangerous to the operation of said Railway. In Witness Whereof the said Geo W. Tibbetts, R.A. Tibbets, W.E. Langdon & Stella Langdon have hereto set their hands and seals this 19th day of August, 1890.

Signed, sealed and

?????	}	Geo W. Tibbetts	(seal)
D.P. McElroy	}	R.A. Tibbetts	(seal)
E. Lance McCowley	}	W.E. Langdon	(seal)
State of Washington	}	Stella H. Langdon	(seal)
County of King	}		

This is to certify that on this 19th day of Aug. A.D. 1890 before me, W. G. Wicks, a Notary Public, in and for the State of Washington duly commissioned and sworn personally came Geo W. Tibbetts, R.A. Tibbets his wife, W.E. Langdon & Stella Langdon his wife to me known to be the individuals described in and who executed the within instrument and acknowledged to me that they signed and sealed the same as their free and voluntary act and deed for the uses and purposes therein mentioned. And the said R.A. Tibbetts & Stella Langdon, wife of said Geo W. Tibbetts & W.E. Langdon upon an examination by me separate and apart from said husband when the contents of said instrument are by me fully made known unto her and she was by me fully apprised of her rights and the effect of signing the within instrument did freely and voluntarily, separate and apart from her said husband acknowledge the same acknowledging that she did voluntarily of her own free will and without the fear of or concern from her husband execute the same as her free and voluntary act and deed for the uses and purposes therein mentioned. Witness my hand and Official Seal the day and year in this certificate first above written.

(W.G. Wick's signature)		
(Notarial Seal)	
(Ex Mar. 28-94)	

W.G. Wicks Notary Public in and for the State of Washington. Residing at South Bend in the County of King. Filed for the record at the request of A.G. Dunham Dept. 6^{th} A.D. 1890 at 2:27 P.M.

W.R. Forrest, County Auditor, Deputy.

EXHIBIT 18

vol. 1648 mac286

W-105602361110

The Grantor, ALION H. FULLER, a widow, of Monohon, Washington, does hereby, for the consideration of one dollar and other good and valuable consideration in hund paid, the receipt whereof is acknowledged, CONVEY and QUITCLAIM to the NORTHERN FACIFIC RAILWAY COMPANY, a Wisconsin corporation, all interest in the real estate hereinafter deportion, cituate in the county of King and state of Washington, to-wit:

A strip of land forty (40) feet in width, being twenty-five (26) feet wide on the northerly side and fifteen (15) feet wide on the southerly side of the center line of the main track of said Relivey Company for its Enoqualmie Branch as constructed and operated, between the southerly line of the "Isoaguah to Redmond" County Road and the shore of Lake Sammanich, over and scross that certain tract or parcel of land within government lot two (2) of section seven (7) in township twenty four (24) north of range six (6) eact of the Willametto Meridian described as follows:

Commencing at the cast quarter corner of Gaid section seven; thence south no degrees ten minuter cast (SC*10*1) seventy four and four tenths (74.4) feet to the meander corner on the shore of Lake Sammamish: thence following the meander line in front of said lake north seventy nine degrees fifty one minutes west (N79°51*W) four hundred ninety (490) feet; thence north sixty eight degrees thirty minutes west (N68°30*W) ninety seven and one tenth (97.1) feet to the true point of beet; thence north fifty four degrees forty five minutes (80.2) feet; thence north fifty four degrees forty five minutes west (N54°45*W) one hundred forty seven and seven tenths (147.7) feet; thence leaving baid meander line north ten degrees thirty five minutes cast (N10°35*E) to point of intersection with the southerly line of said County Road; thence coutheasterly along said southerly line to a point which bears north the southerly line to a point which bears north true point of beginning; thence south ten degrees 'Firty five minutes west (S10°35*W) to the true point of he-

Also an additional strip of Land twenty-five (25) feet in width on the northerly side of and contiguous to said above named forty-foot strip, being that portion of said above desoribed tract or purcel of land lying between the westerly line of said tract and a line purallel with and distant seventy (70) fest easterly, measured at right angles, from s. id westerly line and between two lines parallel with and respectively distant twenty-five (25) feet and fifty (50) feet northerly, measured at right angles from said main track center line and the aforesaid GRANTOR does hereby in consideration of the

VOL 1643 PAGE 237

Fortast GRANT and CONVEY to suid RAILWAY COMPANY the right iphen in perpetuity southerly of the above described forty foot strip of land the present clopes for its existing readbed and northerly of said last named strip of land its present pole line with the right to attach such additional wires as the Railway Company's Superintendent of fele, raph from time to time may deem desirable or necessary.

these presente this 19th day of Yuly 1935.

alice M. Duller

STATE OF WASHINGTON County of King.

I, the undersigned a Notary Fublic, do hereby certify that on this <u>198</u> day of <u>July</u> 1935, personally appeared before me ALICE M. FULLER, to no known to be the individual described in and who executed the within instrument and acknowledged that she signed and scaled the same as her free and voluntary not and deed for the uses and purposes therein mentioned.

Oiven under my hand and official scal this 19th day of ______ 1935.

Notary Holic in and for the State of Washington, residing at <u>Seattle</u> in said State.

9.0, 1935, 11 11 A.M. Lelli EAAT ATLLIKIN, County

EXHIBIT 19

1643 4 284

P(17.

¥-10559 2861109

The Grantor, ALICE M. FULLER, a widow, of Monohon, Washingthn, does hereby for the consideration of one dollar and ather good and valuable consideration in hand paid, the receipt whereof is soknowledged, CONVEY and QUITCLAIM to the NCRIMERN FACIFIC RAILWAY COMPANY, a Wisconsin corporation, all interest in the real estate hereinafter described, situate in the County of King and State of Washington, to-wit:

A strip of land sixty-five (65) feet in with, being fifty (50) feet wide on the northerly side and lifteen (15) feet wide on the southerly side of the center lice of the main track of said Rails y Company for its Smoqualmic Branch, as the same is now constructed and operated, between the southerly line of the "Issaquan to Redmond" County Nord and the shore of Lake Sammamish, over and across that certain tract or purcel of land within government lot two (2) of section seven (7) in township twenty-four (24) north of van eleix (6) east of the Willamette Kerigien, described as follows:

Baginning at the east quarter corner of said section even; thence south no degrees an sinutes cast (30°10'E)seventyfour and four-tenths (74.4) feet is the measurer corner on the shore of Lake Sammanish; thence following the mennder line in front of said lake north seventy-nine degrees fifty-one minutes west (N79°51'4) two hundred thirty-seven and one tenth (237.1) feet; thence leaving baid-meander line north ten degrees the ty-five minutes east (N10°35'E) to point of intersection with the southorly line of the "Isonquah to Redmond" County head; thence éasterly along said southerly line to point of intersection with the east line of said section seven; thence south along said east section line to the point of beginning, "

and the aforesaid GRANTOR does hereby in consideration of the premises GHANT and CONVEY to the said RAILTAY CULANY the right to maintain in perpetuity the slopes for its roadbed in their present location southerly of the above described strip of land within the tract or purcel of land hereinabove described.

IN WIENCES WIERDOF the aforesaid Grantor has signed these presents this 192 day of Yulu 1935.

VOL 1643 MAGE 235

BTATE OF WASHINGTON Sounty of King.

I, the undersigned a Notary Public, do hereby certify that on this 19th day of July 1935, personally appeared before me ALICE M. FULLER, to me known to be the individual described in and the executed the within instrument and acknowledged that she signed and scaled the same as her free and voluntary act and deed for the uses and purposes therein mentioned.

(88

Given under ay mand and official seal this 19th

day of <u>July</u> A. D. 1935.

for the State Notary of Washington, residing at Scattle

EXHIBIT 20

Recording Requested By And When Recorded Mail To;

King County

Water and Lands Resources Division Resource Lands and Open Space Section 810 – Third Avenue, Suite 350 Seattle, WA 98104

RECORDING COVER SHEET

EASEMENT AGREEMENT

Grantor [Selfer]: Jeffrey Lane Reinhardsen and Karen Marie Hamilton Grantee [Buyer]: King County

Legal Description: A portion of Government Lot 2, Section 7, Township 24 North, Range 6 East, W.M.

Additional legal(s) on: 5 Assessor's Tax Parcel ID#: 406510-0011-00



1

19990707000512 PAGE 001 OF 009 07/07/1999 10:55 KING COUNTY, WA After Recording Return To:

EASEMENT AGREEMENT

JEFFRY LANE REINHARDSEN and KAREN MARIE HAMILTON ("Grantors"), and KING COUNTY, a political subdivision of the State of Washington ("Grantee"), agree as follows:

1. Easement

1.1 This agreement relates to real property located in King County, Washington ("the Property") that is described as follows:

A portion of Government Lot 2, Section 7, Township 24 North, Range 6 East, W.M., further described on Exhibit Nos. 1 and 2.

TAX PARCEL Nos .: 406510-0011-00

1.2 Grantors quitclaim to Grantee, without warranty, a permanent 20-foot wide easement on and across the Property ("the Easement") for construction, operation and maintenance of a railroad, underground utility lines and/or a recreational trail for use by the general public; SUBJECT FO that certain utility easement being granted to The Burlington Northern and Santa Fe Railway Company concurrently herewith. Grantors intend to convey after acquired title, if any.

1.3 The Easement bisects the Property and is legally described as follows:

A PORTION OF GOVERNMENT FOT 2, SECTION 7, TOWNSHIP 24 NORTH, RANGE 6 EAST, W.M., IN KING COUNTY, WASHINGTON, FURTHER DESCRIBED IN EXHIBIT No. 3.

2. Construction Access

In the event of the construction of a recreational trail; Grantee temporarily may occupy that portion of the Property needed to construct the trail. Construction access shall-not materially interfere with Grantors' use of the Property for their principal residence.

2



19990707000512 PAGE 802 OF .889 07/07/1999 18 58 KING COUNTY, HA

LATEP & LANDS EAS

5 03

Use of Easement Area

- 3.1. The easement area shall not be open for public use unless it is part of a continuous trail.
- 3.2. Grantors shall continue to have the right to use and cross over the easement (i) for pedestrian access to and from various portions of their property, and (ii) for vehicular access in emergency situations, and with the County's permission when moving large objects.
- 3.3. Grantors shall have the right to construct an elevated roadway (subject to County approval for safety, which approval shall not be unreasonably withheld) provided that the clearance between the overpass and the surface of the easement is at least 10 feet or whatever is required for safe railroad operation should railroad service resume.

4. Miscellaneous

4.1. This agreement shall be binding upon, and inure to the benefit of, the heirs, successors and assigns of the parties herein.

4.2. Grantee shall indemnify and hold harmless (including from court costs and attorney's fees) Grantors and their assigns for personal injury or damage to property caused by Grantor's, its employees', and its agents' sole negligence.

GRANTORS:

All SEN Dated:

KAREN MAR HAMILTON Dated:



16 10

19990707080512 PACE 003 OF 009 07/07/1999 10 58 KING COUNTY, NA

GRANTEE: KING COUNTY Burnin By: Its: Dated: STATE OF WASHINGTON COUNTY OF KING

On this day personally appeared before me JEFFRY LANE REINHARDSEN to me known to be the individual described in and who executed the within and foregoing instrument, and acknowledged to me that he signed and sealed said instrument as a free and voluntary act and deed for the uses and purposed therein mentioned.

GIVEN under my hand and official seal this 41th day of 17AR OFFICIAL SEAL DARYL A. DEUTSCH DARI A. DERROH Print Name NOTARY PUBLIC in and for the State of Notary Public - State of Washington Washington, residing at KDV6 10 UNTS My Commission Expires 3-10-01 My commission expires:

STATE OF WASHINGTON)

COUNTY OF KING

On this day personally appeared before me KAREN MARIE HAMILTON to me known to be the individual described in and who executed the within and foregoing instrument, and acknowledged to me that he signed and sealed said instrument as a free and voluntary act and deed for the uses and purposed therein mentioned.

day of 17424 GIVEN under my hand and official seal this OFFICIAL SEAL Print Name AA24L A DEVISIH DARYL A. DEUTSCH NOTARY PUBLIC in and for the State of Notary Public - State of Washington Washington, residing at MDNG 100 NT Commission Expires 3-10-01 My commission expires: 19990707000512 PAGE 884 OF 889 07/07/1999 10 58 KING COUNTY; NA HATER & LANDS EAS 16 80

STATE OF WASHINGTON

COUNTY OF KING

On this day personally appeared before me $\frac{P_{ain} B_{issonaette}}{P_{ain} B_{issonaette}}$, to me known to be the $\frac{D_{issonaette}}{D_{issonaette}}$, to me known to be the $\frac{D_{issonaette}}{D_{issonaette}}$, to me known to be the state of Washington, who executed the within and foregoing instrument, and acknowledged to me that he/she signed and sealed said instrument as a free and voluntary act and deed of said corporation for the uses and purposes therein mentioned.

) SS.

)

GIVEN under my hand and official seal this day of dumfin 1999. HO The state of the state S101 DTAR FaithA Holste Print Name NOTARY PUBLIC in and for the State of Washington residing at Bellevie, WA manna My commission expires 19 acu 111111111111111 5 19990707000512 PAGE 005 OF 009 07/07/1999 10 58 KING COUNTY, HA WATER & LANDS EAS 16 03

DESCRIPTION

That certain portion of Government Lot 2, Section 7, Township 24 North, Range 6 East, W.M., described as follows:/

Beginning at the intersection of the Westerly margin of the Thomas Alexander County Road with the North line of said Government Lot 2, said point being South 88° 14' 38" West, 1085.18 feet from the Northeast corner of said Government Lot 2; thence Southerly along the Westerly line of said County Road on a curve to the left, having a radius of 130.52 feet; the tangent to which curve at the point of beginning bears South 10°02 '46" East, a distance of 23.37 feet;

thence South 20°18' 10" East, 13.63 feet to the true point of beginning;

thence continuing South 20°18 10" East 37.00 feef;

thence South 81°38'02" West to the outer boundary of the second class shore lands of Lake Sammamish;

thence Northerly along said outer boundary to a point which bears South 84° 53 35" West to the true point of beginning;

thence North 84°53' 35" East to the true point of beginning;

TOGETHER WITH that portion of vacated Thomas Alexander Road No. 867 adjoining, as attached by operation of law;

EXCEPT that portion lying easterly of the center-line of the right-of-way as shown on the map entitled "East Lake Sammamish Trail" and given Map No. 311-99, records of the King County Engineer.

(BEING KNOWN AS a portion of Tract 2 of Lake Sammamish Waterfront Tracts, according to the unrecorded plat thereof);

Situate in the County of King, State of Washington.



EAS

16 88

19990707000512 PAGE 006 OF 009 07/07/1999 10 58 KING COUNTY, NA

6

DESCRIPTION:

That certain portion of Government Lot 2, Section 7, Township 24 North, Range 6 East, W.M., described as follows:

Beginning at the intersection of the Westerly margin of the Thomas Alexander County Road with the North line of said Government Lot 2, said point being South 889 144 38" West, 1085 18 feet from the Northeast corner of said Government Lot 2; thence Southerly along the Westerly line of said County Road on a curve to the left, having a radius of 130.52 feet; the tangent to which curve at the point of beginning bears South 10°02' 46" East, a distance of 23.37 feet;

thence South 20°18 '10" East, 13.63 feet to the true point of beginning;

thence continuing South 20°18'10" East 37.00 feet;

thence South 81°38'02" West to the outer boundary of the second class shore lands of Lake Sammamish;

thence Northerly along said outer boundary to a point which bears South 84°53'35" West to the true point of beginning;

thence North 84°53 ' 35" East to the true point of beginning;

TOGETHER WITH that portion of vacated Thomas Alexander Road No. 867 adjoining, as attached by operation of law;

EXCEPT that portion lying westerly of the center-line of the right-of-way as shown on the map entitled "East Lake Sammamish Trail" and given Map No. 311-**4**9, records of the King County Engineer.

(BEING KNOWN AS a portion of Tract 2 of Lake Sammamish Waterfront Tracts, according to the unrecorded plat thereof);

Situate in the County of King, State of Washington.



19990707000512 PACE:007 OF 009 07/07/1999 10:58 KING COUNTY, WA

16 00

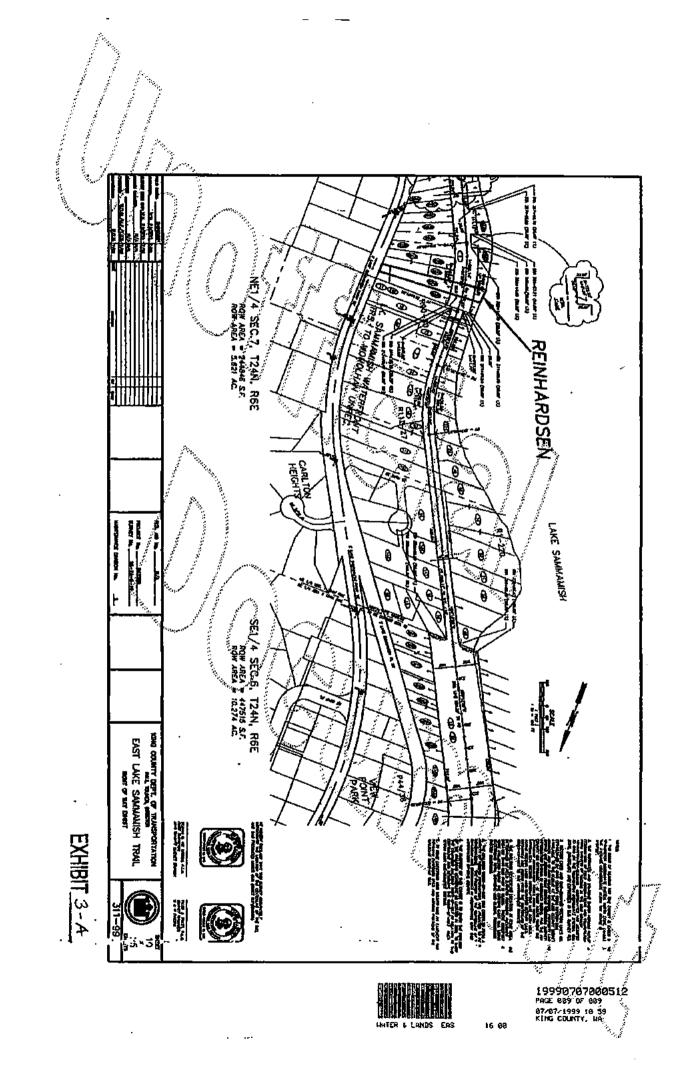
THAT PORTION OF THE NORTHERN PACIFIC RIGHT-OF-WAY LYING 16.25 FEET EASTERLY AND 3.75 FEET WESTERLY OF THE CENTERLINE OF THE RIGHT-OF-WAY [NOT THE CENTERLINE OF THE TRACKS] AS SHOWN ON THAT MAP ENTITLED "EAST LAKE SAMMAMISH TRAIL" AND GIVEN MAP NO. 311-99, RECORDS OF THE KING COUNTY ENGINEER AND AS DEPICTED IN THE DRAWING ATTACHED AS HERETO AS EXHIBIT 3-A.

8

SPECIFICATION SPECIFIC



19990707000512 PACE 008 OF 009 07/07/1999 10 58 KING COUNTY, WA



Recording Requested By And When Recorded Mail To:

King County

Water and Lands Resources Division Resource Lands and Open Space Section 810 - Third Avenue, Suite 350 Seattle, WA-98104

RECORDING COVER SHEET

EASEMENT AGREEMEN

Grantor [Seller]: Mark E. Rogalski & Carol L. Rogalski Grantee [Buyer]: King County Legal Description: A portion of Government Lot 2, Section 7, Township 24 North, Range 6

East, W.M. Additional legal(s) on: 5 Assessor's Tax Parcel ID#: 406510-0005-07



008 10:58

After Recording Return To:

EASEMENT AGREEMENT

MARK E. ROGALSKI and CAROL L. ROGALSKI ("Grantors"), and KING COUNTY, a political subdivision of the State of Washington ("Grantee"), agree as follows:

1. Easement

1.1 This agreement relates to real property located in King County, Washington ("the Property") that is described as follows:

A portion of Government Lot 2, Section 7, Township 24 North, Range 6 East, W.M., further described on Exhibit No. 1.

TAX PARCEL NO .: _____ 406 510 - 0005 - 07

1.2 Grantors quitclaim to Grantee, without warranty, a permanent 20-foot wide easement on and across the Property ("the Easement") for construction, operation and maintenance of a railroad, underground utility lines and/or a recreational trail for use by the general public; SUBJECT TO that certain utility easement being granted to The Burlington Northern and Santa Fe Railway Company concurrently herewith. Grantors intend to convey after acquired title, if any.

1.3 The Easement bisects the Property and is legally described as follows:

A PORTION OF GOVERNMENT LOT 2, SECTION 7, TOWNSHIP 24 NORTH, RANGE 6 EAST, W.M., IN KING COUNTY, WASHINGTON, FURTHER DESCRIBED IN EXHIBIT No. 2.

2. Construction Access

In the event of the construction of a recreational trail, Grantee temporarily may occupy that portion of the Property needed to construct the trail. Construction access shall not materially interfere with Grantors' use of the Property for their principal residence.

2



19990707000513 РАСЕ 002 ОГ 000 87/07/1999 10 50 КING COUNTY, НА Use of Easement Area

3.1. The easement area shall not be open for public use unless it is part of a continuous trail.

- 3.2. Grantors shall continue to have the right to use and cross over the easement (i) for pedestrian access to and from various portions of their property, and (ii) for vehicular access in emergency situations, and with the County's permission when moving large objects.
- 3.3. Grantors shall have the fight to construct an elevated roadway over the easement (subject to County approval for safety, which approval shall not unreasonably be withheld) provided that the clearance between the overpass and the surface of the easement is at least 10 feet or whatever is required for safe railroad operation should railroad service resume.

4. Miscellaneous

4.1. This agreement shall be binding upon, and inure to the benefit of, the heirs, successors and assigns of the parties herein.

4.2. Grantee shall indemnify and hold harmless (including from court costs and attorney's fees) Grantors and their assigns for personal injury or damage to property caused by Grantor's its employees', and its agents' sole negligence.

GRANTORS

Dated:

<u>...</u>

MARK E. ROGALSKI

CAROL L. ROGALSKI Dated:



19990707000513 PAGE 863 OF 888 87/87/1999 18 58 KING COUNTY, NA

GRANTEE: KING COUNTY in Bessonne By: Its.: Dated: STATE OF WASHINGTON

COUNTY OF KING

On this day personally appeared before me MARK E. ROGALSKI to me known to be the individual described in and who executed the within and foregoing instrument, and acknowledged to me that he signed and sealed said instrument as a free and voluntary act and deed for the uses and purposed therein mentioned.

day of GIVEN under my hand and official seal this OFFICIAL SEAL DARYL A. DEUTSCH DARTE Print Name DEVISIH Rinkary Public - State of Washington NOTARY PUBLIC in and for the State of (By Commission Expires 3-10-01 Washington, residing at hors My commission expires: STATE OF WASHINGTON) SS.

COUNTY OF KING

On this day personally appeared before me CAROL L. ROGALSKI to me known to be the individual described in and who executed the within and foregoing instrument, and acknowledged to me that signed and sealed said instrument as a free and voluntary act and deed for the uses and purposed therein mentioned.

1999 day of GIVEN under my hand and official seal this OFFICIAL SEAL DAPTL A DENTSLH Print Name DARYL A. DEUTSCH NOTARY PUBLIC in and for the State of Public - State of Washington Washington, residing at KENIY insion Expires 3-10-01 My commission expires: 4 19990707000513 PAGE 004 OF 008 07/07/1999 10 58 KING COUNTY, HA WATER & LANDS EAS 15 88

STATE OF WASHINGTON

COUNTY OF KING

On this day personally appeared before me fam Bissonnetts to me known to be the Whof A Nat Resonce of King County, a political subdivision of the State of Washington, Direct who executed the within and foregoing instrument, and acknowledged to me that-he/she signed and sealed said instrument as a free and voluntary act and deed of said corporation for the uses and purposes therein mentioned.

)) ss.

)

137 day of July GIVEN under my hand and official seal this 1999. HO SION EN ANNUNUUUU ATO Print Name Faith A. Holste NOTARY PUBLIC in and for the State of Washington residing at Bellevue WA OF WASH My commission expires Aug 300 а. . The Level and 1.1.1.1 5 19990707000513 PAGE 005 OF 008 07/07/1999 10 58 KING COUNTY, WA 15 00

HATER & LANDS

EAS

DESCRIPTION

THE LAND REFERRED TO IN THIS COMMITMENT IS SITUATED IN THE STATE OF WASHINGTON, COUNTY OF KING AND IS DESCRIBED AS FOLLOWS:

TRACT 1, LAKE SAMMAMISH WATERFRONT TRACTS TO MONOHAN, DESCRIBED AS FOLLOWS:

BEGINNING AT THE INTERSECTION OF THE WESTERLY MARGIN OF THE THOMAS ALEXANDER COUNTY ROAD AND THE NORTH LINE OF GOVERNMENT LOT 2, SECTION 7, TOWNSHIP 24 NORTH, RANGE 6 EAST W.M., SAID POINT BEING SOUTH 88°14'38" WEST 1085.18 FEET FROM THE NORTHEAST CORNER OF SAID GOVERNMENT LOT 2;

THENCE SOUTHERLY ALONG THE WESTERLY MARGIN OF SAID COUNTY ROAD ON A CURVE TO THE LEFT HAVING A RADIUS OF 130.52 FEET, THE TANGENT TO WHICH CURVE AT THE POINT OF BEGINNING BEARS SOUTH 20 ° 18 ' 10" EAST 13.63 FEET;

THENCE SOUTH 84°53'35" WEST, TO THE OUTER BOUNDARY OF THE SECOND CLASS SHORELANDS OF LAKE SAMMAMISH;

THENCE NORTHERLY ALONG SAID OUTER BOUNDARY TO A POINT ON THE NORTHERLY BOUNDARY OF SAID SHORELAND IN FRONT OF SAID GOVERNMENT LOT 2;

THENCE EASTERLY ALONG SAID NORTHERLY BOUNDARY TO THE NORTHWEST CORNER OF SAID GOVERNMENT LOT 2;

THENCE ALONG THE NORTH LINE OF SAID GOVERNMENT LOT 2, NORTH 88°14'38" EAST TO THE POINT OF BEGINNING.

SITUATE IN THE COUNTY OF KING, STATE OF WASHINGTON.



TER & LANDS EAS

15 80

19990707000513 PAGE 885 OF 888 07/87/1999 10 58 KING COUNTY, NA

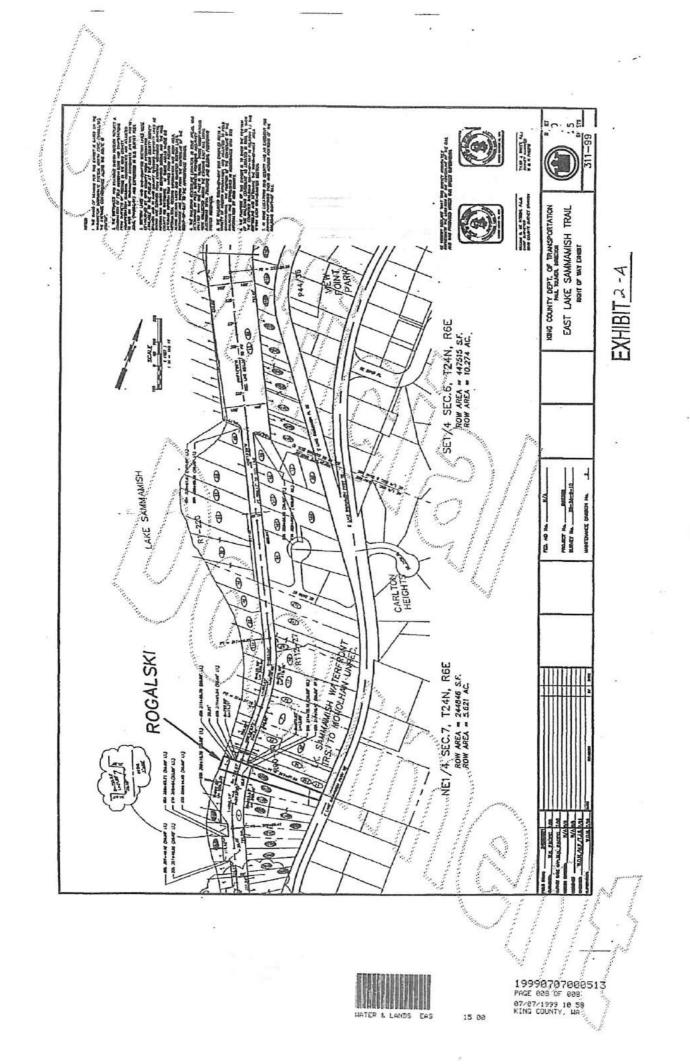
THAT PORTION OF THE NORTHERN PACIFIC RIGHT-OF-WAY LYING 16.25 FEET EASTERLY AND 3.75 FEET WESTERLY OF THE CENTERLINE OF THE RIGHT-OF-WAY [NOT THE CENTERLINE OF THE TRACKS] AS SHOWN ON THAT MAP ENTITLED "EAST LAKE SAMMAMISH TRAIL" AND GIVEN MAP NO. 311-99, RECORDS OF THE KING COUNTY ENGINEER AND AS DEPICTED IN THE DRAWING ATTACHED HERETO AS EXHIBIT 2-A.



15 00

7

19990707000513 PAGE 007 OF 000 07/07/1999 10 50 KING COUNTY, JA



INDEX OF EXHIBITS

- 1. Quit Claim from BNSF to TLC
- 2. Quit Claim from TLC to King County
- 04-20-2016 Order on Cross Motion for Summary Judgment, Hornish v. King County, No. 2:15-cv-00284-MJP
- 05-13-2016 Judgment Quieting Title to King County, Hornish v. King County, No. 2:15-cv-00284-MJP
- 5. King County v. Rasmussen, 299 F.3d 1077 (9th Cir. 2002)
- 6. Ray v. King County, 120 Wn.App. 564 (2004)
- Friends of the E. Lake Sammamish Trail v. City of Sammamish, 361 F. Supp. 2d 1260, 1274 (W.D. Wash. 2005
- 8. Table with parcel numbers and relevant information
- 9. Hutchinson Deed
- 10.Reeves Deed
- 11.Davis Deed
- 12. Yonderpump Deed
- 13.Sbedzuse Deed
- 14.Tahalthkut Deed
- 15.Hilchkanum Deed
- 16. Land Grants
- 17. Tibbett's Deed
- 18.Fuller Deed 2861110
- 19.Fuller Deed 2861109
- 20.Easement Reinhardsen
- 21.Easement Rogalski
- 22.Easement Ivanoff
- 23.Easement Pickering
- 24.Easement Buck
- 25.Map to illustrate King County's ownership and control of the Corridor in Segment B
- 26.Bark-Jensen Deed
- 27.Map of the Corridor provided to the City on 7/31/14 as part of the SSPD 2014-00171
- 28.Inglewood Title Reports
- 29. Updated Inglewood Title Reports

AFTER RECORDING RETURN TO 85 And a lot later they are 40 D King County Real Estate Services Ó 47.00 500 A King County Admin. Bldg. 12208 14:12 COUNTY, WA 500 Fourth Avenue Seattle, WA 98104 E2349074 PAGE001 OF 001 \$10.00 \$0.00 Document Title Quit Claim Deed Reference Number(s) of Documents assigned or released: N/A IST AM Grantor(s): King County 342990 Grantee(s): Daniel J. Ivanoff and Laurie A. Ivanoff Legal Description: Ptn bort Lot 2, Sec 7 See Exhibit A Assessor's Property Tax Parcel/Account Number: 406510-0025 A MARKAN A MARKAN A MARKANA A M 51959\01000\311132.V01 JDC

QUIT CLAIM DEED

GRANTOR: KING COUNTY, a political subdivision of the State of Washington,

in order to clear title pursuant to the terms of a Settlement Agreement, conveys and quit claims

GRANTEE: DANIEL J. IVANOFF and LAURIE A. IVANOFF, husband and wife, and their successors of record;

all of its right, tille and interest, logether with all after acquired title of Grantor therein, in the following described real property (the "Property") located in King County, Washington, together with all interest of Grantor in the railroad right-of-way and/or easement that crosses said Property:

That portion of Government Lot 2, Section 7, Township 24 North, Range 6 East, W.M., further described on Exhibit "A"

Tax Parcel No.: 406510-0025

Subject to: A reservation of an easement for the construction, operation and maintenance of a railroad, and/or a recreational trail for use by the general public, over that portion of the Property legally described on Exhibit "B" (the "Reserved Easement"). The Reserved Easement is subject to the provisions set forth in Exhibit "C".

And Subject to: All rights vested in a permittee, licensee or grantee under any recorded or unrecorded license agreement, permit, lease, crossing agreement or easement in effect on September 18, 1998, that authorizes the permittee, licensee, lessee or grantee to traverse or use some portion of the Property, including but not limited to Electric Line Permit No. 88370, dated September 16, 1960; provided, that the rights referenced in this paragraph shall not be deemed to include any claim by Grantor with respect to a right of way for railroad and recreational trail purposes over the Property that would be in addition to the easement reserved by the Grantor in the prior paragraph.

51959\01000\311132.V01 JDC

Dated this 20th day of May 2008. GRANTOR KING COUNTY By: Printed Name: 335 Its: Dee #120G STATE OF WASHINGTON **COUNTY OF KING** On this day personally appeared before me <u>Bob Burns</u> to me known to be the <u>ONKE Apply Director</u> of King County, a political subdivision of the State of Washington, who executed the within and foregoing instrument, and acknowledged to me that _______ signed and sealed said instrument as a free and voluntary act and deed of said corporation for the uses and purposes therein mentioned. GIVEN under my hand and official seal this 20^{42} day of 2008. stine hand Print Name Christige Zanassi NOTARY PUBLIC in and for the State of Washington, residing at Kickland My commission expires 2/14/09 51959\01000\311132.V01 JDC

200 10V.251115/00010/92912

WASHINGTON.

SITUATE IN THE CITY OF SAMMAMISH, COUNTY OF KING, **STATE**

1260602006

KING COUNTY RECORDS UNDER RECORDING NUMBERS 9002090220 **GNA** TOGETHER WITH A 10 FOOT ACCESS AND UTILITY EASEMBNT AS RECORDED IN

ЪО

(YAW

OF THE EASTERLY MARGIN OF THE NORTHERN PACIFIC COMPANY RIGHT OF TO MONOHAN, ACCORDING TO THE UNRECORDED PLAT THEREOF LYING WEST (BEING THAT PORTION OF TRACT 5, LAKE SAMMANISH WATERFRONT TRACTS

THENCE NORTH 75°39'45" EAST TO THE TRUE POINT OF BEGINNING. BEARS SOUTH 75,3945 WEST FROM THE TRUE POINT OF BEGINNING; THENCE NORTHWESTERLY ALONG SAID OUTER BOUNDARY TO A POINT WHICH

CLASS SHORE LANDS OF LAKE SAMMAMISH;

THENCE SOUTH 72°54'38" WEST TO THE OUTER BOUNDARY OF THE SECOND

DISTANCE OF 50:88 FEET;

BEARS NORTH 68*41:04" EAST, THROUGH A CENTRAL ANGLE OF 4°27'56", AN ARC THE LEFT MAVING A RADIUS OF 652.83 FEET, THE CENTER POINT OF WHICH THENCE SOUTHEASTERLY ALONG SAID RASTERLY MARGIN ALONG A CURVE TO THE KING COUNTY ENGINEER AND THE POINT OF BECIMMINC.

"FAST LAKE SAMMAMISH TRAIL" AND GIVEN MAR NUMBER 311-99, RECORDS OF NORTHERN PACIFIC COMPANY RIGHT OF WAY AS SHOWN ON THAT MAP TITLED THENCE SOUTH 75°39'45" WEST 283.32 FEET TO THE EASTERLY MARGIN OF THE

THENCE SOUTH 20°18'10" EAST 124,63 FEET;

DISTANCE OF 23.37 FEET; >>

WHICH CURVE AT THE FOINT OF REGINNING BEARS SOUTH 10"02"46" EAST A ON A CURVE TO THE LEFT HAVING A RADIUS OF 130.52 FEET, THE TANGENT TO THENCE SOUTHERLY ALONG THE WESTERLY MARGIN OF SAID COUNTY ROAD FROM THE NORTHEAST CORVER OF SAID COVERNMENT LOT 2;

GOVERNMENT LOT 2, SAID FOINT BEING SOUTH 88°14'38" WEST 1085.18 FEET THOMAS ALEXANDER COUNTY ROAD AND THE NORTH LINE OF SAID COMMENCING AT THE INTERSECTION OF THE WESTERLY MARGIN OF THE

FANDS ADJOINING, DESCRIBED AS FOLLOWS;

6 BAST, W.M., IN KING COUNTY, WASHINGTON AND SECOND CLASS SHORE THAT PORTION OF GOVERNMENT LOT 2, SECTION 7, TOWNSHIP 24 NORTH, RANGE

LEGAL DESCRIPTION OF PROPERTY

"A" TIBIHX3

EXHIBIT "B"

LEGAL DESCRIPTION OF RESERVED EASEMENT

THAT PORTION OF GOVERNMENT LOT 2, SECTION 7, TOWNSHIP 24 NORTH, RANGE 6 EAST, W.M., IN KING COUNTY, WASHINGTON, DESCRIBED AS FOLLOWS:

A STRIP OF LAND 22,00 FEET IN WIDTH LYING 4.67 FEET WESTERLY AND 17.33 FEET BASTERLY OF THE FOLLOWING DESCRIBED LINE;

COMMENCING AT THE INTERSECTION OF THE WESTERLY MARGIN OF THE THOMAS ALEXANDER COUNTY ROAD AND THE NORTH LINE OF SAID GOVERNMENT LOT 2, SAID POINT BEING SOUTH 88°14'38" WEST 1085.18 FEET FROM THE NORTHEAST CORNER OF SAID GOVERNMENT LOT 2;

THENCE SOUTHERLY ALONG THE WESTERLY MARGIN OF SAID COUNTY ROAD ON A CURVE TO THE LEFT HAVING A RADIUS OF 130.52 FEET, THE TANGENT TO WHICH CURVE AT THE POINT OF BEGINNING BEARS SOUTH 1090246" EAST A DISTANCE OF 23.37 FEET, THENCE SOUTH 20°18'10" EAST 124.63 FEET;

THENCE SOUTH 75°39'45" WEST 333.67 FEET TO THE CENTERLINE OF THE BAST LAKE SAMMAMISH TRAIL AS SHOWN ON THAT MAP TITLED "BAST LAKE SAMMAMISH TRAIL" AND GIVEN MAP NUMBER 311-99, RECORDS OF THE KING COUNTY ENGINEER AND THE POINT OF BEGINNING;

THENCE SOUTHEASTERLY ALONG SAID CENTERLINE ON A CURVE TO THE LEFT HAVING A BADIUS OF 70283 FEET, THE CENTER POINT OF WHICH BEARS NORTH 69910'59" EAST, THROUGH & CENTRAL ANGLE OF 4°20'30", AN ARC DISTANCE OF 53 26 FEET TO THE TERMINUS,

(BEING A PORTION OF THE N.P.R.R. RIGHT OF WAY BOUNDED BY TRACT 5, LAKE SAMMAMISH WATERFRONT TRACTS TO MONOHAN, ACCORDING TO THE UNRECORDED PLAT THEREOF)

SITUATE IN THE CITY OF SAMMAMISH, COUNTY OF KING, STATE OF WASHINGTON.

51959\01000\311132.V01 JDC

EXHIBIT "C"

The Easement reserved herein by Grantor is subject to the following terms and conditions:

A SAME IN ALL AND A SAME A

1. A recreation trail, if constructed on the Reserved Easement, shall consist of a \pm twelve foot wide paved surface, with \pm three foot wide soft shoulders on each side (the "trail prism"). The area within the Reserved Easement (but outside the trail prism) may be used by the County for improvements reasonably necessary for the operation of the trail including, but not necessarily limited to, fencing, drainage and a guardrail. Grantor may temporarily occupy that portion of the Property needed to construct the trail. Construction access shall not materially interfere with Grantee's use of the Property as a principal residence, or for parking or related uses thereto.

2. The Reserved Easement shall only be opened or available for public use so long as it remains part of a continuous recreation trail.

3. Grantee shall continue to have the right to use and cross over the Reserved Easement for (i) pedestrian access to and from various portions of the Property, (ii) installation, maintenance and repair of utilities serving the Property; (iii) vehicular access in emergency situations, and (iv) moving large objects including without limitation vehicles reasonably needed to access the Property in connection with any future construction thereon; provided that the rights of Grantee under (ii) and (iv) above shall be subject to Grantee first obtaining the consent of the Grantor, which consent shall not be unreasonably withheld, conditioned or delayed.

4 Grantee shall have the right to construct an elevated walkway or roadway over the Reserved Easement (subject to Grantor's approval for safety which approval shall not be unreasonably withheld, conditioned or delayed) provided that the clearance between the overpass and the surface of the Easement is at least ten (10) feet, or whatever is required for safe railroad use should railroad service be resumed.

5. Grantee shall have the right to construct improvements up to, the easterly and westerly boundaries of the Reserved Easement.

6. The provisions herein shall be binding upon, and inure to the benefit of, the successors and assigns of the Grantor and the Grantee.

ø W MARLING CORD 1. v. 1. v. 1999 1999 1999 1999 1999 1999 Recording Requested By And When Recorded Mail To: King County Water and Lands Resources Division Resource Lands and Open Space Section 0 810 - Third Avenue, Suite 350 Scattle, WA 98104 **G**2 9903112 ۰. RECORDING COVER SHEET EASEMENT AGREEMENT Grantor [Seller]: David Dwight Lickering & Leslie Ann Pickering Grantee (Buyer): King County Grantee [Buyer]: King County Legal Description: <u>A portion of Government Lot 2, Section 7, Township 24 North, Range 6</u> East, W.M. in King County, Washington. Additional legal(s) on: 2 Assessor's Tax Parcel ID#: 072406-9033-0 م م م م 1.14 F. 4.17 1111111111111 EXCISE TAX NOT REQUIRED ets Division Destity Im CANTON MANDO CALL Nº CONSTANT MALE HEOSE 11 ٠0° -142

After Recording Return To: Kingfounty-Resurce Lards Deps. 110-Third Ave., Suite 350 Seattle, WA 9804

EASEMENT AGREEMENT

DAVID DWIGHT PICKERING and LESUTE ANN PICKERING ("Grantors"), and KING COUNTY, a political subdivision of the State of Washington ("Grantee"), agree as follows:

1. <u>Easement</u>

1/1 This agreement relates to real property located in King County Washington ("the Property") that is described as follows:

> A portion of Government Lot 2, Section 7, Township 24 North, Range 6 East, W.M., further described on Exhibit No. 1.

TAX PARCEL NO.: 072406-9033-01

1.2 Grantors grant to Grantee a permanent 26-foot wide easement on and across the Property ("the Easement") for construction operation and maintenance of a railroad, underground utility lines and/or a recreational trail for use by the general public; SUBJECT TO that certain utility easement being granted to The Burtington Northern and Santa Fe Railway Company concurrently herewith. Grantors intend to convey after acquired title, if any.

1.3 The Easement bisects the Property as shown in Exhibit No. 2 and is legally described as follows:

A PORTION OF GOVERNMENT LOT 2. SECTION 7. TOWNSHIP 24 NORTH. RANGE 6 EAST. W.M., IN KING COUNTY, WASHINGTON, DESCRIBED AS FOLLOWS:

THAT PORTION OF THE NORTHERN PACIFIC RIGHT-OF-WAY LYING IT FEET NORTHEASTERLY AND 15 FEET SOUTHWESTERLY OF THE CENTERLINE OF THE RIGHT OF WAY [NOT THE CENTERLINE OF THE TRACKS] AS SHOWN ON THAT MAP ENTITLED "EAST LAKE SAMMAMISH TRAIL" AND GIVEN MAP NO. 311-99. RECORDS OF THE KING COUNTY ENGINEER.

100 GEL 75

2. Landscaping

Grantors shall be allowed to landscape to within eight (8) feet on either side of the Centerline described in Paragraph 1.3 sufficient to the right of Grantee to remove or displace any landscaping as needed to construct or maintain any of the improvements described in Paragraph 1.2.

ക

3. Construction Access

In the event of the construction of a recreational trail. Grantee temporarily may occupy that portion of the Property needed to construct the trait. Construction access shall not materially interfere with Grantors' use of the Property for their principal residence.

Miscellaneous

This agreement shall be binding upon, and inure to the benefit of, the heirs, successors and assigns of the parties herein.

STREET CONTRACTOR

9903119210

4.

GRANTORS:

Dated: 1-14-19

LESLIE ANN PICKERING Dated: _//17/97 ____

GRANTEE:

KING COUNTY

By: ANNIN of of Natural Resources Its Dated:

STATE OF WASHINGTON

COUNTY OF KING

က

0

9

ō,

On this day personally appeared before me DÁVID DWIGHT PICKERING to me known to be the individual described in and who executed the within and foregoing instrument, and acknowledged to me that he signed and sealed said instrument as a free and voluntary act and deed for the uses and purposed therein mentioned.

GIVEN under my hand and official seal this 14 day of TANUAN 1999. OFFICIAL SEAL JARYL A DEVISH DARYL & DEUTSCI Print Name NOTARY PUBLIC in and for the State of National States of Maria Washington, residing at KOKL INATY li Ca nfaín 185 My commission expires: 34 STATE OF WASHINGTON 112210 COUNTY-OF KING On this day personally appeared before me LESLIE ANN PICKERING to me known to be the individual described/in and who executed the within and foregoing instrument, and acknowledged to me that he signed and sealed said instrument as a free and voluntary act and deed o for the uses and purposed therein mentioned. GIVEN under my havid and official scal this 197 day of TANUAL 1999. OFFICIAL SEAL DARML & DEUTSCH Print Name ADAAr A. SEVISIO ille – Štate of Kesh NOTARY PUBLIC in and for the State of n Espiras I-10-01 Washington, residing at ADAL LUYAT My commission expires:


STATE OF WASHINGTON

ر م م م ates survey and

z

COUNTY OF KING

On this day personally appeared before me fin Brasonne Ha, to me known to be the Digneton, Dept of Net Remon King County, applicat subdivision of the State of Washington. who executed the within and foregoing instrument, and acknowledged to me that he/she signed and sealed said instrument as a free and voluntary act and deed of said corporation for the uses and purposes therein mentioned.



م مر م

EXHIBIT I

A portion of Government lot 2, section 7, township 24 north, range 6 east, W. M., in King County, Washington, described as follows:

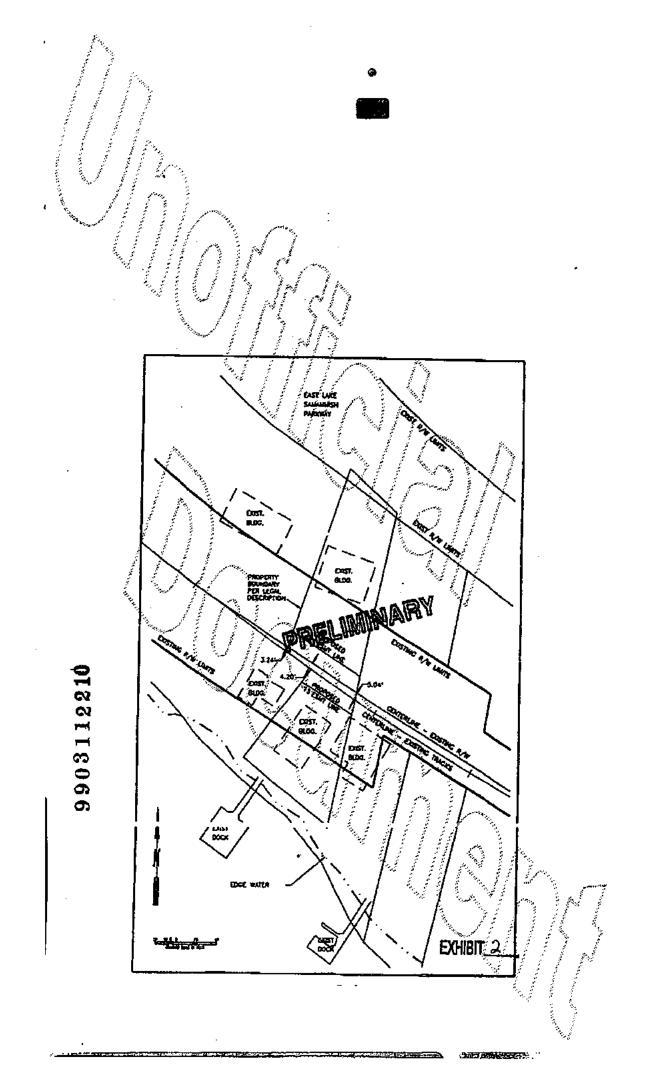
Beginning at the east quarter comer of said section 7; there? south 0° 10' cast 74.40 feet; thence north 79° 51' west 490 feet; thence north 68°30' west 177.4 feet; thence north 54°45' west 169.59 feet to the iron post or hub marking the southeast corner of the John Rudstrom tract as established by boundary line agreement recorded in volume 1402 of deeds, page 555, under auditor's file No. 2490949, records of said county, the true point of beginning of this description; thence north 54°45' west 78.58 feet; to the intersection with the westerly edge of an 8" concrete block bulkhead. thence north 36 28 ' 55" east along said westerly edge of bulkfield \$1.62 feet; thence continuing north 36° 28' 55" east along a projection of said westerly edge of the bulkhead 47.56 feet to the centerline of Northern Pacific Railway right of way: thence north 58° 39' 05" west along a chord of said centerline 22.37 feet thence north 17°54 ' east 135.49 feet more or less to the southerly margin of the Redmond Issaguali Highway: thence easterly along said southerly highway margin 46.28 feet, more or less, to the east line of the John Rudstrom tract as established by said boundary line agreement: thence south [02351 west 224.0] feel more or less, to the true point of beginning, EXCEPT roads; TOGETHER with all shorelands of the second class adjoining.

And the second second second

9903112210

112.02.02.10

Land by the local by the second





Alter Recording Return To LEESA BROZZINO ATTORNEY C. PROSECUTOR'S DEFICE 900 KTC. ADMIN. BLDS. 500 FOLETH AVE SEATTLE CUP 95104

RECEIVED ADMIN BLDG 9th FLR

SEP 1 3 2000

NORM MALENG PROSECUTING ATTORNEY CIVIL DIVISION

HOWARD F BUCK and COLLEEN M BUCK ("Grantors"), and KING COUNTY, a political subdivision of the State of Washington ("Grantee"), agree as follows

EASEMENT AGREEMENT

Lasement

660009

012

2001

1.1 This agreement relates to real property located in King County, Washington ("the Property") that is described as follows

> A portion of Government Lot 2, Section 7, Township 24 North, Range 6 East, W M, further described on Exhibit Nos 1,2, and 3 attached hereto.

TAX PARCEL Nos 0724069036 0724069040 0724069109

90 0724069036 0724069040 0724069108 0724069109

1.2 Grantors quitclaim to Grantee, without warranty: a permanent 25-foot wide easement on and across the Property ("the Easement") for construction, operation and maintenance of a railroad, underground utility lines and/or a recreational trail for use by the general public, SUBJECT TO that certain utility easement being granted to The Burlington Northern and Santa Fe Railway Company concurrently herewith Grantors intend to convey after acquired title, if any

3 The Easement bisects the Property and is legally described as follows

A PORIION OF GOVERNMENT LOT 2, SECTION 7, TOWNSHIP 24 NOR HI RANGE 6 EAST, W.M., IN KING COUNTY, WASHINGTON, FURTHER DESCRIBED IN EXHIBIT No. 4, ATTACHED HERETO

2 Construction Access

In the event of the construction of a recreational trail, Grantee temporarily may occupy that portion of the Property needed to construct the trail. Construction access shall not materially interfere with Grantors' use of the Property for their principal residence

3 Use of Easement Area

- 3.1 The easement area shall not be open for public use unless it is part of a continuous trail
- 3.2 Grantors shall continue to have the right to use and cross over the easement (1) for pedestrian access to and from various portions of their property, and (ii) for vehicular access in emergency situations, and with the County's permission when moving large objects. In addition, Grantor's shall continue to have the right to use the existing vehicular crossing over the right of way at M P 14+2367. Monohan, WA

Grantors shall have the right to construct an elevated roadway (subject to County approval for safety, which approval shall not be unreasonably withheld) provided that the clearance between the overpass and the surface of the easement is at least 10 feet or whatever is required for safe railroad operation should railroad service resume

Miscellaneous

1

.

1 This agreement shall be binding upon, and inure to the benefit of, the heirs, successors and assigns of the parties herein

 \sim

4.2 Grantee shall indemnify and hold harmless (including from court costs and attorney's fees) Grantors and their assigns for personal injury or damage to property caused by Grantees, its employees, and its agents' sole negligence

GRANTORS 2001 012 5200994 HOWARD BUCK 00 Dated COL MaBUCK Dated GRANTEE KING COUNTY Bу lts. ervices Man 2000 Dated 437 SIATE OF WASHINGTON) S: Э COUNITY OF KING On this day personally appeared before me HOWARD F BUCK to me known to be the individual described in and who executed the within and foregoing instrument, and acknowledged to me that he signed and sealed said instrument as a free and voluntary act and deed for the uses and purposed therein mentioned day of lunus 2000 und and official seal this 🛃 Print Name NOTARY PUBLIC in and for the State of Washington, residing at K Contraction of the local division of the loc My commission expires

STALL OF WASHINGTON)

) ss

)

COUNTY OF KING

A STATE OF A STATE AND A STATE AND A STATE A ST

312 590499

1000

On this day personally appeared before me COLLEEN M BUCK to me known to be the individual described in and who executed the within and foregoing instrument, and acknowledged to me that she signed and sealed said instrument as a free and voluntary act and dged for the uses and purposed therein mentioned

GIVEN Linner, the hand and official seal this <u>14</u>^{TA} day of <u>11444 v1</u>, 2000 Brint Name <u>Av. A & THONSON</u> PUBLIC IN and for the State of Washington, residing at <u>Alle prin</u> My commission expires <u>4-20-C1</u>

STAFE OF WASHINGTON

COUNTY OF KING

On this day personally appeared before me David Preugs due t, to me known to be the <u>Property Scrutces Manager</u> of King County a political subdivision of the State of Washington, who executed the within and foregoing instrument, and acknowledged to me that he/she signed and scaled said instrument as a free and voluntary act and deed of said corporation for the uses and purposes therein mentioned

OIVEN under my hand and official seal this 13 day of

And a straight and the

Carol S nor ЮD

Print Name <u>Curol T. This imposer</u>) NOTARY PUBLIC in and for the State of Washington residing at Sec fac

My.commission expires 11-15-2000

هنگوید. مرکز مرکز مرکز مرکز

DESCRIPTION (PARCEL A)

Westerly 44 86 feet of that portion of Government Lot 2, Section 7, Township 24 North, Range 6 East, WM, in King County, Washington, described as follows

Beginning at the East quarter corner of said Section, Thence along the East line of said Section South 0°10' East 74 4 feet, Thence North 799 51" West 490 feet, Thence North 799 51" West 490 feet,

Thence North 68 30' West 182 60 feet to the TRUE POINT OF BEGINNING,

THENCE North 54° 30° west 44 85 feet, Thence North 54° 45° West 171 65 feet to an iron pipe marking the Easterly boundary of the John Rudstrom property as shown in the boundary line agreement in Volume 1402 of Deeds, in page 555, records of said county,

Thence along said boundary line North 10° 35' East 228 71 feet, more or less, to the Southerly line of the Issaquah-Redmond Road,

Thence Southeasterly along said road line to a point which is North 10° 35' East from the true point of beginning. Thence South 10° 35' West to the TRUE POINT OF BEGINNING.

TOGETHER WITH all upland and shore and soft the second class in tront thereof lying between the side lines of said tract extended Softherly.

SUBJECT TO an easement for road purposes 8 feet in width

A STATE AND A STATE AND A STATE

SUBJECT TO easements in favor of King County and the Burlington Northern and Santa Fe Railway Company

.....

A.L. 11111

i T T

. And the state of a state of

DESCRIPTION (PARCEL B)

The Easterly 44 86 feet in width of the Westerly 89 72 feet in width that portion of Government Lot 2, Section 7, Township 24 North, Range 6 East, WM, in King County, Washington, described as follows

Beginning at the East 14 quarter corner of said Section. Thence along the East line of said Section South 0°10' East 74 4 feet. Thence North 797 51* West 490 feet, Thence North 68° 30' West 132 60 feet to the TRUE POINT OF

BEGINNING,

THENCE North 68° 30[°] west 44 85 feet,

Thence North \$4° 45' West 171,65' feet to an iron pipe marking the Easterly boundary of the John Rudstrom property as shown in the boundary line agreement in Volume 1402 of Deeds, on page 555, records of King County, Washington,

Thence along said boundary line North 40° 35' East 228 71 feet, more or less, to the Southerly line of the Issaquah-Redmond Road.

Thence Southeasterly along said road line to a point which is North 10° 35' East from the true point of beginning, Thence South 10° 35' West to the TRUE POINT OF BEGINNING.

TOGETHER WITH all upland and shorelands of the second class in front thereof lying between the side lines of said tract extended Southerly,

SUBJECT TO an easement for road purposes 8 feet in width

SUBJECT TO easements in favor of King County and the Burlington Northern and Santa Fe Railway Company

A WAY WAY

EXHIBIT 3

DESCRIPTION (PARCEL C)

The Westerly 77 57 feet of the Easterly 110 28 feet in width of that portion of Government Lot 2, Section 7, Township 24 North, Range 6 East, W M, in King County, Washington, described as follows

Beginning at the Bast 14 quarter corner of said Section,

Thence along the East line of said Section South 04 10' East 74 4 fect, Thence North 79 51 West 490 feet,

Thence North 689 30' West 132,60 feet to the TRUE POINT OF

BEGINNING,

An and the first strike a strike and

ļ

THENCE North 68° 30° west 44 85 feet, Thence North \$4° 45' West 171.65 feet to an iron pipe marking the Easterly boundary of the John Rudstrom property as shown in the boundary line agreement in Volume 1402 of Deeds, on page SS5, records of King County, Washington,

Thence along said boundary line North 10° 35' East 228 71 feet, more or less, to the Southerly line of the Issaquah-Reumond Road,

Thence Southeasterly along said road line to a point which is North 19° 35' East from the true point of beginning, Thence South 10° 35' West to the TRUE POINT OF BEGINNING,

TOGETHER WITH all upland and shorelands of the second class in front thereof lying between the side lines of said tract extended Southerly.

SUBJECT TO an easement for road purposes 8 feet in width

SUBJECT TO easements in favor of King Northern and Santa Fe Railway Company SUBJECT TO easements in favor of King County and the Burlington

......

.

and an arrive time

EXHIBIT 4 (page 1 of 3)

LEGAL DESCRIPTIONS FOR EASEMENT AREAS

That portion of the Northern Pacific Railway Company right of way within the following described Pacets A, B and C lying between parallel lines drawn 15 teet Northeasterly and 10 teet Southwesterly of the centerline of said right of way (not the centerline of the tracks) as shown on that map titled "East Lake Sammamish Trail" and given Map No 311-99, records of the King County Epgrager

Westerly 44 86 feet of that portion of Government Lot 2, Section 7, Township 24 North. Range 6 East, W M an King County, Washington, described as follows

Beginning at the East quarter comer of said Section, Thence along the East line of said Section South 0°10' Fast 74.4 fect. Thence North 79° 51' West 490 feet, Thence North 68° 30' West 132 60 feet to the TRUE POINT OF BECHNNING.

THENCE North 68º 30' west 44 85 feet,

PARCELA

Thence North 54° 45' West 171 65 feet to an iton pipe marking the Easterly boundary of the John Rudström property as shown in the boundary line agreement in Volume 1402 of Deeds, in page 555, records of said county,

Thence along said boundary line North 10° 35' East 228 71 feet, more of loss, to the Southerly line of the Issaquah-Redmond Road,

Thence Southeasterly along said road line to a point which is North 10° 35' Bast from the true point of beginning,

Thence South 10º 35' West to the TRUE POINT OF BEGINNING,

TOGETHER WITH all upland and shorelands of the second class in front thereof lying between the side lines of said tract extended Southerly,

SUBILCT TO an easement for road purposes 8 feet in width

EXHIBIT 4 (page 2 of 3)

The Fasterly 44,86 feet m width of the Westerly 8972 feet in width that portion of Government Lot 2, Section 7, Township 24 North, Range 6 East, W M, in King County, Washington, described as follows

Beginning at the East 1/2 quarter corner of said Section. I hence along the East line of said Section South 0°10' East 74.4 feet Fhence North 79° 51' West 490 feet

Thence North 68° 30° West 132 60 feet to the TRUE POINT OF BEGINNING,

THENCE North 68º 30' west 44 85 feet,

Thence North 54° 45' West 171,65 feet to an iron pipe marking the Easterly boundary of the John Rudstrom property as shown in the boundary line agreement in Volume 1402 of Deeds, on page 555, records of King County, Washington

Thence along said boundary line North 109 35 East 228/71 feet, more of tess, to the Southerly line of the Issaquah-Redmond Road,

Thence Southeasterly along said road line to a point which is North 10935 East from the true point of beginning,

Thence South 109 35' West to the TRUE POINT OF BEGINNING.

LÖGETHER WITH all upland and shorelands of the second class in front thereof lying between the side lines of said tract extended Southerly,

تر بر بر

SUBJECT TO an easement for road purposes 8 feet in width

And the first of the state of t

A DE LEVEL AND A DE LEVEL

1. S. S. S.

PARCEL

В

EXHIBIT 4 (page 3 of 3)

PARCEL C

A SALAN ALL TANDAN

201 U.S. 200 H

The Westerly 77 57 feet of the Easterly 110 28 feet in width of that portion of Government Fot 2; Section 7, Township 24 North, Range 6 East, W.M., in King County, Washington, described as follows

Beginning at the East 4 quarter corner of said Section, Thence along the East line of said Section South 0.4 10' East 74 4 feet,

Thence North 79"51' West 490 feet,

Ihence North 68° 30' West 132 60 feet to the TRUE POINT OF BEGINNING.

THENCE North 68° 30" west 44 85 feet,

Thence North 54° 45' West 171 65 feet to an iron pipe marking the Lasterly boundary of the John Rudstrom property as shown in the boundary line agreement in Volume 1402 of Deeds, on page 555, records of King County, Washington,

Thence along said boundary line North 109 35 East 228 71 feet, more or less, to the Southerly line of the Issaquah-Redmond Road,

Thence Southeasterly along said road line to a point which is North 10°35' East from the true point of beginning,

Thence South 109 35' West to the TRUE POINT OF BEGINNING,

FOGLTHER WITH all upland and shorelands of the second class in front thereof lying between the side times of said tract extended Southerly,

SUBJECT TO an easement for road purposes 8 feet in width

EXHIBIT 25




Lake Sammamish



Segment 2B Permit Submittal

Legend







for any general, spe but not limited to, I the information con map is prohibited e king\projects\site_projects\east_lake_samm_trail\apps\eIst_map_atlas_acquist_type_Seg2B.mxd ded on this map has been compiled by King County staff from not is subject to change without notice. King County makes no arrantes, express or implied, as to accuracy, completeness, or the use of such information. King County shall not be liable lai, indirect, incidental, or consequential danages including, it revenues or lost profits resulting from the use or misuse of ined on this map. Any sale of this map or information on this ept by written permission of King County. ned on this m ept by written ر r lost s map. A en permi

The informat a variety of :

0

100

November 21, 2016 200 300

Γ


400

500

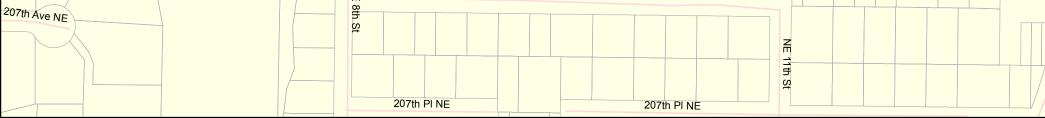




Legend







The information included on this map has been compiled by King County staff from a variety of sources and is subject to change without notice. King County makes no representations or warrantices, express or implied, as to accuracy, completeness, timeliness, or rights to the use of such information. King County shall not be lage for any general, special, indicet, incidental, or consequential damages including, but not limited to. lost revenues or lost profits resulting from the use or misuse of but not imited to. lost revenues and a sole of this map or information on this map is prohibited except by written permission of King County. rks\working\projects\site_projects\east_lake_samm_trail\apps\eIst_map_atlas_acquist_type_Seg2B.mxd

0

100


400

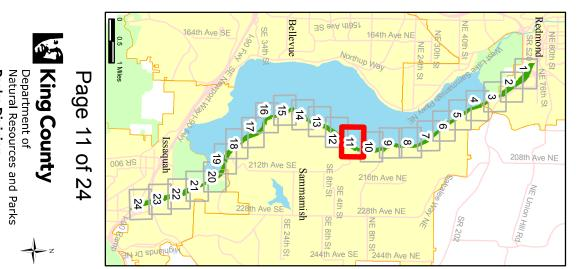
500

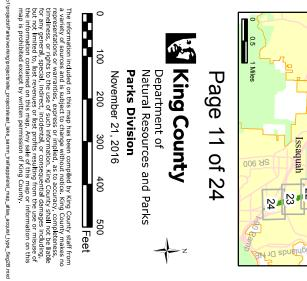




Legend








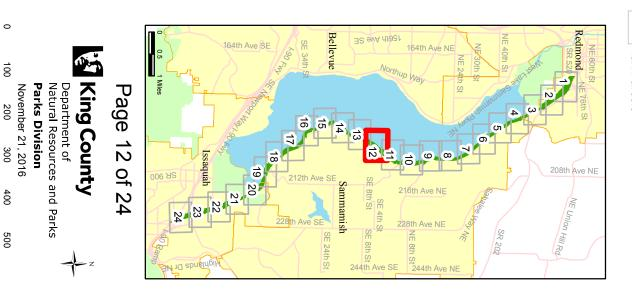


Historical Acquisitions East Lake Sammamish Trail **Railroad Right of Way**

Segment 2B Permit Submittal

Legend





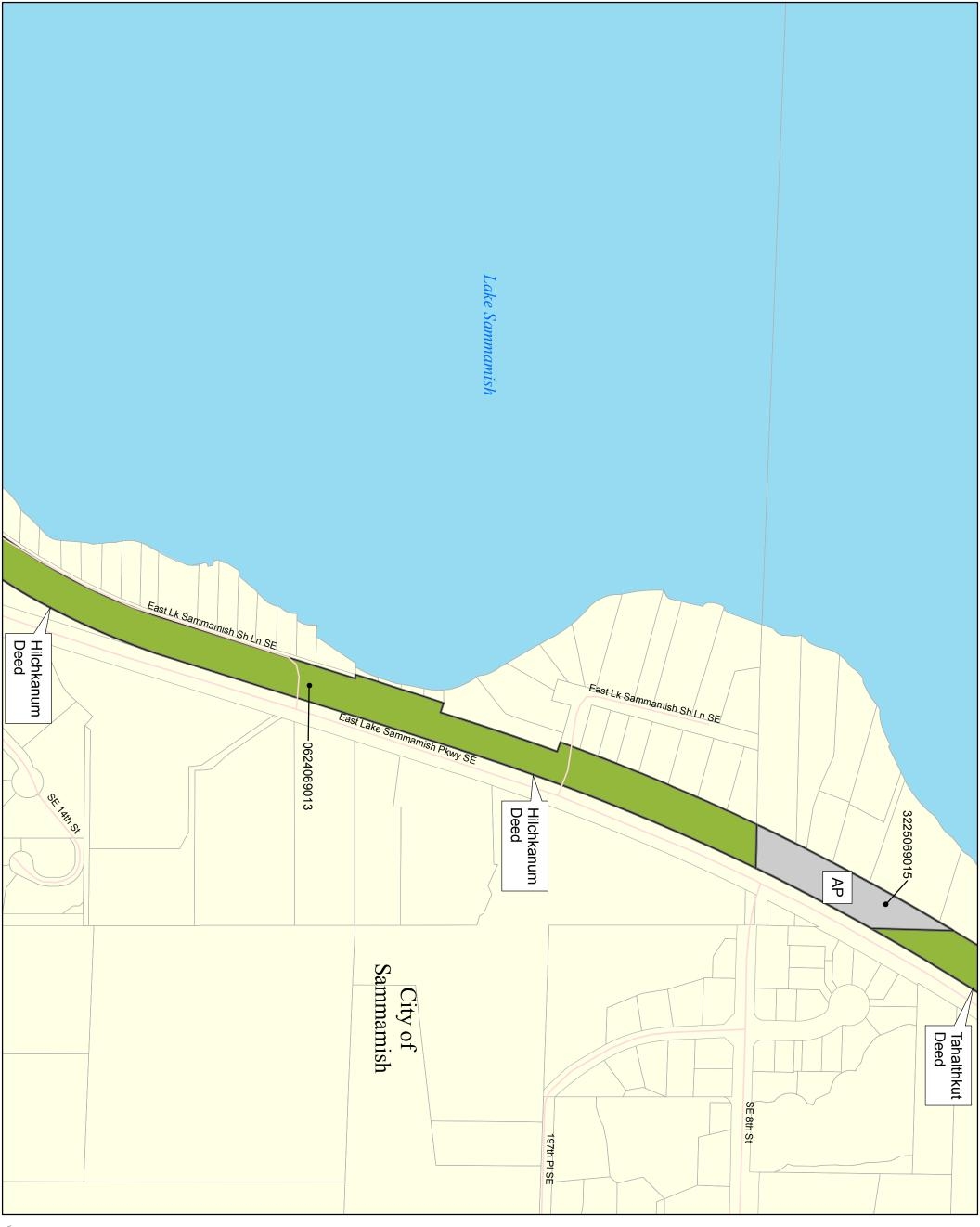
for any general, specia but not limited to, lost the information contair map is prohibited exce The informati a variety of s working to rojects take_projects to ast_lake_samm_trailtapps telst_map_attas_acquist_type_Seg2B.mxd ided on this map has been compled by King County staff from and is subject to change without notice. King County makes no arrantes, express or implied, as to accuracy, completeness, to the use of such information. King County shall not be liable jail, indirect, incidental, or consequential damages including, trevenues or lost profits resulting from the use or misuse of site revenues or his map or information on this ept by written permission of King County.

0

100

400

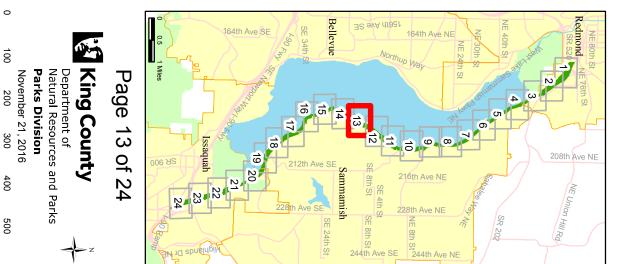
500





Legend





for any general, specia but not limited to, lost the information contair map is prohibited exce

working to rojects take_projects to ast_lake_samm_trailtapps telst_map_attas_acquist_type_Seg2B.mxd

ided on this map has been compled by King County staff from and is subject to change without notice. King County makes no arrantes, express or implied, as to accuracy, completeness, to the use of such information. King County shall not be liable jail, indirect, incidental, or consequential damages including, trevenues or lost profits resulting from the use or misuse of site revenues or his map or information on this ept by written permission of King County.

The informat a variety of s

0

100

400

Feet

500



East Lake Sammamish Trail


working to rojects take_projects to ast_lake_samm_trailtapps telst_map_attas_acquist_type_Seg2B.mxd



East Lake Sammamish Trail Railroad Right of Way Historical Acquisitions

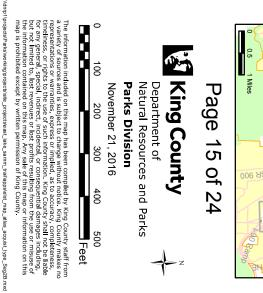
Segment 2B Permit Submittal

Legend



Tax Parcels










Legend



Tax Parcels






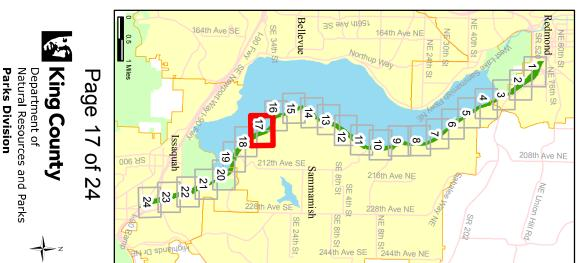


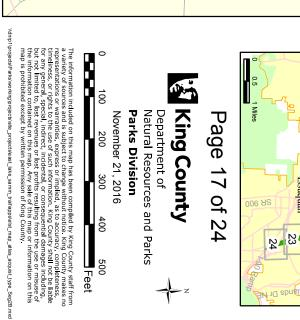
East Lake Sammamish Trail Railroad Right of Way Historical Acquisitions

Segment 2B Permit Submittal

Legend













Legend



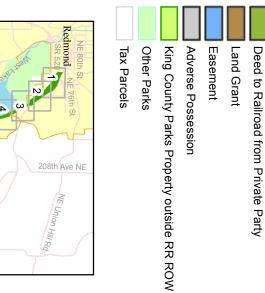


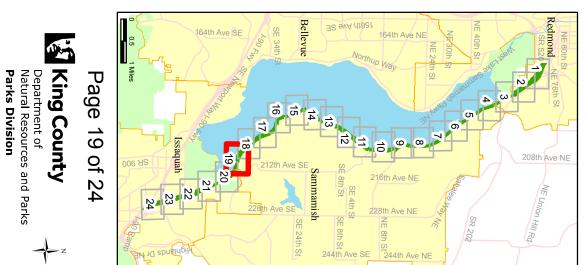






Legend





for any general, specia but not limited to, lost the information contai map is prohibited exce rking\projects\site_projects\east_lake_samm_trail\apps\eIst_map_atlas_acquist_type_Seg2B.mxd ded on this map has been compled by King County staff from nul is subject to change without notice. King County makes no parantes, express or implied, as to accuracy, completeness, to the use of such information. King County shall not be liable ial, indirect, incidental, or consequential damages including, it revenues or lost profits resulting from the use or misuse of inter do nthis map. Any sale of this map or information on this rept by written permission of King County.

The informat a variety of s

0

100

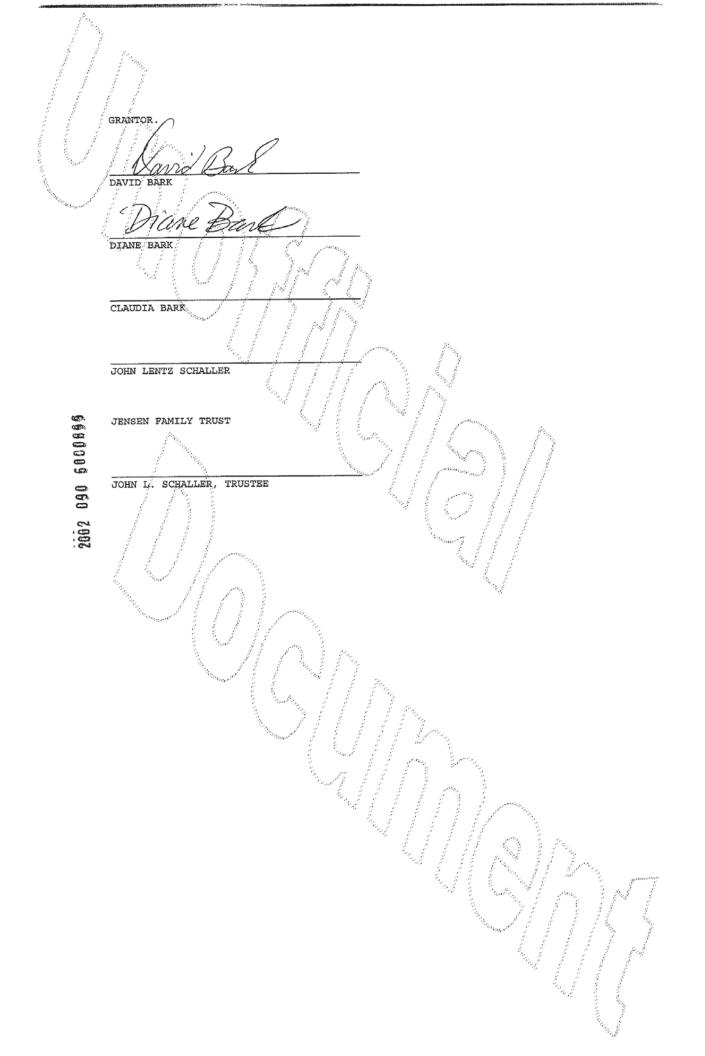
November 21, 2016 200 300


400


500

EXHIBIT 26

90600 WHEN RECORDED RETURN TO KING COUNTY OPEN SPACE 201 SOUTH JACKSON STREET #600 SEATTLE, WASHINGTON 98104 E1908409 COUNTY, WA \$10,413.00 \$585,000 00 PAGE 001 OF 003 CHICAGO TITLE INSURANCE COMPANY 567950 STATUTORY WARRANTY DEED Dated AUGUST 16, 2002 THE GRANTOR JOHN L SCHALLER, AS SUCCESSOR TRUSTEE OF THE JENSEN FAMILY TRUST, DATED JUNE 8, 1977, AND JOHN LENTZ SCHALLER, A SINGLE PERSON, DIANE BARK, A SINGLE PERSON, DAVID BARK, A SINGLE 6000999 PERSON AND CLAUDIA BARK, A SINGLE PERSON. for and in consideration of TEN DOLLARS AND OTHER GOOD AND VALUABLE CONSIDERATION 11 095 CHICAGO TITLE INS 080 REF#510 in hand paid, conveys and warrants to 2002 KING COUNTY, A POLITICAL SUBDIVISION OF THE STATE OF WASHINGTON State of Washington the following described real estate situated in the County of KING Tax Account Number(s) THE ABBREVIATED LEGAL DESCRIPTION IS AS FOLLOWS. PARCEL A: A PORTION OF LOTS 1-4 & 18-58, BLOCK 9, VOL E PG 169, PARCEL B: A PORTION OF LOTS 36-40, BLOCK 7, VOL 3 PG 169; PARCEL C: A PORTION OF VACATED ILLINOIS AVE ADJOINING BLOCKS 6, 7 AND 9, VOL 3 PG 169; PARCEL D. A PORTION OF LOTS 1-10 & 17-27, BLOCK6, VOL 3 PG 169 TGW PTN VAC ST ADJ. PARCEL E. A PORTION OF LOTS 11-167, BLOCK 6, VOL 3 PG 169 TGW PTN VAC S. . . ST ADJ. SUBJECT TO EXCEPTIONS SET FORTH ON ATTACHED EXHIBIT "B" AND BY THIS REFERENCE MADE A PART HEREOF AS IF FULLY INCORPORATED HEREIN. THE COMPLETE LEGAL DESCRIPTION IS LOCATED ON PAGE 2 AS EXHIBIT "A". TAX PARCELS: 357530 0591 APPROVED BY KING COUNTY 357530 0592 357530 0460 357530 0365 357530 0260 357530 0340 SEE ATTACHED SIGNATURE PAGE SWD/RDA/089







STATE OF WAGHINGTON Newsda COUNTY OF CLOUD SS I CERTIFY THAT I KNOW OR HAVE SATISFACTORY EVIDENCE THAT JOHN L. SCHALLER IS THE PERSON WHO APPEARED BEFORE ME, AND SAID PERSON ACKNOWLEDGED THAT HE SIGNED THIS INSTRUMENT, ON OATH STATED THAT HE WAS AUTHORIZED TO EXECUTE THE INSTRUMENT AND ACKNOWLEDGED IT AS TRUSTEE OF THE JENSEN FAMILY TRUST DATED JUNE 8, 1977 TO BE THE FREE AND VOLUNTARY ACT OF SUCH PARTY FOR THE USES AND PURPOSES MENTIONED IN THE INSTRUMENT U 302002, DATED : Borbaro NOTARY SIGNATURE PRINTED NAME. DRECHARA BENNETT 5 NOTARY PUBLIC IN AND FOR THE STATE OF MACHINGTON NEVAPA RESIDING AT 530 OW B. B.C. N. 15 2005 MY APPOINTMENT EXPIRES manat BARBARA E BENNETT tary Public, State of Nevada olnuncnt No 97-07051-1 nevore My Appl. Ex. nes Mar 15, 2005 STATE OF WASHINGT 660 6000899 SS COUNTY OF CONT ON THIS 30 DAY OF 2002 BEFORE ME, THE UNDERSIGNED, A NOTARY PUBLIC IN AND FOR THE STATE OF WASHINGTON, DULY COMMISSIONED AND SWORN, PERSONALLY APPEARED JOHN LENTZ SCHALLER KNOWN TO ME TO BE THE INDIVIDUAL (S) DESCRIBED IN AND WHO EXECUTED THE WITHIN INSTRUMENT AND ACKNOWLEDGED THAT HE SIGNED AND SEALED THE SAME AS HIS 2002 FREE AND VOLUNTARY ACT AND DEED, FOR THE USES AND PURPOSES HEREIN MENTIONED hanett adorda a NOTARY SIGNATURE . BENNETT PRINTED NAME: BAPEACA E NOTARY PUBLIC IN AND FOR THE RESIDING AT 530 0000 F WASHINGTON MY COMMISSION EXPIRES ON March 15 2002 BARBARA E BENNTTT Notary Public, State of Neverla Appointment No C. O'dul-1 My Appt For .. st . 35 STATE OF WASHINGTON SS STOR CALL MIL COUNTY OF BEFORE ME, THE ON THIS DAY OF , 20 UNDERSIGNED, A NOTARY PUBLIC IN AND FOR THE STATE OF WASHINGTON, DULY COMMISSIONED AND SWORN, PERSONALLY APPEARED DIANE BARK KNOWN TO ME TO BE THE INDIVIDUAL(S) DESCRIBED IN AND WHO EXECUTED THE WITHIN INSTRUMENT AND ACKNOWLEDGED THAT SHE SIGNED AND SEALED THE SAME AS HER FREE AND VOLUNTARY ACT AND DEED, FOR THE USES AND PURPOSES HEREIN MENTIONED. NOTARY SIGNATURE PRINTED NAME. NOTARY PUBLIC IN AND FOR THE STATE OF WASHINGTON RESIDING AT MY COMMISSION EXPIRES ON

STATE OF WASHINGTON SS COUNTY OF ON THIS DAY OF BEFORE ME, THE , 20 UNDERSIGNED, A NOTARY PUBLIC IN AND FOR THE STATE OF WASHINGTON, DULY COMMISSIONED AND SWORN, PERSONALLY APPEARED DAVID BARK KNOWN TO ME TO BE THE INDIVIDUAL (S) DESCRIBED IN AND WHO EXECUTED THE WITHIN INSTRUMENT AND ACKNOWLEDGED THAT HE SIGNED AND SEALED THE SAME AS HIS FREE AND VOLUNTARY ACT AND DEED, FOR THE USES AND PURPOSES HEREIN MENTIONED. NOTARY SIGNATURE PRINTED NAME : NOTARY PUBLIC IN AND FOR THE STATE OF WASHINGTON RESIDING AT MY COMMISSION EXPIRES ON oregon 2002 090 5000899 STATE OF WAR SS COUNTY OF ON THIS 38th DAY OF 2002 BEFORE ME, THE UNDERSIGNED, A NOTARY PUBLIC IN AND FOR THE STATE OF WASHINGTON, DULY COMMISSIONED AND SWORN, PERSONALLY APPEARED CLAUDIA BARK KNOWN TO ME TO BE THE INDIVIDUAL(S) DESCRIBED IN AND WHO EXECUTED THE WITHIN INSTRUMENT AND ACKNOWLEDGED THAT SHE SIGNED AND SEALED THE SAME AS HER FREE AND VOLUNTARY ACT AND DEED, FOR THE USES AND PURPOSES HEREIN MENTIONED. L. Schmidt NOTARY SIGNATURE PRINTED NAME: Dennette L. Schmidt NOTARY PUBLIC IN AND FOR THE STATE OF WASHINGTON OTLEGON RESIDING AT ELIGENCE OR MY COMMISSION EXPIRES ON MO +16,2005 W 18 200 OFFICIAL SEAL DENNETTE L. SCHMIDT NOTARY PUBLIC-OREGON COMMISSION NO. 345825 3 . 41 xpagec/rlm/4-9-97

STATE OF WASHINGTON COUNTY OF SS I CERTIFY THAT I KNOW OR HAVE SATISFACTORY EVIDENCE THAT JOHN L. SCHALLER IS THE PERSON WHO APPEARED BEFORE ME, AND SAID PERSON ACKNOWLEDGED THAT HE SIGNED THIS INSTRUMENT, ON OATH STATED THAT HE WAS AUTHORIZED TO EXECUTE THE INSTRUMENT AND ACKNOWLEDGED IT AS TRUSTEE OF THE JENSEN FAMILY TRUST DATED JUNE 8, 1977 TO BE THE FREE AND VOLUNTARY ACT OF SUCH PARTY FOR THE USES AND PURPOSES MENTIONED IN THE INSTRUMENT. DATED NOTARY SIGNATURE PRINTED NAME . NOTARY PUBLIC IN AND FOR THE STATE OF WASHINGTON RESIDING AT MY APPOINTMENT EXPIRES STATE OF WASHINGTON SS COUNTY OF ON THIS DAY OF BEFORE ME, THE 20 UNDERSIGNED, A NOTARY PUBLIC IN AND FOR THE STATE OF WASHINGTON, DULY 6000899 COMMISSIONED AND SWORN, PERSONALLY APPEARED JOHN LENTZ ACHALLER KNOWN TO ME TO BE THE INDIVIDUAL (S) DESCRIBED IN AND WHO EXECUTED THE WITHIN INSTRUMENT AND ACKNOWLEDGED THAT HE SIGNED AND SEALED THE SAME AS HIS FREE AND VOLUNTARY ACT AND DEED, FOR THE USES AND PURPOSES HEREIN MENTIONED. 080 NOTARY SIGNATURE 2002 PRINTED NAME: NOTARY PUBLIC IN AND FOR THE STATE OF WASHINGTON RESIDING AT MY COMMISSION EXPIRES ON STATE OF WASHINGTON SS COUNTY OF King DAY OF August ON THIS 2744 , 2002 BEFORE ME, THE UNDERSIGNED, A NOTARY PUBLIC IN AND FOR THE STATE OF WASHINGTON, DULY COMMISSIONED AND SWORN, PERSONALLY APPEARED DIANE BARK KNOWN TO ME TO BE THE INDIVIDUAL(S) DESCRIBED IN AND WHO EXECUTED THE WITHIN INSTRUMENT AND ACKNOWLEDGED THAT SHE SIGNED AND SEALED THE SAME AS HER FREE AND VOLUNTARY ACT AND DEED, FOR THE USES AND PURPOSES HEREIN MENTIONED. BONNIE YA NOTARY SIGNATURE PRINTED NAME: BONNIE Kloetsch NOTARY PUBLIC IN AND FOR THE STATE OF WASHINGTON RESIDING AT OF WASI 23.05 MY COMMISSION EXPIRES ON { NOTARY/RDA/09.

STATE OF WASHINGTON SS COUNTY OF 12109 ON THIS 27th DAY OF August , 20 OZ BEFORE ME, THE UNDERSIGNED, A NOTARY PUBLIC IN AND FOR THE STATE OF WASHINGTON, DULY COMMISSIONED AND SWORN, PERSONALLY APPEARED DAVID BARK KNOWN TO ME TO BE THE INDIVIDUAL(S) DESCRIBED IN AND WHO EXECUTED THE WITHIN INSTRUMENT AND ACKNOWLEDGED THAT HE SIGNED AND SEALED THE SAME AS HIS FREE AND VOLUNTARY ACT AND DEED, FOR THE USES AND PURPOSES HEREIN MENTIONED Bin IN US AND AZZA NOTARY SIGNATURE PRINTED NAME: BONNIE loct NOTARY PUBLIC IN AND FOR THE STATE OF WASHINGTON RESIDING AT Bothell MY COMMISSION EXPIRES ON WASHIN STATE OF WASHINGTON SŚ 6000899 COUNTY OF ON THIS BEFORE ME, THE DAY OF 20 UNDERSIGNED, A NOTARY PUBLIC IN AND FOR THE STATE OF WASHINGTON, DULY COMMISSIONED AND SWORN, PERSONALLY APPEARED CLAUDIA BARK KNOWN TO ME TO 080 BE THE INDIVIDUAL(S) DESCRIBED IN AND WHO EXECUTED THE WITHIN INSTRUMENT AND ACKNOWLEDGED THAT SHE SIGNED AND SEALED THE SAME AS HER FREE AND VOLUNTARY ACT AND DEED, FOR THE USES AND PURPOSES HEREIN 2002 MENTIONED. NOTARY SIGNATURE PRINTED NAME. NOTARY PUBLIC IN AND FOR THE STATE OF WASHINGTON RESIDING AT MY COMMISSION EXPIRES ON xpagec/rlm/4-9-97

CHICAGO TITLE INSURANCE COMPANY

EXHIBIT A

Escrow No. 567950

LEGAL DESCRIPTION

The land referred to is situated in the State of Washington, County of KING as follows

, and is described

EXLEGALE/RDA/0899

PARCEL A.

LOTS 1 THROUGH 4, INCLUSIVE, AND LOTS 18 THROUGH 58, INCLUSIVE, ALL IN BLOCK 9, INGLEWOOD, ACCORDING TO THE PLAT THEREOF, RECORDED IN VOLUME 3 OF PLATS, PAGE 169, IN KING COUNTY, WASHINGTON;

EXCEPT THAT PORTION THEREOF LYING WESTERLY OF THE EASTERLY MARGIN OF THE NORTHERN PACIFIC RAILROAD COMPANY RIGHT OF WAY, AS CONVEYED BY DEED RECORDED UNDER RECORDING NUMBER 305111.

PARCEL B.

THAT PORTION OF LOTS 36 THROUGH 40, BLOCK 7, INGLEWOOD ADDITION, ACCORDING TO THE PLAT THEREOF, RECORDED IN VOLUME 3 OF PLATS, PAGE 169, IN KING COUNTY, WASHINGTON, LYING WESTERLY OF THE WESTERLY MARGIN OF EAST LAKE SAMMAMISH PARKWAY N.E. (ISSAQUAH-REDMOND ROAD REV. NG. 2), EXCEPT THAT PORTION LYING WESTERLY OF THE EASTERLY MARGIN OF THE NORTHERN PACIFIC RAILROAD COMPANY RIGHT OF WAY, AS CONVEYED BY DEED RECORDED UNDER RECORDING NUMBER 305111.

PARCEL C:

ALL THAT PORTION OF ILLINOIS AVENUE (ALSO KNOWN AS 202ND AVENUE N.B.) AS SHOWN ON AND DEDICATED TO THE PUBLIC IN INGLEWOOD, ACCORDING TO THE PLAT THEREOF, RECORDED IN VOLUME 3 OF PLATS, PAGE 169, IN KING COUNTY, WASHINGTON, LYING SOUTHWESTERLY OF A LINE LOCATED 30 FEET (MEASURED PERPENDICULAR TO) SOUTHWESTERLY OF AND PARALLEL WITH THE CENTERLINE OF EAST LAKE SAMMAMISH PARKWAY N E., AS VACATED IN KING COUNTY SUBERIOR COURT CAUSE NUMBER 91-2-20802-6.

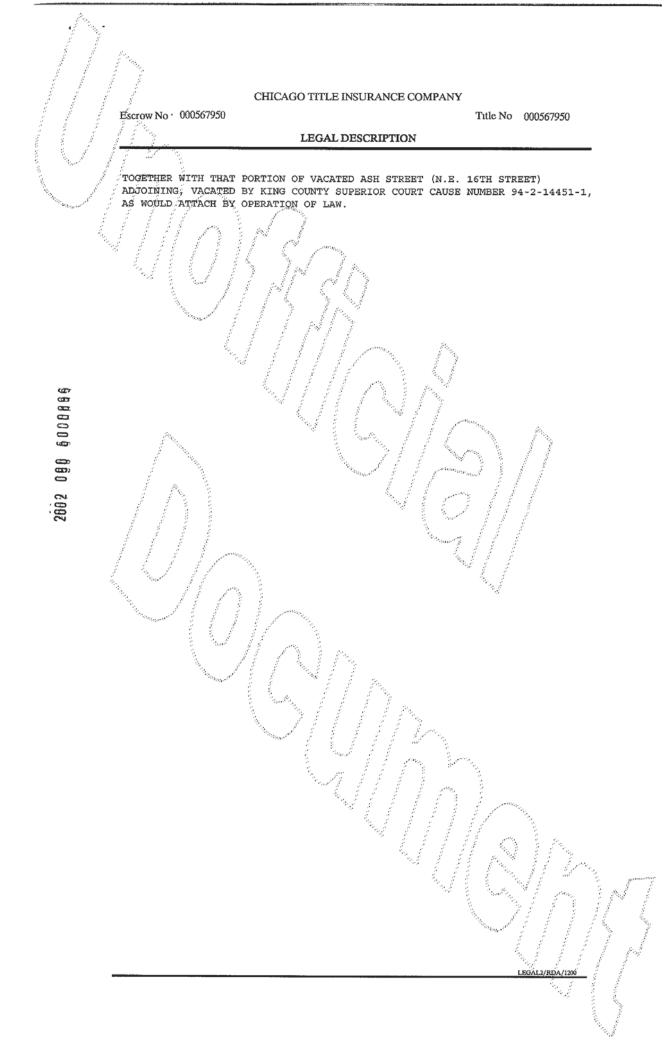
PARCEL D:

THAT PORTION OF LOTS 1 THROUGH 10 AND 17 THROUGH 27, BLOCK 6, INGLEWOOD, ACCORDING TO THE PLAT THEREOF, RECORDED IN VOLUME 3 OF PLATS, PAGE 169, IN KING COUNTY, WASHINGTON, LYING WESTERLY OF THE WESTERLY MARGIN OF EAST LAKE SAMMAMISH PARKWAY N.E (ISSAQUAH-REDMOND ROAD REV. NO. 2); EXCEPT THAT PORTION LYING WESTERLY OF THE EASTERLY MARGIN OF THE NORTHERN PACIFIC RAILROAD COMPANY RIGHT OF WAY, AS CONVEYED BY DEED RECORDED UNDER RECORDING NUMBER 305111, AND EXCEPT THOSE FORTIONS CONVEYED TO KING COUNTY FOR ROAD PURPOSES BY DEEDS RECORDED UNDER RECORDING NUMBERS 625790, 983353, 983354 & 983355; AND EXCEPT THAT PORTION CONDEMNED FOR ROAD IN KING COUNTY SUPERIOR COURT CAUSE NUMBER 106364, AND EXCEPT THOSE PORTIONS RESERVED FOR ROAD BY KING COUNTY IN DEEDS RECORDED UNDER RECORDING NUMBERS 860989 & 2957937;

TOGETHER WITH THOSE PORTIONS OF VACATED ASH STREET (N.E. 16TH STREET) AND DEPOT STREET ADJOINING, VACATED BY KING COUNTY SUPERIOR COURT CAUSE NUMBER 94-2-14451-1, AS WOULD ATTACH BY OPERATION OF LAW.

PARCEL E:

THAT PORTION OF LOTS 11 THROUGH 16, BLOCK 6, INGLEWOOD, ACCORDING TO THE PLAT THEREOF, RECORDED IN VOLUME 3 OF PLATS, PAGE 169, IN KING COUNTY, WASHINGTON, LYING WESTERLY OF THE WESTERLY MARGIN OF EAST LAKE SAMMAMISH PARKWAY N.E. (ISSAQUAH-REDMOND ROAD REV. NO. 2); EXCEPT THOSE PORTIONS CONVEYED TO KING COUNTY FOR ROAD PURPOSES BY DEEDS RECORDED UNDER RECORDING NUMBERS 983354 & 983356; AND EXCEPT THAT PORTION RESERVED FOR ROAD BY KING COUNTY IN DEED RECORDED UNDER RECORDING NUMBER 769006,




CHICAGO TITLE INSURANCE COMPANY Escrow No. 567950 EXHIBIT B SUBJECT TO EASEMENT AND THE TERMS AND CONDITIONS THEREOF: GRANTEE : KING COUNTY PURPOSE: TEMPORARY CONSTRUCTION EASEMENT AREA AFFECTED PORTION OF SAID PREMISES ADJOINING E. LAKE SAMMAMISH PARKWAY N.E RECORDED : NOVEMBER 23, 1993 RECORDING NUMBER: 9311231438 EASEMENT AND THE TERMS AND CONDITIONS THEREOF. GRANTEE PUGET SOUND POWER & LIGHT COMPANY PURPOSE ELECTRIC TRANSMISSION AND/OR DISTRIBUTION SYSTEM 6000866 AREA AFFECTED: PORTION OF SAID PREMISES ADJOINING E. LAKE SAMMAMISH PARKWAY N.E. RECORDED. DECEMBER 1, 1994 RECORDING NUMBER: 9412010277 080 EASEMENT AND THE TERMS AND CONDITIONS THEREOF: PURPOSE . INGRESS AND EGRESS AND RIGHT TO MAINTAIN SEWER LINE IN ITS EXISTING LOCATION AREA AFFECTED: PORTIONS OF PARCELS D AND E, AND OTHER PROPERTY RECORDED. JUNE 2, 1999 RECORDING NUMBER. 9906021961 EASEMENT AND THE TERMS AND CONDITIONS THEREOF PURPOSE UTILITIES AREA AFFECTED. PORTIONS OF PARCELS D AND E; AND OTHER PROPERTY RECORDED: OCTOBER 28, 1999 RECORDING NUMBER: 19991028001469 COVENANTS, CONDITIONS AND RESTRICTIONS CONTAINED IN INSTRUMENT: RECORDED . MAY 16, 1990 RECORDING NUMBER 9005161176 COVENANTS, CONDITIONS AND RESTRICTIONS CONTAINED IN INSTRUMENT. RECORDED: DECEMBER 13, 1991 RECORDING NUMBER 9112130857 EXHIBIT/RDA/0999

EXHIBIT 27





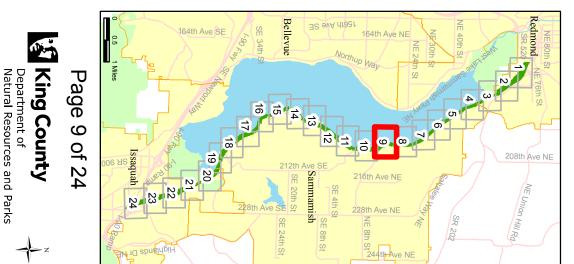


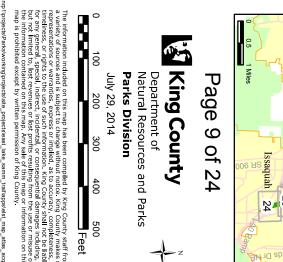
Court of Claims Plaintiff

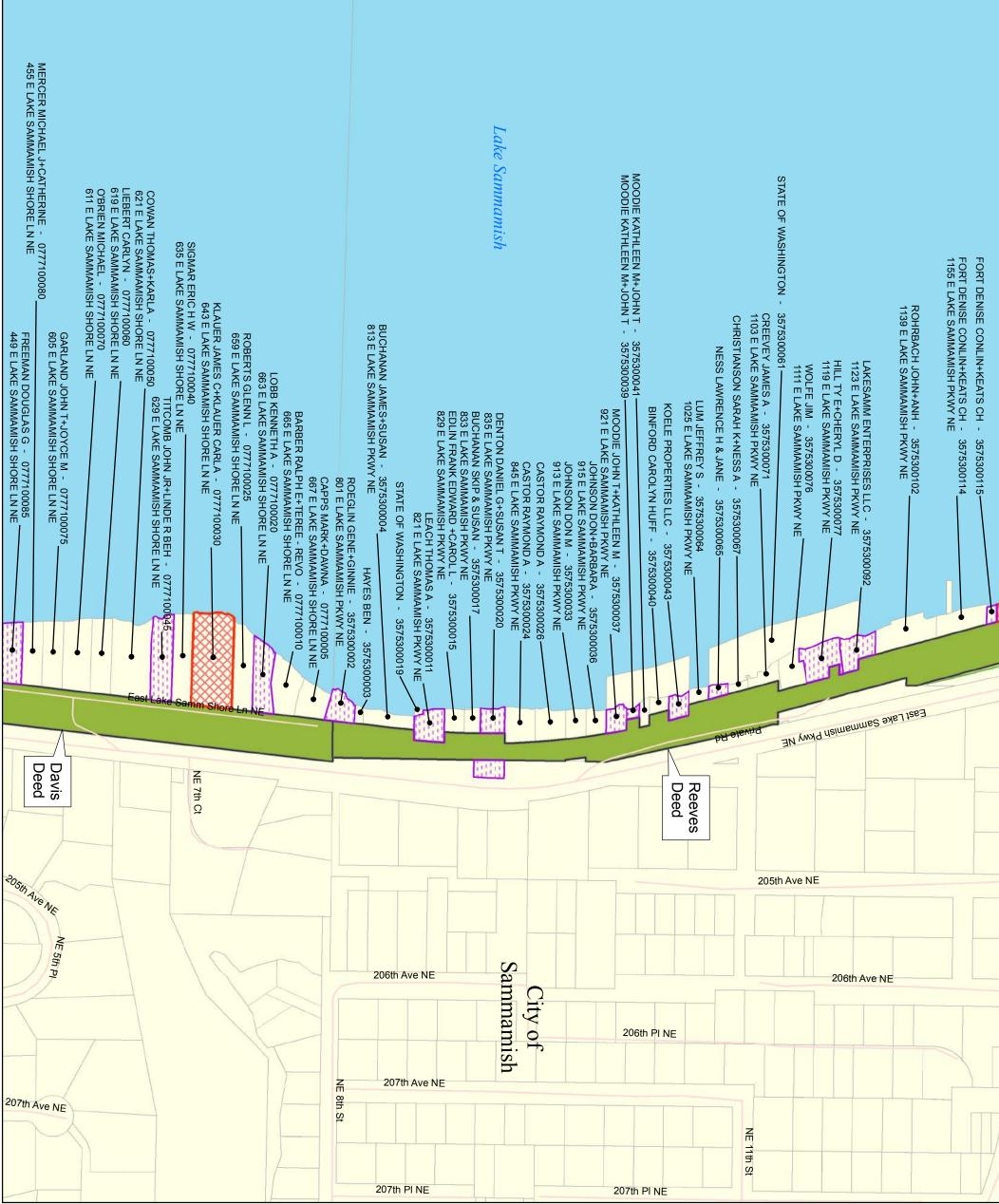
Special Use Permit

King County Parks Property outside RR ROW Other Parks


Tax Parcels











Adverse Possession

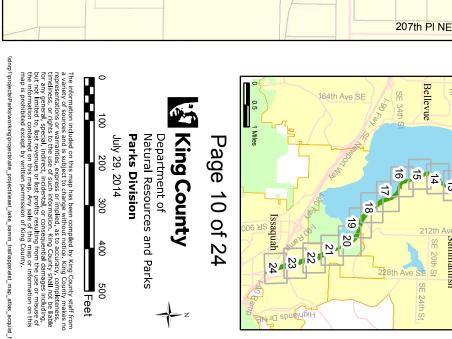
Court of Claims Plaintiff

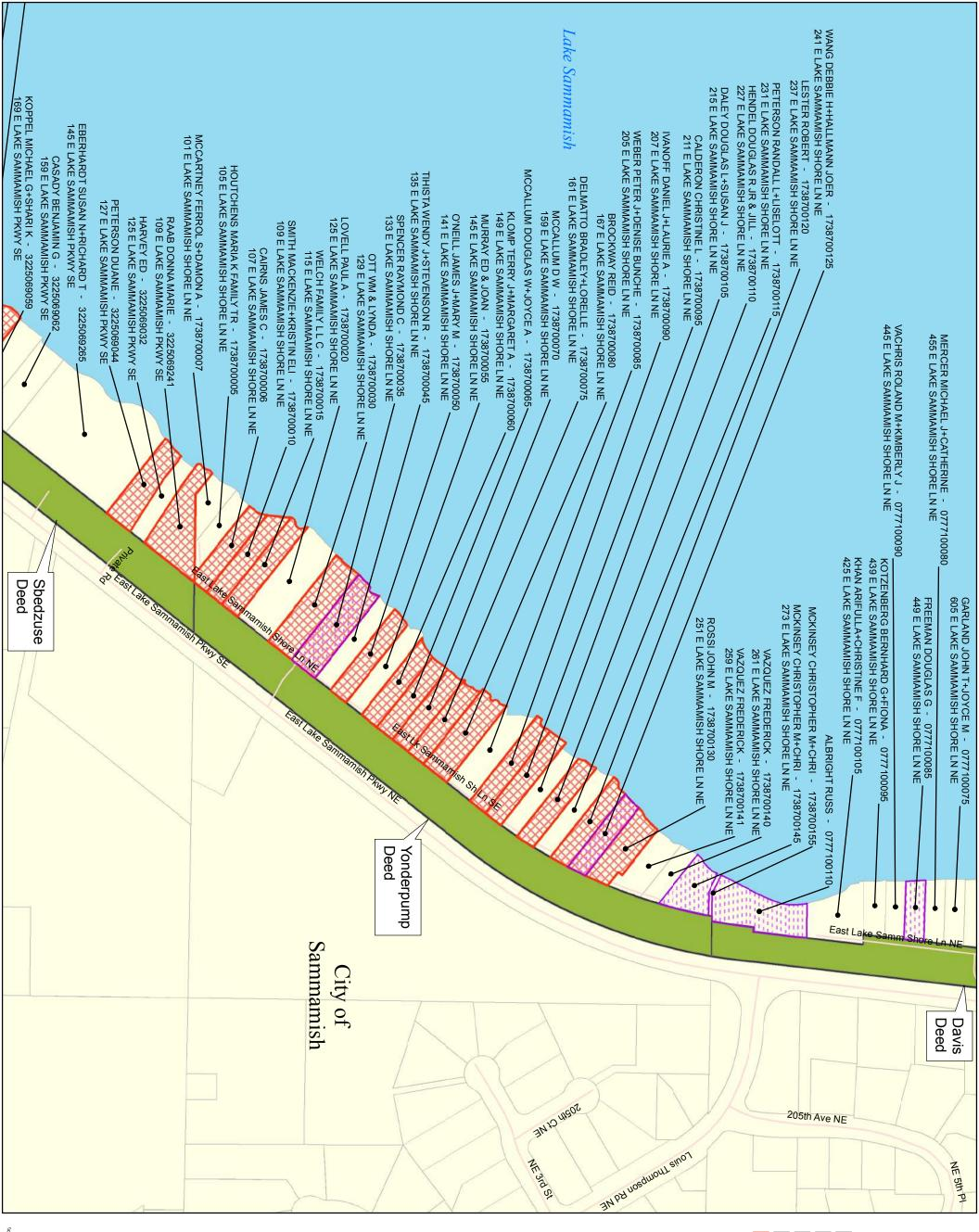
Special Use Permit

King County Parks Property outside RR ROW Other Parks


Tax Parcels









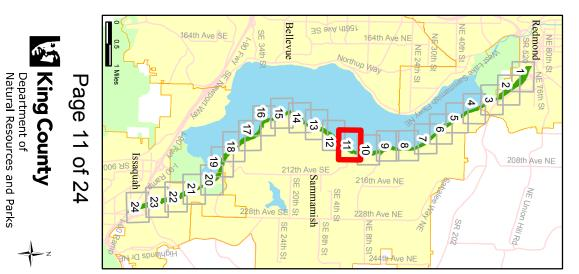


Court of Claims Plaintiff

Special Use Permit

King County Parks Property outside RR ROW
Other Parks

Tax Parcels



200

100

300

400

500 Feet **Parks Division**

July 29, 2014

arks\working\projects\site_projects\east_lake_samm_trail\apps\elst_map_atlas_acqu

normation. King County shall not be liable tail, or consequential damages including, works resulting from the use or misuse of ny sale of this map or information on this ission of King County.

compiled by King County ithout notice. King County



Historical Acquisitions East Lake Sammamish Trail Railroad Right of Way

Legend

Easement Deed to Railroad from Private Party Land Grant

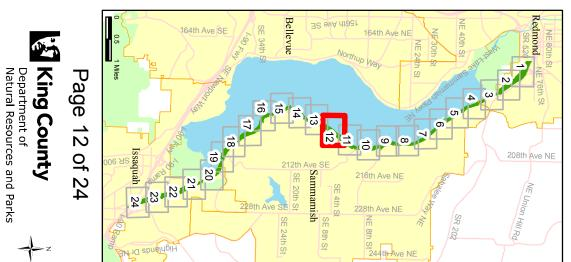
Adverse Possession

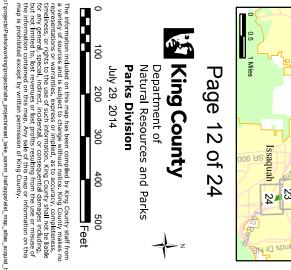
Court of Claims Plaintiff

Special Use Permit

King County Parks Property outside RR ROW Other Parks

Tax Parcels







Historical Acquisitions East Lake Sammamish Trail Railroad Right of Way

Legend

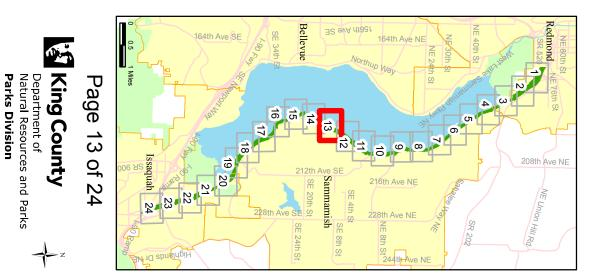
Easement Deed to Railroad from Private Party Adverse Possession Land Grant

Court of Claims Plaintiff

Special Use Permit

King County Parks Property outside RR ROW Other Parks

Tax Parcels



the information con map is prohibited e arks\working\projects\site_projects\east_lake_samm_trail\apps\elst_map_atlas_acq normation. King Country, completeness, incomparing Country shall not be liable table or consequential damages including, unoffs resulting from the use or misuse of my sale of this map or information on this ission of King Country. compiled by King County thout notice. King County

Π 200

100

300

400

Feet 500 July 29, 2014





Easement Deed to Railroad from Private Party Land Grant

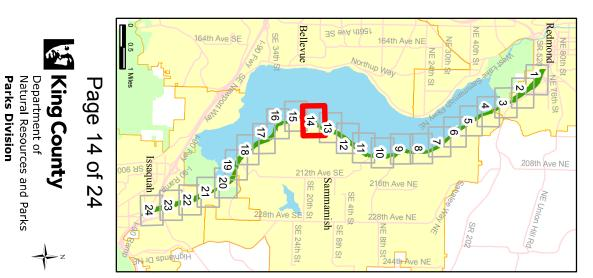
Adverse Possession

Court of Claims Plaintiff

Special Use Permit

King County Parks Property outside RR ROW Other Parks

Tax Parcels



but not limited to, I the information cor map is prohibited e arks\working\projects\site_projects\east_lake_samm_trail\apps\elst_map_atlas_acqu normation. King Country, completeness, incomparing Country shall not be liable table or consequential damages including, unoffs resulting from the use or misuse of my sale of this map or information on this ission of King Country. compiled by King County thout notice. King County

Π 200

100


300

400

Feet 500 July 29, 2014








- Court of Claims Plaintiff
- Special Use Permit
- King County Parks Property outside RR ROW Other Parks
- Tax Parcels








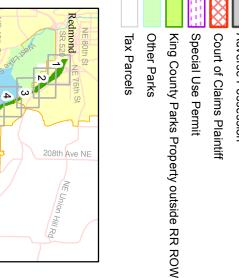




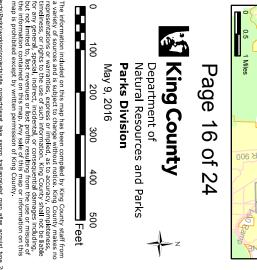
Legend












Parks\working\projects\site_projects\east_lake_samm_trail\apps\elst_map_atlas_acquist_type_201



East Lake Sammamish Trail Railroad Right of Way Historical Acquisitions

Legend



Court of Claims Plaintiff Special Use Permit

King County Parks Property outside RR ROW Other Parks

Tax Parcels



302nd PI SE

100

200

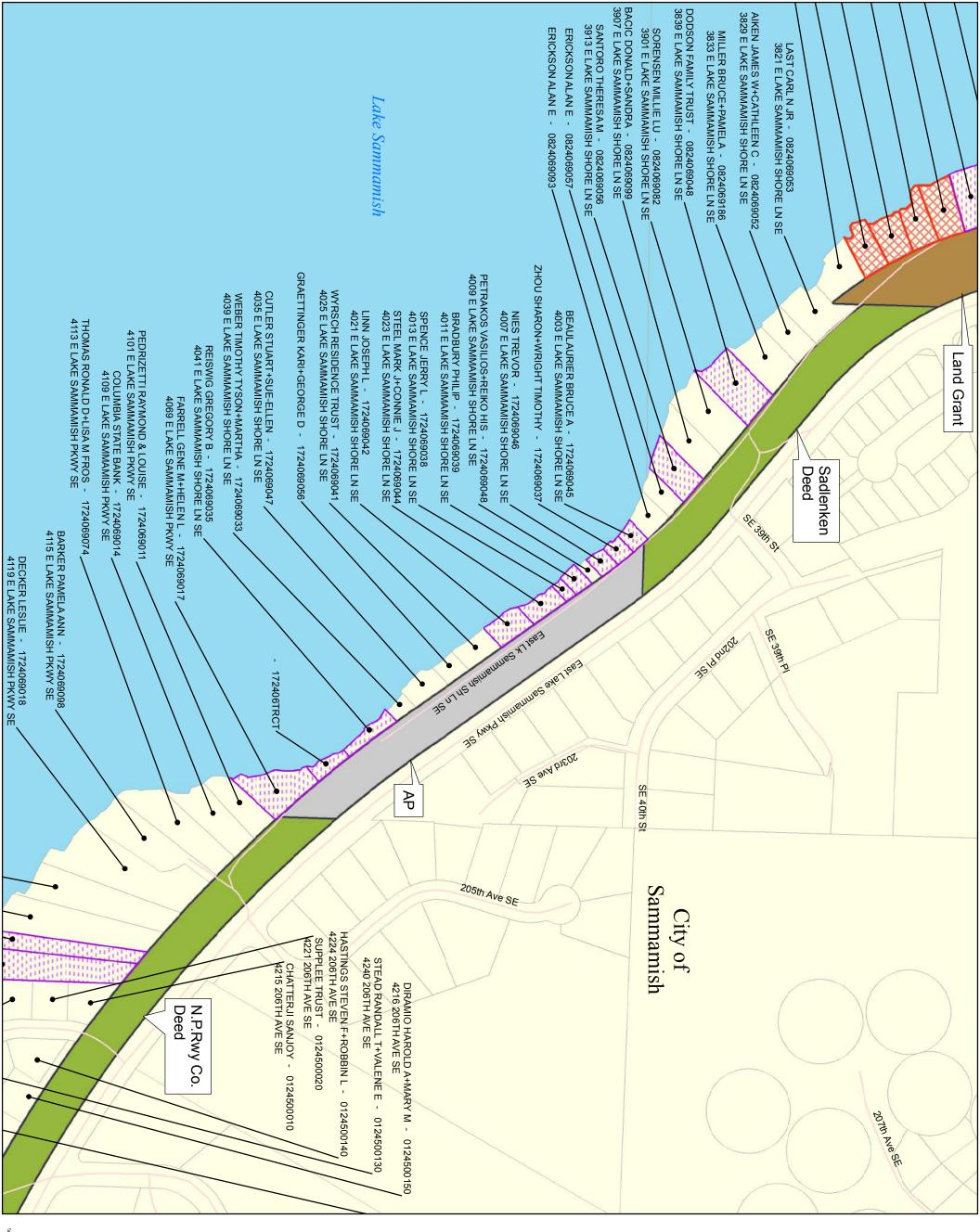
300

400

500 Feet


compiled by King County thout notice. King County July 29, 2014

Implied, as to accuracy, completeness, umplied, as to accuracy, completeness, or rights to the use of such information. King County shall not be lable for any general, special, indirect, incidental, or consequential damages including, but not limited to, lost revenues or lost profits resulting from the use or misuse of the information contained on this map. Any sale of this map or information on this map is prohibited except by written permission of King County.





Legend



Special Use Permit

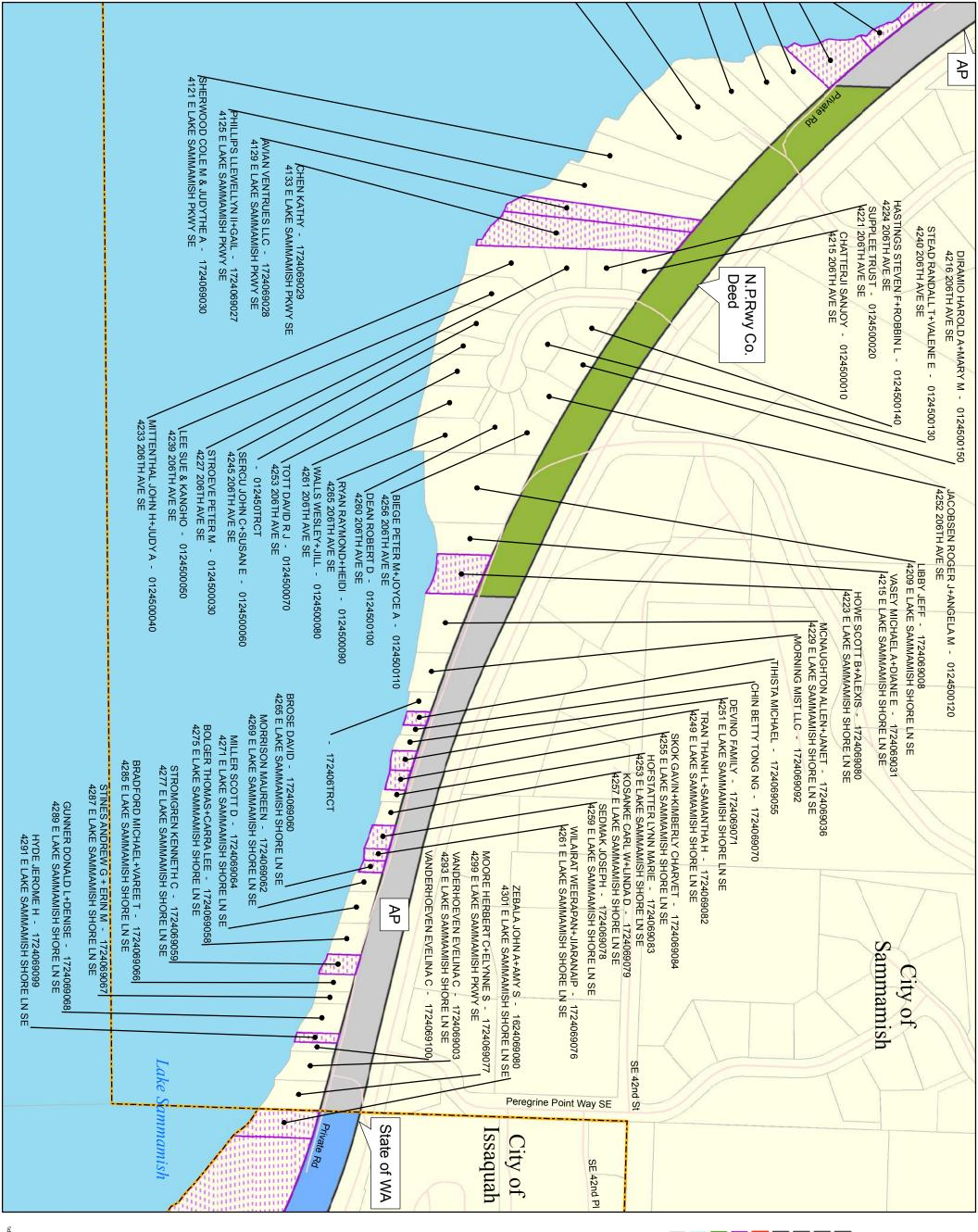
King County Parks Property outside RR ROW Other Parks

Tax Parcels






s\Parks\working\projects\site_projects\east_lake_samm_trail\apps\elst_map_atlas_acq



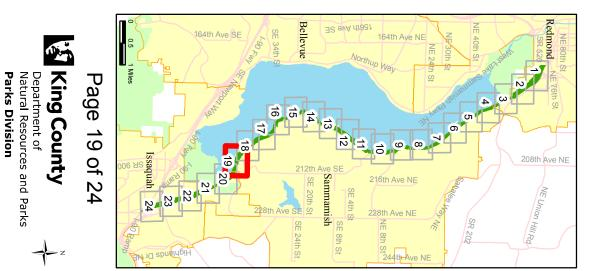


Legend



King County Parks Property outside RR ROW Other Parks

Tax Parcels



site_projects\east_lake_samm_trail\apps\elst_map_atlas in the second sec

Π 200

lled by King County notice. King County

100

300

400

Feet 500 July 29, 2014

EXHIBIT 28

East Lake Sammamish Master Plan Trail Inglewood Hill Parking Lot Title Reports

Prepared for

King County

Division of Capital Planning and Development Facilities Management Division, DES 201 South Jackson, Suite 700 Seattle, WA 98104

Contents

357530-0260-08

357530-0340-02

357530-0365-02

357530-0370-05

357530-0460-06

357530-0260-08

SUBDIVISION GUARANTEE

Guarantee No.: G-6329-000007871

Order No.: 01148-52093

Fee: \$500.00

Dated: January 08, 2016

Issued by

STEWART TITLE GUARANTY COMPANY

Stewart Title Guaranty Company (the "Company"), guarantees the County of King and any City within which said subdivision is located in a sum not exceeding \$1,000.00 that, according to those public records which, under the recording laws, impart constructive notice of matters affecting the title to the land included within the exterior boundary shown on the map of the subdivision, the only parties having any record title interest in said land whose signatures are necessary, on the certificates consenting to the recordation of said map and offering for dedication any streets, roads, avenues and other easements offered for dedication by said map as referred to in the guarantee.

Signed under seal for the Company, but this Guarantee is to be valid only when it bears an authorized countersignature.

Countersigned by:

Authorized Countersignature

Stewart Title Company 18000 International Blvd, Suite 500 SeaTac, WA 98188 Agent ID: 470047





Matt Morris President and CEO

Cau

Denise Carraux Secretary

Guarantee Serial No.

G-6329-000007871

In writing this company please address it at P.O. Box 2029, Houston, Texas 77252, and refer to the printed Serial Number.

SUBDIVISION GUARANTEE

Prepared by: Stewart Title Company 18000 International Blvd, Suite 500 SeaTac, WA 98188

Order Number: 01148-52093

Guarantee No.: G-6329-000007871

Effective Date: January 08, 2016 at 8:00 am

Customer Reference: Inglewood/Lake Sammamish

Premium: \$500.00 Sales Tax: \$47.50 Total: \$547.50

OWNERS: King County, a political subdivision of the State of Washington

LEGAL DESCRIPTION:

SEE EXHIBIT A ATTACHED HERETO

SUBJECT TO:

1. The property herein described is carried on the 2016 tax rolls as exempt; however, it will become taxable from the date of transfer to a taxable entity and subject to the lien of real property taxes for prior years, if any.

Tax Account No.: 357530-0260-08 Special charges for the year 2016 for said account number are not yet available nor payable until February 15, 2016.

Special charges for the year 2015 billed under said account number have been paid in full in the amount of \$687.05.

Note: King County Treasurer, 500 4th Avenue, 6th Floor Admin. Bldg., Seattle, WA 98104 (206) 296-7300 Web Address: http://webapp.metrokc.gov/kctaxinfo/.

- 2. Liability for sewer treatment capacity charges that may be assessed but not disclosed in the public records. Please contact the King County Capacity Charge Department for further information at 206-296-1450.
- 3. Notice of Water/Sewer Connection Charges, filed by Sammamish Plateau Water and Sewer District, and the terms and conditions thereof, but not limited to possible assessments recorded under Recording No(s). 20141201000778, 20150824000615, 20150824000616 and 20150824000617.
- 4. Please be advised that our search did not disclose any open deeds of trust of record. If you should have knowledge of any outstanding obligation, please contact the title department immediately for further review.
- 5. Any unrecorded leaseholds, right of vendors and holders of security interest on personal property installed upon said property, and right of tenants to remove trade fixtures at the expiration of the term.

6. Covenants, conditions, restrictions and easements, if any, in declaration of restrictions, and any amendments thereto:

Recorded:	May 16, 1990
Recording No.:	9005161176

 King County Agreement to Reconstruct Driveways following road improvement, and the terms and conditions thereof: Recorded: November 23, 1993

Recorded:	November 23, 1993
Recording No.:	9311231438

8. Easement and the terms and conditions thereof: Grantee: Puget Sound Power & Light Co. Purpose: Electric transmission system Affects: A strip 15 feet in width parallel with and adjoining the West margin of East Lake Sammamish Parkway N. E. on said premises and other property
Recorded: December 1, 1994
Recording No.: 9412010277

9. Terms and Conditions of the following:

Type of Document:	Deed of Right to Use Land for Public Recreation Purposes
Recorded:	April 5, 2006
Recording No.:	20060405001180
First Party:	King County, a political subdivision of the State of Washington
Second Party:	The State of Washington
(Includes other property)	-

- 10. Recording Number of the vesting deed herein is 20020906000899. (Includes other property)
- 11. Name and address of the taxpayer herein, according to King County Tax Rolls:

King County - Parks 201 South Jackson Street #700 Seattle, WA 98104

ps

SUBDIVISION GUARANTEE

Order Number: 01148-52093

Guarantee No.: G-6329-000007871

This Guarantee and the legal description given herein are based upon information supplied by the applicant as to the location and identification of the premises in question, and no liability is assumed for any discrepancies resulting therefrom. This report does not represent either a commitment to insure title, an examination of or opinion as to the sufficiency or effect of the matters shown, or opinion as to the marketability of title to the land.

EXHIBIT "A" LEGAL DESCRIPTION

Those portions of Lots 1 through 10, 18 through 21 and 23 through 27, Block 6, Inglewood, according to the plat thereof recorded in Volume 3 of Plats, page 169, records of King County, Washington, lying Westerly of the Westerly margin of East Lake Sammamish Parkway N. E. (Issaquah-Redmond Road Revision No. 2);

Except that portion lying Westerly of the Easterly margin of the Northern Pacific Railroad right of way as conveyed by deed recorded under Recording Number 3051111;

And except those portions conveyed to King County for road purposes by deeds recorded under Recording Numbers 625790, 983353, 983354 and 983355;

And except that portion condemned for road purposes in King County Superior Court Cause No. 106364;

And except those portions reserved for road by King County in deeds recorded under Recording Numbers 860989 and 2957937;

And together with those portions of vacated Depot Street adjoining, vacated by King County Superior Court Cause Number 94-2-14451-1, as would attach by operation of law.

Sammamish Plateau Water and Sewer Dist 1510 – 228th Avenue SE Sammamish, WA 98075



NOTICE OF ADOPTION OF CONNECTION CHARGE REGULAR SEWER LOCAL FACILITY CHARGES FOR SAMMAMISH PLATEAU WATER AND SEWER DISTRICT

Reference #'s: NONE

Grantor(s): Sammamish Plateau Water and Sewer District 1510 – 228th Avenue SE Sammamish, WA 98075

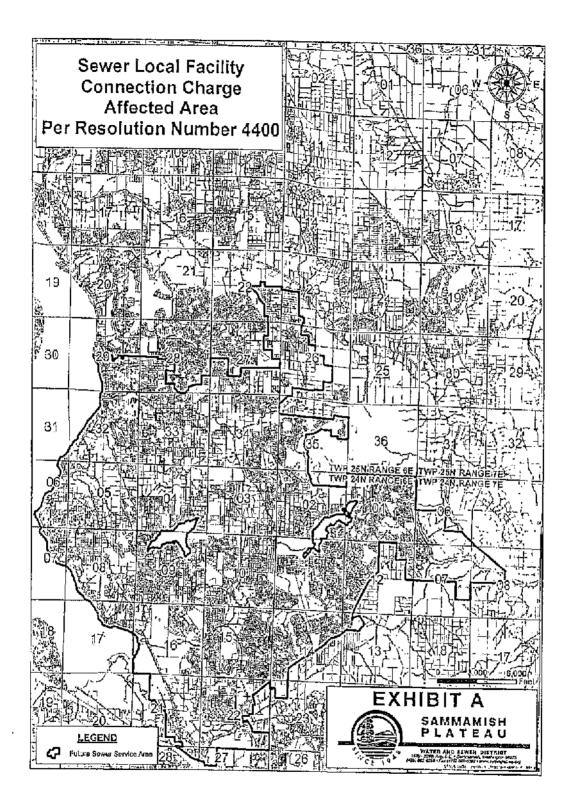
Grantec(s): The Public

Legal Description: Section ____, Township ___ North, Range ___ East Additional legal description is on page(s) _2__ of document in the form of a map.

Tax Parcel ID:

Notice is hereby given pursuant to RCW 65.08 that the Sammamish Plateau Water and Sower District Board of Commissioners on September 2, 2014 approved a Regular Sewer Local Facility Connection Charge by the adoption of Resolution Number 4400, affecting the property indicated on Exhibit "A" attached hereto.

These charges are due and payable when property owners seek to connect to or use the District's sewer system.



Sammamish Plateau Water and Sower District 1510 – 228th Avenue SB Sammamish, WA 98075



NOTICE OF ADOPTION OF CONNECTION CHARGE REGULAR WATER LOCAL FACILITY CHARGES FOR SAMMAMISH PLATEAU WATER AND SEWER DISTRICT

Reference #'s: NONE

Grantor(s): Sammamish Plateau Water and Sewer District 1510-228th Avenue SE Sammamish, WA 98075

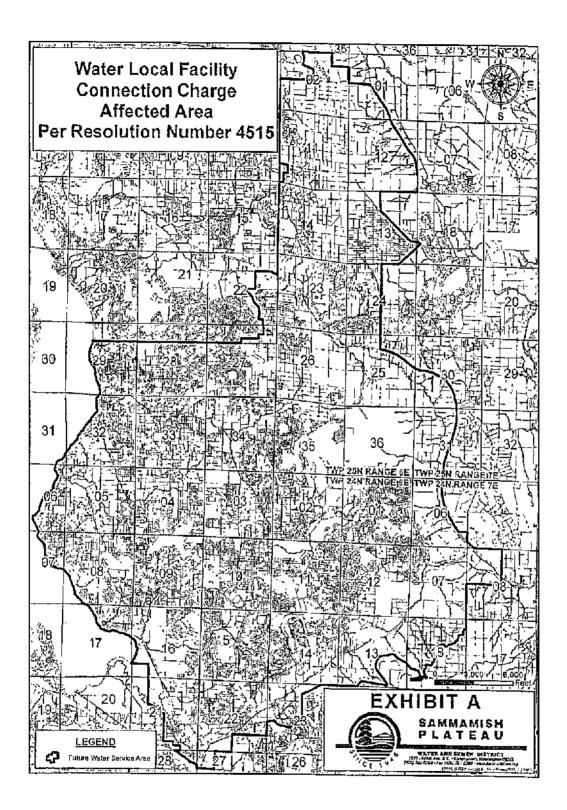
Grantee(s): The Public

Legal Description: Section ____, Township __ North, Range __ East Additional legal description is on page(s) _2 of document in the form of a map.

Tax Parcel ID:

Notice is hereby given pursuant to RCW 65.08 that the Sammamish Plateau Water and Sewer District Board of Commissioners on July 20, 2015 approved a Regular Water Local Facility Connection Charge by the adoption of Resolution Number 4515, affecting the property indicated on Exhibit "A" attached hereto.

These charges are due and payable when property owners seek to connect to or use the District's water system.



Sammamish Plateau Water and Sewer District 1510 – 228th Avenue SE Sammamish, WA 98075



NOTICE OF ADOPTION OF CONNECTION CHARGE SEWER GENERAL FACILITY CHARGES FOR SAMMAMISH PLATEAU WATER AND SEWER DISTRICT

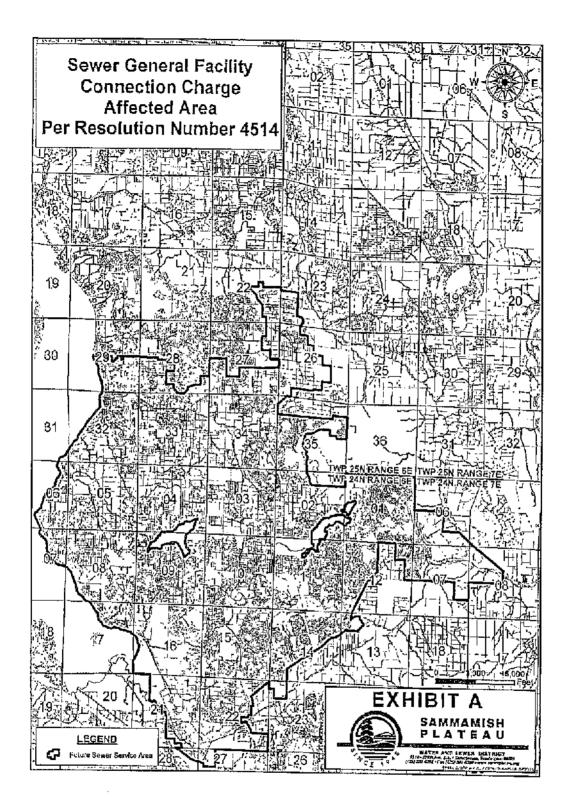
Reference #'s: NONE

- Grantor(s): Sammamish Plateau Water and Sewer District 1510 – 228th Avenue SF Sammamish, WA 98075
- Grantee(s): The Public
- Legal Description: Section ____, Township __ North, Range ___ East Additional legal description is on page(s) _2__ of document in the form of a map.

Tax Parcel ID:

Notice is hereby given pursuant to RCW 65.08 that the Sammamish Plateau Water and Sewer District Board of Commissioners on July 20, 2015 approved Sewer General Facility Connection Charges by the adoption of Resolution Number 4514 affecting the property indicated on Exhibit "A" attached hereto.

These charges are due and payable when property owners seek to connect to or use the District's sewer system.



. .

.

Sammanish Plateau Water and Sewer District 1510 – 228th Avenue SE Sammanish, WA 98075



NOTICE OF ADOPTION OF CONNECTION CHARGE WATER GENERAL FACILITY CHARGES FOR SAMMAMISH PLATEAU WATER AND SEWER DISTRICT

Reference #'s: NONE

Grantor(s): Sammamish Platcau Water and Sewer District 1510 - 228th Avenue SE Sammamish, WA 98075

Grantee(s): The Public

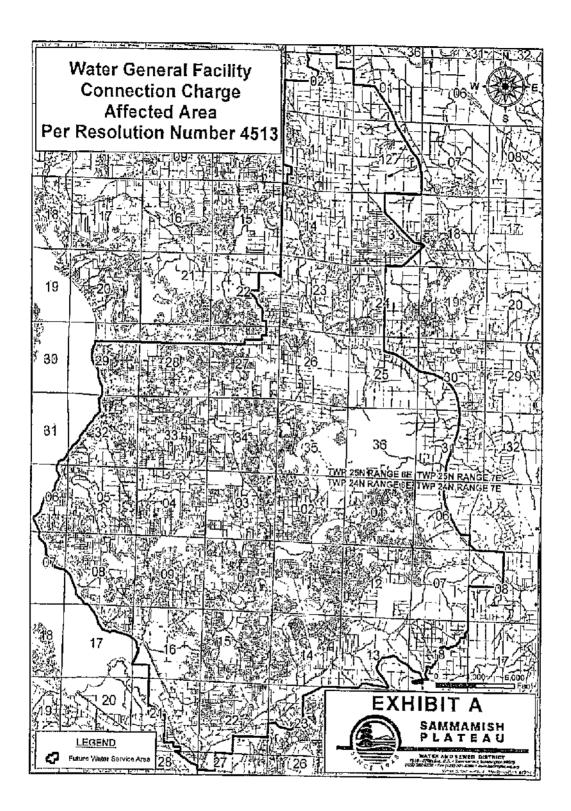
 Legal Description:
 Section _____, Township ___ North, Range ____ East

 Additional legal description is on page(s) ____ of document in the form of a map.

Tax Parcel ID:

Notice is hereby given pursuant to RCW 65.08 that the Sammamish Plateau Water and Sewer District Board of Commissioners on July 20, 2015 approved Water General Facility Connection Charges by the adoption of Resolution Number 4513, affecting the property indicated on Exhibit "A" attached hereto.

These charges are due and payable when property owners seek to connect to or use the District's water system.



.

.....

DESCRIPTION

Deglerrowd, Machington, Ferridor, recupies all of Loco 5 & 4 ward S.E. 4 of Jockier 20, T. 20, N.N. 8 E. M.N. Joing landy Missingdon Verriburg, 23w initial Asiat is the Such Bast Corner of said Section 29. 1.25. N.R. 6. E. M.M. All Streets, Avenues and Lets ure as chown, an plat.

DEBICATION.

Moir all Mart by these pro en: that we T. Paul Highwood val Alice M. Hatchinson his wife nd Jate L. Hyer and Emelon 5. Sycr. his wife, and C. Ingine Tagain (minurrial) agrees Diffee Tayota (annursia) ophers uppe ingets of the above described that do hereby clocker this Tab and do hereby clocker Tab and do hereby clocker to stract of the public hereou Wilson our hundes and Wilson our hundes and hiller 257 day of high A.D. 1980.

1. Poart Inderienson (Micent Marsiness (2) by J. Pourt Habertinesen her Attorney in fact 1. Castory Toha L. Ayer Newson Emolance B. Ayor UlwOn

by dater L. Myes Rer Hittorney in fact Chagene trapin (

HUTCHINSON AVER & ROLE AGENTS.

A Bear Survey

NAS

SAMMAMISH

TON

(0)

gradf

Sante of Re

a jar po

5

Acknowledginent.

Territory of Washington) County of Hing .7.6 This is

to correge class on the 234 day of July M. T. 1889, before me, a Notary Public in and for Whiteingtone Territory, duty come neisvaneed and sworn, personally appeared I. Mant Huschinson An appear vel I Paul Materierone, for himself and an estimation of fast for his wife, state of Katerbioson, and some I Steper for himself and be allowing to fast for his wife Enclose I. Sper, and o Fingene Chapter of for function of me known to be the individuale toscrifted in fand when exceedent Shir intermetet and actinowiedged Short Only signed and souled the Source for their free and rotanting act and dowl which respectively ан ара на и ински ински некриски некриски на на ара это and valuntary acts под decit of the said Minute Matchinon, and the said Instance I Ayar for the unos and gaugesso Vicrein mentioned.

Coven under my hand anot fi-cial seat this ve day of July A.D.1889.

H. Willie Cor Notary Public

HOTARIA 41-4-14 SEAL -*-

66/147850/2 50 A 72 / 2 A 94 at 1. See.

pto descripton

3051111 " a Munalit 1914g as last 1917 - 40°, 1814 - 8°, 810 1967 - 7°, 20 - 7°, 1904 - 7°, 87°, 81° 7 a. 81.52. e e signe a sign al a To be surrespin the year has the at program is a set

A the second of the second of

pto desciption

625790


1 MA SUL 14 03 A.20 (SCHARTBRANK SAP) / S (COMPANY 201 18 09 800 Title Loast Company & mapping In Search 10 County of Ming Acadou-mather-lines.

Al the provided in the local state of a set of the provided at the set of the set o

Rebut was habe Alexander Roud an rive corr soal haud as 15 groves als Jul 12, derestal

> осососос. 19.94 - 19.04 востосососос. 19.94 ани (вося веля востося)

ptr desugator



BEST COPY AVAILABLE

ptr Pesciptin

983354 ž1, 00 of Ling, grate of Vanhingten or tota 10-11-11-13-14 and 18 RUX 6 plat of A swinder field in the second of the second ann rea 13-29 by Janu's Alestra ber A I Sutherford SP 1 and 7 M ef 7 fm it fait difficht fan 10-27) ei y Grantas POSSIA 2.40 296 44

ptr description

983355 043338 J a traita an 19-94 b Fue 1-44 **Å** [¶]" fannty of Elig, state of faction 截蓬 e and Terrymali nethond hand t has i State is said to the set of the set

ptr desvijski

eators to cos 061068 tang 796 16, 1016 in the supe de of the 1748 sta Sans. for a Q QI I ging downty, a wontelgal SC Pattstoner corn. 麗山 sampall funder searching fleames (15.78. UN Swan and Jana Dog Sabb enr di di di northing or Linemaling, attue to oby gin the ting county, a oun gorn of the St of is petitionar aby and, hav began an eation in the sty antia court to condean. Appropriate and acquire title to the entia court to condean. Appropriate and acquire title to the ermon helein denut, this of noth affects the title is serin while in dent, this of noth affects the title is serin the posite purchase, to with for a public read, and the for a posite purchase, to with for a public read, and the lagest of denuty downlessoners of the duir directed the The province of factor thereby, the state the based of the time of time of the time of tim fatin be abrücknand. 1930 O I Pak 10, 1818 alerad H Lundin Altonney for Petilioner Alaska 244 Landla

NEST COPY AVAIL

disugeton

000/000

Nob 23-11

1et) Dix & Inclewhod XVP Lass Re to N.S. Ay, Co. and exters County Resa dud that we Senry George Las gomolfed Lare of the W Beography to entitle him real setate Geodea **全社会** 1 to a frait (ar


The information of the freedom of and the of K for in can be and freedom and by tirk of the statutes of the SN in cont sames intridued of and by to ap irst and angues the ad real estate hereinder decod subj to any and all appeals o or incal anoth now a light when (trease and) a freedom will K. Hanny C'waty Treasurer WILL H. Zaung C"usty Treasurer

Mr fine Christy Depusy John 3. Access? 1114 Srd Ace) (23) (Ashy in

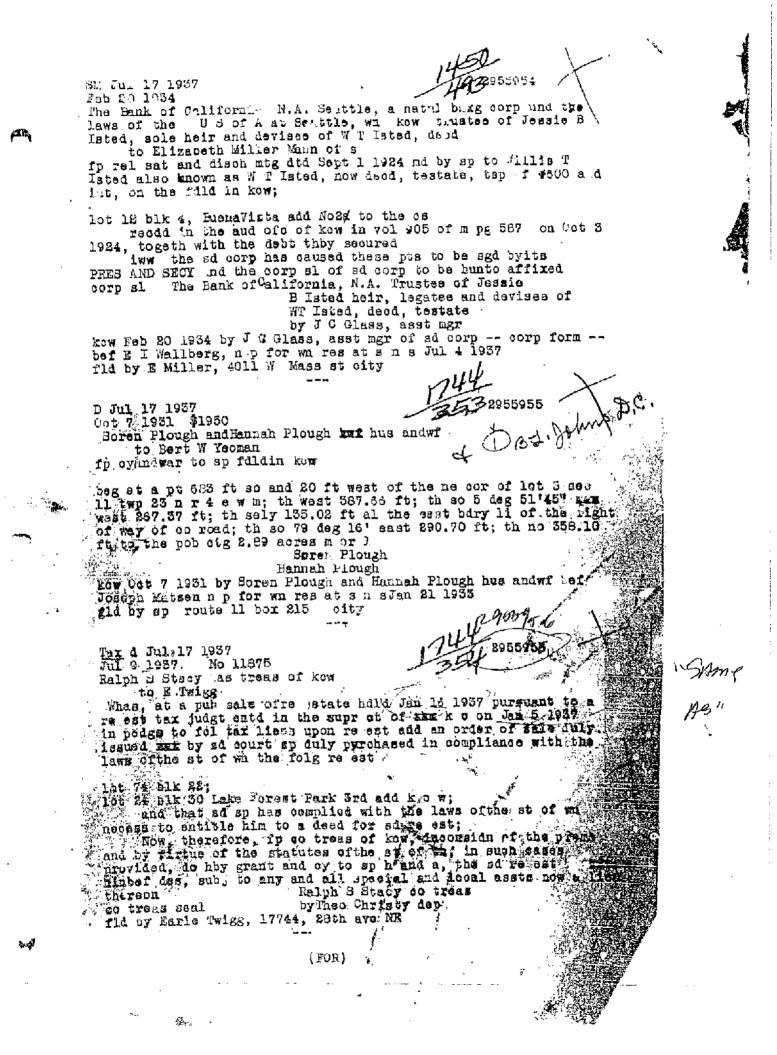
deuringition

860989

N



· · · · ·



JAN. 8.2016	12:11PM TITLE SUPPORT SERVIC	NC. 4888 P. 8/23	
,-19 N	995 13:07 PTTYS INFO ,	296 622 2911 P.002	
		UKIGINAL	
	FILE FILE	o	
	95 APR 12 PN		
1	SING COUNT		
2	의 가지 않는 것이 있는 것이 있는 것이 있다. 이 가지 않는 것이 있는 것 같은 것이 같은 것이 있는 것	Al fair	
3			
4	IN THE SUPERIOR COURT OF THE STATE OF WASSINGTON		
5		ING COUNTY	
6	RHEA BARK, Trustee of the		
	Jensen Family Trust,) RO. 94-2-14451-1	
7	Plaintiff,	STIPULATED JUDGHENT AND DECREE QUIETING TITLE	
B	Ψ.		
9	KING COUNTY, a Washington) (Clerk's Action Required)	
10	municipal corporation, and John Dos Property Owners 1-5,		
11	Defendants.		
12		, }	
13	THIS MATTER having come or	n regularly for hearing this day	
13	before the court, Plaintiff Jensen Family Trust having appeared		
15	by its attorney Larry Setchell of Larry Setchell, P.S.; Defendant		
CAPROS	King County being represented	by Norm Maleng, Prosecuting	
CUST17	Attorney, through Dennis C. Mel	Mahon, Senior Deputy Prosecuting	
CASH.	Attorney, as attorneys for Defi	andant King County and said	
P HOG	attorney having previously agra	eed to the entry of Findings of	
DISB	Fact and Conclusions of Law, and also agreeing to ontry of this		
CRIM	Decree and Judgment, and the court being fully advised in the		
ACCTG	premises; NOW, THEREFORE,		
EXH 23	IT IS HEREBY ORDERED, ADJUDGED, AND DECREED that judgment be		
24	entered establishing Plaintiff	's title to those portions of Ash	
25	Street (remumbered N.E. 15th S	treet) and Depot Street, as more	
26	fully shown and described in E	xhibit "A", attached hereto and	
	Stipulated Judgment and Decree Quisting Title -1-	CC. TO CLIENT P.O. Box 940 	

· _ ··· ptr Legal desigton ŧ

2

3

4

5

6

7

8

9

10

11

12

13

14

15

15

17

18

19

20

21

22

23

24

25

26

-1995 13:08

incorporated by reference, lying adjacent to Lots 16 and 17, Block 6, of the plat of Inglewood and to portion of Government Lot 2 of the Northwest quarter, Section 29, Township 25, Range 6, in fee simple, and quiating title in favor of Plaintiff in fee simple against any claim of Defendant King County. This Judgment is hinding on the parties without prejudice to the rights of anyone not a party to this action whose rights or claims do not derive from a party to this action.

DONE IN OPEN COURT this 12th day of April, 1995.

idge/Cenz Commissioner CHARLES V. JOHNSON

Presented by:

LARRY SETCEELL, P.S.

Bv Larry Setchell, WSBA #4659, Attorney for Plaintiff

Approved as to Form and Entry; Notice of Fresentation Waived; Consent to Final Rearing:

NORM MALENG, King County Prosecuting Actorney, Civil Division

Bγ

Dennis C. McMahon, WSBA #15838, Senior Deputy Prosecuting Attorney, Attorney for Defendant King County

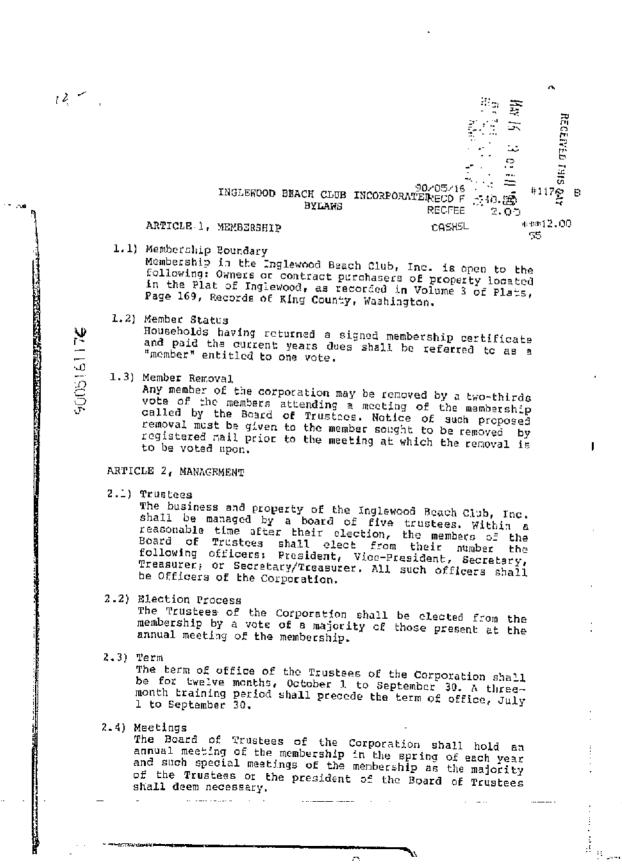
Stipulated Judgment and Decree Quieting Title -2-

LARRY SETCHELL, P.S. P.O. Box 940 Vision, Weshington 98070 206/292-9333

EXHIBIT A to Stipulated Judgment and Decree Quieting Title

All that portion of Government Lot 3, Section 29, Township 25, Range 6 Bast, W.M., including that portion of Ash Streat (N.B. 16th Streat) and Depot Street, lying casterly of the Burlington Northern Railroad Co. Right of Way, west and north of Block 6 of the Plat of Inglewood addition according to Plats thereof recorded in Volume 3 of Plat's, Page 169, Records of King County and lying Westerly of the west margin of East Lake Sammamish Parkway Northeast.

----- **-**



n

2.5) Voting

Bach member of the Board of Trustees shall possess one vote in matters that come before the Board. Four Members of the Board of Trustees must be present for voting matters. Three votes shall be required to carry a motion. At any meeting of the membership of the Corporation, each member so present shall be entitled to one vote. A majority shall be required to carry a motion.

0

2.5) Trustee Removal

Any Trustee may be removed from office by a two-thirds vote of the members attending a meeting of the membership called by the Board of Trustees. Notice of such proposed removal must be given to the Trustee sought to be removed by registered nail prior to the meeting at which the removal is to be voted upon. A Trustee shall be removed following two unexcused absences from meetings of the Board of Trustees.

2.7) Trustee Replacement

900516117₆

Any vacancy occurring on the Board of Trustees by reason of the death, resignation, or removal of a Trustee shall be filled by appointment by the remaining Trustees. Such appointee shall serve during the unexpired term of the Trustee whose position has become vacant.

5

÷.

2.8) Spending Limitation

The Board of Trustees shall limit their annual aggregate non-routing expenses, including but not limited to capital expenditures and legal expenses, to 25% of the prior years dues collections. Expenditures in excess of 25% must be approved by a two-thirds majority vote of paid members present at an annual or special meeting of the membership where written notice of the meeting is given to all paid excess non-routine expenditures.

ARTICLE 3, DUTIES OF OFFICERS

3.1) President

The President of the Board of Trustees shall supervise all activities of the Corporation; execute all instruments in its behalf; preside at all meetings of the Board of Trustees and of the membership of the Corporation; call such meetings of the membership as may be deemed necessary, other than the annual meetings of the membership; and perform such other duties usually inherent in such an office.

3.2) Vice-President

-...

The Vice-President of the Board of Trustees shall act in the President's absence, and perform other such tasks as the President may direct.



3.3) Secretary It shall be the duty of the Secretary of the Board of Trustees to keep all records of the Board of Trustees and of the Corporation, and perform other acts as the President may direct.

ω

C

3.4) Treasurer

The Treasurer shall receive and be accountable for all funds belonging to the Corporation; pay all obligations incurred belonging to the Corporation; pay all obligations incurred by the Corporation when payment is authorized by the Board of Trustees; maintain bank accounts in depositories designated by the Board of Trustees; and render periodic financial reports. The offices of Secretary and Treasurer may be combined in one office at the discretion of the Board of Trustees.

ARTICLE 4, DUES AND ASSESSMENTS

4.1) Authorization

9005161176

Dues and assessments must be authorized by the Bylaws. Changes in the annual dues amount and all special assessments must be authorized by a two-thirds majority vote of the paid members present at an annual or special meeting of the membership where written notice of the meeting is given to all paid members, disclosing the proposed dues amount or special assessment and the purpose for such action.

)

-- --

.....

4.2) Liability for Assessments

Bach Member shall deem to covenant and agree to pay a yearly assessment or charge in the spring of each year for the purpose of funding the Inglewood Beach Club, Inc. for the purposes specified in the Inglewcod Beach Club Artiples of Incorporation as approved by the Secretary of the State of Washington, June 24, 1965.

- 4.3) Initiation Fees There shall be no initiation fees with respect to new members.
- 4.4) Effect of Non-Payment of Assessment The Corporation reserves the right to suspend the enjoyment rights of any member in the beach, or other common property, for any period during which an assessment payable by the member remains unpaid.

~

4.5) Exempt Property
The following property subject to this declaration shall be exempt from the assessment charges, and liens created herein:
4.5.1) All common properties owned by the Corporation.
4.5.2) All properties dedicated to public use.
4.5.3) All properties exempted from taxation by the laws of the State of Washington, upon the terms and to the extent of such legal exemption.
ARTICLE 5, DISSOLUTION / SHARES PROGRAM

o

5.01)

The Inglewood Beach Club property (lots 14, 15, 16, 17, of block 4, Plat of Inglewood, as recorded in Volume 3 of Plats, page 169, records of King County, Wa.) commonly known as "the Beach", is set aside in perpetuity for the recreational use and enjoyment of the members of the Inglewood Beach Club.

5.02)

900516117₆.

The Inglewood Beach Club property (all that portion of lots 37, 38, 39, 40, and 1 (one), Block 52, Plat of Inglewood, as recorded in Volume 3 of Plats, page 169, in King County, Wa, lying southwesterly of Inglewood Hill Road) commonly known as "the Triangle" is set aside in perpetuity for the recreational use and enjoyment of the members of the Inglewood Beach Club.

)

Å

5.1) Dissolution

5.1.1)

Inglewood Beach Club Properties may be sold only if: :Inglewood Beach Club financial failure is imminent, a majority of members sign consent to sell documents, and a majority of members present at a special meeting where all members have been notified by mail of the time and purpose of the meeting, vote to sell the Inglewood heach club properties.

5.1.2)

Upon disbursement of Inglewood Beach Club assets, each member shall receive dissolution proceeds in proportion to the number of shares that have been awarded to the member as compared with the total number of shares awarded to all members during the previous five year period.

~ ~

5.2) Shares Program 5.2.1)Award one share for each year of dues paid in the last 5 years. 5.2.2) Award one share for each Annual Maeting attended in the last 5 years if the members dues have been paid. 5,2,3) Award five shares for each year of service as a Trustee during the last 5 years. Shares shall be awarded to trustees only if Trustee performance has been satisfactory as determined by a majority vote of the other Trustees serving on the same board. 5.2.4) All awarded shares are non-transferable and attach to the member property represented. 5.2.5) Current property owners may be awarded shares for paying prior years dues subject to the conditions, such as interest and penalty, as determined by the then-current 900516117e Board of Trustees, 5.2.6) New property owners may be awarded shares for paying prior years dues without penalty or interest, 5,2,7) Shares shall not be awarded for prior years dues payments once disbursement of inglewood Beach Club assets is undertaken. 5.2.8) All members may receive \$1.00 prior to the distribution of sale proceeds if it becomes legally expedient to do so. ARTICLE 6, AMENDMENTS 6.1) Amendment Requirements These Bylaws may be amended by a majority vote of the Corporation's members present at an annual or special meeting of the membership where written notice of the meeting discloses fully the content and purpose of such proposed amendment. 6.2) Amendment Submittals Bylaw amendments may be submitted by either (1) the Board of Trustees, or (2) a member if submitted with 5 other member signatures, in time for publication in the Spring Newsletter or notice associated with a special meeting. . . .

υ

COLUMN STR

Э

S cou

<u>a</u>.

CERTIFICATE OF AMENDMENT 10.000 The undersigned, being all of the Trustees of the Inglewood Beach Club. Inc., hereby certify that the foregoing are the 3rd, amended Bylaws adopted at the annual meeting of the membership of said corporation the 18th. Day of April, 1990 President Daniel M. Nelson Vice-President Bruce M. Evans Treasurer plie Paula S. Niecestro ΛĎ Secretary Nan Gordon AM Trustee Amy MacAulay State of Washington, County of King Signed or attested before me on this $\frac{15^{+44}}{1000}$ day of $\frac{1000}{10000}$ Beach by the Board of Trustees of the Inglewood Beach 1990 Club, Incorporated, Э NUMBER OF STREET 9005161176 N 30 84.94 by As Barnet Con OF WASPITE Notary Public in and for the State of Washington King County with account at Request of Inte INGLE 10000 BEACH CLUB Valoress Plo (DMO-U) <u>98053</u>

6

B ----

0

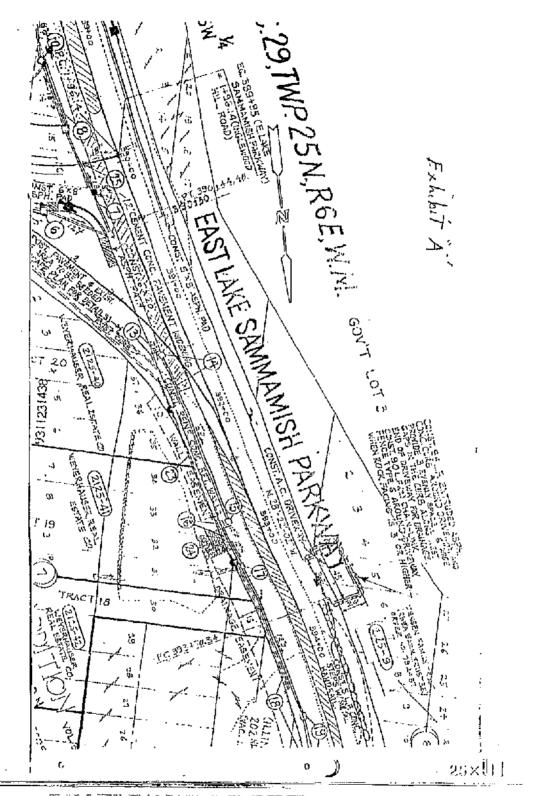
	wild open it incharts per services preserved the services of the services preserved the services of the servic	900-12-12 0
	Purcel 9 K/W 312	
	ACREASENT TO RECONSTRUCT DRIVEWAYS	
	KALEN MARK THUSTEE JENSEN FAMILY TRUST	
	basinafter called the ORANTOR, and King County, Washington, hereinsfilter called the ORANTER.	
	witnessata:	R.
	WILINGIAS, the URANION represents and wetterin that he is the owner (lenged, montaged) of their certain parcel of force described as follows:	
9311231433	These parliant of Loss I Hirough 10; 18 Unusuph 21; and, 23 through 27, in Mark 6 of Inglewood as per plat recorded in Volume 3 of Plats, Page 169, Recards of King County, 1715; Northersterly of the Northern Parlie Reliferati Company (Burlington Northern, Inc.) right of way, and Southweterly of the issequely Reduced Resistor, Read No. 2 (Bast Luke Samtusalah Parkway Northern); ALSO known as Northern Inglewood Unit Registor, Way, Shusto In the County of King, State of Washington.	ġ.
2112	WHEREAS, the ORANTEE & about to perform contain improvement work on EAST LAKE SAMMAMISH PARKWAY NORTHEAST.	
-	NOW, THERHEDRE, in considertiat of the promises, the GRANTOR hereby grants to the CIRANTEE by this agreement, the right to becaus synthemest and to work on the following described lead for the purpose of carrying on sold construction softwitten consistent with the purposes of the project:	e
	A style of fand 30 feet in width over the above downibed parcel of fand lying Westerly of and refacent to the Westerly fine of issa usb-Radmont Revision fload No. 2 (fast Late Sommen's) Farkwry Neutreut) lying between Boglicer's Station 393423, and Englacer's Station 393480, as surveyed by King County Survey No. 16-24-640).	
	ALL as could be the attached Exhibit "A."	
	Commune on area of 1,000 squate (act, or 0,04 acce, mans or less, ALL as noted on the massivel Exhibit "A," This optimizing shall remain in existence with such three or ORANTEE will have fully carried out the original construction necessary to complete the project. B), WITNESS WHIRBOR, the such CRANTOR(S) have become signed the day and year first above written.	
	D. BUTTAESE WHITEBOU, the still CRANTORISD has here bereated stands the day and year first above welter.	
	ORANTOR ORANTOR	
ξ	XATE OF WASHINGTON)	
ſ	Courty of Kino }	
	On this day personally apreased before me. Rhear Boerk.	
•	to not known to be the helividual(s) described in read who exceeded the additional Description instances and a	;
•	<u>SAE</u> signed the sourd as <u>04</u> free and voluntary act and could for the uses and purposes therein mentioned. Olives under my hand and offishil seel the day and year last above written.	
	Andra A Le bea	
	NUTARY PUBLIC is and for the State of Washington, residing at	
F	1991:0(1A) My opportunition capitress 3-1-9	
c		•

L

-

· -

--



5

ៅ ់ ប្រទេ

•

	and and a set of the s	
	DRIGIN PUGET POWER EASEMENT	ĄL
	PUGET ""BISE-TAX NOT-REQUIRES- FIGURER - Titing for factority-Division-	5000-1
	EASEMENT U	
	For and is consideration of One Coller (\$1.00) and other valuable consideration, the receipt of which is hereby exknowledged, JENCEN FAMILY TRUET, by RHEA BARK, TRUSTEE ("Graater" herein), hereby conveys and warrants to PUGET SOUND POWER & LIGHT COMPANY, a Washington corporation ("Grantee" herein), for the purposes hereinster set (oth, a perpetial essence) over, ut out, along, across and through the following described real property (the "Property" herein) in KING COUNTY, Washington.	00,03
	LOTS 1 TO 20 (INCLUSIVE), BLOCK 6, ANDLOTS 35 TO 40 (INCLUSIVE), BLOCK 7, INGLEWOOD ADDITION, ACCORDING TO THE PLAT RECORDED IN VOLUME 3 OF PLATS, PAGE 169, IN KING GOUNTY WASHINGTON, LYNA WESTERLY OF THE WEST MARDIN OF EAST LAKE BAMMAMISH PARKWAY NE., IN KING COUNTY WASHINGTON, LESS COUNTY ROADS AND LESS BURLINGTON NORTHERN RALWAY RIGHT OF WAY; TOGETHER WITH THAT PORTION OF 202ND AVE. 15 (FORMERLY ILLINDIS AVE) AS INDRATED ON THE PLAT OF INGLEWOOD, VOLUME 3 OF PLATE PAGE 169, RECORDS OF KING GEUNTY, WASHINGTON, WHICH UPON VACATION WELL SEVERT TO THE POLLOWING DEBCRIBED ABUTTING PREASES BY OPERATION OF LAW.	C1406500 I2/01/1994
	· Except as may be otherwise set forth herein Granico's rights shall be exercised upon that portion of the Property (the "Easement Ares" herein) described as follows: A-Right-Mwayfeet-in-width-havingfoet_of such-width-en-sach-side-of-a-centerline described as follows:	l¥ fü
52	A STRIP OF LAND 15 FEET IN WOTH LYING WITHIN THE ABOVE DESCRIBED PROPERTY, Being Parallel with and adjoining the West Margin of Gaid East Lake Sammamen Parkway Ne.	
5412010277	 Purpose. Granico shall itske the right to construct operate, maintain, repair, replace, improve, remave, onlarge and use one or more electric transmission and/or distribution systems over and/or under the Eastmont Area, together with all necessary or convention oppurtonances thereta, which may lockeds but are not fimited to the following: 	
541	a. Overhead factifiliar. Poins and/or towns with prosents, braces, guys and atchors; electric transmission and distibution lines; fiber optic cable, communication and signal lines; transformers, b. Underground factifilities. Underground factifilities, transformers, semi-burind and ground monitod isolities such as pads, transformers and evidences; allocation and transformers; semi-burind ang cound monitod isolities such as pads, transformers and evidences; allocation and iteration and signal. Area. Following the initial construction of all or a portion of its systems. Grantee may, from time to time, construct such additional facilities at a time; construct such additional facilities at a time; require facilities.	
	 Access. Cranice shall have the right of access to the Easement Area aver and across the Property to enable Granter to exercise its rights berounder. Grantee shell repsil or ressonably compensate Granter for any damage to the Property, including damage to reads, crops, criveways and forces caused by the exercise of such right of necess. 	
9.16 8.63	3. Easement Area Clearing and Usinternance. Granice shall have the right to cut, remove and clapese of any and all trust, trees and ther vegetation presently existing upon the Easement Area. Granice shall such ave the right to control, on a continuing basis and by any fordant and reasonable means, the establishment and grawth of bush, kees and other vegetation upon the Easement Area Which could, in the opticity of Granice, Interfere with the exercise of Granice's rights herein or create a hezer to Granice's systems.	
228:00 AK KTAG ORMERY AFCORDS DOZ PH 14 King Lonkey Religios (32 74	4. Trees Outside Externant Area. Grantse shall have the right in cut, trian, remove and dispose of any trees located on the Property outside the Essement Area which could, in Grantse's sole judgment, interfore with or create a factant to Grantse's sole judgment, interfore with or create a factant to Grantse's sole judgment, interfore with or create a factant to Grantse's sole judgment, interfore with or create a factant of the system's. Grantse shall, pitor to the example, of such signal which to give Grantse's sole judgment, interfore with or tracks a sessibility for the dynamic and the sole of the example. The provide a state of the example of the example of the system's of the dynamical provides of the example of the example of the dynamical provides and the provide of the example of the example of the dynamical provides and the provide of the example of the	
BEND AK KING King Lothur R	5. Granter's Lise of Esperiment Area, Granter reserves the right to use the Easement Area for any purpose Not inconsistent with the sights heroin granted, provided, that Granter shall not construct or maintain any building, atructure or other object on the Easement Area, and Granter shall do no blasting within 300 feet of Grantee's systems without Grantee's prior written consent.	
1 101-122-54	B. Internality. Grantes egrees to indemnify Granter (icm and egainst liability incurred by Granter as a result of Grantee's regigence in the exercise of the rights berein granted to Granten, but nothing berein shall require Grantee to Indemnify Granter for that portion of any such is billy diributable to the negligence of Granter or the negligence of Granter or the negligence of Granter.	
235-1021 K	FILED FOR RECORD AT REQUEST OF 780.32 6-09 Trensmission PINOT POWER JC/0407883-X01 FULM, ESTATE DEPARTICENT 268-1168120 FOL NOX 97034	
	LLLLADE, WASHINGTON 96009-9784 Attention: #10M Davig	

ı

7. Abandonment. The rights herein granted shall continue until such time as Graphee coases to use the Easement Area for a portion of five (5) successive years, in which event this easement shall terminate and all rights hereinder shall revert to Granton, provided, that no abandonment shall be doerned to have occurred by reason of Granton's follower to initially install its systems on the Easement Area within any period of time from the date hereof.

8. Successors and Ausights. Granics shall have the right to assign, a period problem/des intrafar any or all of its rights, benalts, privileges and phareats of singly in and under this estematic. Without limiting the generality of the bregoing, the rights and obligations of the parties shall intra to the benefit of and be binding upon their respective successors and estigate.

Doied the 21 31 day of November 10.94

GRANTOR moter **8**Y

STATE OF WASHINGTON) COUNTY OF

TERMINE A

1

9412010277

-430-Feethe

10

ţ

On this <u>21⁵¹</u> day of <u>1095m/55</u>, 19<u>90</u>, bolord me, a Notary Public in and for the State of Washington, C.Y. communicational and swarn, personelly apparent Rhea Bark, Trusten, for the Jensen Family Trust, who executed the within and foregoing instrument, and ecknowledged the sold instrument to be their free and voluniary act and doed as Trustees, for the Users with put first, there is mentioned. Witness my hand and official seal the devaluation of the State of the State of State of

94B So and for the Blate of Washington, 20 n oxplres <u>_//-/5-9</u>7 OF V (4) 941 (11 1 1 1

- A A A

-

Recording Requested By And When Recorded Mail To:

King County Water and Lands Resources Division Open Space Acquisitions Unit 201 South Jackson Street, Suite 600 Seattle, WA 98104



DEED OF RIGHT TO USE LAND FOR PUBLIC RECREATION PURPOSES

Grantor [Seller]: <u>King County, a political subdivision of the State of Washington</u> Grantee [Buyer]: <u>The State of Washington</u>. Legal Description (abbreviated): <u>Lots 1-4 & 18-58</u>, <u>Blk 9</u>, <u>Lots 36-40</u>, <u>Blk 7</u>, <u>Vac. Illinois Ave</u> <u>adjoining Blks 6, 7 and 9</u>, <u>Lots 1-10 & 17-27</u>, <u>Blk 6 & vac. St. adj.</u>, <u>AND Lots 11-15 Blk 6</u>, <u>Inglewood. Vol. 3</u>, <u>pg. 169</u>, Additional legal(s) on Page 4-5.

Assessor's Tax Parcel ID#: <u>357530-0591</u>, <u>357530-0592</u>, <u>357530-0460</u>, <u>357530-0365</u>, <u>357530-0376</u>, <u>357530-0365</u>, <u>357530-0376</u>, <u>357530-0365</u>, <u>357530-0365</u>, <u>357530-0365</u>, <u>357530-0365</u>, <u>357530-0365</u>, <u>357530-0365</u>, <u>357530-0365</u>, <u>357530-0365</u>, <u>357530-0365</u>, <u>357530-0376</u>, <u>357530-0365</u>, <u>357530-0376</u>, <u>357550</u>, <u>357</u>

Project [Area]: Lake Wildemess Trail Conversion.

The Grantor, <u>King County</u>, for and in consideration of monies coming in whole or in part from the Outdoor Recreation Account of the General Fund of the State of Washington and in fulfillment of terms of the Preject Agreement identified below, conveys and grants to the State of Washington individually and as the representative of all the people of the State, the right to use the real property described below forever for the outdoor recreation purposes.

Those purposes are described in the Project Agreement entered into between the Grantor and the State of Washington through the Interagency Committee for Outdoor Recreation entitled <u>Lake Wildemess Trail</u> Project Number <u>80-052A</u> signed by the Grantor on the <u>26th</u> day of <u>March</u>, 1980 and by the Interagency Committee on the <u>11th</u> day of <u>March</u>, 1980 and the application and supporting materials which are on file with the Grantor and the state in connection with the Project Agreement.

The Grantor will not make or permit to be made any use of the real property described in this deed, or any part of it, which is inconsistent with the right to use for public outdoor recreation herein granted unless the state, through the Interagency Committee for Outdoor Recreation or its successors, consents to the inconsistent use, which consent shall be granted only upon conditions which will ensure that other cutdoor recreation land of at least equal fair market value at the time of change of use and of nearly as feasible equivalent usefulness and location for the public

- 1 -

Deed of Right to Use Land for Public Recreation Purposes

recreation purposes for which state assistance was originally granted will be substituted in the manner provided in RCW 79A.25.100 for marine recreation land, whether or not the real property covered by this deed is marine recreation land. RCW 79A25.100 reads as follows:

"Marine recreation land with respect to which money has been expended under RCW 43.99.080 (recodified as RCW 79A.25.080) shall not, without the approval of the committee, be converted to uses other than those for which such expenditure was originally approved. The committee shall only approve any such conversion upon conditions which will assure the substitution of other marine recreation land of at least equal fair market value at the time of conversion and of as nearly as feasible equivalent usefulness and location."

The real property covered by this deed is described as follows:

ATTACHMENT "A", by this reference incorporated hereto and made a part hereof.

This deed shall in no way modify or extinguish the function of the Grantor under the Project Agreement, including the Grantor's functions to operate and maintain the land as set out in the Project Agreement.

ATIZU . 2006 Dated this BY:

-2 -

Deed of Right to Use Land for Public Recreation Purposes

SS.

ì

STATE OF WASHINGTON)

COUNTY OF KING

THIS IS TO CERTIFY that on this 3 day of AMUL, 2066, before me the undersigned Notary Public in and for the State of Washington, duly commissioned and sworn, personally appeared <u>Mark Isseacson</u>, to me personally known to be the <u>Division Director of Water and Land Resources Division</u> of King County, and that he/she executed the foregoing deed and acknowledged to me that he signed and sealed the same as the free and voluntary act and on eath stated that he was authorized to execute said instrument and that the seal affixed is the seal of said King County, Washington.

WITNESS my hand and official seal the day and year in this certificate first above written.



1eic OD.JEL Printed Name

Notary Public in and for the State of Washington, residing $\ln \underline{\models} \omega \underline{\leftarrow}$ County.

My Commission Expires: 6/30/06

-3 -

Deed of Right to Use Land for Public Recreation Purposes

ATTACHMENT "A"

BARK-JENSEN:

PARCEL A:

Lots 1 through 4, inclusive, and Lots 18 through 58, inclusive, all in Block 9, Inglewood, according to the plat thereof, recorded in Volume 3 of Plats, page 169, in King County, Washington;

EXCEPT that portion lying Westerly of the Basterly margin of the Northern Pacific Railroad Company right of way, as conveyed by deed recorded under Recording Number 305111.

PARCEL B:

That portion of Lots 36 through 40, Block 7, Inglewood, according to the plat thereof, recorded in Volume 3 of Plats, page 169, in King County, Washington, lying Westerly of the Westerly margin of East Lake Sammamish Parkway Northeast (Issaquab-Redmond Road Rev. No.2);

EXCEPT that portion lying Westerly of the Easterly margin of the Northern Pacific Railroad Company right of way, as conveyed by deed recorded under Recording Number 305111.

PARCEL C:

All that portion of Illinois Avenue (also known as 202nd Avenue Northeast) as shown and dedicated to the public in Inglewood, according to the plat thereof, recorded in Volume 3 of Plats, page 169, in King County, Washington, lying Southwesterly of a line located 30 feet (measured perpendicularly to) Southwesterly of and parallel with the centerline of East Lake Sammamish Parkway Northeast, as vacated in King County Superior Court Cause Number 91-2-20802-6;

PARCELD:

That portion of Lots 1 through 10 and 17 through 27, Block 6, Inglewood, according to the plat thereof, recorded in Volume 3 of Plats, page 169, in King County, Washington, lying Westerly of the Westerly margin of Fast Lake Sammamish Parkway Northeast (Issaquah-Redmond Road Rev. No. 2;

EXCEPT that portion lying Westerly of the Easterly matgin of the Northern Pacific Railroad Company right of way, as conveyed by deed recorded under Recording Number 305111;

-4 -

Deed of Right to Use Land for Public Recreation Parposes

AND EXCEPT those portions conveyed to King County for road purposes by deeds recorded under Recording Numbers 625790, 983353, 983354 and 983355;

AND EXCEPT that portion condemned for road in King County Superior Court Cause Number 106364;

AND EXCEPT those portions reserved for road by King County in deeds recorded under Recording numbers 860989 and 2957937;

TOGETHER WITH those portions of vacated Ash Street (Northcast 16th Street) and Depot Street adjoining, vacated by King County Superior Court Cause Number 94-2-14451-1, as would attach by operation of law.

PARCEL E:

That portion of Lots 11 through 16, Block 6, Inglewood, according to the plat thereof, recorded in Volume 3 of Plats, page 169, in King County, Washington, lying Westerly of the Westerly margin of East Lake Sammanish Parkway Northeast (Issaquah-Redmond Road Rev. No. 2);

EXCEPT those portions conveyed to King County for road purposes by deeds recorded under Recording Numbers 983354 and 983356;

AND EXCEPT that portion reserved for road in deed recorded under Recording Number 795006;

TOGETHER WITH that portion of vacated Ash Street (Northeast 16th Street) adjoining, vacated by King County Superior Court Cause Number 94-2-14451-1, as would attach by operation of law.

PARCEL F:

That portion of the South 50 feet of Government Lot 2, in Section 29, Township 25 North, Range 6 East, W.M., in King County, Washington, lying West of Issaquah-Redmond Road;

EXCEPT any portion lying Westerly of the Easterly margin of the Northern Pacific Railway Company right of way.

-5 -

357530-0340-02

SUBDIVISION GUARANTEE

Guarantee No.: G-6329-000007868

Order No.: 01148-52094

Fee: \$500.00

Dated: January 08, 2016

Issued by

STEWART TITLE GUARANTY COMPANY

Stewart Title Guaranty Company (the "Company"), guarantees the County of King and any City within which said subdivision is located in a sum not exceeding \$1,000.00 that, according to those public records which, under the recording laws, impart constructive notice of matters affecting the title to the land included within the exterior boundary shown on the map of the subdivision, the only parties having any record title interest in said land whose signatures are necessary, on the certificates consenting to the recordation of said map and offering for dedication any streets, roads, avenues and other easements offered for dedication by said map as referred to in the guarantee.

Signed under seal for the Company, but this Guarantee is to be valid only when it bears an authorized countersignature.

Countersigned by:

Authorized Countersignature

Stewart Title Company 18000 International Blvd, Suite 500 SeaTac, WA 98188 Agent ID: 470047





Matt Morris President and CEO

Cau

Denise Carraux Secretary

Guarantee Serial No.

G-6329-000007868

In writing this company please address it at P.O. Box 2029, Houston, Texas 77252, and refer to the printed Serial Number.

SUBDIVISION GUARANTEE

Prepared by: Stewart Title Company 18000 International Blvd, Suite 500 SeaTac, WA 98188

Order Number: 01148-52094

Guarantee No.: G-6329-000007868

Effective Date: January 08, 2016 at 8:00 am

Customer Reference: Inglewood/Lake Sammamish

Premium: \$500.00 Sales Tax: \$47.50 Total: \$547.50

OWNERS: King County, a political subdivision of the State of Washington

LEGAL DESCRIPTION:

SEE EXHIBIT A ATTACHED HERETO

SUBJECT TO:

1. The property herein described is carried on the 2016 tax rolls as exempt; however, it will become taxable from the date of transfer to a taxable entity and subject to the lien of real property taxes for prior years, if any.

Tax Account No.: 357530-0340-02 Special charges for the year 2016 for said account number are not yet available nor payable until February 15, 2016.

Special charges for the year 2015 billed under said account number have been paid in full in the amount of \$219.92.

Note: King County Treasurer, 500 4th Avenue, 6th Floor Admin. Bldg., Seattle, WA 98104 (206) 296-7300 Web Address: http://webapp.metrokc.gov/kctaxinfo/.

- 2. Liability for sewer treatment capacity charges that may be assessed but not disclosed in the public records. Please contact the King County Capacity Charge Department for further information at 206-296-1450.
- 3. Notice of Water/Sewer Connection Charges, filed by Sammamish Plateau Water and Sewer District, and the terms and conditions thereof, but not limited to possible assessments recorded under Recording No(s). 20141201000778, 20150824000615, 20150824000616 and 20150824000617.
- 4. Please be advised that our search did not disclose any open deeds of trust of record. If you should have knowledge of any outstanding obligation, please contact the title department immediately for further review.
- 5. Any unrecorded leaseholds, right of vendors and holders of security interest on personal property installed upon said property, and right of tenants to remove trade fixtures at the expiration of the term.

6. Covenants, conditions, restrictions and easements, if any, in declaration of restrictions, and any amendments thereto:

Recorded:	May 16, 1990
Recording No.:	9005161176

7. Easement and the terms and conditions thereof:

Grantee:	Puget Sound Power & Light Co.
Purpose:	Electric transmission system
Affects:	A strip 15 feet in width parallel with and adjoining the West margin of East Lake Sammamish Parkway N. E. on said premises and other property
Recorded: Recording No.:	December 1, 1994 9412010277

8. Easement and the terms and conditions thereof:

Purpose:	Ingress, egress, maintenance, and option to acquire utilities easement
Affects:	Northerly portion of the premises (vacated Ash Street)
Recorded:	June 2, 1999
Recording No.:	9906021961

It should be noted that said easement descriptions refer to the Northeast Quarter and the Southeast Quarter of Section 29, Township 25 North, Range 6 East. Said description should read "Northwest Quarter" and "Southwest Quarter".

9. Easement and the terms and conditions thereof:

Purpose:	To acquire utilities easement and maintenance thereof, as referenced in June 2, 1999
	easement
Affects:	Northerly portion of the premises (vacated Ash Street)
Recorded:	October 28, 1999
Recording No.:	19991028001469

It should be noted that said easement descriptions refer to the Northeast Quarter and the Southeast Quarter of Section 29, Township 25 North, Range 6 East. Said description should read "Northwest Quarter" and "Southwest Quarter".

10. Terms and Conditions of the following:

Type of Document:	Deed of Right to Use Land for Public Recreation Purposes
Recorded:	April 5, 2006
Recording No.:	20060405001180
First Party:	King County, a political subdivision of the State of Washington
Second Party:	The State of Washington
(Includes other property)	-

- 11. Recording Number of the vesting deed herein is 20020906000899. (Includes other property)
- 12. Name and address of the taxpayer herein, according to King County Tax Rolls:

King County - Parks 201 South Jackson Street #700 Seattle, WA 98104

ps

SUBDIVISION GUARANTEE

Order Number: 01148-52094

Guarantee No.: G-6329-000007868

This Guarantee and the legal description given herein are based upon information supplied by the applicant as to the location and identification of the premises in question, and no liability is assumed for any discrepancies resulting therefrom. This report does not represent either a commitment to insure title, an examination of or opinion as to the sufficiency or effect of the matters shown, or opinion as to the marketability of title to the land.

EXHIBIT "A" LEGAL DESCRIPTION

That portion of Lot 17, Block 6, Inglewood, according to the plat thereof recorded in Volume 3 of Plats, page 169, records of King County, Washington, lying Westerly of the Westerly margin of East Lake Sammamish Parkway N. E. (Issaquah-Redmond Road Revision No. 2);

Except that portion reserved for road by King County in deed recorded under Recording Number 2957937;

And together with those portions of vacated Ash Street (N. E. 16th Street) and vacated Depot Street adjoining, vacated by King County Superior Court Cause Number 94-2-14451-1, as would attach by operation of law.

Sammamish Plateau Water and Sewer Dist 1510 – 228th Avenue SE Sammamish, WA 98075



NOTICE OF ADOPTION OF CONNECTION CHARGE REGULAR SEWER LOCAL FACILITY CHARGES FOR SAMMAMISH PLATEAU WATER AND SEWER DISTRICT

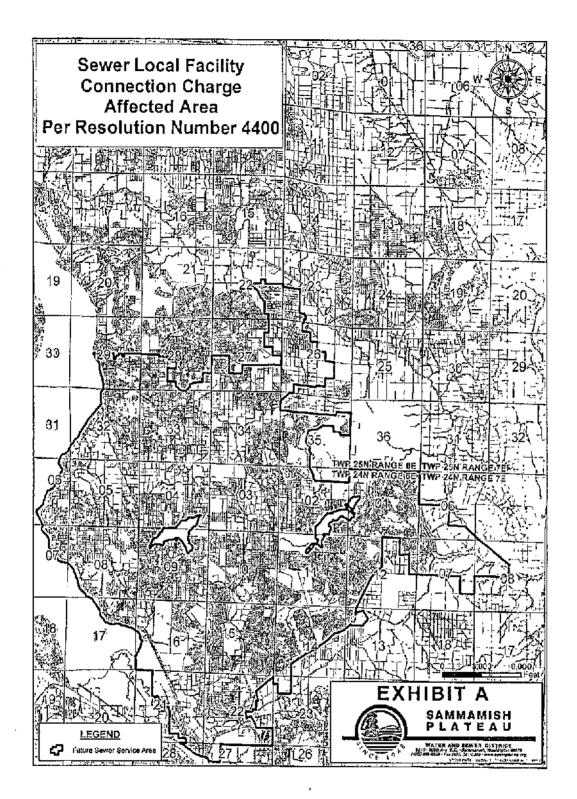
Reference #'s: NONE

- Grantor(s): Sammamish Plateau Water and Sewer District 1510-228th Avenue SE Sammamish, WA 98075
- Grantec(s): The Public
- Legal Description: Section ____, Township __ North, Range ___ East Additional legal description is on page(s) ___ of document in the form of a map.

Tax Parcel ID: _____

Notice is hereby given pursuant to RCW 65.08 that the Sammamish Plateau Water and Sower District Board of Commissioners on September 2, 2014 approved a Regular Sewer Local Facility Connection Charge by the adoption of Resolution Number 4400, affecting the property indicated on Exhibit "A" attached hereto.

These charges are due and payable when property owners seek to connect to or use the District's sewer system.



Sammamish Plateau Water and Sewer District 1510 - 228th Avenue SE Sammamish, WA 98075



NOTICE OF ADOPTION OF CONNECTION CHARGE REGULAR WATER LOCAL FACILITY CHARGES FOR SAMMAMISH PLATEAU WATER AND SEWER DISTRICT

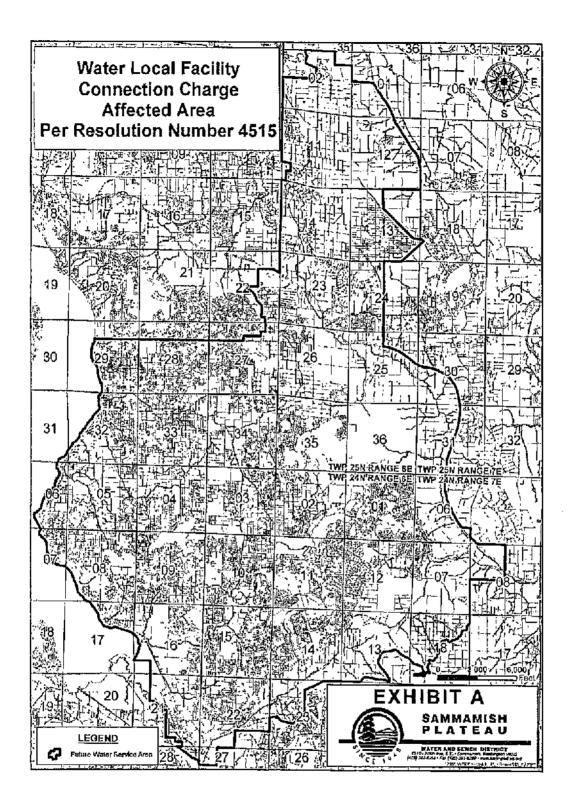
Reference #'s: NONE

- Grantor(s): Sammamish Plateau Water and Sewer District 1510-228th Avenue SE Sammamish, WA 98075
- Grantee(s): The Public
- Legal Description: Section _____, Township ___ North, Range ____ East Additional legal description is on page(s) ____ of document in the form of a map.

Tax Parcel ID: _____

Notice is hereby given pursuant to RCW 65.08 (hat the Sammarnish Plateau Water and Sewer District Board of Commissioners on July 20, 2015 approved a Regular Water Local Facility Connection Charge by the adoption of Resolution Number 4515, affecting the property indicated on Exhibit "A" attached hereto.

These charges are due and payable when property owners seek to connect to or use the District's water system.



.... 1

Sammanish Plateau Water and Sower District 1510 – 228th Avenue SE Sammanish, WA 98075



NOTICE OF ADOPTION OF CONNECTION CHARGE SEWER GENERAL FACILITY CHARGES FOR SAMMAMISH PLATEAU WATER AND SEWER DISTRICT

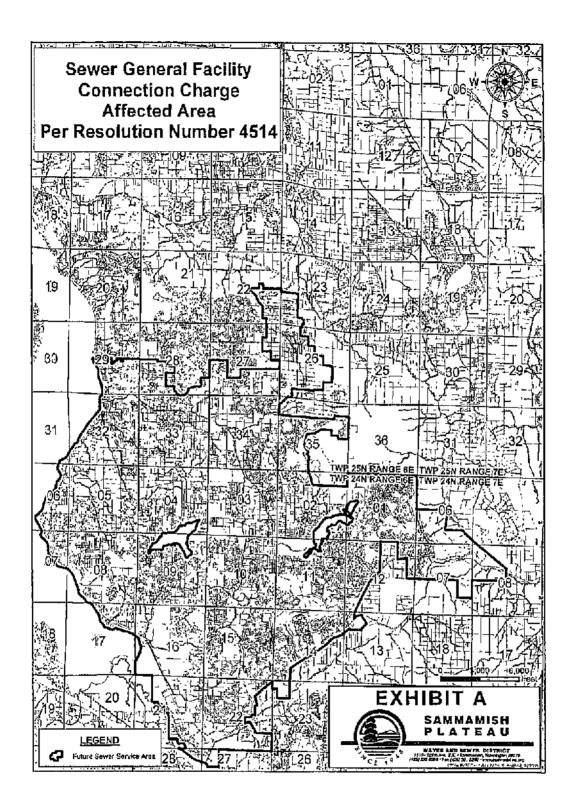
Reference #'s: NONE

- Grantor(s): Sammanish Plateau Water and Sewer District 1510-228th Avenue SE Sammanish, WA 98075
- Grantee(s): The Public
- Legal Description: Section ____, Township ___ North, Range ___ East Additional legal description is on page(s) _2__ of document in the form of a map.

Tax Parcel ID:

Notice is hereby given pursuant to RCW 65.08 that the Sammamish Plateau Water and Sewer District Board of Commissioners on July 20, 2015 approved Sewer General Facility Connection Charges by the adoption of Resolution Number 4514 affecting the property indicated on Exhibit "A" attached hereto.

These charges are due and payable when property owners seek to connect to or use the District's sewer system.



Sammamish Plateau Water and Sower District 1510 – 228th Avenue SE Sammamish, WA 98075



NOTICE OF ADOPTION OF CONNECTION CHARGE WATER GENERAL FACILITY CHARGES FOR SAMMAMISH PLATEAU WATER AND SEWER DISTRICT

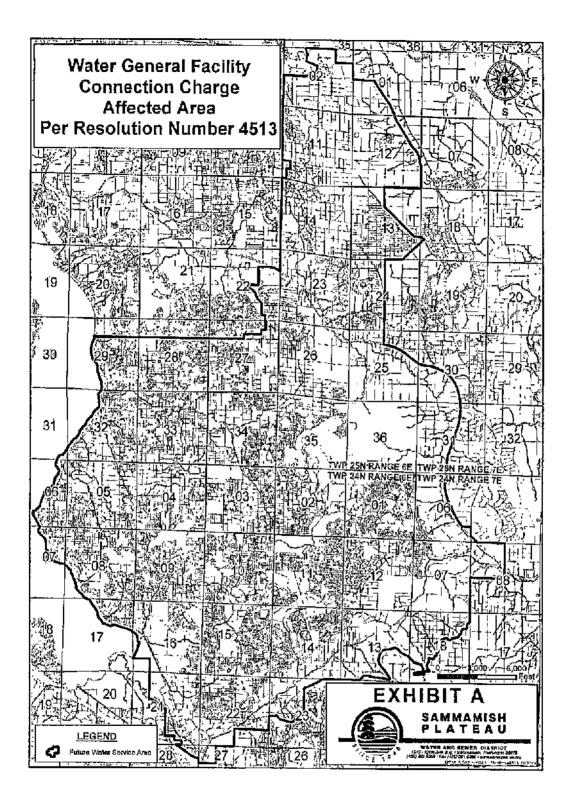
Reference #'s: NONE

- Grantor(s): Sammanish Plateau Water and Sewer District 1510 - 228th Avenue SE Sammanish, WA 98075
- Grantee(s): The Public
- Legal Description: Section _____, Township ___North, Range ____East Additional legal description is on page(s) __2__ of document in the form of a map.

Tax Parcel ID:

Notice is hereby given pursuant to RCW 65.08 that the Sammamish Plateau Water and Sower District Board of Commissioners on July 20, 2015 approved Water General Facility Connection Charges by the adoption of Resolution Number 4513, affecting the property indicated on Exhibit "A" attached hereto.

These charges are due and payable when property owners seek to connect to or use the District's water system.



//69 /159

DESCRIPTION

Taylewood, Washington Investory recupies all of Lots & 4 cent Recipit at of 1008 5 4 5 CHE S.E. 4 of Sortion 20. 7:25 N A. 5.E. W.M. Fing County Historydon (Brither, The instant Frist & Soc South Rest Corner of said Socton 20. T.85. N.R. 6. E. W.M. All Streets, Arennos and Lak we as shorn, ou plat.

DEDICATION.

Dion all-Mest by these pre vopi - theat we T. Poul Higoionson al Alice A. Mutchinson his wife nd Alar M. Alachinem his refe-ind Jane D. Ayer and Linding Layer, his refe, and C. Bagine "agin (aunarial) where if agin (aunarial) where if as a hereby defare this viat and do hereby dedicate f whereby defare this viat and do hereby dedicate f between of the public forces is shown of the public forces. Withous nur hereb and

10026° 26:	to 23ª day of Tul	A.D.
1389.	Lion that chinson	Ð
,	Alier M. Heddersson	(ANT)
-	by J. Paul the chinese	~~~~~~~~~~~~~~~~~~~~~~~~~~~~~~~~~~~~~~~
1. Reching	Fer Morriey in fact	".
navn &	John L. Ayer	(28 ²)
Letter Carry	Racelene B. Hyer	$\langle \tilde{\varphi} \rangle$
(and and and and and and and and and and	ty John I. Syer.	<u></u>
	hov Milw wy in fu	άγ ε ^μ
	C. Rugena Chapin	Ð

HUTCHINSON & AYER SOLE ACENTS.

Ant tale and the was . & Amax Sourcesour fillun

NA

ແມ່ນຄ

SAMMAMISH

AT

STRATUR

TON.

C0.

ాయా చ

scale of Re

mn

Acknowledgment.

Territory of Maskington County of Ming 51 This is

to certify that on the 25t day of July 1.1.1.189, before no a Notary Public in and for Mark-ugton Horritory, day some missioned and sworn, personally apparent I Paul Hubbinson As approved I Dunt Hatchisone for-himmed und av elleveney in face for the orfer Hiller M. Hatchinoon, and Anta & Berr for himself and ges attended in Jury for himself and Enclose & Ager, and Chagene (Bapiet for function atoms knowle for function to me knowle to be the individuate de-artified in and who executed the instruments and activartedged that they signed wat wated the that they segment with second and save for their free and relating as used about and reconstrainty as the free and whinthey acts and closed of the sould Mineson Matchinger and the suid Instance A. Hyer for the uses and purposes Servin mentioned .

Cleren under ing hand and ghe Civel score this 23 day of July A.D. 1889.

H. Wittis Corr Notury Dublic NOTAPIA -410 14-SEAL

655 H Recurcl at the telumerun 30, A.D. 1888

description

2957937 Tex D Treas/Jul 30 37 Jul 9 37 Ralph Stacy 43 V311017 0 11018 transurer to I J Soh that torn - 8055956 -- Jan 6 37 -- 8055956 -- Jan 6 37 -- 8055956 -- Jan 6 37 -- 80 --16t 17, blk 6, less Co road, Inglesood; 16t 14 blk 5, Except R/W 1 to N P By., Inglerood, key --- spendime-sp -- sp bis Da--(Trans sl(Nalp Nalph S Stacy County Treasurer By Theo. Christy Deputy Wh ba SS ${\mathcal M}_{1}$ al Leo J Sobelier by SR Richmond 57938 Ter D Jul 50 39 NUL 8 39 Nalph S Stacy, de treesurerer kow 1180 Telf

portion DBS Cryptim

55954 SE JUL 17 1937 Feb 20 1034 The Bank of California N.A. Seuttle, a natal burg corp una the laws of the UB of A as Seittle, wh kow thustee of Jessie B Isted, sole heir and devisee of WT Isted, doid to Elizabeth Miller Mann of a fp rel sat and disch mtg dtd Sept 1 1924 md by sp to dillis T Isted also known as W 2 Isted, now deed, testate, tsp f \$600 a.d ist, on the fall in kow: lot 12 blk 4, BuenaVista add No24 to the cs resdd in the aud ofe of kew in vol 305 of m pg 587 on Oct 3 1924, togeth with the debt thby secured the sd corp has caused these pts to be sgd byits iww PRES AND SECY and the corp sl of sd corp to be hunto affixed The Bank of California, N.A. Trustee of Jessie corp sl B Isted heir, legates and devises of WE Isted, decd, testate by JC Glass, asst mgr kow Feb EO 1934 by J C Glass, asst mgr of ad corp -- corp form -bef E I Wallberg, n p for wn res at s n s Jul 4 1937 fld by E Miller, 4011 W Mass st oity 2955955 D Jul 17 1937 Cat 7 1931 \$1950 L DBJ. 8 Boren Plough and Hannah Plough hus andwit to Bert W Yeoman fp cyandwar to sp faldin kow beg at a pt 663 ft so and 20 ft west of the ne cor of let 3 sec 11 two 23 n r 4 e w m; th west 387.66 ft; th so 5 deg 51'45" 447 west 867.37 ft; th sely 135.02 ft al the sest bdry 11 of the right of way of co road; th so 79 dag 16' east 290.70 ft; th no 358.10 ftito the pob cig 2.89 acres m or J Spren Plough Hannah 110ugh Kow Oat 7 1931 by Soren Plough and Hannah Plough hus andwf bef Joseph Matsen n p for wn res at a n sJan 81 1953 gid by sp route 11 box 215 oity USAME AS" Tai 4 Jul: 17 1937 Jul 9 1937. No No 11875 Ralph S Stary as treas of kow Whas, at a pub sale ofre istate hdl'd Jan 16 1937 pursuant to a re est tax judgt entd in the supr of of that k o on Jan 5 1957 in podge to fol tax liens upon re out and an order of sale duly to E Twiss issued mak by ad court sp duly pyrchased in compliance with the laws of the st of wh the folg re est 145 74 blk 22; 151 PA Dik 30 Lake Forest Fark 3rd add k.o w; and that sd sp has complied with the laws of the st of m and that set sp has complete when the take to be the presence of the statutes of the statutes of the statutes of the sp of the statutes of the statutes of the sp of the statutes of the statutes of the statutes of the statutes of the sp of the statutes of the sp of the statutes of t thireon to tracs seal by Theo Christy dep'. rid oy Earle Twigs, 17744, 28th avo: NR 140 (FOR)

Ser.

JAN.	8. 2016	12:11PM TITLE SUPPORT SERVIC	NO. 4888 P. 8/23
	76 M	995 13:07 PTTYS INFO ,	296 622 2511 P.882
			UKIGINAL
			EØ
	1	95 APR 12	PM 2:00 EXHIBIT A
	2	ning re Sultara de	
	3	254;7 <u>7</u> ;	2011 S. 1 τ.μ. σ.Α.
	4	TH MD7 CHOVETOP CON	RT OF THE STATE OF WASHINGTON
	5		KING COUNTY
		RHEA BARK, Trustee of the	
	6	Jonsen Family Trust,) RQ. 94-2-14451-1)
	7	Plaintiff,) STIPULATED JUDGMENT AND) DECREE QUIETING TITLE
	ß	Ψ,) (Clerk's Action Reguired)
	9	XING COUNTY, a Washington municipal corporation, and	
	10	John Doe Property Owners 1-5	
	11	Defendants.	
	12		
-	13	-	on regularly for hearing this day
	14	-	Jenseb Family Trust having appeared
	15	. by its attorney Larry Satche	11 of Larry Setchell, P.S.; Defendant
0	PROS	King County being represente	d by Norm Maleng, Prosecuting
c	UST	Attorney, through Dennis C.	McMahon, Senior Deputy Prosecuting
┝╼┛┝┈	ASH	Attorney, as attorneys for I	Defendant King County and said
	HIDG	attorney having previously a	sgread to the entry of Findings of
1 1	015B	Fact and Conclusions of Law,	, and also agreeing to entry of this
	CRIM	Decree and Judgment, and the	a court being fully advised in the
	ACCTG	premises; NOW, THEREFORE,	
	EXH	IT IS HEREBY ORDERED.	ADJUDGED, AND DECREED that judgment be
	23		iff's title to those portions of Ash
-	24		h Street) and Depot Street, as more
	25		n Exhibit "A", attached hereto and \frown
	26	TATTA RUCAN SUC CERCITERO T	in hamibit way, accadings melecu and
		Stipulated Judgment and Dec. Quisting Title -1-	CC TO CLIENT P.O. BOX 940

portion Description.

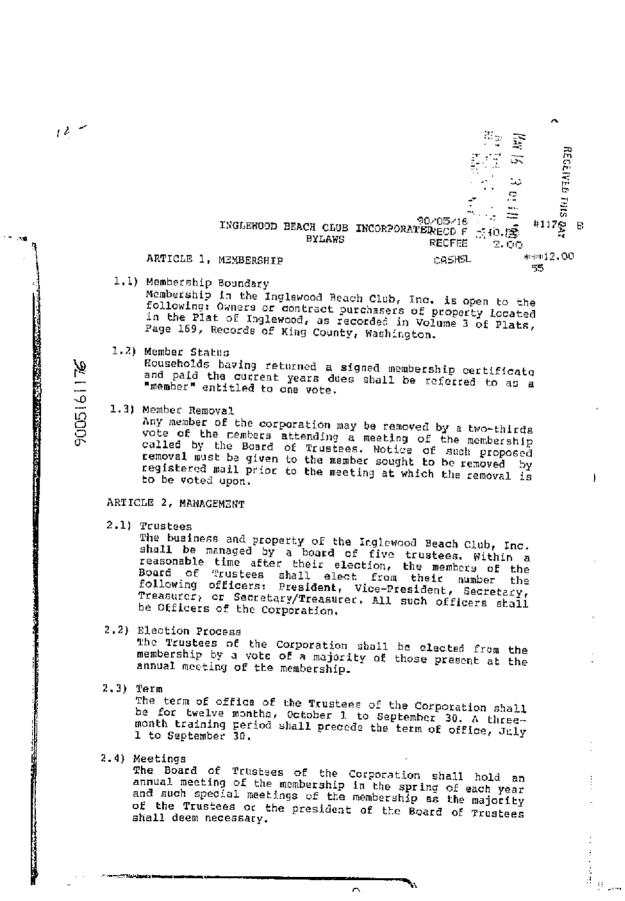
JAN. 8. 2016 12:11PM TITLE SUPPORT SERVIC NO. 4388 P. 9/23 .-1995 13:88 ATTYS INFO 226 622 2911 P.023 ٠, 9. j. j. ł incorporated by reference, lying adjacent to Lots 16 and 17, 2 Block 6, of the plat of Inglewood and to portion of Government 3 Lot 2 of the Northwest quarter, Section 29, Township 25, Range 6, 4 in fee simple, and quisting title in favor of Plaintiff in fee simple against any claim of Defendant King County. This Judgment S 6 is binding on the parties without prejudice to the rights of 7 anyone not a party to this action whose rights or claims do not 8 derive from a party to this action. DONR IN OPEN COURT this 12th day of April, 1995. 9 10 11 Commissioner udae A.344 12 CHARLES V. JOHNSON 13 Approved as to Form and Entry; Presented by: 14 Notice of Presentation Waived; LARRY SETCHELL, P.S. Consent to Final Rearing: 15 NORM MALENG, King County 16 Prosecuting Attorney, Civil Division Ξv Setchell, WSBA 14659, 17 Larry Attorney for Plaintiff 18 Βγ Dennis C. McHahon, 19 WSBA #15838, Senior Deputy Prosecuting Attorney, Attorney for Defendant King 20 County 21 22 23 24 25 Ż6 Stipulated Judgment and Decree LARRY SETCICELL, P.S. Quieting Title -2-P.O. Box 943 Vashon, Washington \$8070 206/292-9333

1995 13:08

5. S.

RXHIBIT A to Stipulated Judgment and Decree Quieting Title

All that portion of Government Lot 3, Section 29, Township 25, Range 5 Bast, W.M., including that portion of Ash Streat (N.B. 16th Streat) and Depot Streat, lying easterly of the Burlington Morthern Railroad Co. Right of Way, west and north of Block 6 of the Plat of Inglewood addition according to Plats thereof recorded in Volume 3 of Plat's, Page 169, Records of Xing County and Lying Westerly of the west margin of Bast Lake Sarmamish Parkway Northeast.



Ò

2.5) Voting

Each member of the Board of Trustees shall possess one vote in matters that come before the Board. Four Members of the Board of Trustees must be present for voting matters. Three votes shall be required to carry a motion, At any meeting of the membership of the Corporation, each member so present shall be entitled to one vote. A majority shall be required to carry a notion.

 \mathbf{v}

0

2.6) Trustee Removal

Any Trustee may be removed from office by a two-thirds vote of the members attending a maeting of the membership called by the Board of Trustees. Notice of such proposed removal must be given to the Trustee sought to be removed by registered mail prior to the meeting at which the removal is to be voted upon. A Trustee shall be removed following two unexcused absences from meetings of the Board of Trustees.

2.7) Trustee Replacement

900516117₆

Any vacancy occurring on the Board of Trustees by reason of the death, resignation, or removal of a Trustee shall be filled by appointment by the remaining Trustees, Such appointee shall serve during the unexpired term of the Trustee whose position has become vacant.

)

4

2.8) Spending Limitation

The Board of Trustees shall limit their annual aggregate non-routine expenses, including but not limited to capital expenditures and legal expenses, to 25% of the prior years dues collections. Expenditures in excess of 25% must be approved by a two-thirds majority vote of paid members present at an annual or special meeting of the membership where written notice of the meeting is given to all paid members disclosing the amount and purpose of the proposed excess non-routine expenditures.

ARTICLE 3, DUTIES OF OFFICERS

3.1) President

The President of the Board of Trustees shall supervise all activities of the Corporation; execute all instruments in its behalf; preside at all meetings of the Board of Trustees and of the membership of the Corporation; call such meetings of the membership as may be deemed necessary, other than the annual meetings of the membership; and perform such other duties usually inherent in such an office.

3.2) Vice-President

The Vice-President of the Board of Trustees shall act in the President's absence, and perform other such tasks as the President may direct.

10



17

Ô

3.3) Secretary

It shall be the duty of the Sacretary of the Board of Trustees to keep all records of the Board of Trustees and of the Corporation, and perform other acts as the President may direct.

3.4) Treasurer

9005161176

The Treasurer shall receive and be accountable for all funds belonging to the Corporation, pay all obligations incurred by the Corporation when payment is authorized by the Board of Trustees; maintain bank accounts in depositorized of Trustees; maintain bank accounts in depositories designated by the Board of Trustees; and render periodic financial reports. The offices of Secretary and Treasure: may be combined in one office at the discretion of the Board of Trustees.

ARTICLE 4, DUES AND ASSESSMENTS

4.1) Authorization

Dues and assessments must be authorized by the Bylaws. Changes in the annual dues amount and all special assessments must be authorized by a two-thirds majority vote of the paid members present at an annual or special meeting of the membership where written notice of the meeting is given to all paid members, disclosing the proposed dues amount or special assessment and the purpose for such action.

)

11

4.2) Liability for Assessments

Bach Member shall deem to covenant and agree to pay a yearly assessment or charge in the spring of each year for the purpose of funding the Inglewood Beach Club, Inc. for the purposes specified in the Inglewood Beach Club Articles of Incorporation as approved by the Secretary of the State of Washington June 24, 1965 Washington, June 24, 1965.

- 4.3) Initiation Fees There shall be no initiation fees with respect to new members.
- 4.4) Effect of Non-Payment of Assessment The Corporation reserves the right to suspend the enjoyment rights of any member in the beach, or other common property, for any period during which an assessment payable by the member remains unpaid.

 \sim

4.5) Exempt Property
The following property subject to this declaration shall be exempt from the assessment charges, and liens created herein:
4.5.1) All common properties cwhead by the Corporation.
4.5.2) All properties dedicated to public use.
4.5.3) All properties exempted from taxation by the laws of the State of Washington, upon the terms and to the extent of such legal exemption.

Ο

ARTICLE 5, DISSOLUTION / SHARES PROGRAM

5.01)

The Inglewood Beach Club property (lots 14, 15, 16, 17, of block 4, Plat of Inglewood, as recorded in Volume 3 of Plats, page 169, records of King County, Wa.) commonly known as "the Beach", is set aside in perpetuity for the recreational use and enjoyment of the members of the Inglewood Beach Club.

)

ik Elimi

5.02)

9005161175

The Inglewood Beach Club property (all that portion of lots 37, 38, 39, 40, and 1 (one), Block 52, Plat of Inglewood, as recorded in Volume 3 of Plats, page 169, in King County, Wa, lying southwesterly of Inglewood Hill Road) commonly known as "the Triangle" is set aside in perpetuity for the recreational use and enjoyment of the members of the Inglewood Beach Club.

5.1) Dissolution

5.1.1)

Inglewood Beach Club Properties may be sold only if: :Inglewood Beach Club financial Failure is imminent, a majority of members sign consent to sell documents, and a majority of members present at a special meeting where all members have been notified by mail of the time and purpose of the meeting, wore to sell the Inglewood beach club properties.

5.1.2>

Upon distursement of Inglewood Beach Club assets, each member shall receive dissolution proceeds in proportion to the number of shares that have been awarded to the member as compared with the total number of shares awarded to all members during the previous five year period.

0 -



 $\sum_{i=1}^{n} |e_i|^2$

2 1 T . PM 5.2) Shares Program 5.2.1) Award one share for each year of dues paid in the last 5 years. 5.2.2) Award one share for each Annual Meeting attended in the last S years if the members dues have been paid. 5.2.3)Award five shares for each year of service as a Trustee during the last 5 years. Shares shall be awarded to trustees only if Trustee performance has been satisfactory as determined by a majority vote of the other Trustees serving on the same board. 5,2.4) All awarded shares are non-transferable and attach to the member property represented. 5.2.5) Current property owners may be awarded shares for paying prior years dues subject to the conditions, such as interest and penalty, as determined by the then-current 9005161175 Board of Trustees. 5.2.6) New property owners may be awarded shares for paying prior years dues without penalty or interest. 5.2.71 Shares shall not be awarded for prior years dues payments once disbursament of Inglewood Beach Club assets is undertaken. 5.2.8) All members may receive \$1.00 prior to the distribution of sale proceeds if it becomes legally expedient to do 80. ARTICLE 6, AMENCMENTS 6.1) Amendment Reguirements These Bylaws may be amended by a majority vote of the Corporation's members present at an annual or special meeting of the membership where written notice of the meeting discloses fully the content and purpose of such proposed amendment. 6.2) Amendment Submittals Bylaw amendments may be submitted by either (1) the Board of Trustees, or (2) a member if submitted with 5 other member signatures, in time for publication in the Spring Newsletter or notice associated with a special meeting.

υ ^

Э

~

		-
X	CERTIFICATE OF AMENDMENT	
9005161176	The undersigned, being all of the Trustees of the Inglewood Beach Club. Inc., hereby certify that the foregoing are the 3rd. amended Bylaws adopted at the annual meeting of the membership of said corporation the 18th. Day of April, 1990 President Daniel M. Nelson Vice-President Bruce M. Bvans Treasurer Faula Mickoto Faula S. Niecestro Secretary Man Merchan Nan Gordon Trustee Amy Markey Amy MacAulay State of Washington, County of King Signed or attested before me on this 15 th day of May 1990 by the Board of Trustees of the Inglewood Beach Club, Incorporated. Notary Public in and for the State of Washington, King County	
	Non Action at Keynest 01 Ne <u>INELE 10000 Bedert Cluus</u> Vidress <u>P/O Rox 753</u> <u>Radmonio , WA. 98053</u>	a na ann an an an Anna ann an Anna an A

0

.

~

-

.

-

				7	
	۱. [.]	D. ORIGIN	JAL	1	
			ą		
		PUGET POKER -fing Box Records - Division	2000		
		EASEMENT Bring Bring Bring			
		For ond in consideration of One Dollar (\$1.00) and other valuable consideration, the receipt of which is hereby acknowledged, JENGEN FAMILY TRUBT, by RHEA BARK, TRUBTEE ("Granted" herein, hereby conveys and woments to PUGET SOUND POWER & LIGHT COMPANY, a Weshington comparation ("Grantee" herein), for the purposes hereino for set forth, a perpetral essement over, under, slong, across and through the following described real property (the "Frope ty" herein) in KING COUNTY. Washington.	00,68		- 1- la C
37		Lots 1 to 20 (Nel Usine), Block 6, and Lots 35 to 40 (inclusive), Block 7, Inclewood Addition, According to the plat regotided involume 3 of plats, page 150, in K ng gounty Washington, Lyng Westerly of the west margin of east lake samman ish parryay ne, In King County Washington, Less county roads and less Burlington Northern Rallway Right of Way; together With that Portion of 2020 ave. Ng (Pormerly Ullings ave) as indicated on the plat of Biolewood, Volume 3 of plats page 109, Records of King County, Washington, Which upon vacation will revent to the following described aburting premyses by Operation of Law.	E1486500 12/01/1994		0 m 40 0 m 40 0 4 60
		•Except as may be otherwise set forth heroin Grantee's rights shall be exercised upon theil portion of the Property (the "Easoment Area" heroin) described no follows; A Right-of-Wayfoother width-having feet-of-ouch-width-on-each-side-of-o-centertine described-os-feilaws;	E14		52
۲	22	A STRIP OF LAND 15 FEET IN WIDTH LYING WITHIN THE ABOVE OBBOR ibeo Property, Being parallel with and adjoining the West Margin of Said East Laxe Bammamist Parkivay Me.			
\' '	9412010277	 Purpose. Granice shall have the right to construct, operate, maintain, repair, replace, improve, temove, anlarge and use one or more electric transmission and/or distribution systems over and/or index the Eusimmul Avec, together with all necessary or convention appurtenances therefor, which may include but are not limited to the following: 			
X	947	a. Overhead fecilities. Poles and/or towers with crosserins, braces, guys and enchors; electric transmission and claribution lines; fiber optic cable, communication and signs, they; transformers, b. Underground facilities. Underground control so that the subles, were subles, were subles, and transformers; somi-buried or ground mounted facilities such as pads, transformers and switches and comparison of signs lines. Following the initial construction of all or a portion of its systems, Granice may, from time to time, construct such additional facilities as it may require facilities systems.		I	
		2. Access, Grantou shull have the right of access to the Easement Area over and access the Property to anable Grantee to evercise its rights baseunder. Grantee shall coper or reasonably components Granter for any damage to the Property, including domage to reads, crops, driveways and lateous caused by the exercise of such right of access.		ч 	
	0,00 8,00	3. Easement Area Clearing and Maintenance. Grantee shall have the right to cut, remove and dispose of any and all brush, trees and other vegetation presently existing type the Essement Area. Grantee shall also have the right to control, on a continuing basis and by any prudent and "auxonoble means, the setablishment and growth of buch, trees and other vegetation upon the Essement Area which could, it it's ophiton of Grantee, interfore with the exercise of Grantee's right's herein or create a hazard to Grantee's systems.			
	KEUKUS OLZ PY (DE PH	4. Trons Obtaids Externant Accs. Grantes shall have lite right to cut, trim, remove and dispose of any tross located on the Property but side the Essement Accs which could, in Grantes located by the Property but side the Essement Accs which could, in Grantes loggrand, fullations will or create a bacard to Grantes's systems. Grantes and, prior to the exorcise of such right, identify such trees and make a reasonable effort to give Grantes prior noise that such trees will be out, frimmed, removed or disposed of (exopt the) Grantes shall have no obligation to kicelity such trees are give Grantes the Exopt of a theory and the such grant account of the such are being and the such and the such trees are cut, firmmed, removed or disposed or disposed of scored such and the such are such the such and the such are being ano			
	STOLE WARD COMMANDER STOLE COMMANDER STOLES	6. Granter's Use of Easement Area. Granter reserves the tight to use the Easement Area for any pulpose not inconsistant with the rights herein granted, provided, that Granter shall not construct or maintain any building, structure or other object on the Easement Area, and Granter shall do no blasting within 300 feet of Granter's systems without Granter's prior written constant.			
1		 Indemnity, Grantoe agrees to indemnity Granter from and against liability incurred by Granter as a result of Grantee's negligence in the exercise of the rights herein granted to Grantee, but nothing herein shall require Grantee to Indemnity Granter for that portion of any such liability altributable to the negligence of Granter or the negligence of others. 			
	1235-103316 	760.32 6-88 Transmission FILED FOR RECORD AT REQUEST 0 760.32 6-88 Transmission PUNCT POWER 760.32 6-88 FILED FOR RECORD AT REQUEST 0 760.33 6-88 FILED FOR RECORD AT REQUEST 0 760.34 6-88 FILED FOR RECORD AT REQUEST 0 760.35 6-88 FILED FOR RECORD AT REQUEST 0 760.35 6-88 6-88 760.35 78 78 760.35 78 78 760.35 78	17:		
		ATTENTION: THOM DAVIE			

,

7. Abandonment. The rights hereig granted shalt continue unit, such time as Grantes cosses to use the Easement Area for a ported of five (3) successive years, in which event this assement abait commute and all rights bereater shall revert to Granter, provided, that no abandament shall be deemed to have accustred by reach of Grantes's fallowed to the second of Grantes's fallowed of time from the date hereof.

8. Buccessors and Assigns. Granico shall have the right to assign, a portion or otherwise transfer any or ell of its rights, benefits, privileges and interact aviable in and upder the ensement. Without intilling the generality of the foregoing, the rights and oblightons of the parties shall intre to be benefit of and be binding upon their respective successors and assigns.

Detect this 212 day of November 18 94

GRANTOR

3000

лу. Шине

-00-1(216

4 ١.

ŝ

. . .

Ś

BY A Rece Sash monter Joneon Fairly Trust, by Rhoa Bark, Truster BY_

STATE OF WASHINGTON) SS

On this 21 ³¹ day of <i>XIOVENIDER</i> 10 94, before more Notory Public in and for the
State of Washington, duly commissioned and sworn, personally appeared Rhua Bark, Trustee, for the Johnson
Family Trust, who executed the will in and foregoing instrument, and soknow edged the sold instrument to be their
free and voluntary act and dood as Trustees, for the uses, with Aligneys therein Menioned.
Witness my hans and official seal the devaluation of the second s
Witness my hand and official real tax day and the situation of the about a trade

and for the State of Washington, entra n expires <u>11-15-97</u>

9412010277

-

e. . .

S. 54 (C) (S)

ъrњ

After Recording Return To: Rodgers Deutsch & Turner 3 Lake Bellevue Drive, #100 Bellevue, WA 98005

.

EXCISE TAX NOT PEQUIRED lud al. , Deputy By_

•

ĸ

COVER SHEET

990602 1 961	DOCUMENT TITLE:	Access Easement. Option to Acquire Utilities Easement, and Roadway Maintenance Agreement
9066	GRANTOR(S):	Jansen Family Trust, Rhea Bark and John Schaller Trustees
	GRANTEES:	1 Joseph H. Jobe and Shirley A. Jobe. Co-Trustees of the Jobe Revocable Trust
		2 Mark J Jobe and Stephenie A Jobe, husband and wife
	LEGAL DESCRIPTION:	1 Joseph H. Jobe and Shirley A. Jobe. Co-Trustees of the Jobe Revocable Trust 2 Mark J. Jobe and Stephenie A. Jobe, husband and wife THE SOUTH O 50 FEET OF THE NORTHEAST QUARTER AND THE NORTH 50 50 FEET OF THE NORTHEAST QUARTER AND THE NORTH 50 50 FEET OF THE SOUTHPAST QUARTER OF SECTION 29. TOWNSHIP 25 NORTH, BANGE 6 EAST, WILLAMETTE MERIDIAN IN KING COUNTY, WASHINGTON, AS FURTHER DESCRIBED ON EXHIBIT "A"
	ASSESSOR'S PROPERTY TAX PARCEL NO:	Unknown (The property is a portion of a vacaled roadway.)
	n o tep é disorte inte	AND A THE CONTRACT BUY ALCONTING THE AND A

SHI BALL SANDON ADMINI OKIN AN CONSENTS THE FRANCISE 69 HS

a second s

After recording return to: Larry Soichell P.O. Box 21846

Scattle, WA 98111-3846

ACCESS EASEMENT, OPTION TO ACQUIRE UTILITIES EASEMENT, AND ROADWAY MAINTENANCE AGREEMENT

In partial settlement of the case entitled Joseph II. Jobe and Shirley A. Johe, Co-Trustees of the Jobe Revocable Trust, dated June 3, 1908 and Mark J. Jobe and Stephanic A. Jobe, husband and wife (hereinafter "Jobo", v. Jonsen Family Trust, Rhea Bark and John Schalter, Trustees (hereinafter "JFT"), King County Cause No. 95-2-16634-9, and for other valuable consideration, the parties hereby enter into the following agreement on behalf of themselves, their heirs, successors and assigns:

L. <u>Access Easement.</u> JFT conveys and grants a perimanent, non-exclusive appurtement easement for ingress and egress over, across and upon a portion of vacated N.E. 16th Street (hereinafter "Access Easemont") legally described in Exhibit A for ingress and egress to the following properties owned by Jobe, Lots 21 and 22, and Lots 11-17. Block 5. Inglewood Addition Plat recorded in fee ownership or July 23, 1869. Volume 3, page 169, records of King County. Washington and to any other lets in Block 5. Inglewood Addition Plat recorded in fee ownership on July 23, 1869. Volume 3, page 169, records of King County. Washington which Jobe may acquire ("Jobe Properties.")

2. Fullitios Easement. [FT hereby grants to Jobe the option to purchase an easement for underground utilities, to be located in the smallest area necessary to meet the equirements of the utility service providers and ediacent to the paved Readway Improvements for \$7,500.00 to service John Properties. All costs of utility installation and maintenance shall be paid by John. Jobe agrees to indemnify, defend and hold hamless HT against all costs or claims relating to the installation, use or maintenance of utilities.

The parties acknowledge that a sever line serving Grantoe's Property and other property, presently crosses Grantor's Property, Granter, by excenting this agreement, hereby conveys of record to Grantee a perpetual non-exclusive appurtment easement to maintain the sever line easement in its existing location.

The option to acquire the utilities easoment shall be exercised as follows:

3.12

n.

(a) Jobe shall provide JFT with a written notice of Jobe's intent to exercise the option. The notice shall include (I) Jobe's address and phone number. (ii) a date, no less than 30 days from the date of the notice, that Jobe would like to close the transaction, and (iii) the name, address and telephone number of an escrow agent for closing the transaction (which either party may elect to use if they believe that they are mable to properly close the transaction without the assistance of said agent). The notice, in the absence of prior written direction otherwise, may be sent to the taxpayer address as maintained by the County Assessor.

(b) The easement shall be in the form attached as Exhibit D.

(c) JFT shall pay any excise tax which may be the and owing at the time of the conveyance of the easement. Jobe shall pay the costs incurred for the recording of the easement. Escrow fees, if any, shall be evenly split between Jobe and HFT.

3. <u>Roadway Maintenapce.</u> Jobe has constructed concrete surfaced readway improvements within the Access Easement ("Roadway Improvements") under a permit from King County.

3.1 The parties agree they both have the right to use the Roadway Improvements to provide ingress and egress for up to two single family residences on property presently oweed by JFT which is logally described in Exhibit B and to any property acquired in the future by JFT in Inglewood Addition Plat, recorded in fee ewnership on July 23, 1889, Volume 3, page 169, records of King County, Washington thereinafter "JFT Properties), and for up to two single family residences on property presently owned by John which is legally described in Exhibit C, and to any property acquired by John which is legally described in Exhibit C, and to any property acquired by John the future in Inglewood Addition Plat, recorded in fee on July 23, 1889, Volume 3, page 169, records of King County, Washington.

3.2 Jobe shall maintain the Roadway Improvements at his sole cost and expense until such time as JFT decides to use the Roadway Improvements for motor vehicle ingress and ogress to JFT Properties.

3.3 Until JFT uses the Roadway httprovements for motor vehicle access. Jobe shall indennify, defend and hold JFT harmless from all claims of any kind relating to the design, construction or maintenance of the Roadway Improvements, including those for injuries, death and damages, provided, however, that once JFT commences using the Roadway Improvements for motor vehicle access, this interunity shall not thereafter extend to claims asserted by JFT or their guests or imsiness invitees.

3.4 Jobe shall maintain liability insurance with limits of at least \$500.000 per countrance until JFT commences using the roadway for motor vehicle access. Once both parties are using the Roadway Improvements of motor vehicle access, both parties shall maintain liability insurance with the limits set above or such other greater amount as both parties shall agree on and Jobe's duty to indemnify against claims based on maintenance of the Roadway Improvements shall terminate.

3.5 Crace both Jobe and JFT are using the Roadway Improvements for motor vehicle ingress and egress, the roadway maintenance shall be shared on a prorata basis dependent upon the number of lots (restdential or not) bring served. If there are more than two parties using the Roadway Improvements, then maintenance decisions shall be made by majority vote, but all parties shall share in the costs on a pro-rata basis. A homeowners association shall be established to make maintenance decisions and to assess property owners for their pro-rata share of costs. If one party faits to pay his pro-rata share of doly voted maintenance costs, the remaining parties or the association may complete the maintenance at their cost and place a lien against the property of the owner who failed to make his fair share contribution to the maintenance of the Roadway Improvements. At no time shall either the JFT or Jobe properties be responsible for more than one half of the costs of maintenance of the Roadway Improvements.

If there are only two owners using the Roadway Improvements, and the parties are not unanimous in agreeing to pay for certain maintenance, either party may perform the maintenance at its sole cost, but shall not be entitled to a lien to recover balf of the costs.

3.6 JFT shall pay all real estate taxes on the Access Easement, provided, however, if the Roadway Improvements are ever taxed separately, Jobe shall pay the real estate taxes on the Roadway Improvements or long as JFT does not use the Roadway Improvements for motor vehicle access. If the Roadway Improvements are taxed separately and are used jointly for motor vehicle access, both JFT and Jobe shall each pay one half of the taxes.

3.7 If the design or construction of the Roadway Improvements needs to be modified to allow access to the JFT or Jobe properties, the costs of any modifications shall be borne by the party needing access and no modification shall materially interfere with the use of the Access Easement or Roadway Improvements by the other party.

4. <u>Railroad Crossing</u>. Jobe has a permit from the Burlington Northern Railway to cross the railroad tracks for vehicular ingress and egress and has an easement on the western side of the railroad right of way for ingress and egress to the Jobe properties in Block 5. Inglewood Addition Plat. Jobe agrees to allow JFT to use his easement to access any JFT Properties. If further permits are required from the railroad. Jobe agrees not to oppose any such application by JFT but Jobe shall have no

计通信的 非正式 化 经利益

monetary obligation arising from the further granting to access rights by the railroad to JFT. If JFT uses Jobe's permitted railroad crossing for access, Jobe and IFT shall each share equally in the costs of the permit which is new \$60.00 per annum. JFT acknowledges that Jobe's agreement to allow JFT to use the crossing easement shall be construed as no more than the quit claim of a non-exclusive casement without any warranty or any other guarantees whatsoever regarding Jobe's right to do so.

5. Option to Patalase Shorelands. JFT owns the second class shorelands abutting the lots in block 5, Inglewood Addition Plat. except as conveyed to Tinker and Jobe. For three years from the date of this agreement, JFT grants to Jobe the nonexclusive option to purchase the second class shorelands abutting any lot in block 5 for \$2,500 per let if Jobe acquires title to the lot. JFT reserves the right to sell the second class shorelands to the owners of any lot in Block 5 et a price no greater than \$2,500 per lot during the three years that Jobe has a right to purchase the shorelands.

The option to acquire the shorelands easement shall be exercised as follows:

(a) Jobe shall provide [FT with a written notice of Jobe's intent to exercise the option. The notice shall include [i] Jobe's address and phone number. (ii) a date, no less than 39 days from the date of the notice, that Jobe would like to close the transaction. (iii) the name, address and telephone number of an escrow agent for closing the transaction (which either party may elect to use if they believe that they are unable to properly close the transaction without the assistance of said agent.) The notice, to the absunce of prior written direction otherwise, may be sent to the taxpayer address as maintained by the County Assessor.

6. <u>Latecomors.</u> No easement shall be granted to provide access or utilities to properties other than these owned by the parties, their hoirs, successors, or assigns, except for recreational uses, without the written agreement of all parties to this agreement. JFT and Jobe shall equally share the proceeds of any such easement.

7. <u>Costs of Future Readyway Improvements</u>. The parties agree that the Roadway Improvements shall, unless otherwise agreed in writing, be exclusively used by the parties, their heirs, successors, and assigns to serve properties owned by them. They agree that the Roadway Improvements shall serve no more than four singlefamily residences and all recreational uses. Each party shall be entitled to use the Roadway Improvements for two single-family residences on properties owned by them. The term "properties owned by them" as it applies to the Jensen Family Trust shall include trust properties fronting on the roadway and property owned by Rhea and Paul Bark to the north of the roadway and to the north of the Jobe shoreline properties. In the case of Jobe, "properties owned by them" shall include any lots in block 5. Inglewood Plat, recorded in Volume 3 of Plats, page 169 in King County, Washington, now owned or hereafter acquired by Jobe, his heirs, successors and assigns.

The parties agree that each shall pay its own costs of obtaining permits, developing property and of making any readway improvements required by the issuance of a building permit for the construction of a single-family residence, except however, if prior to January 1, 2007, either party is required, as a condition of obtaining a residential building permit to construct the third or fourth residence served by the readway, to upgrade the readway from its current status as a driveway serving two single-family residences only. The other party, its heirs, successors or assigns, shall pay fifty percent (50%) of the cost actually incarred to construct such improvements as are required to upgrade the read, up to a total maximum contribution of Fifteen Thousand Dollars (i.e., on-balf of Thirty Thousand Dollars). The party building the residence shall pay all costs of required readway improvements in excess of Thirty Thousand Dollars.

8. This agreement runs with the land and inures to the benefit of the parties, their heirs, successors and assigns. This may be executed in counterparts.

1 aprove 1 apro

JOHE REVOCABLE TRUST

Бv

Joseph H. John, Co-Trusten

By

Нy

Shirtey A. Jobe, Co-Trustee

DATED: _____

DATED David Barl

Diane Bark

JENSEN FAMILY TRUST

Mark J. John

John Schaller, Trustee

上于我们的问题。 第二十一章

Stephanic A. John

Claudia Bark

The parties agree that each shall pay its own costs of obtaining permits, developing property and of making any roadway improvements required by the issuance of a building permit for the construction of a single-family residence, except however, if prior to January 1, 2007, either party is required, as a condition of obtaining a residential building permit to construct the third or fourth residence served by the readway, to upgrade the readway from its current status as a driveway serving two single-family residences only, the other party, its hoirs, successors or assigns, shall pay fifty percept (50%) of the cost actually incurred to construct such improvements as are required to upgrade the road, up to a total maximum contribution of Fifteen Thousand Dollars (i.e., on-half of Thirty Thousand Dollars). The party building the residence shall pay all costs of required roadway improvements in excess of Thirty Thousand Dollars.

This agreement runs with the land and inures to the henefit of the 8. parties, their heirs, successors and assigns. This may be executed in counterparts.

DATED:

JOBE REVOCABLE TRUST

By

Joseph H. Jobo, Co-Trustee

Ηv

Shirley A. Jobn, Co-Trustee

DATED:

DATED: 111425, 1497 David Bark Dicence Back

Mark J. Jobe

Stephanie A. Jobe

JENSEN FAMILY TRUST

By _ John Schaller, Trustee

Claudia Bark

The parties agree that each shaft pay its own costs of obtaining permits, developing property and of making any readway improvements required by the issuance of a building permit for the construction of a single-family tesidence, except however, if prior to January 1, 2007, either party is required, as a condition of obtaining a residential building permit to construct the third or fourth residence served by the readway, to upgrade the readway from its current status as a driveway serving two single-family residences only, the other party, its heirs successors or improvements as are required to upgrade the road, up to a total maximum contribution of Fifteen Thousand Dollars (i.e., on-half of Thirty Thousand Dollars). The party building the residence shaft pay all costs of required readway improvements in excess of Thirty Thousand Dollars.

÷

 This agreement runs with the land and hures to the benefit of the parties, their beirs, successors and assigns. This may be executed in counterparts.

3906021961	DATED:	Dr.
39066	DATED:	By
	DATED:	Mark J. John Stephanne A. John JENSEN FAMILY TRUST
	David Bark	- By Jalan Johnton John Schaller, Trustee
	Diane Bark	Claudía Bark

The parties agree that each shall pay its own costs of obtaining permits, developing property and of making any roadway improvements required by the issuance of a building permit for the construction of a single-family residence, except however, if prior to January 1, 2007, either party is required, as a condition of obtaining a residential building permit to construct the third or fourth residence served by the roadway, to upgrade the roadway from its current status as a driveway serving two single-family residences only, the other party, its hoirs, successors or assigns, shall pay fifty percent (50%) of the cost actually incurred to construct such improvements as are required to upgrade the road, up to a total maximum contribution of Fifteen Thousand Dollars (i.e., on-half of Thirty Thousand Dollars). The party building the residence shall pay all costs of required roadway improvements in excess of Thirty Thousand Dollars.

8. This agreement runs with the land and innues to the benefit of the parties, their beirs, successors and assigns. This may be executed in counterparts.

^{8.} parties, the DATED: _

۱

JOBE REVOCABLE TRUST

Joseph H. Jobo, Co-Trustee

By

Shirley A. Jobs, Co-Trustee

DATED:

Mark J. Johe

JENSEN FAMILY TRUST

Stophanie A. Jobe

DATED:

David Bark

Diane Bark

By John Schatter, Arhiston UNALOUM Claudia Bark

The parties agree that each shall pay its own costs of obtaining permits. developing property and of making any roadway improvements required by the issuance of a building permit for the construction of a single-family residence, except however, if prior to January 1, 2007, either party is required, as a condition of obtaining a residential building permit to construct the third or fourth residence served by the roadway, to upgrade the roadway from its current status as a driveway serving two single-family residences only, the other party, its heirs, successors or assigns, shall pay fifty percent (50%) of the cost actually inclured to construct such improvements as are required to upgrade the read, up to a total maximum contribution of Fifteen Thousand Dollars (i.e., on-half of Thirty Thousand Dollars). The party building the residence shall pay all costs of required roadway improvements in excess of Thirty Thousand Dollars,

8. This agreement runs with the land and impres to the bonefit of the parties, their heirs, successors and assigns. This may be executed in counterparts.

DATED:	25	June	1993

9906021961

Б

IOBE REVOCABLE TRUST

By Joseph H. Joke, Co-Trusten Joseph H. Joke, Co-Trusten By history A. John, Co-Trustee

Mark J. John . 17, 7, -) }-5. Stephanle A. Jobe

John Schaller, Truston

The second second second

JENSEN FAMILY TRUST

David Bars

By ___

Diano Bark

DATED:

DATED:

Claudia Bark



STATE OF WASHINGTON

STATE OF WASHINGTON

COUNTY OF KING

COUNTY OF KING

1.85

) 58

ì

]] እ 9906021961

THES IS TO CERTIFY that on this _____day of ______, 1907. before met, a Notary Public in and for the State of Washington, duly commissioned and sworn, range Mark J. Jobe and Stephanie A. Johe, hushanid and wife, personally known or having presented satisfactory evidence to be the individuals described in and who executed the within instrument, and acknowledged that they signed the same as their free and voluntary act and deed for the uses and purposes therein montioned WIENESS MY HAND and official seal the day and year in this certificate first above written.

Print Name.
Notary Public in and for the State of
Weshington, rosiding at
Exmination date.

STATE OF WASHPHERN COUNTY OF EING CLARK

THIS IS TO CERTIFY that on this 24 "Ray of <u>JUNE</u>. 1997, before me, a Notary Public, in and for the State of Washington, duly commissioned and swarm, name John Schaller, persenally known or having presented satisfactory evidence to be the Trustee of the Jensen Pamily Trust, the Trust that escentical the foregoing in-trument, and acknowledged the said instrument to be the free and voluntary act and deed of said Trust for the uses and purposes therein mentioned, and on nath stated that they are authorized to execute the said document.

WITNESS MY HAND and official soal the day and program this certificate first above written



Proft Namer JACKIE C. TINDALL Notary Public In and for the State of NevAna Washington, residing at Bourber City, NU Expiration date: 10-17-99

Kansa STATE OF § COUNTY OF THINK DOUGLAS

THIS IS TO CERTIFY that on this day of the part of the part of the second set of the

WITNESS MY HAND and afficial seal the day and year in this purtificate first above written.

TRICIA L. BOYD NOTARY PUBLIC WATE OF KANNA Print Name: TRICHT L. DOYD Notary Public in and for the State of WY APPT, EXTRES 119 Wissiongton, residing at Laurenau of KS Expiration date: 14 9 2000 Kansus

STATE OF WASHINGTON

CODNEY OF KING

9906021961

÷e

THIS IS TO CERTIFY that on this ______day of _______. 1997, hofore me, a Notary Public, in and for the State of Washington, dily commissioned and sworp, cause David Bark, personally known or having presented satisfactory evidence to be the individual described in and who executed the lorgoing instrument and acknowledged the said instrument to be the free and voluntary act and deed of said Trust for the uses and purposes therein mentioned, and on oath stated that they are authorized to execute the said document.

WITNESS MY HAND and official seal the day and year in this continuate first above written.

Print Name	
	in and for the State of
Washington, r	esiding at
Expiration dal	

STATE OF WASHINGTON

COUNTY OF MNG

1 1 55 1

1.89

1

THIS IS TO (JJRTHY that on this ______day of ______, 1997, before me, a Notary Public, in and her the State of Washington, duty commissioned and avoin, came Diane Back, personally known or baying presented satisfactory evidence to be the individual described in and who executed the loregoing instrument, and acknowledged the said instrument to be the free and voluntary act and deed of said Trust for the uses and purposes therein mentioned, and on oath stated that they are authorized to ever us the said document.

WITNESS MY HAND and official seal the day and year in this certificate first shove written

Fort Name.
Notary Public in and for the State of
Washington, residing at
Examplion date:

a si sa da

STATE OF WASHINGTON

COUNTY OF KING

THIS IS TO CERTIFY that on this _____day of ______. 1097, before me, a Notary 2cblic, in and for the State of Washington only commissioned and sworn, came Claudia Bark, personally known m having presented satisfactory evidence to be the individual described in and who executed the foregoing instrument, and acknowlodged the said instrument to be the free and voluntary act and deed of said Trust for the uses and purposes therein mentioned, and on uath stated that they are authorized to execute the said document

ł 9.2

WITNESS MY HAND and official seal the day and year in this carlificate first above written.

Print Narue
Notary Public in and for the State of
Washington, residing at
Expiration date:

STATE OF WASHINGTON

COUNTY OF KING

9906021961

THIS IS TO CERTIFY that on this 24 day of 1000 . 1997, before us, a Notary Public, in and for the State of Washington, doly, commissioned and word, came David Bark, personally known or having presented satisfactory endemonents be the individual described in and who executed the raying presented satisfactory dynamics to be the deriving at orisonation in and who associated the tangoing instrument, and acknowledged the said instrument to be the free and voluntary act and deed of said Trust for the uses and purposes therein mentioned, and on said spectrum they are automand to ever use the said document WITNESS MY HAND and official scal the day and years these or the attentions above written.

85

43

Principal Contract of the State of Washington on Sold and the State of Stat

STATE OF WASHINGTON

COUNTY OF KING

THIS IS TO CERTIFY that on this day of and for the State of Washington, duty amamissioned and sworn, Game Diane Bark, personally known or having presented ratisfactory evidence to be the individual described in and who execute d the foregoing instrument, and acknowledged the said instrument to be the free and voluntary act and deed of solid Trust for the uses and purposes therein mentroped, and on oath stated that they are authorized to execute the said document

WITNESS MY HAND and official seal the day and year in this certificate first above written

Print Name. Nutary Public in and for the State of Washington, resuling at ____ Expiration dates.

STATE OF WASHINGTON

COUNTY OF KING.

-70

THIS IS TO GERTIFY that on this ______day of ______. 1997, before me, a Netary Public, in and for the State of Washington, duly commissioned and sworn, cance Claudia Bark, personally known or having presented satisfactory, evidence to be the individual described in and who oxercled the foregoing instrument, and acknowledged the said instrument to be the fuer and voluntary act and deed of said Trust for the uses and purposes therein mentioned, and on oath stated that they are authorized to execute the said document.

ss

]] 55

1

WEINESS MY HAND and official seal the day and year in this cortificate first above written.

Print Name: Notary Public, mand for the State of Washington, residing at _________ Expiration date:

STATE OF WASEINGTON

COUNTY OF KING

9906021961

FHIS IS TO CERTIFY that on this _____day of ________. 1997, before me, a Notery Public, m and for the State of Washington, duly commissioned and sworn, same David Batk, personally known or having presented satisfactory exclusion to be the individual described in act who executed the foregoing instrument, and acknowledged the said instrument to be the free and voluntary act and deed of said Trust for the uses and purposes therein mentioned, and on oath stated that they are authorized to execute the said document.

WITNESS MY HAND and official seal the day and year in this certificate first above written.

		Print Name Netary Public in and for the State of Washington, residing at Expiration date:
STATE OF WASHINGTON	1	
OUNTY OF KING	1 88 }	

THIS IS TO CERTIPY that in the $x_2^{(1)}$ day of <u>14282</u>. 1997, before me, a Notary Public, m and for the State of Washington, duly commissioned and sworn, came Diane Back, personally known or having presented satisfactory evidence to be the individual described in and who executed the foregoing instrument, and acknowledged the sair instrument to be the free and voluntary act and deed of said Trust for the user and purposes therein mentioned, and on oath stated that they are anthorized to ever use the said document.

WITNESS MY HAND and official sufficiency and year in this certificate first above written



Print Name: <u>Print of Hanguist</u> Print Name: <u>Print of Hanguist</u> Notary Public in and for the Stale of Washington, residing at <u>Redorand</u> Expiration dates 2/35/3600

and the second second second

(h

ACCESS EASEMENT

n-

Attess EASEMENT 1 The south 0.50 feet of the northeast quarter and the north 50.50 feet of the southeast quarter of Soction 29. Township 25 North, Range 8 East, Willametto Meridian in King County, Washington, lying westerly of East Lake Sammamish Parkway N.E. and easterly of the Northern pacific Railroad Right of Way.

9906021961

25

EXHIBIT A

The "Jensen Family Trust Property" includes:

, 0740 pt 0246 m

Lots 17 through 21, of block 6. Plat of Inglewood, recorded in Volume 3. Page 169 of Plats, records of King County, Washington. The south 125 feet of the northeast cuarter of Section 29, Township 25 North. Range 6 East, Willamette Maridian, in King County, Washington, lying westerly of the Northern Pacific right of way.

9906021961

1

.

EXHIBIT B

A STORE STORE

The "Jobe Revocable Trust Property" includes:

Lots 13 through 17 and Lots 21 and 22 of Block 5. Plat of highewood, recorded in Volume 3, Page 169 of Plats, records of King County, Washington.

The "Mark Jobe Property" includes:

Lots 11 and 12 of Block 5, Plat of Inglewood, recorded in Volume 3, Page 169 of Plats, records of King County, Washington.

Ì

7**2**

ي.

EXHIBIT C

No. Contraction

BASTAN STATIST

After Recording Return To:

reavided of EASEMENT FOR UTILITIES

9906021961

e.

This EASEMENT FOR UTLITIES agreement is made with reference to the following facts:

Α. ("Grantor") is the owner of the property legally described on Exhibit "A". (Tax Parcel No.

Hereafter referenced as Grantor's Property

_____ ("Grantee") is the owner of the property legally в. described as follows:

> Lots 11-17, and Lots 21 and 22, Block 5, Inglewood Addition Plat, Vol 3 of Plats, page 169, records of King County, Washington

Hereafter referenced as Grantee's Property.

Grantor, in accordance with the terms of an option agreement, and for good and valuable consideration, hereby conveys the following easement to Grantee:

EASEMENT. 1.

والمراجع والمراجع والمراجع والمحاج وال

1.1 Granter hereux conveys and grants to Grantice a non-exclusive perpetual essement for underground utilities over, under and across that portion of Parcel "A" (i) adjacent to and/or along the payed readway, and (ii) which is the minimum width necessary to comply with applicable law or requirements of the utility providing the service. If for reasons of topography it is reasonably necessary to bury some or all of the utility under the paved readway, the essement may extend the minimum width necessary into the readway Grantee shall promptly repair any damage to the readway caused by the installation of the utility. ublaty

12 Grantor also conveys to Grantee, in conjunction with the conveyance of the utility easement, a non-exclusive perpetual easement of sufficient width to allow the installation.

> EXELUTION Page 1 of 2

and the second second

States of the second second

ø

-

ł

Ì

construction, maintenance and reprain of utilities within the easement.

APPURTENANT EASEMENT. The easements granted herein shall be for the benefit of, and appurenant to. Grantee's Property. This agreement shall run with the land, and shall be 2. binding upon the heirs, successors and assigns of the parties herein.

GRANTEE

Dated:

Dated:

Dated;

Dated:

GRANTOR

в

2

3906021961

STATE OF WASHINGTON)) 55 COUNTY OF KING }

On this day personally epipeated before me______to me known to be the individuals described in and who executed the within and foregoing instrument, and ecknowledged to me that they signed and sealed said instrument as a free and voluntary act and deed for the uses and purposes therein mentioned.

GIVEN under my hand and official seal this _____ day of ______

Print Name______ NOTARY PUBLIC in and for the State of Washington, residing at _____ My commission expires

Life intervention of a

Page 2 of 2

After Recording Return To: Rodgers Deutsch & Turner 3 Lake Bellevue Drive, #100 Bellevue, WA 98005

٩.

ľ



COVER SHEET

DOCUMENT TITLE: Easement for Utilities GRANTOR(S): Jensen Family Trust, John Schaller Co-Trustee 1. Joseph H. Jobe and Shirley A. Jobe, Co-Trustees of the Jobe GRANTEES: **Revocable Trust** 2. Mark J. Jobe and Stephanie A. Jobe, husband and wife THE SOUTH 0.50 FEET OF THE NORTHEAST QUARTER AND THE NORTH 50.50 FEET OF THE SOUTHEAST QUARTER AND SECTION 29, TOWNSHIP 25 NORTH, RANGE 6 EAST, WILLAMETTE MERIDIAN IN KING COUNTY, WASHINGTON, AS LEGAL DESCRIPTION: FURTHER DESCRIBED ON EXHIBIT "A". N 4 ASSESSOR'S PROPERTY Unknown. (The property is a portion of a vacated roadway.) TAX PARCEL NO:

. 2

g in jobe discover man

AFTER RECORDING RETURN TO:

۴,

Harry Solutioll DAPPIL A. Deutich P.O.: Box 21046 THEE LAKE BELL DR. #190 Soulle, WA 98341-3046 BELLEURG WA 9805

EASEMENT FOR UTILITIES

This EASEMENT FOR UTILITIES agreement is made with reference to the following facts:

A. The Jensen Family Trust ("Grantor") is the owner of the property legally described on Exhibit "A." Hereafter referenced as Grantor's Property.

B. Joseph H. Jobe and Shirley A. Jobe, Co-Trustees of the Jobe Revocable Trust, dated June 3, 1988, and Mark J. Jobe and Stephanic A. Jobe, husband and wife, ("Grantee") are the owners of the property legally described as follows:

Lots 11-17, and Lots 21 and 22, Block 5, Inglewood Addition Plat, Vol. 3 of Plats, page 169, records of King County, Washington.

Hereafter referenced as Grantee's Property,

<u>,</u>

Grantor, in accordance with the terms of an option agreement, and for good and valuable consideration, hereby conveys the following easement to Grantee:

1. EASEMENT.

100 To 100

1.1 Grantor hereby conveys and grants to Grantee a non-exclusive perpetual easement for underground utilities over, under and across that portion of parcel "A" (i) adjacent to and/or along the paved roadway, and (ii) which is the minimum width necessary to comply with applicable law or requirements of the utility providing the service. If for reasons of topography it is reasonably



12

19991028001469 PAGE 002 DF 005 10/20/1999 15 87 FING COUNTY, NO

necessary to bury some or all of the utility under the paved roadway, the easement may extend the minimum width necessary into the roadway. Grantee shall promptly repair any damage to the roadway caused by the installation of the utility.

1.2 Grantor also conveys to Granten, in conjunction with the conveyance of the utility easement, a non-exclusive perpetual easement of sufficient width to allow the installation, construction, maintenance and repair of utilities within the easement.

APPURTENANT EASEMENT. The easements granted herein shall be for the 2, benefit of, and appurtement to, Grantse's Property. This agreement shall run with the land, and shall be binding upon the heirs, successors and assigns of the parties herein.

GRANTOR

۲,

GRANTEE

Jensen Family Trust

Jobe Revocable Trust

By John Schaller, Co-Trustee Dated: August 24, 1999

frits-

Бy Joseph/H. Johe/ Co-Trustee Dated:

by Mirley a Jofe Shirley A. Jobe Co Turstee

Mark J. Joke_ Mark J. Jobe, Individually

Stephanic A. Jobe, Individually

12



Page 2 of 3

19991028001469 PIKE 063 OF 665 18728-1999 15 67 KURD COUNTY, 49

Main 48 Sant buildingen

~~~ 日本法法法

。 (例) 在 (1) A (1

٩, Nevada STATE OF WASHINGTON COUNTY OF HAR (IL I certify that I know  $\sigma_{1}$  have satisfactory evidence that John Schaller is the person who appeared before me, and said person acknowledged that he signed this instrument, on oath stated that he is authorized to execute the instrument and acknowledged it as a Go-Trustee of the Jensen Family Trust to be the free and voluctory act and deed for the uses and purposes mentioned in this instrument. GIVEN under my hand and official seal this 244day of ( llious 1999. Print Name UNN NOTARY PUBLC in and for the State of Washington, resulting at Boulderd <u>Id erci</u> Nev Neurda. My commission expires 10 - 2 5 -02 STATE OF WASHINGTON 55 COUNTY OF KING Eccetify that I know or have satisfactory evidence that Joseph H. Jube and Shirley A. Jobe are the persons who appeared before me, and said persons acknowledged that they signed this instrument, on oath stated the transfer authorized to execute the instrument and acknowledged it as a Co-Trustees of the jobs revealed to the free and voluntary act and deed for the uses and purposes mentioned to for metapele. nd official scal this lever 1999 Profit Name Sylver A S. THOM NOTARY PUBLIC: in and for the State of Washington, residing at Bulley re-THOMSON ÖFW "rearning and My commission expires \_ 4-20 STATE OF WASHINGTON 1 } \$5 COUNTY OF KING I certify that I know or have satisfactory evidence that Mark J. Jobe and Stophanic A: Jobe are the persons who appeared before me, and said person acknowledged that they signed this instrument with under the satisfactory acknowledged that they are the satisfactory and said person acknowledged that they are the satisfactory acknowledged that they are the satisfactory and satisfactory acknowledged that they are the satisfactory acknowledged that the sat see and voluntary act for the uses and purposes mentioned in this and acknowledged instrument. Give cial seal this uo outi , 1999, **X3** AU 44 Rennerd Name (typed or priviled) System (typed or priviled) NOVARY PUBLIC in and for the State of Washington, residing at <u>Declement</u> My appointment explices: <u>4-30-01</u> OFWAG 12.575165P GAUSERSELSSBARKGENSNPAM TRSAUTUTY, KAS Page 3 of 3 19991828881469 PACE #84 OF 005 10/20/1999 [5 67 K1H9 COUNTY, LA S HICHEL RODO DAS 12.00 . 1

# EXHIBIT "A"

CANN The south 0.50 feet of the northeast quarter and the north 50.50 feet of the southeast quarter of Section 29, Township 25 North, Range 6 East, Willamette Meridian in King County, Washington, lying westerly of East Lake Sammamish Parkway N.E. and easterly of the Northern Pacific Railroad Right of Way.



19991820881469 PAGE 185 OF 1865 18-28-1999 15 87 KING COUNTY, UN

. .

f

1

å

Ĩ,

150

Recording Requested By And When Recorded Mail To:

King County Water and Lands Resources Division Open Space Acquisitions Unit 201 South Jackson Street, Suite 600 Seattle, WA 98104



### DEED OF RIGHT TO USE LAND FOR PUBLIC RECREATION PURPOSES

Grantor [Seller]: <u>King County, a political subdivision of the State of Washington</u> Grantee [Buyer]: <u>The State of Washington</u>. Legal Description (abbreviated): <u>Lots 1-4 & 18-58, Blk 9, Lots 36-40, Blk 7, Vac. Illinois Avc</u> adjoining Blks 6, 7 and 9. Lots 1-10 & 17-27, Blk 6 & vac, <u>St. adj., AND Lots 11-16 Blk 6,</u> Inglewood, Vol. 3, pg. 169, Additional legal(s) on Page 4-5.

Assessor's Tax Parcel ID#: <u>357530-0591, 357530-0592, 357530-0460, 357530-0365, 357530-</u>0260, 357530-0340, and 357530-0370.

Project [Area]: Lake Wilderness Trail Conversion.

The Grantor, <u>King County</u>, for and in consideration of menies coming in whole or in part from the Outdoor Recreation Account of the General Fund of the State of Washington and in fulfillment of terms of the Project Agreement identified below, conveys and grants to the State of Washington individually and as the representative of all the people of the State, the right to use the real property described below forever for the outdoor recreation purposes.

Those purposes are described in the Project Agreement entered into between the Grantor and the State of Washington through the Interagency Committee for Outdoor Recreation entitled <u>Lake Wilderness Trail</u> Project Number <u>80-052A</u> signed by the Grantor on the <u>26th</u> day of <u>March</u>, 1980 and by the Interagency Committee on the <u>11th</u> day of <u>March</u>, 1980 and the application and supporting materials which are on file with the Grantor and the state in connection with the Project Agreement.

The Grantor will not make or permit to be made any use of the real property described in this deed, or any part of it, which is inconsistent with the right to use for public outdoor recreation herein granted unless the state, through the Interagency Committee for Outdoor Recreation or its successors, consents to the inconsistent use, which consent shall be granted only upon conditions which will ensure that other outdoor recreation land of at least equal fair market value at the time of change of use and of nearly as feasible equivalent usefulness and location for the public

. 1 .

*Pe*P

recreation purposes for which state assistance was originally granted will be substituted in the manner provided in RCW 79A.25.100 for marine recreation land, whether or not the real property covered by this deed is marine recreation land. RCW 79A25.100 teads as follows:

"Marine recreation land with respect to which money has been expended under RCW 43.99.080 (recodified as RCW 79A.25.080) shall not, without the approval of the committee, be converted to uses other than those for which such expenditure was originally approved. The committee shall only approve any such conversion upon conditions which will assure the substitution of other marine recreation land of at least equal fair market value at the time of conversion and of as nearly as feasible equivalent usefulness and location."

The real property covered by this deed is described as follows:

ATTACHMENT " $\Lambda$ ", by this reference incorporated hereto and made a part hereof.

This deed shall in no way modify or extinguish the function of the Grantor under the Project Agreement, including the Grantor's functions to operate and maintain the land as set out in the Project Agreement.

.2306 BY:

SS.

)

# STATE OF WASHINGTON )

COUNTY OF KING

THES IS TO CERTIFY that on this <u>3</u> day of <u>APA+</u>, 2066, before me the undersigned Notary Public in and for the State of Washington, duly commissioned and sworn, personally appeared <u>Mark Issaeson</u>, to me personally known to be the <u>Division Director of Water and Land Resources Division</u> of King County, and that he/she executed the foregoing deed and acknowledged to me that he signed and sealed the same as the free and voluntary act and on oath stated that he was authorized to execute said instrument and that the seal affixed is the scal of said King County, Washington.

WITNESS my hand and official seal the day and year in this certificate first above written.



Leic DIEL Printed Name

Notary Public in and for the State of Washington, residing In Karal County.

My Commission Expires: 6/30/06 .

# ATTACHMENT "A"

#### BARK-JENSEN:

#### PARCEL A:

Lots 1 through 4, inclusive, and Lots 18 through 58, inclusive, all in Block 9, Inglewood, according to the plat thereof, recorded in Volume 3 of Plats, page 169, in King County, Washington:

EXCEPT that portion lying Westerly of the Basterly margin of the Northern Pacific Railroad Company right of way, as conveyed by deed recorded under Recording Number 305111.

#### PARCEL B:

That portion of Lots 36 through 40, Block 7, Inglewood, according to the plat thereof, recorded in Volume 3 of Plats, page 169, in King County, Washington, lying Westerly of the Westerly margin of East Lake Sammanish Parkway Northeast (Issaquah-Redmond Road Rev. No.2):

EXCEPT that portion lying Westerly of the Easterly margin of the Northern Pacific Railroad Company right of way, as conveyed by deed recorded under Recording Number 305111.

#### PARCEL C:

All that portion of Illinois Avenue (also known as 202<sup>nd</sup> Avenue Northeast) as shown and dedicated to the public in Inglewood, according to the plat thereof, recorded in Volume 3 of Plats, page 169, in King County, Washington, lying Southwesterly of a line located 30 feet (measured perpendicularly to) Southwesterly of and parallel with the centerline of East Lake Sammannish Parkway Northeast, as vacated in King County Superior Ceurt Cause Number 91-2-20802-6;

## PARCEL D:

That portion of Lots 1 through 10 and 17 through 27, Block 6, Inglewood, according to the plat thereof, recorded in Volume 3 of Plats, page 169, in King Connty, Washington, lying Westerly of the Westerly margin of East Lake Sammamish Parkway Northeast (Issaquah-Redmond Road Rev. No. 2;

EXCEPT that portion lying Westerly of the Easterly margin of the Northern Pacific Railroad Company right of way, as conveyed by deed recorded under Recording Number 305111;

-4-

AND EXCEPT those portions conveyed to King County for road purposes by deeds recorded under Recording Numbers 625790, 983353, 983354 and 983355;

AND EXCEPT that portion condemned for road in King County Superior Court Cause Number 106364;

AND EXCEPT those portions reserved for road by King County in deeds recorded under Recording numbers 860989 and 2957937;

TOGETHER WITH those portions of vacated Ash Street (Northeast 16<sup>th</sup> Street) and Depot Street adjoining, vacated by King County Superior Court Cause Number 94-2-14451-1, as would attach by operation of law.

#### PARCEL E:

That portion of Lots 11 through 16, Block 6, Inglewood, according to the plat thereof, recorded in Volume 3 of Plats, page 169, in King County, Washington, lying Westerly of the Westerly margin of East Lake Sammamish Perkway Northeast (Issaquab-Redmond Road Rev. No. 2);

EXCEPT those portions conveyed to King County for road purposes by deeds recorded under Recording Numbers 983354 and 983356;

AND EXCEPT that portion reserved for road in deed recorded under Recording Number 796006;

TOGETHER WITH that portion of vacated Ash Street (Northeast 16<sup>th</sup> Street) adjoining, vacated by King County Superior Court Cause Number 94-2-14451-1, as would attach by operation of law.

PARCEL F:

That portion of the South 50 feet of Government Lot 2, in Section 29, Township 25 North, Range 6 East, W.M., in King County, Washington, lying West of Issaquah-Redmond Road;

EXCEPT any portion lying Westerly of the Easterly margin of the Northern Pacific Railway Company right of way.

-5 -

357530-0365-02

# SUBDIVISION GUARANTEE

Guarantee No.: G-6329-000007869

Order No.: 01148-52095

Fee: \$500.00

Dated: January 08, 2016

Issued by

# STEWART TITLE GUARANTY COMPANY

Stewart Title Guaranty Company (the "Company"), guarantees the County of King and any City within which said subdivision is located in a sum not exceeding \$1,000.00 that, according to those public records which, under the recording laws, impart constructive notice of matters affecting the title to the land included within the exterior boundary shown on the map of the subdivision, the only parties having any record title interest in said land whose signatures are necessary, on the certificates consenting to the recordation of said map and offering for dedication any streets, roads, avenues and other easements offered for dedication by said map as referred to in the guarantee.

Signed under seal for the Company, but this Guarantee is to be valid only when it bears an authorized countersignature.

Countersigned by:

Authorized Countersignature

Stewart Title Company 18000 International Blvd, Suite 500 SeaTac, WA 98188 Agent ID: 470047





Matt Morris President and CEO

Cau

Denise Carraux Secretary

Guarantee Serial No.

G-6329-000007869

In writing this company please address it at P.O. Box 2029, Houston, Texas 77252, and refer to the printed Serial Number.

# SUBDIVISION GUARANTEE

Prepared by: Stewart Title Company 18000 International Blvd, Suite 500 SeaTac, WA 98188

Order Number: 01148-52095

Guarantee No.: G-6329-000007869

Effective Date: January 08, 2016 at 8:00 am

Customer Reference: Inglewood/Lake Sammamish

Premium: \$500.00 Sales Tax: \$47.50 Total: \$547.50

OWNERS: King County, a political subdivision of the State of Washington

LEGAL DESCRIPTION:

SEE EXHIBIT A ATTACHED HERETO

## SUBJECT TO:

1. The property herein described is carried on the 2016 tax rolls as exempt; however, it will become taxable from the date of transfer to a taxable entity and subject to the lien of real property taxes for prior years, if any.

Tax Account No.: 357530-0365-02 Special charges for the year 2016 for said account number are not yet available nor payable until February 15, 2016.

Special charges for the year 2015 billed under said account number have been paid in full in the amount of \$219.88.

Note: King County Treasurer, 500 4th Avenue, 6th Floor Admin. Bldg., Seattle, WA 98104 (206) 296-7300 Web Address: http://webapp.metrokc.gov/kctaxinfo/.

- 2. Liability for sewer treatment capacity charges that may be assessed but not disclosed in the public records. Please contact the King County Capacity Charge Department for further information at 206-296-1450.
- 3. Notice of Water/Sewer Connection Charges, filed by Sammamish Plateau Water and Sewer District, and the terms and conditions thereof, but not limited to possible assessments recorded under Recording No(s). 20141201000778, 20150824000615, 20150824000616 and 20150824000617.
- 4. Please be advised that our search did not disclose any open deeds of trust of record. If you should have knowledge of any outstanding obligation, please contact the title department immediately for further review.
- 5. Any unrecorded leaseholds, right of vendors and holders of security interest on personal property installed upon said property, and right of tenants to remove trade fixtures at the expiration of the term.

 Covenants, conditions, restrictions and easements, if any, in declaration of restrictions, and any amendments thereto: Recorded: May 16, 1990

| Recorded:      | May 16, 1990 |
|----------------|--------------|
| Recording No.: | 9005161176   |

7. Terms and Conditions of the following:

| Type of Document:<br>Recorded: | Deed of Right to Use Land for Public Recreation Purposes<br>April 5, 2006 |
|--------------------------------|---------------------------------------------------------------------------|
| Recording No.:                 | 20060405001180                                                            |
| First Party:                   | King County, a political subdivision of the State of Washington           |
| Second Party:                  | The State of Washington                                                   |
| (Includes other property)      |                                                                           |

- 8. Recording Number of the vesting deed herein is 20020906000899. (Includes other property)
- 9. Name and address of the taxpayer herein, according to King County Tax Rolls:

King County - Parks 201 South Jackson Street #700 Seattle, WA 98104

ps

# SUBDIVISION GUARANTEE

# Order Number: 01148-52095

# Guarantee No.: G-6329-000007869

This Guarantee and the legal description given herein are based upon information supplied by the applicant as to the location and identification of the premises in question, and no liability is assumed for any discrepancies resulting therefrom. This report does not represent either a commitment to insure title, an examination of or opinion as to the sufficiency or effect of the matters shown, or opinion as to the marketability of title to the land.

# EXHIBIT "A" LEGAL DESCRIPTION

That portion of Lot 22, Block 6, Inglewood, according to the plat thereof recorded in Volume 3 of Plats, page 169, records of King County, Washington, lying Easterly of the Easterly margin of the Northern Pacific Railroad Company right of way, as conveyed by deed recorded under Recording Number 3051111.

Sammamish Plateau Water and Sower Dist 1510 – 228<sup>th</sup> Avenue SE Sammamish, WA 98075



# NOTICE OF ADOPTION OF CONNECTION CHARGE REGULAR SEWER LOCAL FACILITY CHARGES FOR SAMMAMISH PLATEAU WATER AND SEWER DISTRICT

Reference #'s: NONE

Granter(s): Sammamish Plateau Water and Sewer District 1510 - 228<sup>th</sup> Avenue SE Sammamish, WA 98075

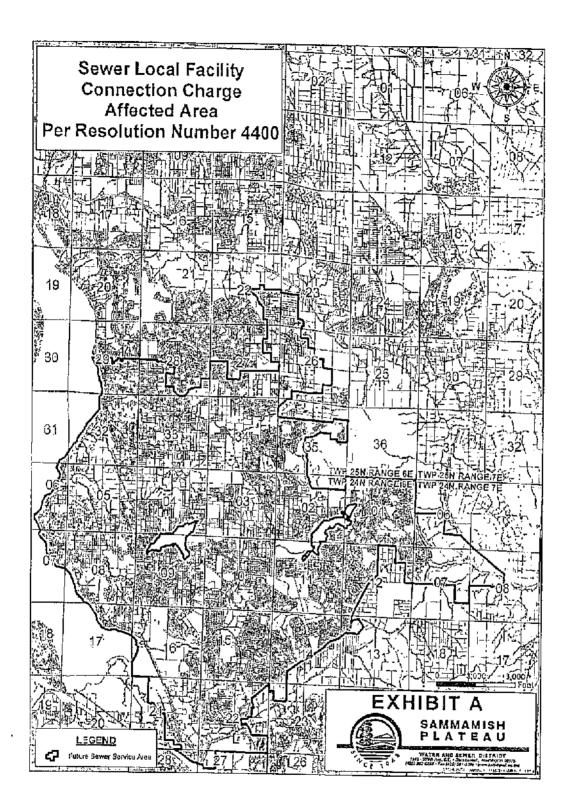
Grantec(s): The Public

Legal Description: Section \_\_\_\_, Township \_\_\_North, Range \_\_\_\_East Additional legal description is on page(s) \_2\_\_ of document in the form of a map.

Tax Parcel ID: \_\_\_\_\_

Notice is hereby given pursuant to RCW 65.08 that the Sammamish Plateau Water and Sower District Board of Commissioners on September 2, 2014 approved a Regular Sewer Local Facility Connection Charge by the adoption of Resolution Number 4400, affecting the property indicated on Exhibit "A" attached hereto.

These charges are due and payable when property owners seek to connect to or use the District's sewer system.



Sammamish Plateau Water and Sewer District 1510 – 228<sup>th</sup> Avenue SE Sammamish, WA 98075



# NOTICE OF ADOPTION OF CONNECTION CHARGE REGULAR WATER LOCAL FACILITY CHARGES FOR SAMMAMISH PLATEAU WATER AND SEWER DISTRICT

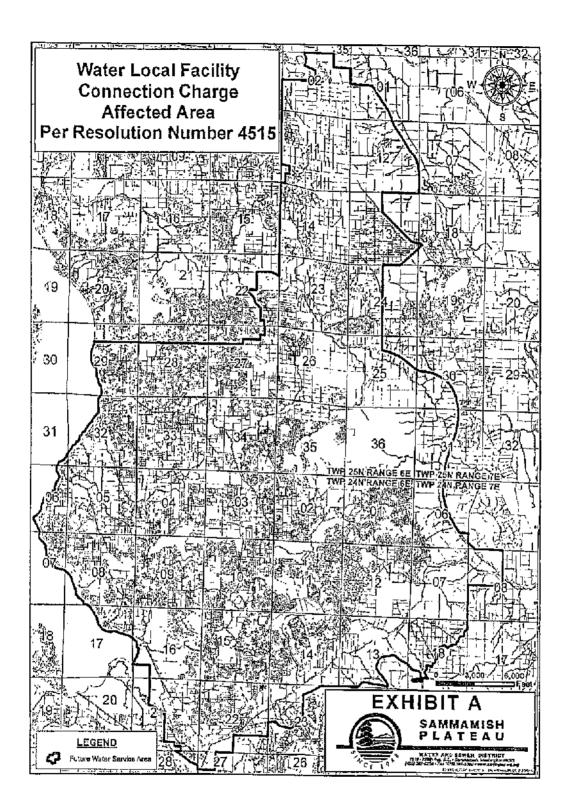
Reference #'s: NONE

- Grantor(s): Sammamish Plateau Water and Sewer District 1510-228<sup>th</sup> Avenue SE Sammamish, WA 98075
- Grantee(s): The Public
- Legal Description: Section \_\_\_\_, Township \_\_ North, Range \_\_\_ East Additional legal description is on page(s) \_2\_ of document in the form of a map.

Tax Parcel ID;

Notice is hereby given pursuant to RCW 65.08 that the Sammamish Plateau Water and Sewer District Board of Commissioners on July 20, 2015 approved a Regular Water Local Facility Connection Charge by the adoption of Resolution Number 4515, affecting the property indicated on Exhibit "A" attached hereto.

These charges are due and payable when property owners seek to connect to or use the District's water system.



.....

Sammamish Plateau Water and Sewer District 1510 – 228<sup>th</sup> Avenue SE Sammamish, WA 98075



# NOTICE OF ADOFTION OF CONNECTION CHARGE SEWER GENERAL FACILITY CHARGES FOR SAMMAMISH PLATEAU WATER AND SEWER DISTRICT

Reference #'s: NONE

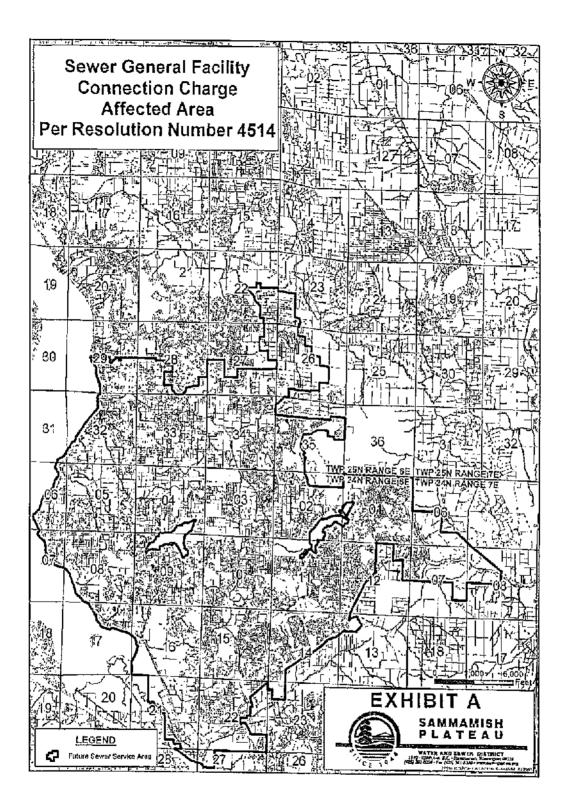
- Grantor(s): Sammamish Plateau Water and Sewer District 1510 – 228<sup>th</sup> Avenue SE Sammamish, WA 98075
- Grantee(s): The Public
- Legal Description: Section \_\_\_\_, Township \_\_ North, Range \_\_\_ East Additional legal description is on page(s) \_2\_ of document in the form of a map.

Tax Parcel ID:

Notice is hereby given pursuant to RCW 65.08 that the Sammamish Plateau Water and Sewer District Board of Commissioners on July 20, 2015 approved Sewer General Facility Connection Charges by the adoption of Resolution Number 4514 affecting the property indicated on Exhibit "A" attached hereto.

These charges are due and payable when property owners seek to connect to or use the District's sewer system.

. . .



\_\_\_\_\_

Sammamish Plateau Water and Sewer District 1510 – 228<sup>th</sup> Avenue SE Sammamish, WA 98075



# NOTICE OF ADOPTION OF CONNECTION CHARGE WATER GENERAL FACILITY CHARGES FOR SAMMAMISH PLATEAU WATER AND SEWER DISTRICT

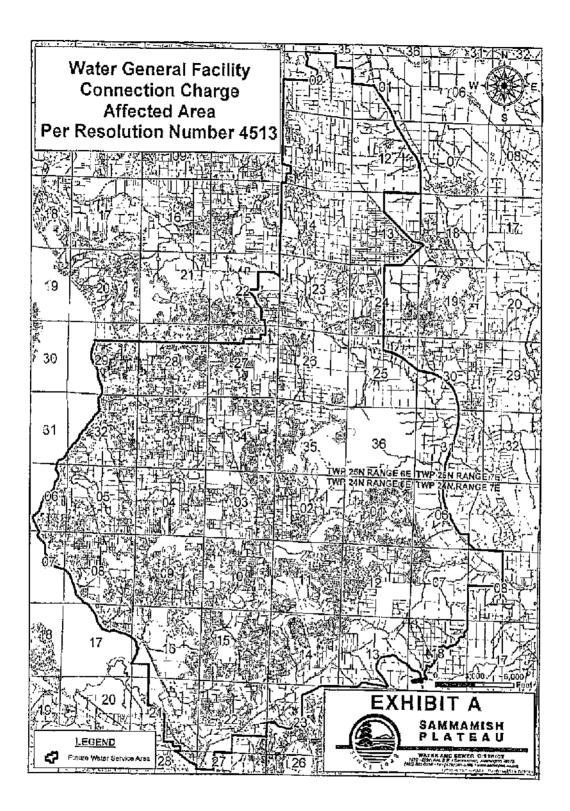
Reference #'s: NONE

- Grantor(s): Sammamish Plateau Water and Sewer District 1510 – 228<sup>th</sup> Avenue SE Sammamish, WA 98075
- Grantee(s): The Public
- Legal Description: Section \_\_\_\_, Township \_\_\_ North, Range \_\_\_\_ East Additional legal description is on page(s) \_\_\_\_ of document in the form of a map.

Tax Parcel ID:

Notice is hereby given pursuant to RCW 65.08 that the Sammanish Plateau Water and Sewer District Board of Commissioners on July 20, 2015 approved Water General Facility Connection Charges by the adoption of Resolution Number 4513, affecting the property indicated on Exhibit "A" attached hereto.

These charges are due and payable when property owners seek to connect to or use the District's water system.



DESCRIPTION

(aglorroad, Whithingtone Territory, receptor all of holes & & 4 and S.M. & of Section 29, V. 25, N. R. F. W.M. Fing County Restoryton Territory. The initial Point is the South Rost Corner of said Section 28, R.26, N. R. 4, R. T.M. MUSTOR, Areanen and Later are us chorne, or plat.

# DEEKCATION.

Por all Mere by these preent - that ris I Paul Alexanian ad Mice & Hatchinson his relation will solve to Alexandro his relation solver have related as a solver to have related as a solver imple of the observe descers life imple of the observe descers this stat wal to hereby destart shis stat wal to hereby destart shis stat wal to hereby destart of the street solution because for the to street solution thereas and

| eu/e Ek.<br>1599.       | to 25 " view of dicity                           | 1.D        |
|-------------------------|--------------------------------------------------|------------|
|                         | 1. Pont Hate since as                            | Ð          |
|                         | duce Mathierson.                                 |            |
| •                       | - by I. Poul Hatokinson<br>her Steverney in free |            |
| alishing<br>Vinisan - S | John L. Ayer                                     | (          |
| H. Cary                 | Equilence 5 Ayer                                 | Ò          |
|                         | by John L. Myer.<br>her Astorneyin fi            | - 51<br>52 |
|                         | C Bagene Chapin                                  |            |

# HUTCHINSON AYER & CO.

# At first wes are string. But + Inar Storegors.

NAE

S.A.M.M.A.M.I.S.

AN

#### 

'ON'OK

#### Admoniedgment.

Texritory of Washington County of Hing | Dar is

to currey that on the set day of July A. D. 1889, before me a Notary Public in and for Hashunton Torribory, day comnews and sources, personally appeared I. But Matchinson for tunself and as Alterning in facts for his mig. Alter M. Natchinson, and the fillinger for himself and to Ultrady the fact for his wife Emetand E. Mayer and C. Eugene (Maning for finger for his wife Emetand to for the cultividicals, to script to be the cultividicals, to script to be the cultividicals the taked and who executed this information and concorded the based of the out seated the based of the source of the information and respectively at east closed one respectively as the free and voluntary act and the of the source of medical the first the source of the sources of the free and voluntary act

1. Ryer for the uses and proposed Barcin mentioner . Circh ander my hund and git

cherch and er my name and gy tial sent this 25 day of Taly A.D.1889.

Il Mittis Carr Notary Public



355**+**1 Telicitores 50 A.D. 1888 æ

ptr desigten

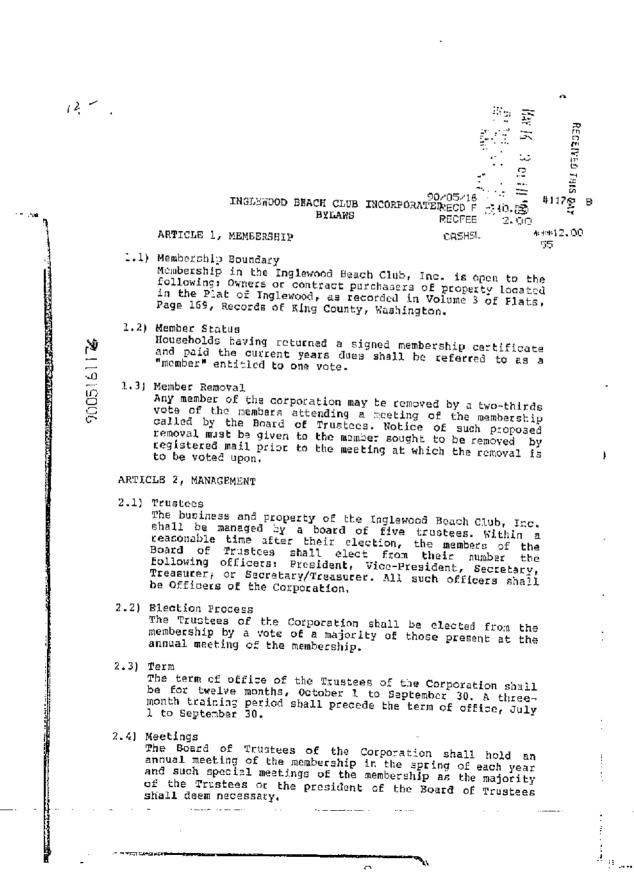
305111 n: Mane ur 1140 • Led Fall 55, 1984 4, 454 Magazine 8, 1999 - 91 te bes sort als hear in heal e 

Strate a strate of the st

ja po kao 

BEST OP ' MAILABLE

ptin Description



n

87.65

2.5) Voting

Each member of the Board of Truatees shall possess one vote in matters that come before the Board. Four Members of the Board of Trustees must be present for voting matters. Three votes shall be required to carry a motion. At any meeting of the membership of the Corporation, each member so present shall be entitled to one vote. A majority shall be required to carry a motion.

Ď

2.6) Trustee Removal

Any Trustee may be removed from office by a two-thirds vote of the members attending a meeting of the membership called by the Board of Trustees. Notice of such proposed removal must be given to the Trustee sought to be removed by registered mail prior to the meeting at which the removal is to be voted upon. A Trustee shall be removed following two unexcused absences from meetings of the Board of Trustees.

2.7) Trustee Replacement

Any vacancy occurring on the Board of Trustees by reason of the death, resignation, or removal of a Trustee shall be filled by appointment by the remaining Trustees. Such appointee shall serve during the unexpired term of the Trustee whose position has become vacant.

2

e. .....

2.8) Spending Limitation

The Board of Trustees shall limit their annual aggregate non-routine expenses, including but not limited to capital expenditures and legal expenses, to 25% of the prior years dues collections. Expenditures in excess of 25% must be approved by a two-thirds majority vote of paid members present at an ennual or special neeting of the membership where written notice of the meeting is given to all paid members disclosing the amount and purpose of the proposed excess non-routine expenditures.

ARTICLE 3, DUTIES OF OFFICERS

.3.1) President

The President of the Board of Trustees shall supervise all activities of the Corporation; execute all instruments in its behalf; preside at all meetings of the Board of Trustees and of the membership of the Corporation; call such meetings of the membership as may be deemed necessary, other than the annual meetings of the membership; and perform such other duties usually inherent in such an office.

3.2) Vice-President

- -----

The Vice-President of the Board of Trustees shall act in the President's absence, and perform other such tasks as the President may direct.

900516117<sub>6</sub>



3.3) Secretary It shall be the duty of the Secretary of the Board of Trustees to keep all records of the Board of Trustees and of the Corporation, and perform other acts as the President may direct.

υ

0

3.4) Treasurer

The Treasurer shall receive and be accountable for all funds The Treasurer shall receive and be accountable for all tunds belonging to the Corporation; pay all obligations incurred by the Corporation when payment is authorized by the Board of Trustees; maintain bank accounts in depositories designated by the Board of Trustees; and render periodic financial reports. The offices of Secretary and Treasurer may be combined in one office at the discretion of the Board of Trustees.

ARTICLE 4, DUES AND ASSESSMENTS

4.1) Authorization

3005161175

Dues and assessments must be authorized by the Bylaws. Changes in the annual dues amount and all special assessments must be authorized by a two-thirds majority vote of the paid members present at an annual or special meeting of the membership where written notice of the meeting is given to all paid members, disclosing the proposed dues amount or special assessment and the purpose for such action.

)

. 1 

4.2) Liability for Assessments

Each Member shall deem to covenant and agree to pay a yearly assessment or charge in the spring of each year for the purpose of funding the Inglewood Beach Club, Inc. for the purposes specified in the Inglewood Beach Club Articles of Incorporation as approved by the Secretary of the State of Washington, June 24, 1965.

- 4.3) Initiation Fees There shall be no initiation fees with respect to new members.
- 4.4) Effect of Non-Payment of Assessment The Corporation reserves the right to suspend the enjoyment rights of any member in the beach, or other common property, for any period during which an assessment payable by the member remains unpaid.

~

The following property subject to this declaration shall be exempt from the assessment charges, and liens created herein: All common properties owned by the Corporation. 4.5,1)4.5.2) All properties dedicated to public use. All properties exempted from taxation by the laws 4.5.3) of the State of Washington, upon the terms and to the extent of such legal exemption. ARTICLE 5, DISSOLUTION / SHARES PROGRAM 5.01) The Inglewood Beach Club property (lobs 14, 15, 16, 17, of block 4, Plat of Inglewood, as recorded in Volume 3 of Plats, page 169, records of King County, Wa.) commonly known as "the Beach", is set aside in perpetuity for the recreational use and enjoyment of the members of the Inglewood Beach Club. 5.02)

Ð

The Inglewood Beach Club property (all that portion of lots 37, 38, 39, 40, and 1 (one), Block 52, Plat of Inglewood, as recorded in Volume 3 of Plats, page 169, in King County, Wa, lying southwesterly of Inglewood Hill Road) commonly known as "the Triangle" is set awide in perpetuity for the recreational use and enjoyment of the members of the Inglewood Beach Club.

)

Â. E ITT

3.1) Dissolution

900516117<sub>5</sub>

5.1.1)

4.5; Exempt Property

Inglewood Beach Club Properties may be sold only if: :Inglewood Beach Club financial Failure is imminent, a majority of members sign consent to sell documents, and a majority of members present at a special meeting where all members have been notified by mail of the time and purpose of the meeting, vote to sell the Inglewood beach club properties.

5.1.2)

Upon disbursement of Inglewood Beach Club assets, each member shall receive dissolution proceeds in proportion to the number of shares that have been awarded to the member as compared with the total number of shares awarded to all members during the previous five year period.

~

0

2110.000 5.2) Shares Program 5.2.1) Award one share for each year of dues paid in the last 5 vears. 5.2.2} Award one share for each Annual Meeting attended in the last 5 years if the members dues have been paid. 5.2.3) Award five shares for each year of service as a Trustee during the lest 5 years. Shares shall be awarded to trustees only if Trustee performance has been satisfactory as determined by a majority vote of the other Trustees serving on the same board. 5.2.4) All awarded shares are non-transferable and attach to the member property represented. 5.2.59005161175 Current property owners may be awarded shares for paying prior years dues subject to the conditions, such as interest and penalty, as determined by the then-current Board of Trustees. 5.2.6) New property owners may be awarded shares for paying prior years dues without penalty or interest. 5,2,7) Shares shall not be awarded for prior years dues payments once disbursement of Inglewood Beach Club assets is undertaken. 5.2.8) All members may receive \$1.00 prior to the distribution of sale proceeds if it becomes legally expedient to do so. ARTICLE 6, AMENDMENTS 6.1) Amendment Regulrements These Bylaws may be amended by a majority vote of the Corporation's members present at an annual or special meeting of the membership where written notice of the meeting discloses fully the content and purpose of such proposed amendment. 5.2) Amendment Submittals Bylaw amendments may be submitted by either (1) the Board of Trustees, or (2) a member if submitted with 5 other member signatures, in time for publication in the Spring Newsletter or notice associated with a special meeting. .... . . .....

Ų.

Э

Ϊ, en

| <b>.</b>   | CERTIFICATE OF AMENDMENT                                                                                                                                                                                                                                                                                                                                                                                                                                                                                                                                                                                                                                                                                                                                                                                                                                                                                                                                                                                                                                                                                                                                                                                                                                                                                                                                                                                                                                                                                                                                                                                                                                                                                                                                                                                                                                                          | ·        |
|------------|-----------------------------------------------------------------------------------------------------------------------------------------------------------------------------------------------------------------------------------------------------------------------------------------------------------------------------------------------------------------------------------------------------------------------------------------------------------------------------------------------------------------------------------------------------------------------------------------------------------------------------------------------------------------------------------------------------------------------------------------------------------------------------------------------------------------------------------------------------------------------------------------------------------------------------------------------------------------------------------------------------------------------------------------------------------------------------------------------------------------------------------------------------------------------------------------------------------------------------------------------------------------------------------------------------------------------------------------------------------------------------------------------------------------------------------------------------------------------------------------------------------------------------------------------------------------------------------------------------------------------------------------------------------------------------------------------------------------------------------------------------------------------------------------------------------------------------------------------------------------------------------|----------|
| 900516117è | The undersigned, being all of the Trustees of the Inglewood Boach<br>Club. Inc., hereby certify that the foregoing are the 3rd,<br>amended Bylaws adopted at the annual meeting of the membership of<br>said corporation the 18th. Bay of April, 1990<br>President Daniel M. Nelson<br>Vice-President Daniel M. Nelson<br>Vice-President Daniel M. Nelson<br>Vice-President Daniel M. Nelson<br>Freasurer Paula Difference M. Evans<br>Treasurer Paula Difference Man Gordon<br>Trustee Difference Machine<br>Signed or attented before me on this 15 <sup>th</sup> day of <u>May</u> 1990<br>by the Board of Trustees of the Inglewood Beach Club,<br>Incorporated.                                                                                                                                                                                                                                                                                                                                                                                                                                                                                                                                                                                                                                                                                                                                                                                                                                                                                                                                                                                                                                                                                                                                                                                                              |          |
| Ŭ          | Terry Contraction of the second | :        |
|            | Notary Public in and for the State of Washington                                                                                                                                                                                                                                                                                                                                                                                                                                                                                                                                                                                                                                                                                                                                                                                                                                                                                                                                                                                                                                                                                                                                                                                                                                                                                                                                                                                                                                                                                                                                                                                                                                                                                                                                                                                                                                  | ,        |
|            | King County                                                                                                                                                                                                                                                                                                                                                                                                                                                                                                                                                                                                                                                                                                                                                                                                                                                                                                                                                                                                                                                                                                                                                                                                                                                                                                                                                                                                                                                                                                                                                                                                                                                                                                                                                                                                                                                                       | <b>!</b> |
|            | 0 0                                                                                                                                                                                                                                                                                                                                                                                                                                                                                                                                                                                                                                                                                                                                                                                                                                                                                                                                                                                                                                                                                                                                                                                                                                                                                                                                                                                                                                                                                                                                                                                                                                                                                                                                                                                                                                                                               |          |
|            | More a condial Request Of<br>Moress P/D BOX 753<br>Reamond, WA. 98053                                                                                                                                                                                                                                                                                                                                                                                                                                                                                                                                                                                                                                                                                                                                                                                                                                                                                                                                                                                                                                                                                                                                                                                                                                                                                                                                                                                                                                                                                                                                                                                                                                                                                                                                                                                                             |          |
| 8          |                                                                                                                                                                                                                                                                                                                                                                                                                                                                                                                                                                                                                                                                                                                                                                                                                                                                                                                                                                                                                                                                                                                                                                                                                                                                                                                                                                                                                                                                                                                                                                                                                                                                                                                                                                                                                                                                                   |          |

Ø

.

Recording Requested By And When Recorded Mail To:

King County Water and Lands Resources Division Open Space Acquisitions Unit 201 South Jackson Street, Suite 600 Seattle, WA 98104



# DEED OF RIGHT TO USE LAND FOR PUBLIC RECREATION PURPOSES

Grantor [Seller]: <u>King County, a political subdivision of the State of Washington</u> Grantee [Buyer]: <u>The State of Washington</u>. Legal Description (abbreviated): <u>Lots 1-4 & 18-58</u>. <u>Bik 9</u>, <u>Lots 36-40</u>, <u>Bik 7</u>, <u>Vac. Illinois Ave</u> <u>adjoining Blks 6</u>, 7 and 9, <u>Lots 1-10 & 17-27</u>, <u>Blk 6 & vac. St. adj.</u>, <u>AND Lots 11-16 Blk 6</u>, <u>Inglewood, Vol. 3</u>, <u>pg. 169</u>, Additional legal(s) on Page 4-5.

Assessor's Tax Parcel ID#: <u>357530-0591</u>, <u>357530-0592</u>, <u>357530-0460</u>, <u>357530-0365</u>, <u>357530-0260</u>, <u>357530-0340</u>, and <u>357530-0370</u>.

Project [Area]: Lake Wilderness Treil Conversion.

The Grantor, <u>King County</u>, for and in consideration of monies coming in whole or in part from the Outdoor Recreation Account of the General Fund of the State of Washington and in fulfillment of terms of the Project Agreement identified below, conveys and grants to the State of Washington individually and as the representative of all the people of the State, the right to use the real property described below forever for the outdoor recreation purposes.

Those purposes are described in the Project Agreement entered into between the Grantor and the State of Washington through the Interagency Committee for Outdoor Recreation entitled <u>Lake Wildemess Trail</u> Project Number <u>80-052A</u> signed by the Grantor on the <u>26th</u> day of <u>March</u>, 1980 and by the Interagency Committee on the <u>11th</u> day of <u>March</u>, 1980 and the application and supporting materials which are on file with the Grantor and the state in connection with the Project Agreement.

The Grantor will not make or permit to be made any use of the real property described in this deed, or any part of it, which is inconsistent with the right to use for public outdoor recreation herein granted unless the state, through the Interagency Committee for Outdoor Recreation or its successors, consents to the inconsistent use, which consent shall be granted only upon conditions which will ensure that other outdoor recreation land of at least equal fair market value at the time of change of use and of nearly as feasible equivalent usefulness and location for the public

- 1 -

recreation purposes for which state assistance was originally granted will be substituted in the manner provided in RCW 79A.25.100 for marine recreation land, whether or not the real property covered by this deed is marine recreation land. RCW 79A25.100 reads as follows:

"Marine recreation land with respect to which money has been expended under RCW 43.99.080 (recodified as RCW 79A.25.080) shall not, without the approval of the committee, be converted to uses other than those for which such expenditure was originally approved. The committee shall only approve any such conversion upon conditions which will assure the substitution of other marine recreation land of at least equal fair market value at the time of conversion and of as nearly as feasible equivalent usefulness and location."

The real property covered by this deed is described as follows:

ATTACHMENT "A", by this reference incorporated hereto and made a part hereof.

This deed shall in no way modify or extinguish the function of the Grantor under the Project Agreement, including the Grantor's functions to operate and maintain the land as set out in the Project Agreement.

Dated this <u>p</u> day of <u>NRU</u>, 20<u>06</u> BY: //pl/Ma

- 2 -

SS.


)

# STATE OF WASHINGTON )

COUNTY OF KING

THIS IS TO CERTIFY that on this <u>3</u> day of <u>Apple</u>, 20<u>66</u>, before me the undersigned Notary Public in and for the State of Washington, duly commissioned and sworn, personally appeared <u>Mark Issaacson</u>, to me personally known to be the <u>Division Director of Water and Land Resources Division</u> of King County, and that he/she executed the foregoing deed and acknowledged to me that he signed and sealed the same as the free and voluntary act and on oath stated that he was authorized to execute said instrument and that the seal affixed is the scal of said King County, Washington.

WITNESS my hand and official seal the day and year in this certificate first above written.



Veic Printed Name

Notary Public in and for the State of Washington, residing In Kark County.

My Commission Expires: 6/30/06

#### ATTACHMENT "A"

BARK-JENSEN:

PARCEL A:

Lots 1 through 4, inclusive, and Lots 18 through 58, inclusive, all in Block 9, Inglewood, according to the plat thereof, recorded in Volume 3 of Plats, page 169, in King County, Washington;

EXCEPT that portion lying Westerly of the Easterly margin of the Northern Pacific Railroad Company right of way, as conveyed by deed recorded under Recording Number 305111.

#### PARCEL B:

That portion of Lots 36 through 40, Block 7, Inglewood, according to the plat thereof, recorded in Volume 3 of Plats, page 169, in King County, Washington, lying Westerly of the Westerly margin of Bast Lake Sammamish Parkway Northeast (Issaquab-Redmond Road Rev. No.2);

EXCEPT that portion lying Westerly of the Easterly margin of the Northern Pacific Railroad Company right of way, as conveyed by deed recorded under Recording Number 305111.

#### PARCEL C:

Ail that portion of Illinois Avenue (also known as 202<sup>nd</sup> Avenue Northeast) as shown and dedicated to the public in Inglewood, according to the plat thereof, recorded in Volume 3 of Plats, page 169, in King County, Washington, lying Southwesterly of a line located 30 feet (measured perpendicularly to) Southwesterly of and parallel with the centerline of East Lake Sammanish Parkway Northeast, as vacated in King County Superior Court Cause Number 91-2-20802-6;

#### PARCEL D:

That portion of Lots 1 through 10 and 17 through 27, Block 6, Inglewood, according to the plat thereof, recorded in Volume 3 of Plats, page 169, in King County, Washington, lying Westerly of the Westerly margin of Bast Lake Sammamish Parkway Northeast (Issaquah-Redmond Road Rev. No. 2;

EXCEPT that portion lying Westerly of the Easterly margin of the Northern Pacific Railroad Company right of way, as conveyed by deed recorded under Recording Number 305111;

-4 -

AND EXCEPT those portions conveyed to King County for road purposes by deeds recorded under Recording Numbers 625790, 983353, 983354 and 983355;

AND EXCEPT that portion condemned for road in King Courty Superior Court Cause Number 106364;

AND EXCEPT those portions reserved for road by King County in deeds recorded under Recording numbers 860989 and 2957937;

TOGETHER WITH those portions of vacaled Ash Street (Northeast 16<sup>th</sup> Street) and Depot Street adjoining, vacated by King County Superior Court Cause Number 94-2-14451-1, as would attach by operation of law.

#### PARCEL E:

S 16 1

That portion of Lots 11 through 16, Block 6, Inglewood, according to the plat thereof, recorded in Volume 3 of Plats, page 169, in King County, Washington, lying Westerly of the Westerly margin of East Lake Sammamish Parkway Northeast (Issaquah-Redmond Road Rev. No. 2);

EXCEPT those portions conveyed to King County for road purposes by deeds recorded under Recording Numbers 983354 and 983356;

AND EXCEPT that portion reserved for road in deed recorded under Recording Number 796006;

TOGETHER WITH that portion of vacated Ash Street (Northcast 16<sup>th</sup> Street) adjoining, vacated by King County Superior Court Cause Number 94-2-14451-1, as would attach by operation of law.

#### PARCEL F:

That portion of the South 50 feet of Government Lot 2, in Section 29, Township 25 North, Range 6 East, W.M., in King County, Washington, lying West of Issaquab Redmond Road;

EXCEPT any portion lying Westerly of the Easterly margin of the Northern Pacific Railway Company right of way.

-5 -

357530-0370-05

# SUBDIVISION GUARANTEE

Guarantee No.: G-6329-000007867

Order No.: 01148-52096

Fee: \$500.00

Dated: January 07, 2016

Issued by

# STEWART TITLE GUARANTY COMPANY

Stewart Title Guaranty Company (the "Company"), guarantees the County of King and any City within which said subdivision is located in a sum not exceeding \$1,000.00 that, according to those public records which, under the recording laws, impart constructive notice of matters affecting the title to the land included within the exterior boundary shown on the map of the subdivision, the only parties having any record title interest in said land whose signatures are necessary, on the certificates consenting to the recordation of said map and offering for dedication any streets, roads, avenues and other easements offered for dedication by said map as referred to in the guarantee.

Signed under seal for the Company, but this Guarantee is to be valid only when it bears an authorized countersignature.

Countersigned by:

Authorized Countersignature

Stewart Title Company 18000 International Blvd, Suite 500 SeaTac, WA 98188 Agent ID: 470047





Matt Morris President and CEO

Cau

Denise Carraux Secretary

Guarantee Serial No.

G-6329-000007867

In writing this company please address it at P.O. Box 2029, Houston, Texas 77252, and refer to the printed Serial Number.

# SUBDIVISION GUARANTEE

Prepared by: Stewart Title Company 18000 International Blvd, Suite 500 SeaTac, WA 98188

Order Number: 01148-52096

Guarantee No.: G-6329-000007867

Effective Date: January 07, 2016 at 8:00 am

Customer Reference: Inglewood/Lake Sammamish

Premium: \$500.00 Sales Tax: \$47.50 Total: \$547.50

OWNERS: King County, a political subdivision of the State of Washington

LEGAL DESCRIPTION:

SEE EXHIBIT A ATTACHED HERETO

## SUBJECT TO:

1. The property herein described is carried on the 2016 tax rolls as exempt; however, it will become taxable from the date of transfer to a taxable entity and subject to the lien of real property taxes for prior years, if any.

Tax Account No.: 357530-0370-05 Special charges for the year 2016 for said account number are not yet available nor payable until February 15, 2016.

Special charges for the year 2015 billed under said account number have been paid in full in the amount of \$219.87.

Note: King County Treasurer, 500 4th Avenue, 6th Floor Admin. Bldg., Seattle, WA 98104 (206) 296-7300 Web Address: http://webapp.metrokc.gov/kctaxinfo/.

- 2. Liability for sewer treatment capacity charges that may be assessed but not disclosed in the public records. Please contact the King County Capacity Charge Department for further information at 206-296-1450.
- 3. Notice of Water/Sewer Connection Charges, filed by Sammamish Plateau Water and Sewer District, and the terms and conditions thereof, but not limited to possible assessments recorded under Recording No(s). 20141201000778, 20150824000615, 20150824000616 and 20150824000617.
- 4. Please be advised that our search did not disclose any open deeds of trust of record. If you should have knowledge of any outstanding obligation, please contact the title department immediately for further review.
- 5. Any unrecorded leaseholds, right of vendors and holders of security interest on personal property installed upon said property, and right of tenants to remove trade fixtures at the expiration of the term.

6. Covenants, conditions, restrictions and easements, if any, in declaration of restrictions, and any amendments thereto:

| Recorded:      | May 16, 1990 |
|----------------|--------------|
| Recording No.: | 9005161176   |

| Grantee:                    | Puget Sound Power & Light Co.                                                                                                                 |
|-----------------------------|-----------------------------------------------------------------------------------------------------------------------------------------------|
| Purpose:                    | Electric transmission system                                                                                                                  |
| Affects:                    | A strip 15 feet in width parallel with and adjoining the West margin of East Lake Sammamish Parkway N. E. on said premises and other property |
| Recorded:<br>Recording No.: | December 1, 1994<br>9412010277                                                                                                                |

8. Terms and Conditions of the following:

| Type of Document:                          | Deed of Right to Use Land for Public Recreation Purposes        |
|--------------------------------------------|-----------------------------------------------------------------|
| Recorded:                                  | April 5, 2006                                                   |
| Recording No.:                             | 20060405001180                                                  |
| First Party:                               | King County, a political subdivision of the State of Washington |
| Second Party:<br>(Includes other property) | The State of Washington                                         |

- 9. Recording Number of the vesting deed herein is 20020906000899. (Includes other property)
- 10. Name and address of the taxpayer herein, according to King County Tax Rolls:

King County - Parks 201 South Jackson Street #700 Seattle, WA 98104

ps

# SUBDIVISION GUARANTEE

# Order Number: 01148-52096

# Guarantee No.: G-6329-000007867

This Guarantee and the legal description given herein are based upon information supplied by the applicant as to the location and identification of the premises in question, and no liability is assumed for any discrepancies resulting therefrom. This report does not represent either a commitment to insure title, an examination of or opinion as to the sufficiency or effect of the matters shown, or opinion as to the marketability of title to the land.

# EXHIBIT "A" LEGAL DESCRIPTION

That portion of Lots 11 through 16, Block 6, Inglewood, according to the plat thereof recorded in Volume 3 of Plats, page 169, records of King County, Washington, lying Westerly of the Westerly margin of East Lake Sammamish Parkway N. E. (Issaquah-Redmond Road Revision No. 2);

Except those portions conveyed to King County for road purposes by deeds recorded under Recording Numbers 983354 and 983356;

And except that portion reserved for road by King County in deed recorded under Recording Number 769006;

And together with that portion, if any, of vacated Ash Street (N. E. 16th Street) adjoining, vacated by King County Superior Court Cause Number 94-2-14451-1, as would attach by operation of law.

Sammamish Plateau Water and Sewer Dist 1510 – 228<sup>th</sup> Avenue SE Sammamish, WA 98075



### NOTICE OF ADOPTION OF CONNECTION CHARGE REGULAR SEWER LOCAL FACILITY CHARGES FOR SAMMAMISH PLATEAU WATER AND SEWER DISTRICT

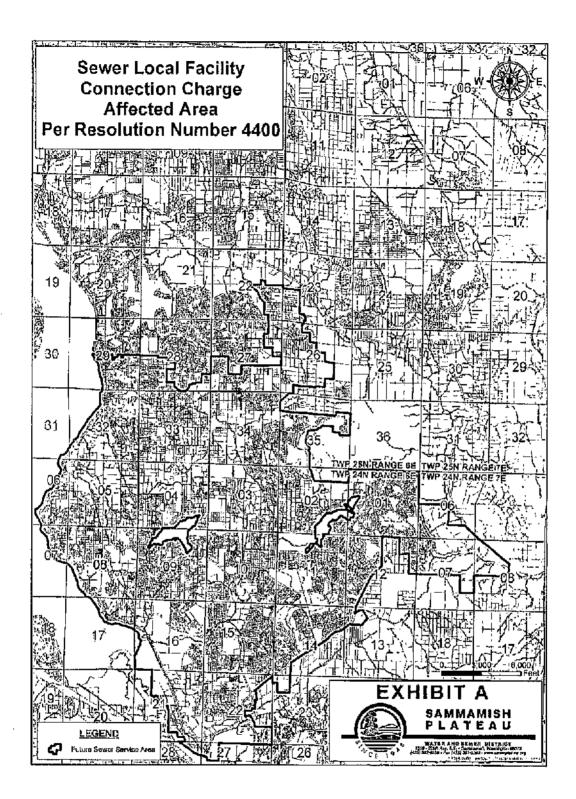
Reference #'s: NONE

- Grantor(s): Sammamish Plateau Water and Sewer District 1510 - 228<sup>th</sup> Avenue SE Sammamish, WA 98075
- Grantee(s): The Public
- Legal Description: Section \_\_\_\_\_, Township \_\_ North, Range \_\_\_\_ East Additional legal description is on page(s) \_2\_\_\_ of document in the form of a map.

Tax Parcel ID:

Notice is hereby given pursuant to RCW 65.08 that the Sammamish Plateau Water and Sewer District Board of Commissioners on September 2, 2014 approved a Regular Sewer Local Facility Connection Charge by the adoption of Resolution Number 4400, affecting the property indicated on Exhibit "A" attached hereto.

These charges are due and payable when property owners seek to connect to or use the District's sewer system.



Sammamish Plateau Water and Sewer District 1510 – 228<sup>th</sup> Avenue SE Sammamish, WA 98075



## NOTICE OF ADOPTION OF CONNECTION CHARGE REGULAR WATER LOCAL FACILITY CHARGES FOR SAMMAMISH PLATEAU WATER AND SEWER DISTRICT

Reference #'s: NONE

Grantor(s): Sammarnish Plateau Water and Sewer District 1510 – 228<sup>th</sup> Avenue SE Sammarnish, WA 98075

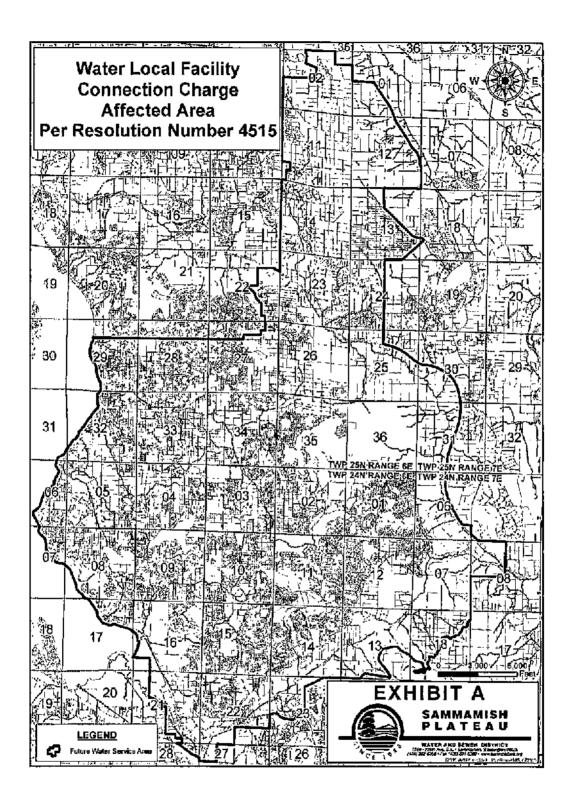
Grantee(s): The Public

Legal Description: Section \_\_\_\_, Township \_\_ North, Range \_\_ East Additional legal description is on page(s) \_\_\_ of document in the form of a map.

Tax Parcel ID: \_\_\_\_\_

Notice is hereby given pursuant to RCW 65.08 that the Sammamish Plateau Water and Sewer District Board of Commissioners on July 20, 2015 approved a Regular Water Local Facility Connection Charge by the adoption of Resolution Number 4515, affecting the property indicated on Exhibit "A" attached hereto.

These charges are due and payable when property owners seek to connect to or use the District's water system.



14

Sammamish Plateau Water and Sewer District 1510 – 228<sup>th</sup> Avenue SE Sammamish, WA 98075



#### NOTICE OF ADOPTION OF CONNECTION CHARGE SEWER GENERAL FACILITY CHARGES FOR SAMMAMISH PLATEAU WATER AND SEWER DISTRICT

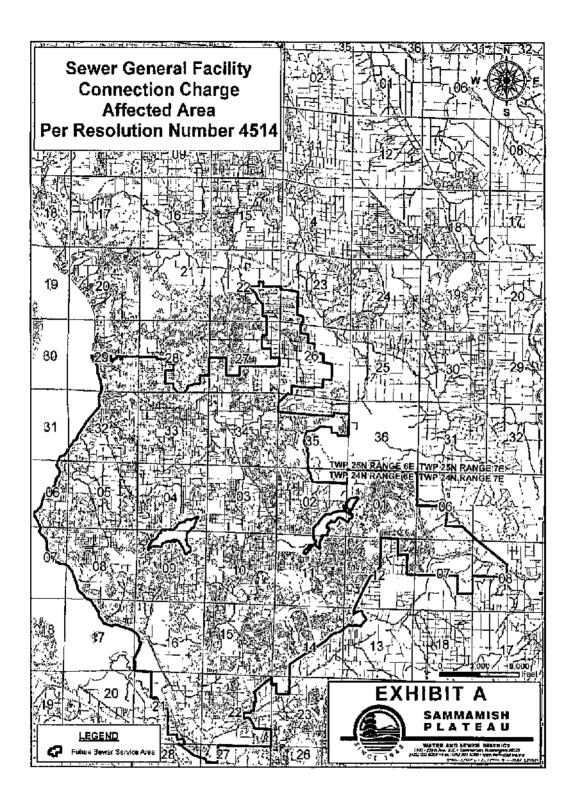
Reference #'s: NONE

- Grantor(s): Sammamish Plateau Water and Sewer District 1510 – 228<sup>th</sup> Avenue SE Sammamish, WA 98075
- Grantee(s); The Public
- Legal Description: Section \_\_\_\_, Township \_\_ North, Range \_\_\_ East Additional legal description is on page(s) \_2\_\_\_ of document in the form of a map.

Tax Parcel ID: \_\_\_\_\_

Notice is hereby given pursuant to RCW 65.08 that the Sammamish Plateau Water and Sewer District Board of Commissioners on July 20, 2015 approved Sewer General Facility Connection Charges by the adoption of Resolution Number 4514 affecting the property indicated on Exhibit "A" attached bereto.

These charges are due and payable when property owners seek to connect to or use the District's sewer system.



÷

Sammamish Plateau Water and Sewer District 1510 – 228<sup>th</sup> Avenue SE Sammamish, WA 98075



#### NOTICE OF ADOPTION OF CONNECTION CHARGE WATER GENERAL FACILITY CHARGES FOR SAMMAMISH PLATEAU WATER AND SEWER DISTRICT

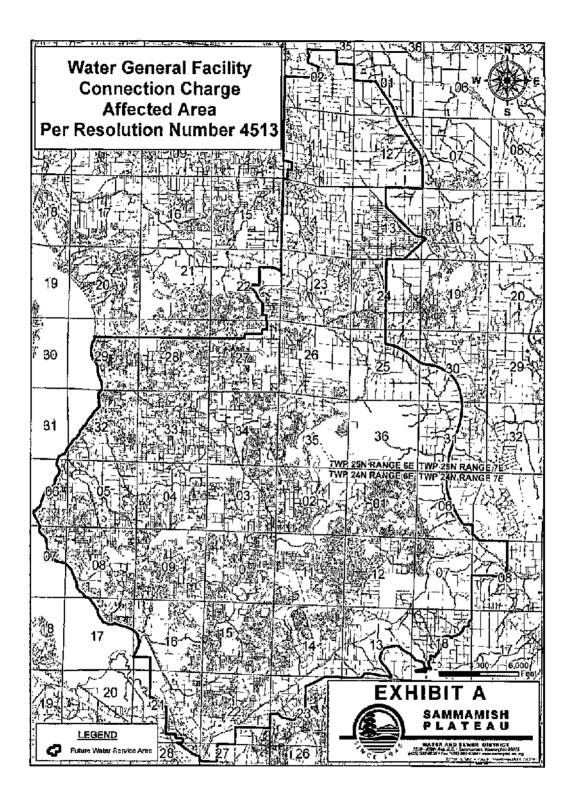
Reference #'s: NONE

- Grantor(s): Sammamish Plateau Water and Sewer District 1510 – 228<sup>th</sup> Avenue SE Sammamish, WA 98075
- Grantee(s): The Public
- Legal Description: Section \_\_\_\_\_, Township \_\_\_ North, Range \_\_\_ East Additional legal description is on page(s) \_\_\_\_ of document in the form of a map.

Tax Parcel ID:

Notice is hereby given pursuant to RCW 65.08 that the Sammamish Plateau Water and Sewer District Board of Commissioners on July 20, 2015 approved Water General Facility Connection Charges by the adoption of Resolution Number 4513, affecting the property indicated on Exhibit "A" attached hereto.

These charges are due and payable when property owners seek to connect to or use the District's water system.



VH 3/169

## DESCRIPTION

Insterrous, Hanheryton Verritar, neugins all of Dole 5 & 4 and 5.5.4 of Section 26. T. 85 N. J. 5. E. H.M. King County Hadington Verritory. The institut Point is the South Bast Corner of said, Section 29. T.E.S. N. R. G. E. W.M. All Streets, Arenues and Lots ere as shown or plat.

## DEEKATION.

Bur all Mere by these pre en - that we I Hud Mid Sandon red Aller M. Hitchisson fus wifes nd John L. Ayer and Emelons 5. Ayer, his wife, and C. Eugen Tozoin (uninarried) adverse Life incle of the above freeworthed with do hereby cleatere bile was and do hereby deficate 1280 000. Co Herry Constant 5 the use of the public funner 11 sprets shalls foren 11 these one lengts and who the set day files 100 200

1838. 1. Reut Hoteninson 💮 Altice M. Hateriniscen. (g) by I. Pour theterinern her Attorney in facts. (Cuting John L. Ayer Matson. ليويل ا Emalune B. Auger Ultor Can

by token L. Myes . her Attorney's fict C. Bugerer Chapoin (

#### HUTCHINSON 8 AYER SOLE AGENTS.

# W Burre

ົນແຫຼ່ວມ

NA

SAM MANSH

(O)

Sada of Associa Joseft NALL IN CONT e.es IV. M. + Twee G. X.

#### Admoniedginent.

This is

to certify that on the 25th day of Tuly A.D. 1889, before me a Nowey Public in and for Marknotary s would be area for news-uglon Ferritory, July com -infestioned and errorn, posserally appeared J. Paul Katchinson for oppen via Li Paul Actobission, for Neurof and no estimming in facts for his wife, stille M. Hart himoorg, and onne f. Heger for himself and Scolling B. Sport and C. Bagene Corpins for simulat along, to not Knowige to & the instructurate described in and who executed this instrument and extensor lodged ther tilly signed und sealed the Here only sugned and seased and have a their free and respectively at goal dood and respectively as the free and within of act and closed of the said Alienst. Matchingson and the and Lington E. Styper for the uses wal purposes herrin mentioned


Corn under my panel and offi-cial seal this is day of July A.U.1839.

H. Wallis Corr Notury Public

NOTATINA SEAL 

**355**-6 lespine wit the Newscon P.J.D. 1888

Portion Description



whis at a public sale of rel est held on poper 16 1911 pursuant to an order of the based of County Constret the op of y S of w d y ad and entered and grass having first gas due note of the ba the place and terms of the wale and what is pursuance of ad under of the ad hears of the wale and what is pursuance of the and for and in con at 200 f p has this day sold to a p the ful des releast and what so releast is the prop of KC and which is ptely des as fold

lot 13 loss rt of my for county road lot 14 blk 6 tem of Ingloweod RC 5 of 9

the sd s p being the highest and best bidder at ed sale and the ed some being the highest and best sum bid at ad mole Cherefore f p in Son of the pame and by vir of the statutes of the 2 of " is much cases ad and provided do hap grant and convey date s , h and a the ed rel est brinkf des as fully and convey date s , h and a the ed rel est brinkf des as fully and convey date s , h and a the ed rel est brinkf des as fully and convey date my hand and eval of office

**%))**(\$

1-200925 Thrukkorf ylano) anchi 2 lift ylanod bloidd 2 y y

the ask of the state of the state of the second state of the secon

585

BEST COPY AVAILABLE

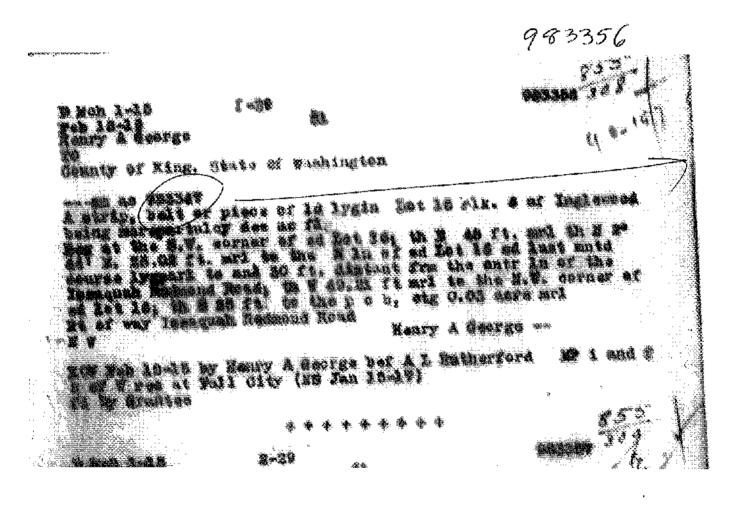
(Peas seal)

Porton Descripto

983354 **Maria** (\* 1 Ttath of Tashington aladads and 18 klk 8 plat of o which this Max ? S. 11. **10** MAR AN 48 ft. mai to bin S.W. sorn the W in of an Lon Moderlä a dis t of way in of the "Engenna Alemander By it of way in for a dis of 113 ft 97**4 6**7 a cars orl tenry a Scarge \*\* Newry Manurge bat & I. Sutherford MP 1 and I B 103848 <sup>3</sup> \$**~**... 

BEST COPY AVAILABLE

Portion Description



BEST COPY AVAILABLE

Portron Description

98334 1-29 SAME 242 differ, a bach A3" Genty of King, State of washington the consid of Still also of bufts to scorue by reh of large and ostable public read thru his proty, which is hereoft or and ral and so to a Gounty of Line, State of Vachington Was of the public fryr as a public read and highway all is in fly des r a to ECW that ports of the Met of the Swi of the Swi of See 1 T. the second in a start of the second of the CO La vien se helpy 98 to see the set of the new provide the set of same se geet. 1. He ontr 13 basing mant parters. F e w la of ad Sao. l y on a ony the lft · 2. 138. 01. Di A THE REAL AND A CONTRACT OF A A OD & OT WE UNCLESS AT the Paddue of 173.14 ា 54 A A TANK A PARALLAR AND A CARACTER A state of a state of a state of a state of stat Prank Preiffer es-Prane Mediffer, & bach bar A I Ruffner MP 1 83358 2 f 5

SEST COPY MAILARLE

portion Discogition

| JAN. 8.2016        | 5 12:11PM TITLE SUPPORT SERVIC                          | NO. 4888 P. 8/23                        |
|--------------------|---------------------------------------------------------|-----------------------------------------|
| 1,<br>۱            | 1995 13:07 ATTYS INFO ,                                 | 226 S22 2911 P.002                      |
|                    |                                                         | UKIGINAL                                |
|                    |                                                         |                                         |
|                    | FILE<br>FILE                                            | - DY                                    |
| ĩ                  | 95 APR 12 P                                             | H 2:00 EXHIBIT A                        |
| 2                  | - Miscou<br>- Alber Cou                                 | 12 M<br>7 M 12 M                        |
| 3                  |                                                         | на.<br>На 1                             |
| 4                  | IN THE SUFFRIOR COURT                                   | OF THE STATE OF WASEINGTON              |
| 5                  |                                                         | KING COUNTY                             |
| 6                  | RHEA BARK, Trustee of the                               | )<br>NO. 94-2-14451-1                   |
| 7                  | Jonsen Family Trust,                                    | > STIPULATED JUDGMENT AND               |
|                    | Plaintiff,                                              | DECREE QUIETING TITLE                   |
| 8                  | ₩.                                                      | )<br>) (Clerk's Action Required)        |
| 9                  | KING COUNTY, a Washington<br>municipal corporation, and | )                                       |
| 10                 | John Dos Property Owners 1-5,                           | }                                       |
| 11                 | Defendants.                                             |                                         |
| 12                 | THIS NATTER having come                                 | -'<br>on regularly for hearing this day |
| . 13               |                                                         | ensen Family Trust having appeared      |
| 14                 | -                                                       | 1 of Larry Setchell, P.S.; Defendant    |
| 15                 | · · ·                                                   |                                         |
| C/PRQ8             | King County being represented                           | • •                                     |
| CUST <sub>17</sub> |                                                         | Mahon, Senior Deputy Prosecuting        |
| GASH.              | Attorney, as attorneys for De                           |                                         |
| Paugo              |                                                         | read to the entry of Findings of        |
| DISB               | Fact and Conclusions of Law,                            | and also agreeing to entry of this      |
| CRIM               | Decree and Judgment, and the                            | court being fully advised in the        |
| ACCTG              | premises; NOW, THEREFORE,                               |                                         |
| EXH<br>23          | IT IS HEREBY ORDERED, AD                                | JUDGED, AND DECREED that judgment be    |
| 24                 | entered establishing Plaintif                           | f's title to those portions of Ash      |
| 2.5                | Street (renumbered N.E. 16th                            | Street) and Depot Street, as more       |
| 25                 | fully shown and described in                            | Exhibit "A", attached hereto and        |
|                    | Crimulated Tudemont and Doors                           |                                         |

Stipulated Judgment and Decree Quisting Title -1-

ß

CC TO CLIENT

LARRY SETCHELL, PK. P.O. Box 940 Vashon, Washington 95070 205/292-9333 . . . . .

portion Description

| JAN. 8.201 | 16 12:11PM TITLE SUPPORT SERVIC                                                                                |                      | NO. 4888     | P. 9/   |
|------------|----------------------------------------------------------------------------------------------------------------|----------------------|--------------|---------|
|            | -1995 13:06 ATTYS INFO                                                                                         |                      | 226 622 2911 | P.023   |
|            |                                                                                                                | 14                   |              |         |
|            | the second s |                      |              |         |
|            | 14 T7                                                                                                          |                      |              |         |
| 1          | incorporated by reference                                                                                      | , lying adjacent to  | ) Lots 16 a  | and 17, |
| 2          | Block 6, of the plat of J                                                                                      | inglewood and to por | tion of G    | overnæb |
| 3          | Lot 2 of the Northwest qu                                                                                      | arter, Section 29,   | Township 3   | 25, Ran |
| 4          | in fae simple, and quieti                                                                                      | ing title in favor d | of Plainti   | ff in f |

of Government ship 25, Range 6, intiff in fee simple against any claim of Defendant King County. This Judgment is hinding on the parties without prejudice to the rights of anyone not a party to this action whose rights or claims do not derive from a party to this action.

DONE IN OPEN COURT this  $\frac{1}{2}^{T}$  day of April, 1995.

Commissioner udge/Cour CHARLES V. JOHNSON

Presented by:

5

6

7

8

9

10

11

12

13

14

15

16

17

18

19

20

21

22

23

24

25

Ż6

LARRY SETCHELL, P.S.

By arry Setchell, WSBA #4659, Attorney for Plaintiff

Approved as to Form and Entry; Notice of Presentation Waived; Consent to Final Hearing:

NORM MALENG, King County Prosecuting Attorney, Civil Division

By

Dennis C. McMahon, WSBA #15838, Senior Deputy Prosecuting Attorney, Attorney for Defendant King County

Stipulated Judgment and Decree Quieting Title -2-

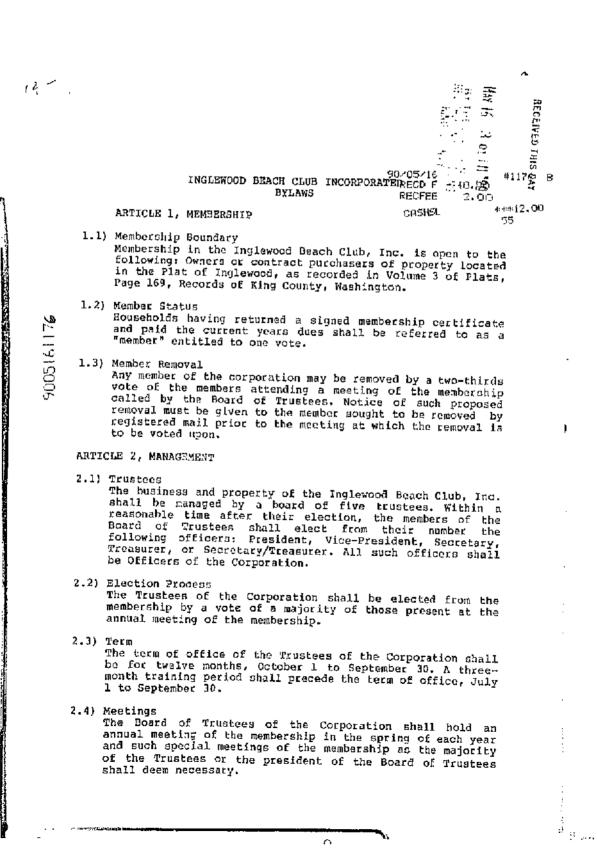
LARRY SETCHELL P.S. P.O. Box 940 Vachon, Washington 98070 206/292-9333

P. 9/23

#### EXHIBIT A to Stipulated Judgment and Decree Quieting Title

All that portion of Government Lot 3, Section 29, Township 25, Range 6 East, W.M., including that portion of Ash Streat (N.S. 16th Street) and Depot Street, lying easterly of the Burlington Northern Railroad Co. Right of Way, west and north of Block 6 of the Plat of Inglewood addition according to Plats thereof recorded in Volume 3 of Plat's, Page 169, Records of Xing County and Lying Westerly of the west margin of East Lake Sammamish Parkway Northeast.

-----



 $\circ$ 

Ď

2.5) Voting

Each member of the Board of Trustees shall possess one vote in matters that come before the Board. Four Members of the Board of Trustees must be present for voting matters. Three votes shall be required to carry a motion. At any meeting of the membership of the Corporation, each member so present shall be entitled to one vote. A majority shall be required to carry a motion.

Q.

0

2.6) Trustee Removal

Any Trustee may be removed from office by a two-thirds vote of the members attending a meeting of the membership called by the Board of Trustees. Notice of such proposed removal must be given to the Trustee sought to be removed by registered mail prior to the meeting at which the removal is to be voted upon. A Trustee shall be removed following two unexcused absences from meetings of the Board of Trustees.

2.7) Trustee Replacement

9005161175

Any vacancy occurring on the Board of Trustees by reason of the death, resignation, or removal of a Trustee shall be filled by appointment by the remaining Trustees, Such appointee shall serve during the unexpired term of the Trustee whose position has become vacant.

2

÷.....

2.8) Spending Limitation

The Board of Trustees shall limit their annual aggregate non-routine expenses, including but not limited to capital expenditures and legal expenses, to 25% of the prior years dues collections. Expenditures in excess of 25% must be approved by a two-thirds majority vote of paid members present at an annual or special meeting of the membership where written notice of the meeting is given to all paid excess non-routine expenditures.

ARTICLE 3, DUTIES OF OFFICERS

3.1) President

The President of the Board of Trustees shall supervise all activities of the Corporation; execute all instruments in its behalf; preside at all meetings of the Board of Trustees and of the membership of the Corporation; call such meetings of the membership as may be deemed necessary, other than the annual meetings of the membership; and perform such other duties usually inherent in such an office.

3.2) Vice-President

The Vice-President of the Board of Trustees shall act in the President's absence, and perform other such tasks as the President may direct.

 $\mathbf{c}$ 



 $\boldsymbol{\omega}$ 

3.3) Secretary It shall be the duty of the Secretary of the Board of Trustees to keep all records of the Board of Trustees and of the Corporation, and perform other acts as the President may direct.

3.4) Treasurer

The Treasurer shall receive and be accountable for all funds belonging to the Corporation; pay all obligations incurred by the Corporation when payment is authorized by the Board of Trustees; maintain bank accounts in depositories designated by the Board of Trustees; and render periodic financial reports. The offices of Secretary and Treasurer may be combined in one office at the discretion of the Board of Trustees.

ARTICLE 4, DUES AND ASSESSMENTS

4.1) Authorization

9005161176

Dues and assessments must be authorized by the Bylaws. Changes in the annual dues amount and all special assessments must be authorized by a two-thirds majority vote of the membership where written notice of the meeting is given to all paid members, disclosing the proposed dues amount or special assessment and the purpose for such action.

)

4.2) Liability for Assessments Bach Member shall deem to covenant and agree to pay a yearly assessment or charge in the spring of each year for the purpose of funding the Inglewood Beach Club, Inc. for the purposes specified in the Inglewood Beach Club Articles of Incorporation as approved by the Secretary of the State of Washington, June 24, 1965.

- 4.3) Initiation Fees There shall be no initiation fees with respect to new members.
- 4.4) Effect of Non-Payment of Assessment The Corporation reserves the right to suspend the enjoyment rights of any member in the beach, or other common property, for any period during which an assessment payable by the member remains unpaid.

5

4.5) Exempt Property
The following property subject to this declaration shall be exempt from the assessment charges, and liens created herein:
4.5.1) All common properties owned by the Corporation.
4.5.2) All properties dedicated to public use.
4.5.3) All properties exempted from taxation by the laws of the State of Washington, upon the terms and to the extent of such legal exemption.

ARTICLE 5, DISSOLUTION / SHARES PROGRAM

5.01)

The Inglewood Beach Club property (lots 14, 15, 16, 17, of block 4, Plat of Inglewood, as recorded in Volume 3 of Plats, page 169, records of King County, Wa.) commonly known as "the Beach", is not aside in perpetuity for the recreational use and enjoyment of the members of the Inglewood Beach Club.

5,02)

5005161175

The Inglewood Beach Club property (all that portion of lots 37, 38, 39, 40, and 1 (one), Block 52, Plat of Inglewood, as recorded in Volume 3 of Plats, page 169, in King County, Wa, lying southwesterly of Inglewood Hill Road) commonly known as "the Triangle" is set aside in perpetuity for the recreational use and enjoyment of the members of the Inglewood Beach Club.

5.1) Dissolution 5.1.1)

Inglewood Beach Club Properties may be sold only if: Inglewood Beach Club financial failure is imminent, a majority of members sign consent to sell documents, and a majority of members present at a special meeting where all members have been notified by mail of the time and purpose of the meeting, vote to sell the Inglewood beach club properties.

5.1.2)

Upon disburgement of Inglewood Beach Club assets, each member shall receive dissolution proceeds in proportion to the number of shares that have been awarded to the member as compared with the total number of shares awarded to all members during the previous five year period.

 $\mathbf{O}$ 

)

á. Eirn

o

| 1          | 5.2)  | ) Shares Program                                                                                                                                                                                                                                                               |
|------------|-------|--------------------------------------------------------------------------------------------------------------------------------------------------------------------------------------------------------------------------------------------------------------------------------|
|            |       | 5.2.1)<br>Award one share for each year of dues paid in the last 5<br>years.<br>5.2.2)                                                                                                                                                                                         |
|            |       | Award one share for each Annual Meeting attended in the last 5 years if the members dues have been paid. 5.2.3)                                                                                                                                                                |
|            |       | Award five shares for each year of service as a Trustee<br>during the last 5 years. Shares shall be awarded to<br>trustees only if Trustee performance has been<br>satisfactory as determined by a majority vote of the<br>other Trustees serving on the same board.<br>5.2.4) |
|            |       | All awarded shares are non-transferable and attach to the member property represented. 5.2.5)                                                                                                                                                                                  |
| 9005161175 | :     | Current property owners may be awarded shares for paying<br>prior years dues subject to the conditions, such as<br>interest and penalty, as determined by the then-current<br>Board of Trustees.<br>5.2.6)                                                                     |
| 900        | )<br> | New property owners may be awarded shares for paying prior years dues without penalty or interest. 5.2.7)                                                                                                                                                                      |
|            |       | Shares shall not be awarded for prior years dues payments<br>once disbursement of Inglewood Beach Club assets is<br>undertaken.<br>5.2.8)<br>All members may receive \$1.00 prior to the distribution<br>of sale proceeds if it becomes legally expedient to do                |
|            | ልይሞፕነ | so.<br>CLE 6, AMENDMENTS                                                                                                                                                                                                                                                       |
|            |       | Amendment Requirements                                                                                                                                                                                                                                                         |
|            | ,     | These Bylaws may be amended by a majority vote of the<br>Corporation's members present at an annual or special<br>meeting of the membership where written notice of the<br>meeting discloses fully the content and purpose of such<br>proposed amendment.                      |
|            | ű.2)  | Amendment Submittals<br>Bylaw amendments may be submitted by either (1) the Board of<br>Trustees, or (2) a member if submitted with 5 other member<br>signatures, in time for publication in the Spring Newsletter<br>or notice associated with a special meeting.             |
|            |       |                                                                                                                                                                                                                                                                                |

υ ^

С

:

20 19 cm

.

o

CERTIFICATE OF AMENDMENT The undersigned, being all of the Trustees of the Inglewood Beach Club. Inc., hereby certify that the foregoing are the 3rd. amended Bylaws adopted at the annual meeting of the membership of said corporation the 18th. Day of April, 1990 President Daniel M. Nelson Vice-President Bruce M. Evans Treasurer Paula S. Niecestro Secretary Nan Gordon Trustee Amy MacAuley State of Washington, County of King 15+4 Signed or attested before me on this  $\frac{1}{2}$  by the Board of Trustees of the May day of 1990 Inglewood Beach Club, NO EARANING Incorporated. Э 9005161176 Y JO BAR Kin barly No Barnet CAW SO SAN Notary Public in and for the State of Washington, King County · .... .......... at Kequest of me INECENDOD BENEH CLUP WHILES PLO BOX 753 REDMORED 98053 WA.

00.00

O

n.

3 ₿~~-

|   | 127f6                                                  | jojo407803-X01<br>259-1156126                                                                                                                                                                            | LULLESTATE DEPARTMENT<br>F. C. LOX 97034<br>LULLEVUE, WADNRGTON S6009-9734<br>ATTENTION: THOM DAVID                                                                                                                                                                                                                                                                                    |                     |                               |
|---|--------------------------------------------------------|----------------------------------------------------------------------------------------------------------------------------------------------------------------------------------------------------------|----------------------------------------------------------------------------------------------------------------------------------------------------------------------------------------------------------------------------------------------------------------------------------------------------------------------------------------------------------------------------------------|---------------------|-------------------------------|
|   | 941201-0277 03122160                                   | result of Granica's repligence in the exercise of<br>require Crantee to Indennify Grantor for that po<br>the negligence of others.<br>706.32 6-89 Transmission                                           | The rights herein greated to Grantes, but noticing instant share<br>ortion of any such liability altributable to the negligence of Granter or<br>FILED FOR RECORD AT REQUEST O<br>PLACT POWER                                                                                                                                                                                          | 6-:                 |                               |
|   | regelol 24 K.ZM<br>An Kithe Coloriy                    | net promissions with the rights herein granbad, p<br>structure or other object on the Easement Area,<br>systema without Grantess prior written consess.                                                  | provided, the Granter shall not construct or manytime on outcome,<br>and Granter shat do no blasting within 300 feet of Granter's<br>L                                                                                                                                                                                                                                                 |                     |                               |
|   | istandi ak kuna kunany esanang<br>Matangan kunangangan | (except that Granice shall have no obligation to<br>call, himmed, removed or otherwise disposed of<br>no compensition fur trees cut, himmed, removo<br>limber (if any) out that removed from the Proper  | Ideadly puch trees or give Crantor such prior nonce when uses are<br>if in measures to energency conditions). Grantor shell bo antite of to<br>oct or stippesed of except for the actual marked value of motch antable                                                                                                                                                                 | ł                   |                               |
|   | 90°8<br>84 200                                         | iraca located on the Property cutoide the Easena<br>croate a hezard to Granice's systems. Granice<br>reads a traccable effort is give Granice area of                                                    | antee shall have the right to cut, trim, remove and dispose of any<br>sent Area which could, in Glertbe's sole judgmant, interfore with or<br>shell, prior to the expirate of such right, identify such these and<br>collegible the such frage will be cut it firmed, removed of disposed of                                                                                           |                     |                               |
|   | 6.0                                                    | ony and all brush, trees and other vegetation pre<br>the right to control, on a continuing basis and by<br>of bush, trees and other vegetation, upon the East                                            | enance. Grantee shall have the right to cut, remove and dispose of<br>esently existing upon the Eusement Area. Grantee shall also have<br>y ony product and reasonable means, the establishment and grawth<br>esement Area which would, is the opinion of Grantee, Interfere with<br>the hermorities for the statement.                                                                |                     |                               |
|   |                                                        | anable Propios is excepted it this betalled at                                                                                                                                                           | t of access to the Easement Area over and access the Property to<br>Granice shell repair or reasonably compared for farther for any<br>gody, crops, driveryays and fances caused by the axercise of such                                                                                                                                                                               | Ì                   |                               |
|   | đ                                                      | transmission and diskibution litres; fiber optic ca<br>b. Undergraphid facilities. Underg<br>transformers; servi-builded or ground mounted for<br>communication and signal littes.                       | able, communicallen and signel knost, træssumhals.<br>ground conclute, opbies, yaalls, manholes, switches and<br>ucilities much as pade, transformers and switches; fiber optic cable,<br>all or a portion of its systems, Grantee may, from Nons to lime,                                                                                                                             | i                   |                               |
| Ŵ | 9412010277                                             | epiarge and use one or more decirib transmissic<br>Area, together with all necessary or convenient a<br>following:                                                                                       | ut to construct, operato, maintain, repair, replace, impiono, ramano,<br>ion endlor distribution systems over endlor under the Easement<br>appartemances therato, which may include but are not limited to the<br>Nor towers with crossearme, bracos, guys and enchors; also the                                                                                                       |                     |                               |
|   | 277                                                    | BÉING PARALLEL WITH AND ADJOINN<br>BAMMAMISH PARKWAY NE.                                                                                                                                                 | i Lying Within the Above Describ <b>go</b> Property,<br>Ing the Yest Margin of Gady Ea <b>st Lake</b>                                                                                                                                                                                                                                                                                  |                     |                               |
|   |                                                        | Except as may be oftenvice and forth herein Gra<br>(the "Easement Area" herein) described as follow<br>A Right of Wey four in width her<br>described as followe:                                         | amlae's rights shall be exercised upon thet partian of the Property<br>wat<br>sying                                                                                                                                                                                                                                                                                                    | 174<br>1            |                               |
|   |                                                        | INGLEWOOD ADDITION, ACCORDING<br>PAGE 169, IN XING DOUNTY WASHIN<br>DE EAST LAXE BAMMAMSH PARKWA<br>COUNTY ROADS AND LESS BURLINGT<br>TOGETHER WITH THAT PORTION OF 7<br>INDICATED ON THE PLAT OF INGLEW | 6, and lots 36 to 40 (inclusive), block 7,<br>to the plat recorded in volume 3 of plats,<br>vrton, lyng westerly of the west margin<br>an me., inking county washington, less<br>iton northery railway right of way;<br>202mg ave. Au (formerly illuois ave) as<br>kood, volume 3 of plats pace 460, records<br>high upon vacation vall revert to the<br>premises by operation of Law. | E1406500 12/G1/1994 | ن میں<br>سر<br>0 میں<br>0 میں |
|   |                                                        | ocknowledged, JENSEN FAMILY TRUST, by<br>and warrents to PUGET SOUND POWER &                                                                                                                             | and other valuable constituation, the receipt of which is hereby<br>ay RHEA BARK, TRUGTEE ("Granted" herein), hereby conveys<br>LIGHT COMPANY, a Washington corporation ("Granted" herein),<br>al essement over, under, elong, screas and filrough the following                                                                                                                       | 08,68               |                               |
|   |                                                        | PUGET<br>POMER                                                                                                                                                                                           | EASEMENT                                                                                                                                                                                                                                                                                                                                                                               | 5000.               |                               |
|   | н °<br>•                                               |                                                                                                                                                                                                          | <u>ب</u> ه ORIGIN                                                                                                                                                                                                                                                                                                                                                                      | IÅL (               |                               |
|   |                                                        |                                                                                                                                                                                                          |                                                                                                                                                                                                                                                                                                                                                                                        |                     |                               |

7. Abandonment. The rights herein granted shell continue util such t me as Grantes coases to use the Easement Area for a ported of five (6) successive years, in which event this easement shell be infinite and all rights, hereander shell revert to Granter, provided, that no abantiemment shell be deemed to have occurred by reacon of Grantee's feiture to initially install its systems on the Easement Area within any period of time from the date incred.

8. Successors and Assigns. Grantes shall have the right to essign, a portion or otherwise transfer any or sti of its rights, benefits, privileges and interest orders in and under this essentiat. We not infilling the generality of the targoing, the rights and obligations of the parties shall intra to the benefit of and be binding open their respective successors and assigns.

Defed this 21 24 day of November 19.94.

GRANTOR

000000000

-Viazzia

Ś. . . ...

9412010277

792,202,-027

e de la come de la com

14

ŝ

BY Alice Bash marter Jenson Family Trust, by Rhoa Bark, Trustee BY.

STATE OF WASHINGTON

On this 2)<sup>31</sup> day of <u>Klovennee</u>, 19 29, before mo, a Notary Public in and for the State of Washington, duly commissioned and evolution and post-onally appeared Rhea Bark, Trustee, for the Jenson Family Trust, who executed the within and foregoing instrument, and non-wedged the said instrument to be their free and volument and deed as Trustees, for the user with platteres therein mentioned. Witness my hand and official set the days interview of the second to be a second to be the second secon

the band lot the State of Washington, 108 on explose <u>//-/5-97</u> E OF YES

.

.

Recording Requested By And When Recorded Mail To:

King County Water and Lands Resources Division Open Space Acquisitions Unit 201 South Jackson Street, Suite 600 Seattle, WA 98104



#### DEED OF RIGHT TO USE LAND FOR PUBLIC RECREATION PURPOSES

Grantor [Seller]: <u>King County, a political subdivision of the State of Washington</u> Grantee [Buyer]: <u>The State of Washington</u>. Legal Description (abbreviated): <u>Lots 1-4 & 18-58</u>, <u>Blk 9</u>, <u>Lots 36-40</u>, <u>Blk 7</u>, <u>Vac. Illinois Avc</u> adjoining <u>Blks 6</u>, 7 and 9, <u>Lots 1-10 & 17-27</u>, <u>Blk 6 & vac. St. adj.</u>, <u>AND Lots 11-16 Blk 6</u>, <u>Inglewood. Vol. 3</u>, <u>pg. 169</u>, Additional legal(s) on Page 4-5.

Assessor's Tax Parcel ID#: <u>357530-0591, 357530-0592, 357530-0460, 357530-0365, 357530-0260, 357530-0340, and 357530-0370</u>.

Project [Area]: Lake Wilderness Trail Conversion.

The Grantor, <u>King County</u>, for and in consideration of monies coming in whole or in part from the Outdoor Recreation Account of the General Fund of the State of Washington and in fulfillment of terms of the Project Agreement identified below, conveys and grants to the State of Washington individually and as the representative of all the people of the State, the right to use the real property described below forever for the outdoor recreation purposes.

Those purposes are described in the Project Agreement entered into between the Grantor and the State of Washington through the Interagency Committee for Outdoor Recreation entitled <u>Lake Wilderness Trail</u> Project Number <u>80-052A</u> signed by the Grantor on the <u>26th</u> day of <u>March</u>, 1980 and by the Interagency Committee on the <u>11th</u> day of <u>March</u>, 1980 and the application and supporting materials which are on file with the Grantor and the state in connection with the Project Agreement.

The Grattor will not make or permit to be made any use of the real property described in this deed, or any part of it, which is inconsistent with the right to use for public outdoor recreation berein granted unless the state, through the Interagency Committee for Outdoor Recreation or its successors, consents to the inconsistent use, which consent shall be granted only upon conditions which will ensure that other outdoor recreation land of at least equal fair market value at the time of change of use and of nearly as feasible equivalent usefulness and location for the public

-1-

recreation purposes for which state assistance was originally granted will be substituted in the manner provided in RCW 79A.25.100 for marine recreation land, whether or not the real property covered by this deed is marine recreation land. RCW 79A25.100 reads as follows:

"Marine recreation land with respect to which money has been expended under RCW 43.99.080 (recodified as RCW 79A.25.080) shall not, without the approval of the committee, be converted to uses other than those for which such expenditure was originally approved. The committee shall only approve any such conversion upon conditions which will assure the substitution of other marine recreation land of at least equal fair market value at the time of conversion and of as nearly as feasible equivalent usefulness and location."

The real property covered by this deed is described as follows:

ATTACHMENT "A", by this reference incorporated hereto and made a part hereof.

This deed shall in no way modify or extinguish the function of the Grantor under the Project Agreement, including the Grantor's functions to operate and maintain the land as set out in the Project Agreement.

is to day of Mice \_\_\_\_, 20*0*6 Dated this BY:

-2-

**SS**.


}

#### STATE OF WASHINGTON )

COUNTY OF KING

THIS IS TO CERTIFY that on this 3 day of APAL, 2066, before me the undersigned Notary Public in and for the State of Washington, duly commissioned and sworn, personally appeared <u>Mark Issaacson</u>, to me personally known to be the <u>Division Director of Water and Land Resources Division</u> of King County, and that he/she executed the foregoing deed and acknowledged to me that he signed and sealed the same as the free and voluntary act and on oath stated that he was authorized to execute said instrument and that the seal affixed is the seal of said King County, Washington.

WITNESS my hand and official seal the day and year in this certificate first above written.



BIC. 7. DF GODJEL Printed Name

Notary Public in and for the State of Washington, residing In  $\not\models \omega \subset$  County.

My Commission Expires: 6/30/06

-3 -

#### ATTACHMENT "A"

BARK-JENSEN:

PARCEL A:

Lots 1 through 4, inclusive, and Lots 18 through 58, inclusive, all in Block 9, Inglewood, according to the plat thereof, recorded in Volume 3 of Plats, page 169, in King County, Washington;

EXCEPT that portion lying Westerly of the Easterly margin of the Northern Pacific Railroad Company right of way, as conveyed by deed recorded under Recording Number 305111.

#### PARCEL B:

That portion of Lots 36 through 40, Block 7, Inglewood, according to the plat thereof, recorded in Volume 3 of Plats, page 169, in King County, Washington, lying Westerly of the Westerly margin of East Leke Sammamish Parkway Northcast (Issaquab-Redmond Road Rev. No.2);

EXCEPT that portion lying Westerly of the Easterly margin of the Northern Pacific Railroad Company right of way, as conveyed by deed recorded under Recording Number 305111.

#### PARCEL C:

All that portion of Illinois Avenue (also known as 202<sup>nd</sup> Avenue Northcast) as shown and dedicated to the public in Inglewood, according to the plat thereof, recorded in Volume 3 of Plats, page 169, in King County, Washington, lying Southwesterly of a line located 30 feet (measured perpendicularly to) Southwesterly of and parallel with the centerline of East Lake Sammamish Parkway Northeast, as vacated in King County Superior Court Cause Number 91-2-20802-6;

#### PARCEL D:

That portion of Lots 1 through 10 and 17 through 27, Block 6, Inglewood, according to the plat thereof, recorded in Volume 3 of Plats, page 169, in King County, Washington, lying Westerly of the Westerly margin of East Lake Sammamish Parkway Northeast (Issaquah-Redmond Road Rev. No. 2;

EXCEPT that portion lying Westerly of the Easterly margin of the Northern Pacific Railroad Company right of way, as conveyed by deed recorded under Recording Number 305111;

-4 ..

AND EXCEPT those portions conveyed to King County for road purposes by deeds recorded under Recording Numbers 625790, 983353, 983354 and 983355;

AND EXCEPT that portion condemned for road in King County Superior Court Cause Number 106364;

AND BXCEPT those portions reserved for road by King County in deeds recorded under Recording numbers 860989 and 2957937;

TOGETHER WITH those portions of vacated Ash Street (Northeast 16<sup>th</sup> Street) and Depot Street adjoining, vacated by King County Superior Court Cause Number 94-2-14451-1, as would attach by operation of law.

#### PARCEL E:

That portion of Lots 11 through 16, Block 6, Inglewood, according to the plat thereof, recorded in Volume 3 of Plats, page 169, in King County, Washington, lying Westerly of the Westerly margin of East Lake Sammamish Parkway Northeast (Issaquah-Redmond Road Rev. No. 2):

EXCEPT those portions conveyed to King County for road purposes by deeds recorded under Recording Numbers 983354 and 983356;

AND EXCEPT that portion reserved for road in deed recorded under Recording Number 796006;

TOGETHER WITH that portion of vacated Ash Street (Northeast 16<sup>th</sup> Street) adjoining, vacated by King County Superior Court Cause Number 94-2-14451-1, as would attach by operation of law.

PARCEL F:

That portion of the South 50 feet of Government Lot 2, in Section 29, Township 25 North, Range 6 East, W.M., in King County, Washington, lying West of Issaquah-Redmond Road;

EXCEPT any portion lying Westerly of the Easterly margin of the Northern Pacific Railway Company right of way.

- 5 -

357530-0460-06

## SUBDIVISION GUARANTEE

Guarantee No.: G-6329-000007870

Order No.: 01148-52097

Fee: \$500.00

Dated: January 08, 2016

Issued by

### STEWART TITLE GUARANTY COMPANY

Stewart Title Guaranty Company (the "Company"), guarantees the County of King and any City within which said subdivision is located in a sum not exceeding \$1,000.00 that, according to those public records which, under the recording laws, impart constructive notice of matters affecting the title to the land included within the exterior boundary shown on the map of the subdivision, the only parties having any record title interest in said land whose signatures are necessary, on the certificates consenting to the recordation of said map and offering for dedication any streets, roads, avenues and other easements offered for dedication by said map as referred to in the guarantee.

Signed under seal for the Company, but this Guarantee is to be valid only when it bears an authorized countersignature.

Countersigned by:

Authorized Countersignature

Stewart Title Company 18000 International Blvd, Suite 500 SeaTac, WA 98188 Agent ID: 470047





Matt Morris President and CEO

Cau

Denise Carraux Secretary

Guarantee Serial No.

G-6329-000007870

In writing this company please address it at P.O. Box 2029, Houston, Texas 77252, and refer to the printed Serial Number.

## SUBDIVISION GUARANTEE

Prepared by: Stewart Title Company 18000 International Blvd, Suite 500 SeaTac, WA 98188

Order Number: 01148-52097

Guarantee No.: G-6329-000007870

Effective Date: January 08, 2016 at 8:00 am

Customer Reference: Inglewood/Lake Sammamish

Premium: \$500.00 Sales Tax: \$47.50 Total: \$547.50

OWNERS: King County, a political subdivision of the State of Washington

LEGAL DESCRIPTION:

SEE EXHIBIT A ATTACHED HERETO

#### SUBJECT TO:

1. The property herein described is carried on the 2016 tax rolls as exempt; however, it will become taxable from the date of transfer to a taxable entity and subject to the lien of real property taxes for prior years, if any.

Tax Account No.: 357530-0460-06 (Affects: Parcel 1) Special charges for the year 2016 for said account number are not yet available nor payable until February 15, 2016.

Special charges for the year 2015 billed under said account number have been paid in full in the amount of \$10.88.

Note: King County Treasurer, 500 4th Avenue, 6th Floor Admin. Bldg., Seattle, WA 98104 (206) 296-7300 Web Address: http://webapp.metrokc.gov/kctaxinfo/.

- 2. Liability, if any, for current and prior general taxes and charges, said premises not being carried on the King County tax rolls. (Affects: Parcel 2)
- 3. Liability for sewer treatment capacity charges that may be assessed but not disclosed in the public records. Please contact the King County Capacity Charge Department for further information at 206-296-1450.
- 4. Notice of Water/Sewer Connection Charges, filed by Sammamish Plateau Water and Sewer District, and the terms and conditions thereof, but not limited to possible assessments recorded under Recording No(s). 20141201000778, 20150824000615, 20150824000616 and 20150824000617.
- 5. Please be advised that our search did not disclose any open deeds of trust of record. If you should have knowledge of any outstanding obligation, please contact the title department immediately for further review.
- 6. Any unrecorded leaseholds, right of vendors and holders of security interest on personal property installed upon said property, and right of tenants to remove trade fixtures at the expiration of the term.

7. Covenants, conditions, restrictions and easements, if any, in declaration of restrictions, and any amendments thereto:

| Recorded:      | May 16, 1990 |
|----------------|--------------|
| Recording No.: | 9005161176   |

| 8. Easement and the ter | ms and conditions thereof:                                                        |
|-------------------------|-----------------------------------------------------------------------------------|
| Grantee:                | Puget Sound Power & Light Co.                                                     |
| Purpose:                | Electric transmission system                                                      |
| Affects:                | A strip 15 feet in width parallel with and adjoining the West margin of East Lake |
|                         | Sammamish Parkway N. E. on said premises and other property                       |
| Recorded:               | December 1, 1994                                                                  |
| Recording No.:          | 9412010277                                                                        |

9. Terms and Conditions of the following:

| Type of Document:                          | Deed of Right to Use Land for Public Recreation Purposes        |
|--------------------------------------------|-----------------------------------------------------------------|
| Recorded:                                  | April 5, 2006                                                   |
| Recording No.:                             | 20060405001180                                                  |
| First Party:                               | King County, a political subdivision of the State of Washington |
| Second Party:<br>(Includes other property) | The State of Washington                                         |

- 10. Recording Number of the vesting deed herein is 20020906000899. (Includes other property)
- 11. Name and address of the taxpayer herein, according to King County Tax Rolls:

King County - Parks 201 South Jackson Street #700 Seattle, WA 98104

ps

## SUBDIVISION GUARANTEE

#### Order Number: 01148-52097

#### Guarantee No.: G-6329-000007870

This Guarantee and the legal description given herein are based upon information supplied by the applicant as to the location and identification of the premises in question, and no liability is assumed for any discrepancies resulting therefrom. This report does not represent either a commitment to insure title, an examination of or opinion as to the sufficiency or effect of the matters shown, or opinion as to the marketability of title to the land.

## EXHIBIT "A" LEGAL DESCRIPTION

Parcel 1:

That portion of Lots 36 through 40, Block 7, Inglewood, according to the plat thereof recorded in Volume 3 of Plats, page 169, records of King County, Washington, lying Westerly of the Westerly margin of East Lake Sammamish Parkway N. E. (Issaquah-Redmond Road Revision No. 2);

Except that portion lying Westerly of the Easterly margin of the Northern Pacific Railroad Company right of way, as conveyed by deed recorded under Recording Number 3051111.

Parcel 2:

All that portion of vacated Illinois Avenue (202nd Avenue N. E.), as shown on and dedicated to the public in the plat of Inglewood, according to the plat thereof recorded in Volume 3 of Plats, page 169, records of King County, Washington, lying Southwesterly of a line located 30 feet (measured perpendicular to) Southwesterly of and parallel to the centerline of East Lake Sammamish Parkway N. E., as vacated by King County Superior Court Cause Number 91-2-20802-6.

Sammamish Plateau Water and Sewer Dist 1510 – 228<sup>th</sup> Avenue SE Sammamish, WA 98075



#### NOTICE OF ADOPTION OF CONNECTION CHARGE REGULAR SEWER LOCAL FACILITY CHARGES FOR SAMMAMISH PLATEAU WATER AND SEWER DISTRICT

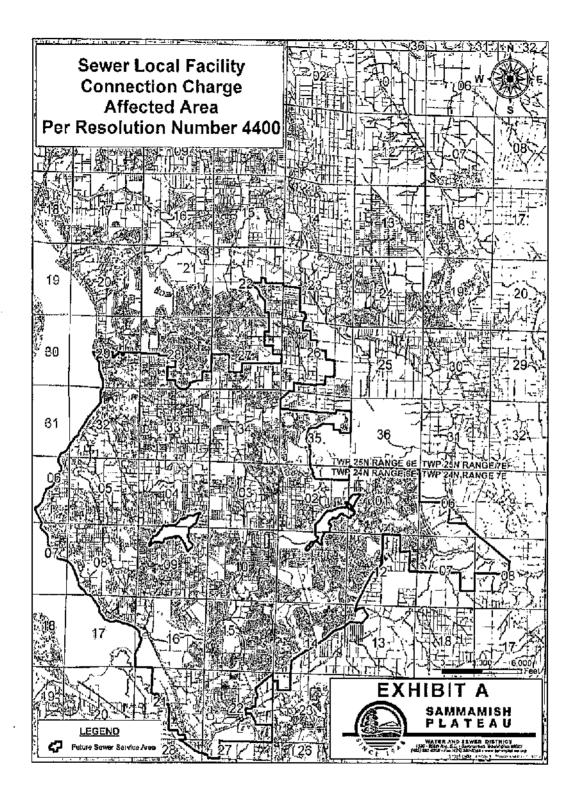
Reference #'s: NONE

- Graator(s): Sammamish Plateau Water and Sewer District 1510 – 228<sup>th</sup> Avenue SE Sammamish, WA 98075
- Grantee(s): The Public
- Legal Description: Section \_\_\_\_, Township \_\_\_ North, Range \_\_\_ East Additional legal description is on page(s) \_\_\_\_ of document in the form of a map.

Tax Parcel ID: \_\_\_\_\_

Notice is hereby given pursuant to RCW 65.08 that the Sammamish Plateau Water and Sewer District Board of Commissioners on September 2, 2014 approved a Regular Sewer Local Facility Connection Charge by the adoption of Resolution Number 4400, affecting the property indicated on Exhibit "A" attached hereto.

These charges are due and payable when property owners seek to connect to or use the District's sewer system.



Sammamish Plateau Water and Sewer District 1510 – 228<sup>th</sup> Avenue SE Sammamish, WA 98075



#### NOTICE OF ADOPTION OF CONNECTION CHARGE REGULAR WATER LOCAL FACILITY CHARGES FOR SAMMAMISH PLATEAU WATER AND SEWER DISTRICT

Reference #'s: NONE

Grantor(s): Sammamish Plateau Water and Sewer District 1510-228<sup>th</sup> Avenue SE Sammamish, WA 98075

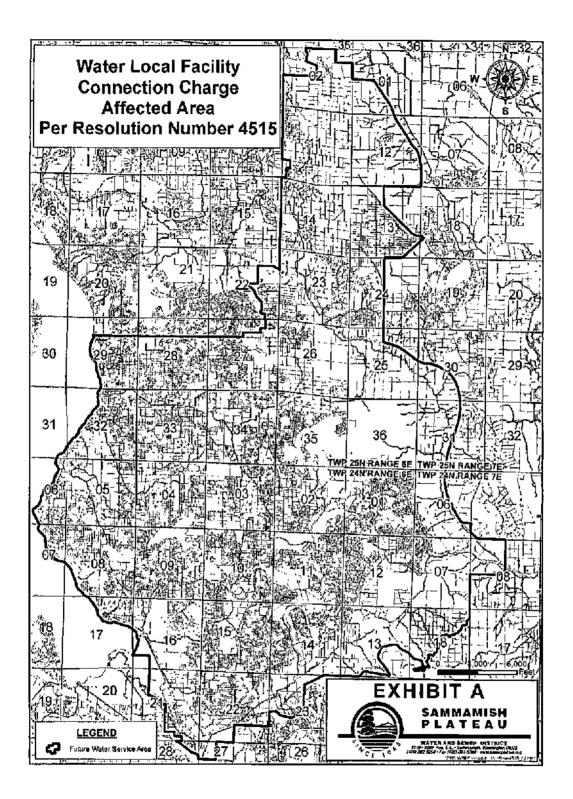
Grantee(s): The Public

Legal Description: Section \_\_\_\_, Township \_\_ North, Range \_\_\_ East Additional legal description is on page(s) \_2\_ of document in the form of a map.

Tax Parcel ID:

Notice is hereby given pursuant to RCW 65.08 that the Sammamish Plateau Water and Sewer District Board of Commissioners on July 20, 2015 approved a Regular Water Local Facility Connection Charge by the adoption of Resolution Number 4515, affecting the property indicated on Exhibit "A" attached hereto.

These charges are due and payable when property owners seek to connect to or use the District's water system.



÷

Sammamish Plateau Water and Sewer District 1510 – 228<sup>th</sup> Avenue SE Sammamish, WA 98075



#### NOTICE OF ADOPTION OF CONNECTION CHARGE SEWER GENERAL FACILITY CHARGES FOR SAMMAMISH PLATEAU WATER AND SEWER DISTRICT

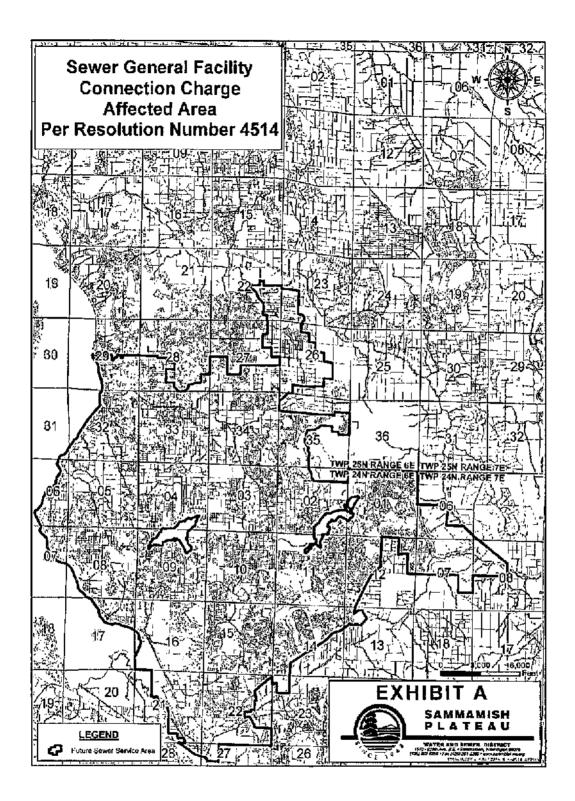
Reference #'s: NONE

- Grantor(s): Sammanish Plateau Water and Sewer District 1510 – 228<sup>th</sup> Avenue SE Sammanish, WA 98075
- Grantee(s): The Public
- Legal Description: Section \_\_\_\_, Township \_\_ North, Range \_\_\_ East Additional legal description is on page(s) \_2\_\_ of document in the form of a map.

Tax Parcel ID: \_\_\_\_\_

Notice is hereby given pursuant to RCW 65.08 that the Sammamish Plateau Water and Sewer District Board of Commissioners on July 20, 2015 approved Sewer General Facility Connection Charges by the adoption of Resolution Number 4514 affecting the property indicated on Exhibit "A" attached hereto.

These charges are due and payable when property owners seek to connect to or use the District's sewer system.



Sammamish Platcau Water and Sewer District 1510 – 228<sup>th</sup> Avenue SE Sammamish, WA 98075



## NOTICE OF ADOPTION OF CONNECTION CHARGE WATER GENERAL FACILITY CHARGES FOR SAMMAMISH PLATEAU WATER AND SEWER DISTRICT

Reference #'s: NONE

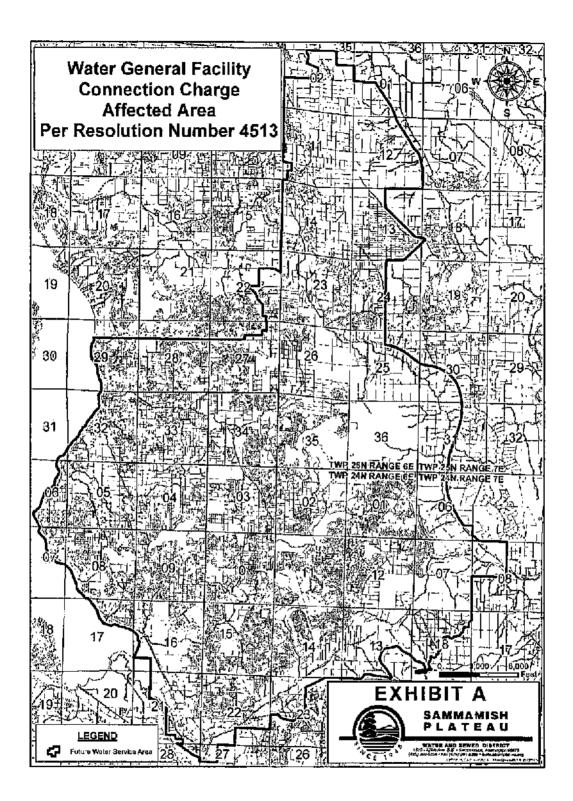
- Grantor(s): Sammamish Plateau Water and Sewer District 1510-228<sup>th</sup> Avenue SE Sammanish, WA 98075
- Grantee(s): The Public
- Legal Description:
   Section \_\_\_\_\_, Township \_\_ North, Range \_\_\_ East

   Additional legal description is on page(s) \_\_\_\_ of document in the form of a map.

Tax Parcel ID:

Notice is hereby given pursuant to RCW 65.08 that the Sammamish Plateau Water and Sewer District Board of Commissioners on July 20, 2015 approved Water General Facility Connection Charges by the adoption of Resolution Number 4513, affecting the property indicated on Exhibit "A" attached hereto.

These charges are due and payable when property owners seek to connect to or use the District's water system.



VH 3/169

# DESCRIPTION

Taylemood, Washington Isrritor, roughts all of Lots 3 4 4 ancl. S.B. 4 of Section 29, T. 26, N. P. 5 N. N. N. Ring Launty Rhabington Territory. The initial Point of the South Bast Corner of said, Section 29, T. 25, N. R. 6, E. W.M. All Streets, Avenues and Lots ure as shown, ou plat.

#### DEDICATION.

Buir all sten by that that We I Full Hickory eni not stice M. Matchinson his wife ved John L. Lyce and Buckey S. Ayer, his wife, and C. Engen newow (wounder int) and never infra ingels of the above farer inter-rice, do kerecky alog are their 

1.89 L.Pout Hoseningon (P) Alice M. Horeinsone. (S by I. Paul Hedenie sone her hover of in fact. 1 Austrog John I. Syce (ø Watwood Enotenal Syco (F) Hestory) by John 1. Ager. her Mitterneyin feist. Chagone trages (je)

#### HUTCHINSON & AYER QOLE: AGENTS.

#### 4 Mary Sugar ມີມີ້ນີ້ມີເມ

ະແມ່ນມີແກ

NAE

SAMMAMESH

ON.

CO.

Scale of Hocurdo

**SAUMOUN** 

ATT

Portion Description

\* PTFBLA Beau B.E

#### Acknowledgmene.

Teerdary of Washington **.c.**5 County of King Thus is

Die Cortify tout on the 25 day g Jaly A. D. 1889, tofore me a Mary Pattin in anafor Mach-ugton Partitin in anafor Mach-ugton Partitory, day age – missioned and anorn, parsonally appeared I. Paul Matchinson, for approximate in Auto Matchisson for himself und us Altorney in fact for his infle, Millie M. Hack himself, and Anter & Mary for himself and function & Appr, and C. Tagene (Anguig for finness advects to nec-trong for the individuals, do-northed an and man excended the interament and acknowledged

that they signal und souled the ther large segment used sectors and better of their free and rotundary act agent doed and respondiciety to the free and nortundary act and closed of the said Attends. Histoheman and the and bustone the Ryer for the uses wal znaposes Burrie montioned .

Given under my hund and offcial seal this 25 day of July A.D.1889.

H. Willis Corr Noter y Tublic

(UT ATUA)

SEAL

-4-

355M 1.0 10.99 Digit will be rely an . 1984 with an ana

\*\*\*\*\*\* \*\*\*\*\*\*\*\*\*\*\*\*\*\*\*\* The win Marthane Real at Back Researce, A new p

Second A new provide and the second provide a second state of a se

· · · .

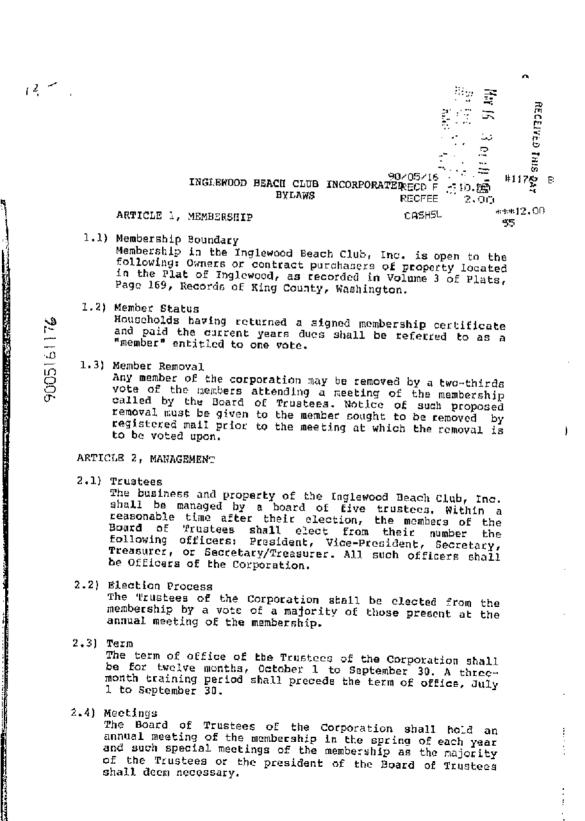
305111

n France 111

310

BEST OPY AVAILABLE

portion procription



Õ

\_\_\_\_

THE PROPERTY AND ADDRESS OF

2.5) Voting

Bach member of the Board of Trustees shall possess one vote in matters that come before the Board. Four Members of the Board of Trustees must be present for voting matters. Three votes shall be required to carry a motion. At any meeting of the membership of the Corporation, each member so present shall be entitled to one vote. A majority shall be required to carry a motion.

Ó

2.6) Trustee Removal

Any Trustee may be removed from office by a two-thirds vote of the members attending a meeting of the membership called by the Board of Trustees. Notice of such proposed removal must be given to the Trustee sought to be removed by registered mail prior to the meeting at which the removal is to be voted upor. A Trustee shall be removed following two unexcused absences from meetings of the Board of Trustees.

2.7) Trustee Replacement

9005161175

Any vacancy occurring on the Board of Trustees by reason of the death, resignation, or removal of a Trustee shall be filled by appointment by the remaining Trustees. Such appointee shall serve during the unexpired term of the Trustee whose position has become vacant.

>

4 1

2.9) Spending Limitation The Board of Trustees shall limit their annual aggregate non-routine expenses, including but not limited to capital expenditures and legal expenses, to 25% of the prior years dues collections. Expenditures in excess of 25% must be approved by a two-thirds majority vote of paid members present at an annual or special meeting of the membership where written notice of the meeting is given to all paid members disclosing the amount and purpose of the proposed members disclosing the amount and purpose of the proposed excess non-routine expenditures.

ARTICLE 3, DUTIES OF OFFICERS

3.1) President

The President of the Board of Trustees shall supervise all activities of the Corporation; execute all instruments in its behalf; preside at all meetings of the Board of Trustees and of the membership of the Corporation; call such meetings of the membership as may be deemed necessary, other than the annual meetings of the membership; and perform such other duties usually inherent in such an office.

3.2) Vice-President

The Vice-President of the Board of Trustees shall act in the President's absence, and perform other such tasks as the President may direct.



υ

3.3) Secretary It shall be the duty of the Secretary of the Board of Trustees to keep all records of the Board of Trustees and of the Corporation, and perform other acts as the President may direct.

3.4) Treasurer

The Treasurer shall receive and be accountable for all funds The Treasurer shall receive and be accountable for all funds belonging to the Corporation; pay all obligations incurred by the Corporation when payment is authorized by the Board of Trustees; maintain bank accounts in depositories designated by the Board of Trustees; and render periodic financial reports. The offices of Secretary and Treasurer may be combined in one offices at the discretary of the Deriv may be combined in one office at the discretion of the Board of Trustees.

ARTICLE 4, DUES AND ASSESSMENTS

4.1) Authorization

3005161776

Dues and assessments must be authorized by the Bylaws. Changes in the annual dues amount and all special assessments must be authorized by a two-thirds majority vote of the paid members present at an annual or special meeting of the membership where written notice of the meeting is given to all paid members, disclosing the proposed dues amount or special assessment and the purpose for such action.

4.2) Liability for Assessments Each Member shall deem to covenant and agree to pay a yearly assessment or charge in the spring of each year for the purpose of funding the Inglewood Beach Club, Inc. for the purposes specified in the Inglewood Beach Club Articles of Incorporation as approved by the Secretary of the State of Washington, June 24, 1965.

- 4.3) Initiation Fees There shall be no initiation fees with respect to new members.
- 4,4) Effect of Non-Payment of Assessment The Corporation reserves the right to suspend the enjoyment rights of any member in the beach, or other common property, for any period during which an assessment payable by the member remains unpaid.

2

4.5) Exempt Property The following property subject to this declaration shall be exempt from the assessment charges, and liens created herein: All common properties owned by the Corporation. All properties dedicated to public use. 4.5.1) 4.5.2) All properties exempted from taxation by the laws 4.5.3) of the State of Washington, upon the terms and to the extent of such legal exemption.

o

ARTICLE 5, DISSOLUTION / SHARES PROGRAM

5.01)

The Inglewood Beach Club property (lots 14, 15, 16, 17, of block 4, Flat of Inglewood, as recorded in Volume 3 of Plats, page 169, records of King County, Wa.) commonly known as "the Beach", is set aside in perpetuity for the recreational use and enjoyment of the members of the Inglewood Beach Club.

5.02)

5005161175

The Inglewood Beach Club property (all that portion of lots 37, 38, 39, 40, and 1 (one), Block 52, Plat of Inglewood, as recorded in Volume 3 of Plats, page 169, in King County, Wa, lying southwesterly of Inglewood Hill Road) commonly known as "the Triangle" is set aside in perpetuity for the recreational use and enjoyment of the members of the Inglewood Beach Club.

5.1) Dissolution 5.1.1)

Inglewood Beach Club Properties may be sold only if: :Inglewood Beach Club financial failure is imminent, a majority of members sign consent to sell documents, and a majority of members sign consent to sell documents, and a majority of members present at a special meeting where all members have been notified by mail of the time and purpose of the meeting, vote to sell the inglewood beach club properties.

5.1.21

Upon disbursement of Inglewood Beach Club assets, each member shall receive dissolution proceeds in proportion to the number of shares that have been awarded to the member as compared with the total number of shares awarded to all members during the previous five year period.

n -

А.,

10 mm

5.2) Shares Program 5.2.1) Award one share for each year of dues paid in the last 5 years. 5.2,2) Award one share for each Annual Meeting attended in the last 5 years if the members fues have been paid. 5,2,3) Award five shares for each year of service as a Trustee during the last 5 years. Shares shall be awarded to trustees only if Trustee performance has been satisfactory as determined by a majority vote of the other Trustees serving on the same board, 5.2.4) All awarded shares are non-transferable and attach to the member property represented. 5.2.51 Current property owners may be awarded shares for paying prior years dues subject to the conditions, such as 9005161175 interest and penalty, as determined by the then-current. Board of Trustees. 5.2.6) New property owners may be awarded shares for paying prior years dues without penalty or interest. 5.2.7) Shares shall not be awarded for prior years dues payments once disbursement of Inglewood Beach Club assets is undertaken. 5.2.8)All members may receive \$1.00 prior to the distribution of sale proceeds if it becomes legally expedient to do so. ARTICLE 6, AMENDMENTS 6.1) Amendment Requirements Amendment requirements These Bylaws may be amended by a majority vote of the Corporation's members present at an annual or special meeting of the membership where written notice of the meeting discloses fully the content and purpose of such proposed amendment. 6.2) Amendment Submittals Bylaw amendments may be submitted by either (1) the Board of Trustees, or (2) a member if submitted with 5 other member signatures, in time for publication in the Spring Newsletter or notice associated with a special meeting.

~

0

o

U

CERTIFICATE OF AMENDMENT The undersigned, being all of the Trustees of the Inglewood Beach Club. Inc., hereby certify that the foregoing are the 3rd. amended Bylaws adopted at the annual meeting of the membership of said corporation the 18th. Day of April, 1990 President Daniel M. Nelson **Vice**→**President** Bruce M. Evans Treasurer Paula S. Niecestro Secretary Nan Gordon AM Trustee Amy MacAuley State of Washington, County of King 15+n day of May Inglewood Beach May Signed or attested before me on this 1990 by the Board of Trustees of the Incorporated. Club, Э ANN HINTHAL 9005161176 NISABOL F Kinkerly Jo Barnet AND ST WASH Notary Public in and for the State of Washington King County ior income at Request of ING INGLE WOOD BEACH CLUP whitees <u>Plo Rox 253</u> KEDMORE) WA. 98053

ň

湖 히,~~,

A DOM LONG

0

**,** 

| I        | 1992 JUL - 9 AM NF 52                                             |                                          |  |  |  |
|----------|-------------------------------------------------------------------|------------------------------------------|--|--|--|
| 2        |                                                                   |                                          |  |  |  |
| 3        | A TA M COURT CLEAN<br>N TA ME, WA                                 |                                          |  |  |  |
| 4        | IN THE SUPERIOR COURT OF THE STATE OF WASHINGTON                  |                                          |  |  |  |
| 5        | THIS COUNTY                                                       |                                          |  |  |  |
| 6        | RHRA BARK, Trustee of the Jensen Family Trust,                    | )<br>NO. 91-2-20802-6                    |  |  |  |
| 7        | Plaintiff,                                                        | ) ORDER GRANTING PLAINTIFF'S             |  |  |  |
| 8        | Ϋ,                                                                | ) DENYING MOTION OF DEFENDANCE           |  |  |  |
| 9        | KING COUNTY, a Washington<br>Municipal corporation,               | ) (REV., PROPOSED)                       |  |  |  |
| 10       |                                                                   | ) .                                      |  |  |  |
| <u>п</u> | Defendants.                                                       | ٣ -                                      |  |  |  |
| 12       | This matter having come on regularly for hearing this day         |                                          |  |  |  |
| 13       | before the undersigned Judge of the above entitled court, upon    |                                          |  |  |  |
| 14       | cross-motions of the parties for summary judgment; the Plaintiff  |                                          |  |  |  |
| 15       | having appeared by its attorney Larry Setchell of Larry Setchell, |                                          |  |  |  |
| 16       | P.S.; the Defendant having appeared by its attorney Norman        |                                          |  |  |  |
| 17       | Maleng, prosecutor, by Stanley Tate, deputy; the court having     |                                          |  |  |  |
| 18       | meard statements of counsel and                                   | having considered the record and         |  |  |  |
| DA.      | file herein, and the following evidence:                          |                                          |  |  |  |
| 20       | 1. Declaration of Rhea Bark and exhibits thereto dated            |                                          |  |  |  |
| -21      | March 31, 1992;                                                   |                                          |  |  |  |
| 12       | 2. Certified copy of Plat of Inglewood.                           |                                          |  |  |  |
| , 23     | 3. Supplemental Decla                                             | aration of Rhea Bark, dated May          |  |  |  |
| 24       | 18, 1992.                                                         |                                          |  |  |  |
| 25       | 4. Abstract of Deposi                                             | tion Upon Oral Examination of            |  |  |  |
| 26       |                                                                   |                                          |  |  |  |
|          | Order Granting Plaintiff's<br>Motion for Summary Judgment -1-     | LARRY SETCHELL, P.S.                     |  |  |  |
|          |                                                                   | P.O. Box 940<br>Varhon, Washington 98070 |  |  |  |
|          | G                                                                 | 206/292-9333 H                           |  |  |  |
|          | ų<br>I                                                            | Oug cription                             |  |  |  |

William S. Vlcek,

1

2

3

4

5

26

5. Abstract of Deposition Upon Oral Examination of James Bergsma.

6. Declaration of William H. Hudson, dated May  $\frac{18}{1992}$ , 1992.

Declaration of James Bergama and Exhibits thereto. 7. 6 Declaration of William Vicek and Exhibits thereto. 7 8. Based on the argument of counsel and the evidence presented 8 the Court finds that no genuine issue of material fact exists on Q Plaintiff's claim for declaration of vacation of an ancient 10 right-of-way and for quieting title and the Plaintiff Jensen 11 Family Trust is entitled to judgment as a matter of law. Based 12 on the above findings, and the court having been fully advised in 13 the premises; Now Therefore, .14

IT IS ORDERED that Plaintiff's motion for summary judgment 15 is granted. Judgment shall be entered in favor of the Plaintiff 16 upon its claim for declaration of vacation of the ancient right-17 of-way, all that portion of Illinois Avenue (also known as 202nd 18 Avenue N.E.) as shown on and dedicated to the public in 19 Inglewood, as per plat recorded in Volume 3 of Plats on Page 169, 20 records of King County, Washington lying southwesterly of a line 21 located 30 feet (measured perpendicular to) southwesterly of and 22 parallel with the centerline of East Lake Sammamish Parkway N.E. 23 (All being located in the SW 1/4 of Section 29, Township 25 24 North, Range 6 East, W.M.), and for quieting title to such right-25

Order Granting Plaintiff's Motion for Summary Judgment ~2-

LARRY SETCIFELL, P.S. P.O. Box 940 Vashon, Washington 98070 206/292-9333

of-way in the name of Plaintiff Trust; and, ł IT IS FURTHER ORDERED that the motion of Defendant King 2 County for summary judgment be and hereby is denied, and its 3 claim for adverse possession as stated in its motion for summary 4 judgment shall be and hereby is ordered dismissed, with prejudice 5 and without costs. 6 DONE IN OPEN COURT this 7 1 day <u>of</u> 1992. 8 9 tö Judge STE EN SCOTT Presented by: 11 LARRY SETCHELL, P.S. 12 13 By 14 Larry Setchell, WSBA #4659, Attorney for Plaintiff 15 16 17 18 19 20 21 22 23 24 25 26 Order Granting Plaintiff's Motion for Summary Judgment -3-LARRY SETCHELL, P.S. P.O. Box 940 Vashon, Weshington 98070 206/292-9333

1

2

3

4

5

6

7

8

ġ

10

11

12

13

14

15

16

17

NO. 4888 P. 5/23

ORIGINAL

FILED 92007-5 Mile 15

SUPERIOR COURT CLERK SEATTLE, WA.

IN THE SUPERIOR COURT OF THE STATE OF WASHINGTON FOR KING COUNTY

RHEA BARK, Trustee of the Jensen Family Trust,

Υ.

Plaintiff.

KING COUNTY, a Washington municipal corporation, Defendants. NO. 91-2-20802-5

FINAL JUDGMENT AND DECREE QUIETING TITLE (Clerk's Action Required)

This matter having come on regularly for hearing this day before the undersigned Judge of the above entitled court; Plaintiff Jensen Family Trust having appeared by its attorney Larry Setchell of Larry Setchell, P.S.; the court having heard statements of counsel and having considered the record and file herein; the Court having further granted the motion of Plaintiff for summary judgment and having otherwise been fully advised in the premises; NOW, TREERFORE,

IT IS HEREBY ORDERED, ADJUDGED, AND DECREED that fee simple title in and to the lands and premises in King County, Washington, described as:

> All that portion of Illinois Avenue (also known as 202nd Avenue N.E.) as shown on and dedicated to the public in Inglewood, as per plat recorded in Volume 3 of Plats on Page 169, records of King County, Washington lying southwesterly of a line located 30 feet

Final Judgment and Decree Quicting Title -1-

LARRY SETCHELL, P.C. P.O. Box 940 Vashon, Washington 98070 206/292-9333

CAL 19 DOGK CASH CASH CASH DESE DESE DESE CBW FLS TRAMS

٠p

(measured perpendicular to) southwesterly of Ι and parallel with the centerline of East Lake Sammanish Parkway N.E. All being located in the SW 1/4 of Section 29, Township 25 North, Range 6 East, W.M. 2 3 be and hereby is quieted, established, and confirmed in the 4 Jensen Family Trust. 5 DONE IN OPEN COURT this 23 day of б 1992. 7 8 Judge 9 Presented by: 10 LARRY SETCHELL, P.S. 11 12 Catalux. Bγ 13 Larry Setchell, WSBA #4659, Attorney for Plaintiff 14 15 Notice of Presentation Waived; 16 Approved as to Form 17 KING COUNTY PROSECUTOR, CIVIL DIVISION 18 19 Ву Stanley D. Tate, WSDA #17943, 20 Attorney for Defendants 21 22 23 24 25 26 Final Judgment and Decrea Quieting Title -2-LARRY SETCHELL, P.S. P.O. Box 940 Vashon, Washington 98070 206/292-9333

1

int

9412010277

8.8 8,8

Ŧ ğ 

AN KEN KURU N

칥 31,231,00

1221-102145

ч,

ŝ 261:03 A

-King-Bo: Records-Division-Ðv<u>-</u>

4

ORIGINAL

- Depetr

0000

8

8

12/01/1994

E1496500

#### EASEMENT

For end in consideration of One Dotion (\$1.00) and other valuable consideration, the receipt of which is hereby acknowledged, JENBEN FAMILY TRUST, by RHEA BARK, TRUBTEE ("Stantor" herein), hereby conveys end warrants to PUGET SOUND POWER & LIGHT COMPANY, a Weshington corporation ("Grantee" herein) for the proposes hardneller set forth, a perpetual easement over, under, slong, across and through the following described real property (the "Property" herein) in KING COUNTY, Washington.

LOTS 1 TO 20 (INCLUSIVE), BLOCK 6, AND LOTS 35 TO 40 (INCLUSIVE), BLOCK 7, INGLEWOOD ADDITION, ACCORDING TO THE PLAT RECORDED IN VOLUME 3 OF PLATS, PAGE 169, IN KING COUNTY WASHINGTON, LYING WESTERLY OF THE WEST MARGEN OF EAST LAKE SAMMAMISH PARKWAY NE., IN KING COUNTY WASHINGTON, LESS COUNTY ROADS AND LESS BURLINGTON NORTHERN RAILWAY RIGHT OF WAY; TOGETHER WITH THAT PORTION OF 202ND AVE. NE (FORMERLY ILLINOIS AVE) AB INDIGATED ON THE PLAT OF INGLEWOOD, VOLUMD 3 OF PLATE PAGE 169, RECORDS. OF KIND COUNTY, WASHINGTON, WHICH UPON VACATION WILL REVERT TO THE FOLLOWING DUSCRIBED ABUTTING PREMISED BY OPERATION OF LAW.

· Except as may be officervise set forth herein Grantee's rights shall be exercised upon that portion of the Property

\_\_\_\_\_ lout\_ul\_such-wid<del>0:-on\_each\_side</del>-of-a-centerline 

> A STRUP OF LAND 16 FEFT IN WIDTH LYING WITHIN THE ASOVS DEBORIBED PROPERTY, BEING PARALLEL WITH AND ADJOINING THE YEST MARGIN OF SAID EAST LAKE SAMMANISH PARKWAY NE.

1. Purpose. Grantee shall have the right to construct, operate, maintain, repair, replace, improve, remove, entange and use one or more electric transmission and/or distribution systems over and/or under the Easement' Area, together with all necessary or convenient appurtenances therete, which may include but are not tim ted to the following:

a. Overlinesd facilities. Poles and/or towars with crosserms, braces, guys and anchors; electric transmission and distribution lines; fiber optic cable, communication and a graf lines; transformers.
 b. Underground facilities. Underground condults, cables, woulds, menholes, switches and transformers; esmi-build or ground membed isolities such as pads, transformers and switches; fiber optic cable, communication and signal lines.

Communication and symmetrics. Following the initial construction of estor a portion of its systems, Granica may, from line to lime, construct such additional fedilities as it may requise for its systems.

Access. Grantee shall have the right of access to the Easement Area over and across the Property to enable Grantee to exercise its rights herounder. Grantee shall repet or reasonably components Granter for any damage to the Property, including damage to reade, crops, criveways and fances caused by the exercise of such right of access.

3. Essement Area Cloaring and Maintenanco. Granies shell have the right to cut, remove and dispose of any and all brush, inces and other vegetation passanity oxisting upon the Essement Area. Granies shell also have the right to control, on a continuing basis and by any prudent and reasonable means, the establishment and gravah of bush, treas and other vegetation upon the Essement Area which could, in its opinion of Granies, interfere with the exercise of Granies's rights herein or create a hazard to Granies's systems.

4. Troos Outside Examinant Area. Granico sholl have the right to cut, frim, romove and dispose of any increasing on the Property outside the Easement Area which could, in Granice's sole judgment, interfore with or cleate a heard to Grankow's systems. Granice shell, prior to the exercise of auch right, identify such trees and make a reassencible stict to give Granic prior notice that such trees will be aut, trimmed, removed or disposed of (skeep that Cranter shell have no obligation to the destribution of exceepting and in trees are authorized and there will be authorized and the exceeder of the second and the s timber (if env) out and removed from the Property by Grantee.

6. Grantor's Use of Exacment Area. Granter reserves the tight to use the Exampent Area for may purpose not inconsistent with the rights herein grazine, provided, that Granter shall not construct or maintain any building, structure or other object on the Exampent Area, and Granter shall do no blasting within 300 feet of Granter's systems without Gronton's prior written consent.

0. Indemnity, Granice agrees to indemnity Granier from and against fability incurred by Granier as a result of Granies's medigence in the exercise of the rights herein granited to Granies, but nothing herein shall require Granics to Indemnity Granier for that poster of any such liability studeable to the negligence of Granier or the negligence of others.

FILED FOR RECORD AT REQUEST OF: PUMER FOWER EVEL ESTATE DEPARTMENT 5 C. LOX 97034 LALEVUS, WASHINGTON 95009-9734 ATTENTION: THOM DAVIS

110

7. Abandonment. The rights hersin granted shall continue unit such time as Grados coases to use the Essenaet Area for a policit of five (6) auccessive years, in which event this essenaet shall terminate and all rights hersunder shall rever to Granter, provided, that no abandonment shall be deemed to have accutred by reason of Grantee's failure to initially install its systems on the Essentent Area within any period of its from the date incred.

8. Successors and Assigns. Grantee shall have the light to scalin, a partion or etherwise transfer any or all of list rights, benefits, privileges and interests arising in and under this ensurned. Without limiting the generality of the foregoing, the rights and obligations of the parties shall have to the benefit of and be binding upon their respective successors and essigns.

Dated this 21 22 day of November 18.94

GRANTOR BY \_\_\_\_\_ Rece Bark muter Jenson Family Trust, by Rhea Bark, Trustee BY\_

STATE OF WASHINGTON ) COUNTY OF ĥ

391590550

سي الاست الش مس

C.a

ľ.

9412010277

<sup>-</sup>-1231-0231-2

1

÷

.

Ś

On this 21<sup>51</sup> day of <u>MovEnnice</u> 18.94, before me, a Notary Public In and for the State of Washington, duly commissioned and swarn, personally appeared Riten Bark, Trustee, for the Jonson Family Trust, who executed the within and foregoing instrument, and acknowledged the seld instrument to be their free and volumenty and and official seal the dependence of the uses with philitage therein mentioned. Witness my hand and official seal the dependence of the state of Washington, Friendlich Review

A REAL PROPERTY 18.00 252 n expires <u>//-/5-27</u> INE OF WA

1 - A. C.

Recording Requested By And When Recorded Mail To:

King County Water and Lands Resources Division Open Space Acquisitions Unit 201 South Jackson Street, Suite 600 Seattle, WA 98104



#### DEED OF RIGHT TO USE LAND FOR PUBLIC RECREATION PURPOSES

Grantor [Seller]: <u>King County, a political subdivision of the State of Washington</u> Grantce [Buyer]: <u>The State of Washington</u>. Legal Description (abbreviated): <u>Lots 1-4 & 18-58, Blk 9, Lots 36-40, Blk 7, Vac. Illinois Ave</u> adjoining Blks 6, 7 and 9, Lots 1-10 & 17-27, Blk 6 & vac. St. adj., AND Lots 11-16 Blk 6, Inglewood, Vol. 3, pg. 169, Additional legal(s) on Page 4-5.

Assessor's Tax Parcel ID#: <u>357530-0591</u>, <u>357530-0592</u>, <u>357530-0460</u>, <u>357530-0365</u>, <u>357530-</u>0260, <u>357530-0340</u>, and <u>357530-0370</u>.

Project [Area]: Lake Wilderness Trail Conversion.

The Grantor, <u>King County</u>, for and in consideration of monies coming in whole or in part from the Outdoor Recreation Account of the General Fund of the State of Washington and in fulfillment of terms of the Project Agreement identified below, conveys and grants to the State of Washington individually and as the representative of all the people of the State, the right to use the real property described below forever for the outdoor recreation purposes.

Those purposes are described in the Project Agreement entered into between the Grantor and the State of Washington through the Interagency Committee for Outdoor Recreation entitled Lake Wildemess Trail Project Number <u>80-052A</u> signed by the Grantor on the <u>26th</u> day of <u>March</u>, 1980 and by the Interagency Committee on the <u>11th</u> day of <u>March</u>, 1980 and the application and supporting materials which are on file with the Grantor and the state in connection with the Project Agreement.

The Grantor will not make or permit to be made any use of the real property described in this deed, or any part of it, which is inconsistent with the right to use for public outdoor recreation herein granted unless the state, through the Interagency Committee for Outdoor Recreation or its successors, consents to the inconsistent use, which consent shall be granted only upon conditions which will ensure that other outdoor recreation land of at least equal fair market value at the time of change of use and of nearly as feasible equivalent usefulness and location for the public

-1-

recreation purposes for which state assistance was originally granted will be substituted in the manner provided in RCW 79A.25.100 for marine recreation land, whether or not the real property covered by this deed is marine recreation land. RCW 79A25.100 reads as follows:

"Marine recreation land with respect to which money has been expended under RCW 43.99.080 (recodified as RCW 79A.25.080) shall not, without the approval of the committee, be converted to uses other than those for which such expenditure was originally approved. The committee shall only approve any such conversion upon conditions which will assure the substitution of other marine recreation land of at least equal fair market value at the time of conversion and of as nearly as feasible equivalent usefulness and location."

The real property covered by this deed is described as follows:

ATTACHMENT "A", by this reference incorporated hereto and made a part hereof.

This deed shall in no way modify or extinguish the function of the Grantor under the Project Agreement, including the Grantor's functions to operate and maintain the land as set out in the Project Agreement.

Dated this <u>3p</u> day of <u>APD1</u>, 20<u>06</u> BY: <u>\_\_\_\_\_</u>

-2 -

)

#### STATE OF WASHINGTON ) SS.

COUNTY OF KING

THIS IS TO CERTIFY that on this <u>3</u> day of <u>AQUAL</u>, 20<u>6</u>, before me the undersigned Notary Public in and for the State of Washington, duly commissioned and sworn, personally appeared <u>Mark Issaacson</u>, to me personally known to be the <u>Division Director of Water and Land Resources Division</u> of King County, and that hc/she executed the foregoing deed and acknowledged to me that he signed and sealed the same as the free and voluntary act and on oath stated that he was authorized to execute said instrument and that the scal affixed is the seal of said King County, Washington.

WITNESS my hand and official seal the day and year in this certificate first above written.



EIL DE GODJEL Printed Name

Notary Public in and for the State of Washington, residing In  $\underline{\vdash \omega c}$  County.

My Commission Expires: 6/30/06

#### ATTACHMENT "A"

#### BARK-JENSEN:

#### PARCEL A:

Lots 1 through 4, inclusive, and Lots 18 through 58, inclusive, all in Block 9, Inglewood, according to the plat thereof, recorded in Volume 3 of Plats, page 169, in King County, Washington;

EXCEPT that portion lying Westerly of the Easterly margin of the Northern Pacific Railroad Company right of way, as conveyed by deed recorded under Recording Number 305111.

#### PARCEL B:

That portion of Lots 36 through 40, Block 7, Inglewood, according to the plat thereof, recorded in Volume 3 of Plats, page 169, in King County, Washington, lying Westerly of the Westerly margin of Bast Lake Sammanish Parkway Northeast (Issaquah-Redmond Road Rev. No.2);

EXCEPT that portion lying Westerly of the Easterly margin of the Northern Pacific Railroad Company right of way, as conveyed by deed recorded under Recording Number 305111.

#### PARCEL C:

All that portion of Illinois Avenue (also known as 202<sup>nd</sup> Avenue Northeast) as shown and dedicated to the public in Inglewood, according to the plat thereof, recorded in Volume 3 of Plats, page 169, in King County, Washington, lying Southwesterly of a line located 30 feet (measured perpendicularly to) Southwesterly of and parallel with the centerline of East Lake Sammanish Parkway Northeast, as vacated in King County Superior Court Cause Number 91-2-20802-6;

#### PARCELD:

That portion of Lots 1 through 10 and 17 through 27, Block 6, Inglewood, according to the plat thereof, recorded in Volume 3 of Plats, page 169, in King County, Washington, lying Westerly of the Westerly margin of East Lake Sammamish Parkway Northeast (Issaquah-Redmond Road Rev. No. 2;

EXCEPT that portion lying Westerly of the Easterly margin of the Northern Pacific Railroad Company right of way, as conveyed by deed recorded under Recording Number 305111:

-4 -

AND EXCEPT those portions conveyed to King County for road purposes by deeds recorded under Recording Numbers 625790, 983353, 983354 and 983355;

AND EXCEPT that portion condemned for road in King County Superior Court Cause Number 106364;

AND EXCEPT those portions reserved for road by King County in deeds recorded under Recording numbers 860989 and 2957937;

TOGETHER WITH those portions of vacated Ash Street (Northeast 16<sup>th</sup> Street) and Depot Street adjoining, vacated by King County Superior Court Cause Number 94-2-14451-1, as would attach by operation of law.

#### PARCEL E:

That portion of Lots 11 through 16, Block 6, Inglewood, according to the plat thereof, recorded in Volume 3 of Plats, page 169, in King County, Washington, lying Westerly of the Westerly margin of Bast Lake Sammamish Parkway Northcast (Issaquah-Redmond Road Rev. No. 2);

EXCEPT those portions conveyed to King County for road purposes by deeds recorded under Recording Numbers 983354 and 983356;

AND EXCEPT that portion reserved for road in deed recorded under Recording Number 796006;

TOGETHER WITH that portion of vacated Ash Street (Northeast 16<sup>th</sup> Street) adjoining, vacated by King County Superior Court Cause Number 94-2-14451-1, as would attach by operation of law.

PARCEL F:

That portion of the South 50 feet of Government Lot 2, in Section 29, Township 25 North, Range 6 East, W.M., in King County, Washington, lying West of Issaqueh-Redmond Road;

EXCEPT any portion lying Westerly of the Easterly margin of the Northern Pacific Railway Company right of way.

-5 -

# EXHIBIT 29

ALTA Commitment (6/17/06)

# **ALTA Commitment Form**

#### COMMITMENT FOR TITLE INSURANCE Issued by

# STEWART TITLE GUARANTY COMPANY

STEWART TITLE GUARANTY COMPANY, a Texas Corporation ("Company"), for a valuable consideration, commits to issue its policy or policies of title insurance, as identified in Schedule A, in favor of the Proposed Insured named in Schedule A, as owner or mortgagee of the estate or interest in the land described or referred to in Schedule A, upon payment of the premiums and charges and compliance with the Requirements; all subject to the provisions of Schedules A and B and to the Conditions of this Commitment.

This Commitment shall be effective only when the identity of the Proposed Insured and the amount of the policy or policies committed for have been inserted in Schedule A by the Company.

All liability and obligation under this Commitment shall cease and terminate six months after the Effective Date or when the policy or policies committed for shall issue, whichever first occurs, provided that the failure to issue the policy or policies is not the fault of the Company.

The Company will provide a sample of the policy form upon request.

This Commitment shall not be valid or binding until countersigned by a validating officer or authorized signatory.

IN WITNESS WHEREOF, Stewart Title Guaranty Company has caused its corporate name and seal to be affixed by its duly authorized officers on the date shown in Schedule A.

Countersigned by:

Authorized Countersignature

Stewart Title Company 18000 International Blvd, Suite 500 SeaTac, WA 98188 (206) 770-8700





Matt Morris President and CEO

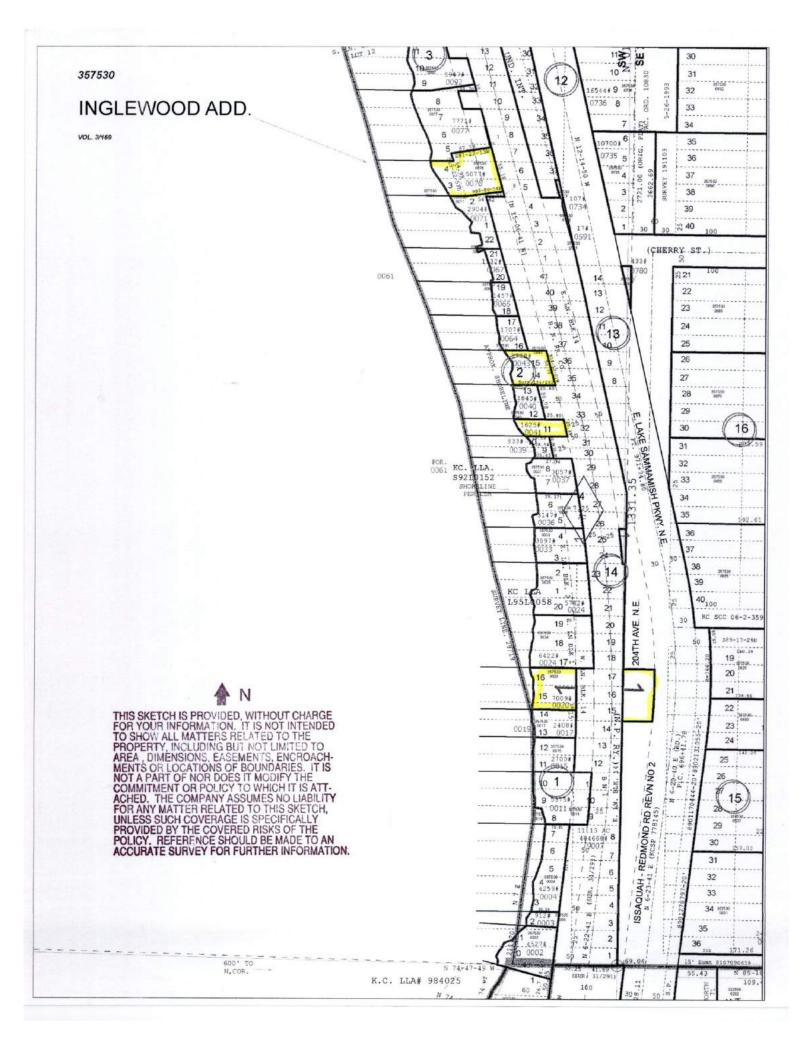
Blaue

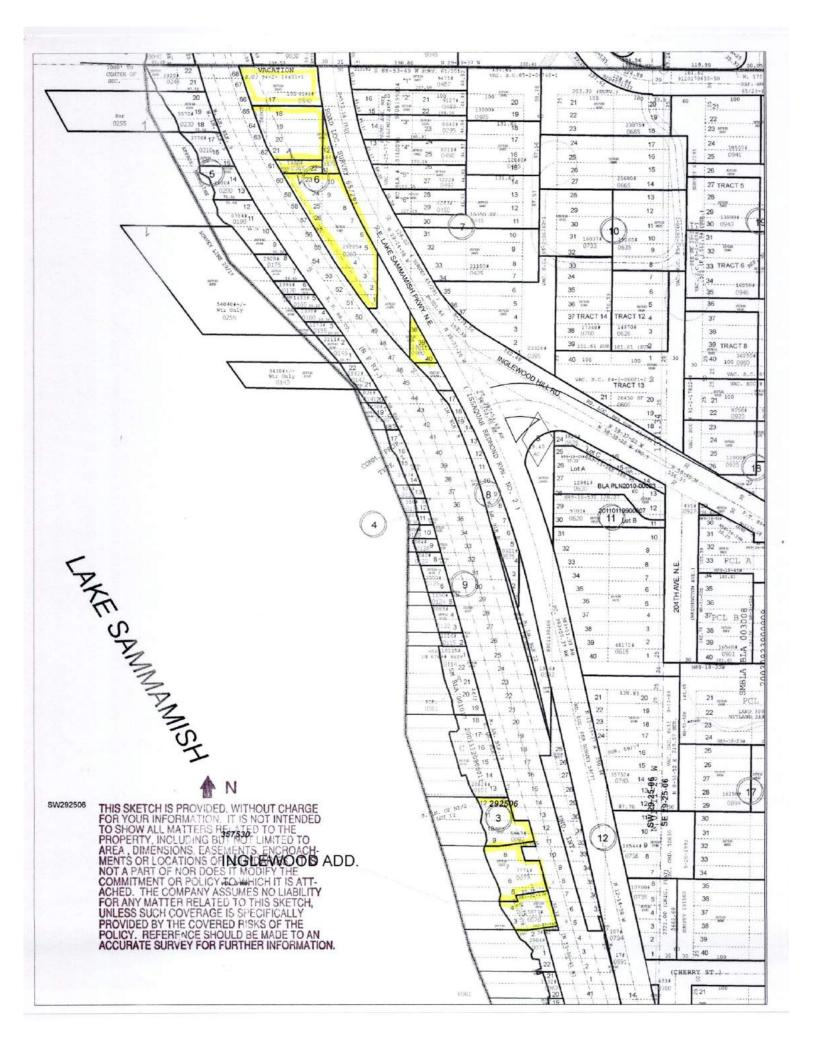
Denise Carraux Secretary

**Copyright 2006-2009 American Land Title Association. All rights reserved.** The use of this Form is restricted to ALTA licensees and ALTA members in good standing as of the date of use. All other uses are prohibited. Reprinted under license from the American Land Title Association.



File No. 01148-62341 004-UN ALTA Commitment (6/17/06)





AFTER RECORDING MAIL TO: Daniel & Susan Denton 835 E Lake Sammamish Parkway NE Sammamish, WA 98074



PAGE001 OF 001

Filed for Record at Request of: The Talon Group, a Division of First American Title Insurance Comp. Escrow Number: 1-0511 202. Standard CONTROL Standard CONTROL Standard

| Grantor(s): Statutory Warranty Deed              | 233 |
|--------------------------------------------------|-----|
| Grantor(s):                                      |     |
| Grantee(s): Daniel G. Denton and Susan T. Denton |     |

Abbreviated Legal: Pin of Lot 14, All of Lots 15 & 16, Blk 1, Inglewood tracks and Ptn of Lot 15, Additional legal(s) on page: all of lots 16 and 17 B15 14, Inglewood Tracts Assessor's Tax Parcel Number(s): 3575300020

THE GRANTOR Paul James Wolfe, an unmarried individual for and in consideration of TEN DOLLARS AND OTHER GOOD AND VALUABLE CONSIDERATION in hand paid, conveys and warrants to Daniel G. Denton and Susan T. Denton, husband and wife the following described real estate, situated in the County of (King), State of Washington:

Legal description attached hereto and incorporated herein made reference as exhibit "A" , PY 2

GRANTOR ACKNOWLEDGES THAT TITLE TO THE PROPERTY IS MARKETABLE AT THE TIME OF THIS CONVEYANCE. THE FOLLOWING SHALL NOT CAUSE THE TITLE TO BE UNMARKETABLE: RIGHTS, RESERVATIONS, COVENANTS, CONDITIONS, AND RESTRICTIONS, PRESENTLY OF RECORD AND GENERAL TO THE AREA; EASEMENTS AND ENCROACHMENTS, NOT MATERIALLY AFFECTING THE VALUE OF OR UNDULY INTERFERING WITH GRANTEE'S REASONABLE USE OF THE PROPERTY; AND RESERVED OIL AND/OR MINING RIGHTS.

Document Date: 12-23-05 ar Bv Paul James Wolfe

STATE OF Hawaii \_\_\_\_\_ SS:

I certify that I know or have satisfactory evidence that (share the person(s) who appeared before me, and said person(s) acknowledged that he she/they signed this instrument and acknowledged it to be his/her/their free and voluntary act for the uses and purposes mentioned in the instrument.

Dated this 23 day of December, 2005

Notary Public in and for the State of Hawkii Residing at <u>Kukuihaele</u>, <u>Hawaii</u> My appointment expires: <u>11-20-2009</u> ELAINE R. N. YAMAMOTO

Order No. RJ - 20163792

# EXHIBIT "A"

LOTS 15 AND 16 AND THE NORTH 10 FEET OF LOT 14 IN BLOCK 1 OF INGLEWOOD ADDITION, AS PER PLAT RECORDED IN VOLUME 3 OF PLATS, PAGE 169, RECORDS OF KING COUNTY;

EXCEPT BURLINGTON NORTHERN RAILROAD RIGHT-OF-WAY;

TOGETHER WITH SECOND CLASS SHORELANDS ADJACEN F;

ALSO TOGETHER WITH THE NORTH TEN FEET OF LOT 15 AND ALL OF LOTS 16 AND 17, BLOCK 14, INGLEWOOD ADDITION, ACCORDING TO THE PLAT THEREOF, RECORDED IN VOLUME 3 OF PLATS, PAGE 169, IN KING COUNTY, WASHINGTON;

EXCEPT THOSE PORTIONS CONVEYED TO THE NORTHERN PACIFIC RAILWAY COMPANY BY DEED RECORDED UNDER KING COUNTY RECORDING NO 305111;

SITUATE IN THE CITY OF SAMMAMISH, COUNTY OF KING, STATE OF WASHINGTON.

20100507000703.00



KATHLEEN M MOODIE and JOHN MOODIE 921 E LAKE SAMMAMISH PKWY NE SAMMAMISH, WA 98074



2440327

PAGE-001 OF 001

autorance

Filed for Record at Request of: Fidelity National Title Company

# STATUTORY WARRANTY DEED INSURED EN 1143 FIDELITY NATIONAL TITLE

BARRY HUMPHREY and ANDREA PARKER, husband and wife

for and in consideration of Ten Dollars and Other Good and Valuable Consideration in hand paid, conveys, and warrants to

KATHLEEN M MOODIE and JOHN MOODIE, wife and husband

the following described real estate, situated in the County of King, State of Washington:

Parcel A:

THE GRANTOR(S)

Lots 9 and 10, Block 2, INGLEWOOD ADDITION; Except Northern Pacific Right-of-Way, according to the Plat thereof recorded in Volume 3 of Plats, Page(s) 169, records of King County, Washington.

Situate in the County of King, State of Washington

Parcel B:

Lot 11, Block 2, INGLEWOOD ADDITION, according to the Plat thereof recorded in Volume 3 of Plats, Page(s) 169, records of King County, Washington.

Situate in the County of King, State of Washington

Subject to Conditions, Covenants, Restrictions, Reservations, Rights, Easements and Taxes of record, if any.

Assessor's Property Tax Parcel/Account Number: 357530-0039, 357530-0041

Dated: April 28, 2010 HUMPHREY BARRY ANDREAPARKER

#### STATE OF WASHINGTON

Escrow No .: 04-100402926-NJ

COUNTY OF KING

On this day personally appeared before me BARRY HUMPHREY AND ANDREA PARKER to me known to be the individual(s) described in and who executed the within and foregoing instrument, and acknowledged that he/she/they signed the same as his/her/their free and voluntary act and deed, for the uses and purposes therein mentioned.

day of IM 2011 Given undel official seal, this the NICOLE M. JOHNSON Notary Public in ate of Washington NOTARY PUBLIC residing at \_ STATE OF WASHINGTON COMMISSION EXPIRES My Commission Expires: 03.20.17 MARCH 20, 2013

LPB-10 7/97





PAGE001 OF 001

#### STATUTORY WARRANTY DEED

| Grantor:                       | Safe Investment Co., a Washington corporation |
|--------------------------------|-----------------------------------------------|
| Grantee:                       | KOELE PROPERTIES, LLC                         |
| Abbreviated Legal Description: | Inglewood Add., Lots 14 and 15, Blk 2         |
| Assessor's Tax Parcel Numbers: | 357530-0043-02                                |

THE GRANTOR, Safe Investment Co., a Washington corporation, for and in consideration of Ten Dollars (\$10.00) and other good and valuable consideration, in hand paid, conveys and warrants to <u>keele Progentics</u>, a Washington <u>limited Linbility</u> composite following described real estate, situated in the County of King, State of Washington:

Lots 14 and 15, Block 2, Inglewood Addition, according to the plat thereof recorded in Volume 3 of Plats, page 169, records of King County, Washington.

SUBJECT TO all encumbrances, easements, restrictions and reservations of record, and those general to the area.

Dated: November 10, 2004.

7

Return To:

David TAYLOR

819 Windson DR SE

SAMMAMISH, WA 98074

SAFE INVESTMENT CO.

By: Tyler M. Johnson .

Its: Vice-President

RECURDED BY LAWYERS TITLE AGENCY OF 360 701 209

# STATE OF WASHINGTON

On this day personally appeared before me Tyler M. Johnson, to me known to be the Vice-President of Safe Investment Co., the corporation that executed the foregoing instrument, and acknowledged the said instrument to be the free and voluntary act and deed of said corporation, for the uses and purposes therein mentioned, and on oath stated that he was authorized to execute the same instrument.

) ) ss.

)

GIVEN under my hand and official seal this 10th day of November, 2004.



DALE GTOPAL [print notary's name] Notary Public in and for the State of Washington residing at MAPIE VALLEY My commission expires: 2.26.05

. 1

|                                                                                                                                                    | STATUTORY WARRANTY DEED                                                                                            | SAFECO TITLE INSURANCE COMPANY                     |
|----------------------------------------------------------------------------------------------------------------------------------------------------|--------------------------------------------------------------------------------------------------------------------|----------------------------------------------------|
| SAFECO                                                                                                                                             | · [T                                                                                                               | HIS SPACE RESERVED FOR RECORDER'S USE              |
| Filed for Record at Request of                                                                                                                     |                                                                                                                    |                                                    |
|                                                                                                                                                    |                                                                                                                    | FEB 27 11 35 "                                     |
| NAME                                                                                                                                               |                                                                                                                    | RECORDED AN RELING                                 |
| ADDRESS                                                                                                                                            |                                                                                                                    |                                                    |
| CITY AND STATE                                                                                                                                     | 1. 15 1 A                                                                                                          | Se                                                 |
|                                                                                                                                                    | CC0 2 71070                                                                                                        | EY, his wife<br>ABLE CONSIDERATION                 |
| THE GRANTOR                                                                                                                                        | E458394                                                                                                            | and the second                                     |
|                                                                                                                                                    | O'MALLEY and VIRGINIA A. O'MALL<br>ND NO/100 DOLLARS AND OTHER VALU                                                | EY, his wife                                       |
| in hand paid, conveys and warrants to                                                                                                              |                                                                                                                    |                                                    |
| the following described real estate, site<br>Washington:                                                                                           |                                                                                                                    | . State of                                         |
| That portion of Lots                                                                                                                               | 3, 4 and 5, Block 3, Ingl<br>Olume 3 of Plats, page 169<br>1 as follows:                                           | ewood Addition, accordin<br>), in King County,     |
| Mesterly of the North<br>thence North 39°18'04<br>distance of 54.62 fee<br>chence North 32°20'54<br>thence North 15°06'41<br>thence South 81°22'13 | " West 65.18 feet;                                                                                                 | ny right of way,<br>ne of said Lot 3 a<br>ginning; |
| EXCEPT the Northeaste tract lying within sa                                                                                                        | rly 1.0 foot of that porti<br>id Lot 5,                                                                            | on of the above describ                            |
| TOGETHER WITH an undi<br>25, 26, 27, 23, 20, 3<br>said Plat of inglewood                                                                           | vided one-third interest i<br>0, 31, 32, 33, 34, 35, 36,<br>d,                                                     | n Lots 21, 22, 23, 23,<br>and 37 in Block 12 of    |
| EXCEPT that portion of<br>Easterly of the Issaq                                                                                                    | acific Railway Company rig<br>f said Lots 21, 22, 23, 24<br>uah-Redmond Revision Road<br>lie Easterly of said road | , 25 and 26, lying<br>No. 2, provided any          |
| AND ALSO EXCEPT that p<br>by deed recorded under                                                                                                   | portion conveyed to King Construction County Recording Num                                                         | punty for road purposes<br>mber 2668512; and       |
| ALSO TOGETHER WITH an described property:                                                                                                          | undivided one-third intere                                                                                         | est in the following                               |
| Lots 5 through 17, inc                                                                                                                             | lusive, Block 9, Plat of 1                                                                                         | nglewood;                                          |
| EXCEPT that portion ly according to plat reco County, Washington.                                                                                  | ing within the Northern Pa<br>rded in Voluma 3 of Plats,                                                           | cific Right of Way,<br>page 169, in King           |
| SUBJECT TO: All mineral and<br>srecorded under 4479194.                                                                                            | d timber rights as recorded unde                                                                                   | er 35868 and 52167; Agreement as                   |
| R.S. 31.00                                                                                                                                         |                                                                                                                    | and                                                |
|                                                                                                                                                    | 10                                                                                                                 | ru.                                                |
|                                                                                                                                                    | QUALITY .                                                                                                          |                                                    |
|                                                                                                                                                    | This Derver in Pros. Out of Frank                                                                                  |                                                    |
|                                                                                                                                                    | DOCUMENT.                                                                                                          |                                                    |
| 14                                                                                                                                                 | THL                                                                                                                |                                                    |

Documents provided by DateTree LLC via it's proprietary imaging and delivery system. Copyright 2003, All rights reserved.

Documents provided by DataTree LLC via it's proprietary imaging and delivery system. Copyright 2003, All rights reserved. 7802270573 19 78 Dated January 26 GHY A STATE C Edmund I Conveyance ≡ (Individual) Washington/ 12). -13X = Virginia Lie (Individual) 1 I. OF HELETT 231 0 1-ULPT. OF Ξ 0 1 P.B. 11631 SIECO STATE OF WASHINGTON STATE OF WASHINGTON 55. SS. COUNTY OF COUNTY OF King On this day personally appeared before me . Edmund L. O'Nalley and On this \_ day of . 19 \_\_\_\_, before me, the undersigned, a Notary Public in and Virginia A. O'Malley for the State of Washington, duly commissioned and sworn, to me known to be the individual described in and who personally appeared executed the within and foregoing instrument, and acknowledged that \_\_\_\_ they and\_ signed the same as their to me known to be the President free and voluntary act and deed, for the uses and purposes Secretary, respectively, of and \_ therein mentioned. the corporation that executed the foregoing instrument, and GIVEN under my hand and official seal this acknowledged the said instrument to be the free and volunit day of \_January 19 78 tary act and deed of said corporation, for the uses and purposes therein mentioned, and on oath stated that \_ \_ authorized to execute the said 4 All LULAN instrument and that the seal affixed is the corporate seal of Notary Public In and for the State of Washington, residing said corporation. Bellovue Witness my hand and official seal hereto affixed the day and year first above written. 4 Notary Public in and for the State of Washington, residing at TL-3 R2 3/76

1.0 5

| -            | Documents provided by DataTree LLC via it's proprietary imaging and delivery system. Copyright 2003. All rights reserved.                                                                                                                                                                                                                                                                                                                                                                                                                                                                                                                                                                                                                                                                                                                                                                                                                                                                                                                                                                                                                                                                                                                                                                                                                                                                                                                                                                                                                                                                                                                                                                                                                                                                                                                                                                                                                                                                                                                                                                                                      |   |
|--------------|--------------------------------------------------------------------------------------------------------------------------------------------------------------------------------------------------------------------------------------------------------------------------------------------------------------------------------------------------------------------------------------------------------------------------------------------------------------------------------------------------------------------------------------------------------------------------------------------------------------------------------------------------------------------------------------------------------------------------------------------------------------------------------------------------------------------------------------------------------------------------------------------------------------------------------------------------------------------------------------------------------------------------------------------------------------------------------------------------------------------------------------------------------------------------------------------------------------------------------------------------------------------------------------------------------------------------------------------------------------------------------------------------------------------------------------------------------------------------------------------------------------------------------------------------------------------------------------------------------------------------------------------------------------------------------------------------------------------------------------------------------------------------------------------------------------------------------------------------------------------------------------------------------------------------------------------------------------------------------------------------------------------------------------------------------------------------------------------------------------------------------|---|
| · · ·        |                                                                                                                                                                                                                                                                                                                                                                                                                                                                                                                                                                                                                                                                                                                                                                                                                                                                                                                                                                                                                                                                                                                                                                                                                                                                                                                                                                                                                                                                                                                                                                                                                                                                                                                                                                                                                                                                                                                                                                                                                                                                                                                                |   |
| 1            |                                                                                                                                                                                                                                                                                                                                                                                                                                                                                                                                                                                                                                                                                                                                                                                                                                                                                                                                                                                                                                                                                                                                                                                                                                                                                                                                                                                                                                                                                                                                                                                                                                                                                                                                                                                                                                                                                                                                                                                                                                                                                                                                |   |
| 11 A.        |                                                                                                                                                                                                                                                                                                                                                                                                                                                                                                                                                                                                                                                                                                                                                                                                                                                                                                                                                                                                                                                                                                                                                                                                                                                                                                                                                                                                                                                                                                                                                                                                                                                                                                                                                                                                                                                                                                                                                                                                                                                                                                                                |   |
|              | Filed for Record at Request of                                                                                                                                                                                                                                                                                                                                                                                                                                                                                                                                                                                                                                                                                                                                                                                                                                                                                                                                                                                                                                                                                                                                                                                                                                                                                                                                                                                                                                                                                                                                                                                                                                                                                                                                                                                                                                                                                                                                                                                                                                                                                                 |   |
|              |                                                                                                                                                                                                                                                                                                                                                                                                                                                                                                                                                                                                                                                                                                                                                                                                                                                                                                                                                                                                                                                                                                                                                                                                                                                                                                                                                                                                                                                                                                                                                                                                                                                                                                                                                                                                                                                                                                                                                                                                                                                                                                                                |   |
|              | When recorded return to                                                                                                                                                                                                                                                                                                                                                                                                                                                                                                                                                                                                                                                                                                                                                                                                                                                                                                                                                                                                                                                                                                                                                                                                                                                                                                                                                                                                                                                                                                                                                                                                                                                                                                                                                                                                                                                                                                                                                                                                                                                                                                        |   |
|              | THE PLANES WOULD                                                                                                                                                                                                                                                                                                                                                                                                                                                                                                                                                                                                                                                                                                                                                                                                                                                                                                                                                                                                                                                                                                                                                                                                                                                                                                                                                                                                                                                                                                                                                                                                                                                                                                                                                                                                                                                                                                                                                                                                                                                                                                               |   |
|              | ANDRESS LOS E. P.VE                                                                                                                                                                                                                                                                                                                                                                                                                                                                                                                                                                                                                                                                                                                                                                                                                                                                                                                                                                                                                                                                                                                                                                                                                                                                                                                                                                                                                                                                                                                                                                                                                                                                                                                                                                                                                                                                                                                                                                                                                                                                                                            |   |
|              |                                                                                                                                                                                                                                                                                                                                                                                                                                                                                                                                                                                                                                                                                                                                                                                                                                                                                                                                                                                                                                                                                                                                                                                                                                                                                                                                                                                                                                                                                                                                                                                                                                                                                                                                                                                                                                                                                                                                                                                                                                                                                                                                |   |
|              | CITY STATE ZIP Seculity WA GRIZZ                                                                                                                                                                                                                                                                                                                                                                                                                                                                                                                                                                                                                                                                                                                                                                                                                                                                                                                                                                                                                                                                                                                                                                                                                                                                                                                                                                                                                                                                                                                                                                                                                                                                                                                                                                                                                                                                                                                                                                                                                                                                                               |   |
| J            |                                                                                                                                                                                                                                                                                                                                                                                                                                                                                                                                                                                                                                                                                                                                                                                                                                                                                                                                                                                                                                                                                                                                                                                                                                                                                                                                                                                                                                                                                                                                                                                                                                                                                                                                                                                                                                                                                                                                                                                                                                                                                                                                |   |
|              | OUIT CLAIM DEED                                                                                                                                                                                                                                                                                                                                                                                                                                                                                                                                                                                                                                                                                                                                                                                                                                                                                                                                                                                                                                                                                                                                                                                                                                                                                                                                                                                                                                                                                                                                                                                                                                                                                                                                                                                                                                                                                                                                                                                                                                                                                                                |   |
| 00           |                                                                                                                                                                                                                                                                                                                                                                                                                                                                                                                                                                                                                                                                                                                                                                                                                                                                                                                                                                                                                                                                                                                                                                                                                                                                                                                                                                                                                                                                                                                                                                                                                                                                                                                                                                                                                                                                                                                                                                                                                                                                                                                                |   |
| 9307141708   | THE GRANTOR CEMULAR LIEY and UNCOMA A C'MILEY, husband twitt                                                                                                                                                                                                                                                                                                                                                                                                                                                                                                                                                                                                                                                                                                                                                                                                                                                                                                                                                                                                                                                                                                                                                                                                                                                                                                                                                                                                                                                                                                                                                                                                                                                                                                                                                                                                                                                                                                                                                                                                                                                                   |   |
| 4            | In and in consideration of correction to original warranty tread when lot was sold                                                                                                                                                                                                                                                                                                                                                                                                                                                                                                                                                                                                                                                                                                                                                                                                                                                                                                                                                                                                                                                                                                                                                                                                                                                                                                                                                                                                                                                                                                                                                                                                                                                                                                                                                                                                                                                                                                                                                                                                                                             |   |
|              | in 1978 Parcel was left off of legal in early welte, as his m<br>conveys and quili chains to Taut J. welte, also appearing it report as P. James Wolte, as his m                                                                                                                                                                                                                                                                                                                                                                                                                                                                                                                                                                                                                                                                                                                                                                                                                                                                                                                                                                                                                                                                                                                                                                                                                                                                                                                                                                                                                                                                                                                                                                                                                                                                                                                                                                                                                                                                                                                                                               |   |
| 1.0          | ronvoys and quit claims to Taul J. Witter, Risk of print of a reader of the state                                                                                                                                                                                                                                                                                                                                                                                                                                                                                                                                                                                                                                                                                                                                                                                                                                                                                                                                                                                                                                                                                                                                                                                                                                                                                                                                                                                                                                                                                                                                                                                                                                                                                                                                                                                                                                                                                                                                                                                                                                              |   |
| 6            | the following described real estate, situated in the Country of King                                                                                                                                                                                                                                                                                                                                                                                                                                                                                                                                                                                                                                                                                                                                                                                                                                                                                                                                                                                                                                                                                                                                                                                                                                                                                                                                                                                                                                                                                                                                                                                                                                                                                                                                                                                                                                                                                                                                                                                                                                                           |   |
|              | State of Washington together with all alter acquired fite of the grantoits) therem:                                                                                                                                                                                                                                                                                                                                                                                                                                                                                                                                                                                                                                                                                                                                                                                                                                                                                                                                                                                                                                                                                                                                                                                                                                                                                                                                                                                                                                                                                                                                                                                                                                                                                                                                                                                                                                                                                                                                                                                                                                            |   |
|              | 8                                                                                                                                                                                                                                                                                                                                                                                                                                                                                                                                                                                                                                                                                                                                                                                                                                                                                                                                                                                                                                                                                                                                                                                                                                                                                                                                                                                                                                                                                                                                                                                                                                                                                                                                                                                                                                                                                                                                                                                                                                                                                                                              |   |
| Y .          |                                                                                                                                                                                                                                                                                                                                                                                                                                                                                                                                                                                                                                                                                                                                                                                                                                                                                                                                                                                                                                                                                                                                                                                                                                                                                                                                                                                                                                                                                                                                                                                                                                                                                                                                                                                                                                                                                                                                                                                                                                                                                                                                |   |
|              | PARCEL B:                                                                                                                                                                                                                                                                                                                                                                                                                                                                                                                                                                                                                                                                                                                                                                                                                                                                                                                                                                                                                                                                                                                                                                                                                                                                                                                                                                                                                                                                                                                                                                                                                                                                                                                                                                                                                                                                                                                                                                                                                                                                                                                      |   |
|              | and the international state and the second state in the second state of the second sta |   |
| i la         | That portion of Lots 3 and 4, Block 3, Inglewood Addition, according<br>to the plat thereof recorded in Volume 3 of Plats, page 169, in King                                                                                                                                                                                                                                                                                                                                                                                                                                                                                                                                                                                                                                                                                                                                                                                                                                                                                                                                                                                                                                                                                                                                                                                                                                                                                                                                                                                                                                                                                                                                                                                                                                                                                                                                                                                                                                                                                                                                                                                   |   |
| ·            | County, Washington, lying westerly of the herein described line:                                                                                                                                                                                                                                                                                                                                                                                                                                                                                                                                                                                                                                                                                                                                                                                                                                                                                                                                                                                                                                                                                                                                                                                                                                                                                                                                                                                                                                                                                                                                                                                                                                                                                                                                                                                                                                                                                                                                                                                                                                                               |   |
| 2.4          |                                                                                                                                                                                                                                                                                                                                                                                                                                                                                                                                                                                                                                                                                                                                                                                                                                                                                                                                                                                                                                                                                                                                                                                                                                                                                                                                                                                                                                                                                                                                                                                                                                                                                                                                                                                                                                                                                                                                                                                                                                                                                                                                |   |
| 1 1 5        | Commencing at the southeast corner of that portion of said Lot 3                                                                                                                                                                                                                                                                                                                                                                                                                                                                                                                                                                                                                                                                                                                                                                                                                                                                                                                                                                                                                                                                                                                                                                                                                                                                                                                                                                                                                                                                                                                                                                                                                                                                                                                                                                                                                                                                                                                                                                                                                                                               |   |
| I IN         | Gin thence north 89°18'04" west along the south line of said Lot 3, a                                                                                                                                                                                                                                                                                                                                                                                                                                                                                                                                                                                                                                                                                                                                                                                                                                                                                                                                                                                                                                                                                                                                                                                                                                                                                                                                                                                                                                                                                                                                                                                                                                                                                                                                                                                                                                                                                                                                                                                                                                                          |   |
| 1 2          | AU distance of 54.62 feet to the TRUE POINT OF BEGINNING of the herein                                                                                                                                                                                                                                                                                                                                                                                                                                                                                                                                                                                                                                                                                                                                                                                                                                                                                                                                                                                                                                                                                                                                                                                                                                                                                                                                                                                                                                                                                                                                                                                                                                                                                                                                                                                                                                                                                                                                                                                                                                                         |   |
|              | described line;<br>thence north 19°22'57" west to the north line of Lot 4, Block 3, of                                                                                                                                                                                                                                                                                                                                                                                                                                                                                                                                                                                                                                                                                                                                                                                                                                                                                                                                                                                                                                                                                                                                                                                                                                                                                                                                                                                                                                                                                                                                                                                                                                                                                                                                                                                                                                                                                                                                                                                                                                         |   |
|              | said plat and the terminus of said described line.                                                                                                                                                                                                                                                                                                                                                                                                                                                                                                                                                                                                                                                                                                                                                                                                                                                                                                                                                                                                                                                                                                                                                                                                                                                                                                                                                                                                                                                                                                                                                                                                                                                                                                                                                                                                                                                                                                                                                                                                                                                                             | Č |
|              |                                                                                                                                                                                                                                                                                                                                                                                                                                                                                                                                                                                                                                                                                                                                                                                                                                                                                                                                                                                                                                                                                                                                                                                                                                                                                                                                                                                                                                                                                                                                                                                                                                                                                                                                                                                                                                                                                                                                                                                                                                                                                                                                |   |
|              |                                                                                                                                                                                                                                                                                                                                                                                                                                                                                                                                                                                                                                                                                                                                                                                                                                                                                                                                                                                                                                                                                                                                                                                                                                                                                                                                                                                                                                                                                                                                                                                                                                                                                                                                                                                                                                                                                                                                                                                                                                                                                                                                |   |
|              |                                                                                                                                                                                                                                                                                                                                                                                                                                                                                                                                                                                                                                                                                                                                                                                                                                                                                                                                                                                                                                                                                                                                                                                                                                                                                                                                                                                                                                                                                                                                                                                                                                                                                                                                                                                                                                                                                                                                                                                                                                                                                                                                |   |
|              |                                                                                                                                                                                                                                                                                                                                                                                                                                                                                                                                                                                                                                                                                                                                                                                                                                                                                                                                                                                                                                                                                                                                                                                                                                                                                                                                                                                                                                                                                                                                                                                                                                                                                                                                                                                                                                                                                                                                                                                                                                                                                                                                |   |
|              |                                                                                                                                                                                                                                                                                                                                                                                                                                                                                                                                                                                                                                                                                                                                                                                                                                                                                                                                                                                                                                                                                                                                                                                                                                                                                                                                                                                                                                                                                                                                                                                                                                                                                                                                                                                                                                                                                                                                                                                                                                                                                                                                |   |
|              | Davo Jule leg 1                                                                                                                                                                                                                                                                                                                                                                                                                                                                                                                                                                                                                                                                                                                                                                                                                                                                                                                                                                                                                                                                                                                                                                                                                                                                                                                                                                                                                                                                                                                                                                                                                                                                                                                                                                                                                                                                                                                                                                                                                                                                                                                |   |
|              | Concell Olane cee animous By presidents presidents                                                                                                                                                                                                                                                                                                                                                                                                                                                                                                                                                                                                                                                                                                                                                                                                                                                                                                                                                                                                                                                                                                                                                                                                                                                                                                                                                                                                                                                                                                                                                                                                                                                                                                                                                                                                                                                                                                                                                                                                                                                                             |   |
| 1            | TIT SIDENTI                                                                                                                                                                                                                                                                                                                                                                                                                                                                                                                                                                                                                                                                                                                                                                                                                                                                                                                                                                                                                                                                                                                                                                                                                                                                                                                                                                                                                                                                                                                                                                                                                                                                                                                                                                                                                                                                                                                                                                                                                                                                                                                    |   |
|              | · U U U U U II U U U U U U U U U U U U U U U U U U U U                                                                                                                                                                                                                                                                                                                                                                                                                                                                                                                                                                                                                                                                                                                                                                                                                                                                                                                                                                                                                                                                                                                                                                                                                                                                                                                                                                                                                                                                                                                                                                                                                                                                                                                                                                                                                                                                                                                                                                                                                                             |   |
| 1            | l'any contration of the second se                                                                                                                                                                                                                                                                                                                                                                                                                                                                                                                                                                                                                                                                                                                                                                                                                                                                      |   |
|              | STATE OF WASHINGTON                                                                                                                                                                                                                                                                                                                                                                                                                                                                                                                                                                                                                                                                                                                                                                                                                                                                                                                                                                                                                                                                                                                                                                                                                                                                                                                                                                                                                                                                                                                                                                                                                                                                                                                                                                                                                                                                                                                                                                                                                                                                                                            |   |
| 1            | COURTY OF } B. COURTY OF On this day of                                                                                                                                                                                                                                                                                                                                                                                                                                                                                                                                                                                                                                                                                                                                                                                                                                                                                                                                                                                                                                                                                                                                                                                                                                                                                                                                                                                                                                                                                                                                                                                                                                                                                                                                                                                                                                                                                                                                                                                                                                                                                        |   |
|              | 00 it is day personally apphared before no Edmund 19, before me, the undersigned, a Unitary Public in and for the                                                                                                                                                                                                                                                                                                                                                                                                                                                                                                                                                                                                                                                                                                                                                                                                                                                                                                                                                                                                                                                                                                                                                                                                                                                                                                                                                                                                                                                                                                                                                                                                                                                                                                                                                                                                                                                                                                                                                                                                              |   |
| 1            | L. O'malley. And Vilegining R. State of Washington, duly commissioned and even personally                                                                                                                                                                                                                                                                                                                                                                                                                                                                                                                                                                                                                                                                                                                                                                                                                                                                                                                                                                                                                                                                                                                                                                                                                                                                                                                                                                                                                                                                                                                                                                                                                                                                                                                                                                                                                                                                                                                                                                                                                                      |   |
|              | O'marley appeared                                                                                                                                                                                                                                                                                                                                                                                                                                                                                                                                                                                                                                                                                                                                                                                                                                                                                                                                                                                                                                                                                                                                                                                                                                                                                                                                                                                                                                                                                                                                                                                                                                                                                                                                                                                                                                                                                                                                                                                                                                                                                                              |   |
| · + ·        | within and foregoing instrument, and acknowledged that They and                                                                                                                                                                                                                                                                                                                                                                                                                                                                                                                                                                                                                                                                                                                                                                                                                                                                                                                                                                                                                                                                                                                                                                                                                                                                                                                                                                                                                                                                                                                                                                                                                                                                                                                                                                                                                                                                                                                                                                                                                                                                |   |
|              | to me known to be the President                                                                                                                                                                                                                                                                                                                                                                                                                                                                                                                                                                                                                                                                                                                                                                                                                                                                                                                                                                                                                                                                                                                                                                                                                                                                                                                                                                                                                                                                                                                                                                                                                                                                                                                                                                                                                                                                                                                                                                                                                                                                                                |   |
|              | erand line same as Wile M and Secretary, respectively, of                                                                                                                                                                                                                                                                                                                                                                                                                                                                                                                                                                                                                                                                                                                                                                                                                                                                                                                                                                                                                                                                                                                                                                                                                                                                                                                                                                                                                                                                                                                                                                                                                                                                                                                                                                                                                                                                                                                                                                                                                                                                      |   |
|              | mentrand" the corporation that executed the foregoing entraneert, and                                                                                                                                                                                                                                                                                                                                                                                                                                                                                                                                                                                                                                                                                                                                                                                                                                                                                                                                                                                                                                                                                                                                                                                                                                                                                                                                                                                                                                                                                                                                                                                                                                                                                                                                                                                                                                                                                                                                                                                                                                                          |   |
| 1            | acknowledged the said instrument to be the from and unitary act                                                                                                                                                                                                                                                                                                                                                                                                                                                                                                                                                                                                                                                                                                                                                                                                                                                                                                                                                                                                                                                                                                                                                                                                                                                                                                                                                                                                                                                                                                                                                                                                                                                                                                                                                                                                                                                                                                                                                                                                                                                                |   |
|              | GLED under my hand and official seal this and deed of said corporation, for the uses and response therein                                                                                                                                                                                                                                                                                                                                                                                                                                                                                                                                                                                                                                                                                                                                                                                                                                                                                                                                                                                                                                                                                                                                                                                                                                                                                                                                                                                                                                                                                                                                                                                                                                                                                                                                                                                                                                                                                                                                                                                                                      |   |
|              | authorized to execute the said extrument                                                                                                                                                                                                                                                                                                                                                                                                                                                                                                                                                                                                                                                                                                                                                                                                                                                                                                                                                                                                                                                                                                                                                                                                                                                                                                                                                                                                                                                                                                                                                                                                                                                                                                                                                                                                                                                                                                                                                                                                                                                                                       |   |
| 1 1 1        | and that the seal allowed is the corporate seal of and comporation                                                                                                                                                                                                                                                                                                                                                                                                                                                                                                                                                                                                                                                                                                                                                                                                                                                                                                                                                                                                                                                                                                                                                                                                                                                                                                                                                                                                                                                                                                                                                                                                                                                                                                                                                                                                                                                                                                                                                                                                                                                             |   |
|              | Notice Public A and for the State of Public And and and official seat hereto athred the Pay and year first                                                                                                                                                                                                                                                                                                                                                                                                                                                                                                                                                                                                                                                                                                                                                                                                                                                                                                                                                                                                                                                                                                                                                                                                                                                                                                                                                                                                                                                                                                                                                                                                                                                                                                                                                                                                                                                                                                                                                                                                                     |   |
|              | APELA UBIT. above manten                                                                                                                                                                                                                                                                                                                                                                                                                                                                                                                                                                                                                                                                                                                                                                                                                                                                                                                                                                                                                                                                                                                                                                                                                                                                                                                                                                                                                                                                                                                                                                                                                                                                                                                                                                                                                                                                                                                                                                                                                                                                                                       |   |
|              | The Provide State Public in and lot the State of Washington insuding at                                                                                                                                                                                                                                                                                                                                                                                                                                                                                                                                                                                                                                                                                                                                                                                                                                                                                                                                                                                                                                                                                                                                                                                                                                                                                                                                                                                                                                                                                                                                                                                                                                                                                                                                                                                                                                                                                                                                                                                                                                                        |   |
|              | Nor WACUING -                                                                                                                                                                                                                                                                                                                                                                                                                                                                                                                                                                                                                                                                                                                                                                                                                                                                                                                                                                                                                                                                                                                                                                                                                                                                                                                                                                                                                                                                                                                                                                                                                                                                                                                                                                                                                                                                                                                                                                                                                                                                                                                  |   |
|              | "In the second sec                                                                                                                                                                                                                                             |   |
| Description  | : King, WA Document - Year. Month. Day. DocID 1993. 714.1708 Page: 1 of 10                                                                                                                                                                                                                                                                                                                                                                                                                                                                                                                                                                                                                                                                                                                                                                                                                                                                                                                                                                                                                                                                                                                                                                                                                                                                                                                                                                                                                                                                                                                                                                                                                                                                                                                                                                                                                                                                                                                                                                                                                                                     |   |
| Order: 4 Con |                                                                                                                                                                                                                                                                                                                                                                                                                                                                                                                                                                                                                                                                                                                                                                                                                                                                                                                                                                                                                                                                                                                                                                                                                                                                                                                                                                                                                                                                                                                                                                                                                                                                                                                                                                                                                                                                                                                                                                                                                                                                                                                                |   |

20131204000962.001

AFTER RECORDING MAIL TO: Ty and Cheryl Hill 1119 E Lake Sammamish Parkway NE Sammamish, WA 98074





PAGE-001 OF 001

Filed for Record at Request of: WFG National Title Company Escrow Number: 613540 WFG NAT'L TITLE order no. 61 3540

#### Statutory Warranty Deed

Grantor(s): Jennifer Patrish Hahn, who acquired title as Jennifer Simperman, a single woman Grantee(s): Ty E. Hill and Cheryl D. Hill, husband and wife Abbreviated Legal: PTN LOTS 5-9, BLK 3, INGLEWOOD ADDITION Additional legal(s) on page: Assessor's Tax Parcel Number(s): 3575300077

THE GRANTOR Jennifer Patrish Hahn, who acquired title as Jennifer Simperman, a single woman for and in consideration of TEN DOLLARS AND OTHER GOOD AND VALUABLE CONSIDERATION in hand paid, conveys and warrants to Ty E. Hill and Cheryl D. Hill, husband and wife the following described real estate, situated in the County of King, State of Washington:

Legal description attached hereto and incorporated herein made reference as exhibit "A"

GRANTOR ACKNOWLEDGES THAT TITLE TO THE PROPERTY IS MARKETABLE AT THE TIME OF THIS CONVEYANCE. THE FOLLOWING SHALL NOT CAUSE THE TITLE TO BE UNMARKETABLE: RIGHTS, RESERVATIONS, COVENANTS, CONDITIONS, AND RESTRICTIONS, PRESENTLY OF RECORD AND GENERAL TO THE AREA; EASEMENTS AND ENCROACHMENTS, NOT MATERIALLY AFFECTING THE VALUE OF OR UNDULY INTERFERING WITH GRANTEE'S REASONABLE USE OF THE PROPERTY; AND RESERVED OIL AND/OR MINING RIGHTS.

Document Date: 11/25/2013

nifer Patrish Hahn

STATE OF WASHINGTON County of King

SS:

I certify that I know or have satisfactory evidence that Jennifer Patrish Hahr is due to the person(s) who appeared before me, and said person(s) acknowledged that he showher signed this instrument and acknowledged it to be the person of the uses and purposes mentioned in the instrument.

Dated this 24 Mday of November 2013

JESSICA A. BARNETT STATE OF WASHINGTON NOTARY PUBLIC MY COMMISSION EXPIRES 11-19-14

JESSY UA A. BARNETT Notary Public in and for the State of WASHINGTON

Notary Public in and for the State of WASHINGTON Residing at BELLEN WE My appointment expires: 11-19 , 114

#### EXHIBIT "A"

LOTS 5, 6, 7 AND 8, BLOCK 3, INGLEWOOD ADDITION, ACCORDING TO THE PLAT THEREOF RECORDED IN VOLUME 3 OF PLATS, PAGE(S) 169, RECORDS OF KING COUNTY, WASHINGTON; EXCEPT THAT PORTION CONVEYED TO KING COUNTY BY QUIT CLAIM DEED RECORDED SEPTEMBER 18, 1998 UNDER RECORDING NUMBER 9809181252 EXCEPT THE NORTHERN PACIFIC RAILWAY COMPANY RIGHT-OF-WAY; AND EXCEPT THE EAST 1 FOOT OF SAID LOTS 5 AND 6; AND EXCEPT THAT PORTION OF SAID LOTS LYING WITHIN THE FOLLOWING DESCRIBED PROPERTY:

BEGINNING AT THE SOUTHEAST CORNER OF THAT PORTION OF LOT 3, BLOCK 3, OF SAID PLAT, LYING WESTERLY OF THE NORTHERN PACIFIC RAILWAY COMPANY RIGHT-OF-WAY; THENCE NORTH 89°18'04" WEST ALONG THE SOUTH LINE OF SAID LOT 3 A DISTANCE OF 54.62 FEET TO THE TRUE POINT OF BEGINNING; THENCE NORTH 82°20'54" EAST 53.00 FEET; THENCE NORTH 15°06'41" WEST 65.18 FEET; THENCE SOUTH 81°22'13" WEST 57.76 FEET; THENCE SOUTH 19°22'57" EAST 64.99 FEET TO THE TRUE POINT OF BEGINNING;

TOGETHER WITH THAT PORTION OF LOT 9, BLOCK 3, OF SAID PLAT, DESCRIBED AS FOLLOWS:

BEGINNING AT THE SOUTHEAST CORNER OF SAID LOT 9 THEREOF AND ACCORDING TO THE PLAT OF SURVEY RECORDED UNDER RECORDING NO. 7404080512, IN KING COUNTY, WASHINGTON; THENCE NORTH 89°18'15" WEST ALONG THE SOUTH LINE THEREOF FOR A DISTANCE OF 66.70 FEET;

THENCE NORTHEASTERLY TO A POINT ON THE EAST LINE OF SAID LOT 9, SAID POINT BEARING NORTH 15°06'41" WEST, A DISTANCE OF 10.00 FEET FROM SAID SOUTHEAST CORNER; THENCE SOUTH 15°06'41" EAST A DISTANCE OF 10.00 FEET TO THE POINT OF BEGINNING;

ALSO TOGETHER WITH AN UNDIVIDED 1/3 INTEREST IN THE FOLLOWING LOTS 21 THROUGH 37, INCLUSIVE, BLOCK 12, OF SAID PLAT OF INGLEWOOD;

EXCEPT THE NORTHERN PACIFIC RAILWAY COMPANY RIGHT OF WAY;

AND EXCEPT THAT PORTION OF SAID LOTS 21 THROUGH 26, INCLUSIVE, LYING EASTERLY OF THE ISSAQUAH-REDMOND REVISION ROAD NO. 2, PROVIDED ANY PORTION OF THESE LOTS LIES EASTERLY OF SAID ROAD;

AND EXCEPT THAT PORTION CONVEYED TO KING COUNTY FOR ROAD PURPOSES BY DEED RECORDED UNDER RECORDING NO. 2668512;

TOGETHER WITH AN UNDIVIDED 1/3 INTEREST IN THE FOLLOWING PROPERTY:

LOTS 5 THROUGH 17, INCLUSIVE, BLOCK 9, PLAT OF INGLEWOOD; EXCEPT THAT PORTION LYING WITHIN THE NORTHERN PACIFIC RIGHT OF WAY, ACCORDING TO THE PLAT THEREOF RECORDED IN VOLUME 3 OF PLATS, PAGE(S) 169, RECORDS OF KING COUNTY, WASHINGTON;

SITUATE IN THE CITY OF SAMMAMISH, COUNTY OF KING, STATE OF WASHINGTON.

AFTER RECORDING RETURN TO: Richard and Nancy Delie 4122 204<sup>th</sup> Avenue NE Sammamish, WA 98074

14



# INSURED BY FIDELITY NATIONAL TITLE

6111216333174

Reference Number of Related Document: Grantor(s): Richard A. Delie and Nancy S. Delie, Trustees of the Delie Living Trust under Agreement dated March 29, 2002 Grantee(s): LakeSamm Enterprises, L.L.C.

Abbreviated Legal Description: Por. Lots 9 – 12/Plat of Inglewood TGW Shorelands Adjoining.

Additional Legal Description is on Exhibit A of Document

Assessor's Property Tax Parcel or Account No.: 357530-0092

## QUIT CLAIM DEED

THE GRANTOR, RICHARD A. DELIE and NANCY S. DELIE, Trustees of the Delie Living Trust under Agreement dated March 29, 2002, which assumed title as LakeSamm Enterprises, L.L.C., a Washington corporation, for no consideration but but to transfer Grantor's interest in real property to a limited liability company in which Grantor holds an ownership interest in the same proportion as their ownership interest in such real property (WAC 458-61A-211(2)(a)), conveys and quit claims to LAKESAMM ENTERPRISES, L.L.C., a Washington limited liability company, as Grantee, the following described real estate, situated in the County of King, State of Washington, including any after-acquired title or interest:

#### [See Attached Exhibit A]

Dated this 10th day of February, 2016.

GRANTOR:

Richard A. Delie, Trustees of the Delie Living Trust under Agreement dated March 29, 2002

Nancy 8. Delie, Trustees of the Delie Living Trust under Agreement dated March 29, 2002



PAGE-001 OF 001

1

STATE OF WASHINGTON

COUNTY OF KING

3

I certify that I know or have satisfactory evidence that Richard A. Delie and Nancy S. Delie are the persons who appeared before me, and said persons acknowledged that they signed this instrument, on oath stated that they were authorized to execute the instrument and acknowledged it as Trustees of the Delie Living Trust under agreement dated March 29, 2002, to be the free and voluntary act of such party for the uses and purposes mentioned in the instrument.

Dated this 1. Hay of February , 2016. STUART W. CARSON STUART W. CARSON (print or type name) NOTARY PUBLIC in and for the State of Washington, NOTARY PUBLIC residing at Sammoon Th, Wg STATE OF WASHINGTON My Commission expires: 3/29/18 COMMISSION EXPIRES MARCH 29, 2018

) ) ss. .

LINE. OF THE NORTH HALF OF TRACT 12, BLOCK 3, INGLEWOOD, ACCORDING TO PLAT RECORDED IN VOLUME 3 OF PLATS, ON PAGE 169, AND ACCORDING TO PLAT OF SURVEY RECORDED UNDER AUDITOR'S RECEIVING NO. 7404000512, ALL RECORDS OF KING COUNTY, WASHINGTON: EXCEPT THAT PORTION THEREOF LYING WITHIN THE BURLINGTON-NORTHERN RAILWAY RIGHT-OF-WAY; TOGETHER WITH SECOND-CLASS SHORELANDS ADJOINING; AND; LOT 11 AND THE SOUTH HALF OF LOT 12, BLOCK 3, INGLEWOOD, ACCORDING TO PLAT RECORDED IN VOLUME 3 OF PLATS, PAGE 169, KING COUNTY, WASHINGTON; EXCEPT THAT PORTION THEREOF LYING WITHIN THE NORTHERN PACIFIC RAILWAY RIGHT-OF-WAY; TOGETHER WITH ALL SECOND-CLASS SHORELANDS ADJOINING; AND LOTS 9 AND 10, BLOCK 3, INGLEWOOD ADDITION, VOLUME 3 OF PLATS, PAGE 169, RECORDS OF KING COUNTY; EXCEPT THAT PORTION THEREOF LYING WITHIN THE BURLINGTON-NORTHERN RAILWAY RIGHT-OF-WAY: TOGETHER WITH SECOND CLASS SHORELANDS ADJOINING: EXCEPT THAT PORTION OF LOT 9. BLOCK 3. OF SAID PLAT. DESCRIBED AS FOLLOWS: BEGINNING AT THE SOUTHEAST CORNER OF SAID LOT 9 THEREOF AND ACCORDING TO THE PLAT OF SURVEY RECORDED UNDER RECORDING NO. 7404000512, IN KING COUNTY, WASHINGTON; THENCE NORTH 89°18'15" WEST ALONG THE SOUTH LINE THEREOF FOR A DISTANCE OF 66.70 FEET; THENCE NORTHEASTERLY TO A POINT ON THE EAST LINE OF SAID LOT 9, SAID POINT BEARING NORTH 15º06'41" WEST, A DISTANCE OF 10.00 FEET FROM THE SAID SOUTHEAST CORNER; THENCE SOUTH 15º06'41" EAST, A DISTANCE OF 10.00 FEET TO THE POINT OF BEGINNING; SITUATE IN THE CITY OF SAMMAMISH, COUNTY OF KING, STATE OF WASHINGTON.

A-1

Description: King, WA Document - Year. Month. Day. DocID 2016.226.556 Page: 3 of 3 Order: 1 Comment:

6680/VCRI/CLMS SEE ATTANDIS DEHOATTA EES 0720 025252 327530 0260 327530 0365 0970 085158 357530 059785 VERIOVED BY KING COUNTY 1650 085258 TAX PARCELS: " "¥" THE COMPLETE LEGAL DESCRIPTION IS LOCATED ON PAGE 2 AS EXHIBIT HEFEIN. THIS REFERENCE MADE & PART HEREOF AS IF FULLY INCORPORATED SUBJECT TO . EXCEPTIONS SET FORTH ON ATTACHED EXHIBIT "B" AND BY . DUA T2 PARCEL B: A PORTION OF LOTS 11-167, BLOCK 6, VOL 3 PG 169 TGW PTN VAC . TAA TE DAV. PARCEL D. A PORTION OF LOTS 1-10 & 17-27, BLOCK6, VOL 3 PG 169 TGW PIN '69T DA E TOA '6 PARCEL C: A PORTION OF VACATED ILLINOIS AVE ADJOINING BLOCKS 6, 7 AND PARCEL B: A PORTION OF LOTS 36-40, BLOCK 7, VOL 3 PG 169; DYNCEL A: A PORTION OF LOTS 1-4 & 18-58, BLOCK 9, VOL & PG 169, THE ABBREVIATED LEGAL DESCRIPTION IS AS FOLLOWS. Tax Account Number(s) the following described real estate situated in the County of KING notguidasW to state KING COUNTY, A POLITICAL SUBDIVISION OF THE STATE OF WASHINGTON in hand paid, conveys and warrants to CHICAGO TITLE INS CO 9 56011 TEN DOLLARS AND OTHER GOOD AND VALUABLE CONSIDERATION for and in consideration of PERSON AND CLAUDIA BARK, A SINGLE PERSON 10HM FEMLS SCHAFTER' & SINGLE PERSON, DIANE BARK, A SINGLE PERSON, DAVID BARK, A SINGLE 10HN F SCHALLER, AS SUCCESSOR TRUSTER OF THE JENSEN FAMILY TRUST, DATED JUNE 8, 1971, AND THE GRANTOR AUGUST 16, 2002 Dated STATUTORY WARRANTY DEED 056295 CHICAGO TITLE INSURANCE COMPANY 28/1E 2022:000 00 19X 210:413:00 08/08/2005 11:52 PAGE 001 OF 003 E1908409 SEATTLE, WASHINGTON 98104 301 SOUTH JACKSON STREET #600 KING COUNTY OPEN SPACE WHEN RECORDED RETURN TO 203060008833

ສະຫະລະບຸດສະຫຼຸດ ແລະ ແລະ ເປັນ ເປັນສະບາດ ເປັນສະບາດ ເປັນ

and provided by Data and an

GRANTOR .

David Bark Diane Bark DIANE BARK

2003. All rights geamyer

CLAUDIA BARK

JOHN LENTZ SCHALLER

JENSEN FAMILY TRUST

JOHN L. SCHALLER, TRUSTEE

2002 090 5000899

Description: King, WA Document - Year. Month. Day. DocID 2002.906.899 Page: 2 of 11 Order · 4 Comment ·

GRANTOR :

-

DAVID BARK

DIANE BARK Me CLAUDIA HARK

JOHN LENTZ SCHALLER

JENSEN FAMILY TRUST

JOHN L. SCHALLER, TRUSTEE

GRANTOR :

DAVID BARK

DIANE BARK

CLAUDIA BARK

by Achaller JOHN LENTZ SCHALLER

JENSEN FAMILY TRUST

John L. SCHALLER, TRUSTEE Tries Tet

2602 090 6000899

STATE OF WASHINGTON New da COUNTY OF CLORE 55 I CERTIFY THAT I KNOW OR HAVE SATISFACTORY EVIDENCE THAT JOHN L. SCHALLER IS THE PERSON WHO APPEARED BEFORE ME, AND SAID PERSON ACKNOWLEDGED THAT HE SIGNED THIS INSTRUMENT, ON OATH STATED THAT HE WAS AUTHORIZED TO EXECUTE THE INSTRUMENT AND ACKNOWLEDGED IT AS TRUSTEE OF THE JENSEN FAMILY TRUST DATED JUNE 8, 1977 TO BE THE FREE AND VOLUNTARY ACT OF SUCH PARTY FOR THE USES AND PURPOSES MENTIONED IN THE INSTRUMENT. DATED: Ouroust 30 2002 NOTARY SIGNATURE PRINTED NAME. DREBARA BENNETT E NOTARY PUBLIC IN AND FOR THE STATE OF MACHINETON NEVAPA RESIDING AT 550 Our &. S.C. N. . MY APPOINTMENT EXPIRES Monoh 15 2005 BARBARA E BENNETT Notary Public, State of Novada Appointment No 97-07051-1 nevada My Appl. Ex. nes Mar 15, 2005 STATE OF WASHINGTON SS COUNTY OF Clark ON THIS 3010 DAY OF Querest, 2002 BEFORE ME, THE UNDERSIGNED, A NOTARY PUBLIC IN AND FOR THE STATE OF WASHINGTON, DULY ON THIS 30th ME, THE COMMISSIONED AND SWORN, PERSONALLY APPEARED JOHN LENTZ SCHALLER KNOWN TO ME TO BE THE INDIVIDUAL (S) DESCRIBED IN AND WHO EXECUTED THE WITHIN INSTRUMENT AND ACKNOWLEDGED THAT HE SIGNED AND SEALED THE SAME AS HIS FREE AND VOLUNTARY ACT AND DEED, FOR THE USES AND PURPOSES HEREIN MENTIONED 3 Constraits NOTARY SIGNATURE BENNETT PRINTED NAME: BAPBAPAE NOTARY PUBLIC IN AND FOR THE STATE OF RESIDING AT 530 CUL D. S. C. WASHINGTON NUVEdo MY COMMISSION EXPIRES ON March 15 2000 BARBARA E BENNTT Notary Public, State of Neverla Appointment No C. O'dui-1 . "3'1 My Appt. For- .a I STATE OF WASHINGTON SS . MARSON SILL HIL COUNTY OF ON THIS DAY OF , 20 BEFORE ME, THE UNDERSIGNED, A NOTARY PUBLIC IN AND FOR THE STATE OF WASHINGTON, DULY COMMISSIONED AND SWORN, PERSONALLY APPEARED DIANE BARK KNOWN TO ME TO BE THE INDIVIDUAL(S) DESCRIBED IN AND WHO EXECUTED THE WITHIN INSTRUMENT AND ACKNOWLEDGED THAT SHE SIGNED AND SEALED THE SAME AS HER FREE AND VOLUNTARY ACT AND DEED, FOR THE USES AND PURPOSES HEREIN MENTIONED. NOTARY SIGNATURE PRINTED NAME. NOTARY PUBLIC IN AND FOR THE STATE OF WASHINGTON RESIDING AT MY COMMISSION EXPIRES ON

999

6006

000

2662

NOTARY/RDA/092100

STATE OF WASHINGTON SS COUNTY OF ON THIS DAY OF , 20\_ BEFORE ME, THE UNDERSIGNED, A NOTARY PUBLIC IN AND FOR THE STATE OF WASHINGTON, DULY COMMISSIONED AND SWORN, PERSONALLY APPEARED DAVID BARK KNOWN TO ME TO BE THE INDIVIDUAL(S) DESCRIBED IN AND WHO EXECUTED THE WITHIN INSTRUMENT AND ACKNOWLEDGED THAT HE SIGNED AND SEALED THE SAME AS HIS FREE AND VOLUNTARY ACT AND DEED, FOR THE USES AND PURPOSES HEREIN MENTIONED. NOTARY SIGNATURE PRINTED NAME: NOTARY PUBLIC IN AND FOR THE STATE OF WASHINGTON RESIDING AT MY COMMISSION EXPIRES ON STATE OF WACHINGTON SS COUNTY OF \_ Lane ON THIS 28th DAY OF august , 2002 BEFORE ME, THE UNDERSIGNED, A NOTARY PUBLIC IN AND FOR THE STATE OF WASHINGTON, DULY COMMISSIONED AND SWORN, PERSONALLY APPEARED CLAUDIA BARK KNOWN TO ME TO BE THE INDIVIDUAL(S) DESCRIBED IN AND WHO EXECUTED THE WITHIN INSTRUMENT AND ACKNOWLEDGED THAT SHE SIGNED AND SEALED THE SAME AS HER FREE AND VOLUNTARY ACT AND DEED, FOR THE USES AND PURPOSES HEREIN MENTIONED. Dennette L. Schmidt NOTARY SIGNATURE PRINTED NAME: Dennette L. Schmidt & Oregon NOTARY PUBLIC IN AND FOR THE STATE OF #ASHINGTON Oregon RESIDING AT <u>Eugene</u> OR MY COMMISSION EXFIRES ON <u>May 16, 20</u>05 CITICINI. CETTER-0 1011 MY COSE MINON EXPERIES MAY 18, 2005 OFFICIAL SEAL DENNETTE L SCHMIDT NOTARY PUBLIC-OREGON COMMISSION NO. 345025 MY COMMISSION EXPIRES MAY 18, 2005 \$ 41 xpagec/rlm/4-9-97

2002 090 6000899

Description: King, WA Document - Year. Month. Day. DocID 2002.906.899 Page: 6 of 11 Order: 4 Comment:

COUNTY OF STATE OF WASHINGTON 88 I CERTIFY THAT I KNOW OR HAVE SATISFACTORY EVIDENCE THAT JOHN L. SCHALLER IS THE PERSON WHO APPEARED BEFORE ME, AND SAID PERSON ACKNOWLEDGED THAT HE SIGNED THIS INSTRUMENT, ON OATH STATED THAT HE WAS AUTHORIZED TO EXECUTE THE INSTRUMENT AND ACKNOWLEDGED IT AS TRUSTEE OF THE JENSEN FAMILY TRUST DATED JUNE 8, 1977 TO BE THE FREE AND VOLUNTARY ACT OF SUCH PARTY FOR THE USES AND PURPOSES MENTIONED IN THE INSTRUMENT. DATED . NOTARY SIGNATURE PRINTED NAME . NOTARY PUBLIC IN AND FOR THE STATE OF WASHINGTON RESIDING AT MY APPOINTMENT EXPIRES STATE OF WASHINGTON SS COUNTY OF DAY OF ON THIS , 20\_\_\_ BEFORE ME, THE UNDERSIGNED, A NOTARY PUBLIC IN AND FOR THE STATE OF WASHINGTON, DULY COMMISSIONED AND SWORN, PERSONALLY APPEARED JOHN LENTZ ACHALLER KNOWN TO ME TO BE THE INDIVIDUAL(S) DESCRIBED IN AND WHO EXECUTED THE WITHIN INSTRUMENT AND ACKNOWLEDGED THAT HE SIGNED AND SEALED THE SAME AS HIS FREE AND VOLUNTARY ACT AND DEED, FOR THE USES AND PURPOSES HEREIN MENTIONED. NOTARY SIGNATURE PRINTED NAME: NOTARY PUBLIC IN AND FOR THE STATE OF WASHINGTON RESIDING AT MY COMMISSION EXPIRES ON STATE OF WASHINGTON SS COUNTY OF King DAY OF August ON THIS 27+4 , 2002 BEFORE ME, THE UNDERSIGNED, A NOTARY PUBLIC IN AND FOR THE STATE OF WASHINGTON, DULY COMMISSIONED AND SWORN, PERSONALLY APPEARED DIANE BARK KNOWN TO ME TO BE THE INDIVIDUAL(S) DESCRIBED IN AND WHO EXECUTED THE WITHIN INSTRUMENT AND ACKNOWLEDGED THAT SHE SIGNED AND SEALED THE SAME AS HER FREE AND VOLUNTARY ACT AND DEED, FOR THE USES AND PURPOSES HEREIN MENTIONED. SOLUNIE KLON Skloth Kan COMMISSION . NOTARY SIGNATURE PRINTED NAME: Bornle Kloetsch NOTARY PUBLIC IN AND FOR THE STATE OF WASHINGTON RESIDING AT Bothel Ê of the state of th WASHINGTON 23.05 MY COMMISSION EXPIRES ON 1

ocuments provided by Unliamee LLC via it's proprietary imaging and derivery system. Copyright 2003, An lights reserved.

2002 090 6000899

NOTARY/RDA/092100

STATE OF WASHINGTON SS COUNTY OF 12: MA ON THIS 27th DAY OF A CHOSt , 2002 BEFORE ME, THE UNDERSIGNED, A NOTARY PUBLIC IN AND FOR THE STATE OF WASHINGTON, DULY , 200Z BEFORE ME, THE COMMISSIONED AND SWORN, PERSONALLY APPEARED DAVID BARK KNOWN TO ME TO BE THE INDIVIDUAL(S) DESCRIBED IN AND WHO EXECUTED THE WITHIN INSTRUMENT AND ACKNOWLEDGED THAT HE SIGNED AND SEALED THE SAME AS HIS FREE AND VOLUNTARY ACT AND DEED, FOR THE USES AND PURPOSES HEREIN MENTIONED ON WISSION C OF HOLD Band Block DN 11 A BL NOTARY SIGNATURE PRINTED NAME: BONNIC 12 locts of NOTARY PUBLIC IN AND FOR THE STATE OF WASHINGTON RESIDING AT BOTHCH 0 WASHING MY COMMISSION EXPIRES ON 23 .05 STATE OF WASHINGTON SS (1) 600088 COUNTY OF ON THIS DAY OF , 20 BEFORE ME, THE UNDERSIGNED, A NOTARY PUBLIC IN AND FOR THE STATE OF WASHINGTON, DULY COMMISSIONED AND SWORN, PERSONALLY APPEARED CLAUDIA BARK KNOWN TO ME TO BE THE INDIVIDUAL (S) DESCRIBED IN AND WHO EXECUTED THE WITHIN INSTRUMENT AND ACKNOWLEDGED THAT SHE SIGNED AND SEALED THE SAME AS HER FREE AND VOLUNTARY ACT AND DEED, FOR THE USES AND PURPOSES HEREIN MENTIONED. NOTARY SIGNATURE PRINTED NAME. NOTARY PUBLIC IN AND FOR THE STATE OF WASHINGTON RESIDING AT MY COMMISSION EXPIRES ON xpagec/rlm/4-9-97

Documents provided by DataTree LLC via it's proprietary imaging and delivery system. Copyright 2003, All rights reserved.

#### CHICAGO TITLE INSURANCE COMPANY

Documents provided by Data Free LLG via #s proprietary imaging and delivery system. Copyright 2003, All rights reserved

EXHIBIT A

Escrow No. 567950

, and 1s described

#### LEGAL DESCRIPTION

The land referred to is situated in the State of Washington, County of KING as follows

PARCEL A.

LOTS 1 THROUGH 4, INCLUSIVE, AND LOTS 18 THROUGH 58, INCLUSIVE, ALL IN BLOCK 9, INGLEWOOD, ACCORDING TO THE PLAT THEREOF, RECORDED IN VOLUME 3 OF PLATS, PAGE 169, IN KING COUNTY, WASHINGTON; EXCEPT THAT PORTION THEREOF LYING WESTERLY OF THE EASTERLY MARGIN OF THE

NORTHERN PACIFIC RAILROAD COMPANY RIGHT OF WAY, AS CONVEYED BY DEED RECORDED UNDER RECORDING NUMBER 305111.

#### PARCEL B.

THAT PORTION OF LOTS 36 THROUGH 40, BLOCK 7, INGLEWOOD ADDITION, ACCORDING TO THE PLAT THEREOF, RECORDED IN VOLUME 3 OF PLATS, PAGE 169, IN KING COUNTY, WASHINGTON, LYING WESTERLY OF THE WESTERLY MARGIN OF EAST LAKE SAMMAMISH PARKWAY N.E. (ISSAQUAH-REDMOND ROAD REV. NO. 2), EXCEPT THAT FORTION LYING WESTERLY OF THE EASTERLY MARGIN OF THE NORTHERN PACIFIC RAILROAD COMPANY RIGHT OF WAY, AS CONVEYED BY DEED RECORDED UNDER RECORDING NUMBER 305111.

#### PARCEL C:

888

6008

099

2682

ALL THAT PORTION OF ILLINOIS AVENUE (ALSO KNOWN AS 202ND AVENUE N.E ) AS SHOWN ON AND DEDICATED TO THE PUBLIC IN INGLEWOOD, ACCORDING TO THE PLAT THEREOF, RECORDED IN VOLUME 3 OF PLATS, PAGE 169, IN KING COUNTY, WASHINGTON, LYING SOUTHWESTERLY OF A LINE LOCATED 30 FEET (MEASURED PERPENDICULAR TO) SOUTHWESTERLY OF AND PARALLEL WITH THE CENTERLINE OF EAST LAKE SAMMAMISH PARKWAY N E., AS VACATED IN KING COUNTY SUPERIOR COURT CAUSE NUMBER 91-2-20802-6.

#### PARCEL D:

THAT PORTION OF LOTS 1 THROUGH 10 AND 17 THROUGH 27, BLOCK 6, INGLEWOOD, ACCORDING TO THE PLAT THEREOF, RECORDED IN VOLUME 3 OF PLATS, PAGE 169, IN KING COUNTY, WASHINGTON, LYING WESTERLY OF THE WESTERLY MARGIN OF EAST LAKE SAMMAMISH PARKWAY N.E (ISSAQUAH-REDMOND ROAD REV. NO. 2); EXCEPT THAT PORTION LYING WESTERLY OF THE EASTERLY MARGIN OF THE NORTHERN PACIFIC RAILROAD COMPANY RIGHT OF WAY, AS CONVEYED BY DEED RECORDED UNDER RECORDING NUMBER 30511, AND EXCEPT THOSE PORTIONS CONVEYED TO KING COUNTY FOR ROAD PURPOSES BY DEEDS RECORDED UNDER RECORDING NUMBERS 625790, 983353, 983354 & 983355; AND EXCEPT THAT PORTION CONDEMNED FOR ROAD IN KING COUNTY SUPERIOR COURT CAUSE NUMBER 106364, AND EXCEPT THOSE PORTIONS RESERVED FOR ROAD BY KING COUNTY IN DEEDS RECORDED UNDER RECORDING NUMBERS 860989 & 2957937;

TOGETHER WITH THOSE PORTIONS OF VACATED ASH STREET (N.E. 16TH STREET) AND DEPOT STREET ADJOINING, VACATED BY KING COUNTY SUPERIOR COURT CAUSE NUMBER 94-2-14451-1, AS WOULD ATTACH BY OPERATION OF LAW.

#### PARCEL E:

THAT PORTION OF LOTS 11 THROUGH 16, BLOCK 6, INGLEWOOD, ACCORDING TO THE PLAT THEREOF, RECORDED IN VOLUME 3 OF PLATS, PAGE 169, IN KING COUNTY, WASHINGTON, LYING WESTERLY OF THE WESTERLY MARGIN OF EAST LAKE SAMMAMISH PARKWAY N.E. (ISSAQUAH-REDMOND ROAD REV. NO. 2); EXCEPT THOSE PORTIONS CONVEYED TO KING COUNTY FOR ROAD PURPOSES BY DEEDS RECORDED UNDER RECORDING NUMBERS 983354 & 983356; AND EXCEPT THAT PORTION RESERVED FOR ROAD BY KING COUNTY IN DEED RECORDED UNDER RECORDING NUMBER 769006,

EXLEGALE/RDA/0899

#### Cocuments provided by DataTree LLC via it's proprietary imaging and delivery system. Copyright 2003, All rights reserved.

CHICAGO TITLE INSURANCE COMPANY

Escrow No · 000567950

Title No 000567950

LEGAL2/RDA/1200

#### LEGAL DESCRIPTION

TOGETHER WITH THAT PORTION OF VACATED ASH STREET (N.E. 16TH STREET) ADJOINING, VACATED BY KING COUNTY SUPERIOR COURT CAUSE NUMBER 94-2-14451-1, AS WOULD ATTACH BY OPERATION OF LAW.

Description: King, WA Document - Year. Month. Day. DocID 2002.906.899 Page: 10 of 11 Order: 4 Comment: Documents provided by DataTree LLC via P's proprietary imaging and delivery system. Copyright 2003, All rights reserved.

EXHIBIT B

Escrow No. 567950

SUBJECT TO

EASEMENT AND THE TERMS AND CONDITIONS THEREOF:

| KING COUNTY                     |
|---------------------------------|
| TEMPORARY CONSTRUCTION EASEMENT |
| PORTION OF SAID PREMISES        |
| ADJOINING E. LAKE SAMMAMISH     |
| PARKWAY N.E                     |
| NOVEMBER 23, 1993               |
| 9311231438                      |
|                                 |

EASEMENT AND THE TERMS AND CONDITIONS THEREOF.

GRANTEE PURPOSE

AREA AFFECTED:

RECORDED. RECORDING NUMBER:

EASEMENT AND THE TERMS AND CONDITIONS THEREOF:

PURPOSE .

AREA AFFECTED:

RECORDED. RECORDING NUMBER. MAINTAIN SEWER LINE IN ITS EXISTING LOCATION PORTIONS OF PARCELS D AND E, AND OTHER PROPERTY JUNE 2, 1999 9906021961

INGRESS AND EGRESS AND RIGHT TO

PUGET SOUND POWER & LIGHT COMPANY ELECTRIC TRANSMISSION AND/OR

DISTRIBUTION SYSTEM

PARKWAY N.E.

9412010277

DECEMBER 1, 1994

PORTION OF SAID PREMISES

ADJOINING E. LAKE SAMMAMISH

EASEMENT AND THE TERMS AND CONDITIONS THEREOF

PURPOSE AREA AFFECTED.

RECORDED:

UTILITIES PORTIONS OF PARCELS D AND E; AND OTHER PROPERTY OCTOBER 28, 1999 19991028001469

COVENANTS, CONDITIONS AND RESTRICTIONS CONTAINED IN INSTRUMENT:

RECORDED. RECORDING NUMBER

RECORDING NUMBER:

MAY 16, 1990 9005161176

COVENANTS, CONDITIONS AND RESTRICTIONS CONTAINED IN INSTRUMENT.

RECORDED: RECORDING NUMBER DECEMBER 13, 1991 9112130857

EXHIBIT/RDA/0999

# CONDITIONS

- 1. The term mortgage, when used herein, shall include deed of trust, trust deed, or other security instrument.
- 2. If the proposed Insured has or acquired actual knowledge of any defect, lien, encumbrance, adverse claim or other matter affecting the estate or interest or mortgage thereon covered by this Commitment other than those shown in Schedule B hereof, and shall fail to disclose such knowledge to the Company in writing, the Company shall be relieved from liability for any loss or damage resulting from any act of reliance hereon to the extent the Company is prejudiced by failure to so disclose such knowledge. If the proposed Insured shall disclose such knowledge to the Company, or if the Company otherwise acquires actual knowledge of any such defect, lien, encumbrance, adverse claim or other matter, the Company at its option may amend Schedule B of this Commitment accordingly, but such amendment shall not relieve the Company from liability previously incurred pursuant to paragraph 3 of these Conditions.
- 3. Liability of the Company under this Commitment shall be only to the named proposed Insured and such parties included under the definition of Insured in the form of policy or policies committed for and only for actual loss incurred in reliance hereon in undertaking in good faith (a) to comply with the requirements hereof, or (b) to eliminate exceptions shown in Schedule B, or (c) to acquire or create the estate or interest or mortgage thereon covered by this Commitment. In no event shall such liability exceed the amount stated in Schedule A for the policy or policies committed for and such liability is subject to the insuring provisions and Conditions and the Exclusions from Coverage of the form of policy or policies committed for in favor of the proposed Insured which are hereby incorporated by reference and are made a part of this Commitment except as expressly modified herein.
- 4. This Commitment is a contract to issue one or more title insurance policies and is not an abstract of title or a report of the condition of title. Any action or actions or rights of action that the proposed Insured may have or may bring against the Company arising out of the status of the title to the estate or interest or the status of the mortgage thereon covered by this Commitment must be based on and are subject to the provisions of this Commitment.
- 5. The policy to be issued contains an arbitration clause. All arbitrable matters when the Amount of Insurance is \$2,000,000 or less shall be arbitrated at the option of either the Company or the Insured as the exclusive remedy of the parties. You may review a copy of the arbitration rules at< <u>http://www.alta.org/</u>>.

All notices required to be given the Company and any statement in writing required to be furnished the Company shall be addressed to it at P.O. Box 2029, Houston, Texas 77252.

Copyright 2006-2009 American Land Title Association. All rights reserved. The use of this Form is restricted to ALTA licensees and ALTA members in good standing as of the date of use. All other uses are prohibited. Reprinted under license from the American Land Title Association.



# stewart title

Stewart Title Company 18000 International Blvd, Suite 500 SeaTac, WA 98188 Phone: (206) 770-8700

Order Number: 01148-62341

Title Officer:Chris RollinsTitle Officer:Joe DorfmanPhone:(206) 770-8715Phone (425) 317-7319Email:chris.rollins@stewart.comEmail:joe.dorfman@stewart.comtitleofficers@stewart.comtitleofficers@stewart.comtitleofficers@stewart.com

Scott McDearmon - Title Assistant Phone: (253) 439-6436 Email: scott.mcdearmon@stewart.com titleofficers@stewart.com Don Peterson Phone (253) 439-6432 Email: don.peterson@stewart.com titleofficers@stewart.com

Customer Reference: 01148-62341

# SCHEDULE A

- 1. Effective Date: October 04, 2016 at 8:00 AM
- 2. Policy Or Policies To Be Issued:

(X) ALTA OWNER'S POLICY, (6/17/06)(X) STANDARD ( ) EXTENDED (Underwriting fee - 11%)

Amount: Premium: Tax: Total: To Be Determined

Proposed Insured:

King County, a political subdivision of the State of Washington

3. The estate or interest in the land described or referred to in this Commitment and covered herein is:

Fee Simple

# 4. Title to said estate or interest in said land is at the effective date hereof vested in:

Daniel G. Denton and Susan T. Denton, husband and wife, as to Parcel A; Kathleen M. Moodie and John T. Moodie, wife and husband, as to Parcel B; Koele Properties, LLC, a Washington limited liability company, as to Parcel C; Paul J. Wolfe, as his separate estate, as to Parcel D; Ty E. Hill and Cheryl D. Hill, husband and wife, as to Parcel E; Lakesamm Enterprises, L.L.C., a Washington limited liability company, as to Parcel F; King County, a political subdivision of the State of Washington, as to Parcels G, H, I, J and K

5. The land referred to in this commitment is described as follows:

SEE EXHIBIT "A" ATTACHED HERETO

# EXHIBIT "A" LEGAL DESCRIPTION

#### PARCEL A:

Lot(s) 15 and 16 and the North 10 feet of Lot 14, Block 1, Inglewood Tracts, according to the plat thereof recorded in Volume 3 of Plats, Page(s) 169, records of King County, Washington;

EXCEPT Burlington Northern Railroad Right-of Way;

TOGETHER WITH Second Class Shorelands adjacent;

ALSO TOGETHER WITH the North ten feet of Lot 15 and all of Lots 16 and 17, Block 14, Inglewood Addition, according to the Plat thereof, recorded in Volume 3 of Plats, page 169, in King County, Washington;

EXCEPT those portions conveyed to the Northern Pacific Railway Company by deed recorded under King County Recording No. 305111;

Situate in the County of King, State of Washington.

#### PARCEL B:

Lot 11, Block 2, Inglewood Tracts, according to the plat thereof recorded in Volume 3 of Plats, Page(s) 169, records of King County, Washington.

Situate in the County of King, State of Washington.

#### PARCEL C:

Lot(s) 14 and 15, Block 2, Inglewood Tracts, according to the plat thereof recorded in Volume 3 of Plats, Page(s) 169, records of King County, Washington.

Situate in the County of King, State of Washington.

#### PARCEL D:

That portion of Lots 3, 4 and 5, Block 3, Inglewood Addition, according to plat recorded in Volume 3 of Plats, page 169, in King County, Washington, described as follows:

Beginning at the Southeast corner of that portion of said Lot 3 lying Westerly of the Northern Pacific Railway Company right of way;

Thence North 89°18′04″ West along the South line of said Lot 3 a distance of 54.62 feet to the True Point of Beginning;

Thence North 82°20'54" East 53.00 feet;

Thence North 15°06'41" West 65.18 feet;

Thence South 81°22'13" West 57.76 feet;

Thence South 19°22'57" East 64.99 feet to the True Point of Beginning.

Except the Northeasterly 1.0 foot of that portion of the above described tract lying within said Lot 5;

Together with an undivided one-third interest in Lots 21, 22, 23, 24, 25, 26, 27, 28, 29, 30, 31, 32, 33, 34, 35, 36, and 37 in Block 12 of said Plat of Inglewood;

Except the Northern Pacific Railway Company right of way, andExcept that portion of said Lots 21, 22, 23, 24, 25 and 26, lying Easterly of the Issaquah-Redmond Revision Road No. 2, provided any portion of these lots lie Easterly of said road;

And also except that portion conveyed to King County for road purposes by deed recorded under King County Recording Number 2668512; and

Also together with an undivided one-third interest in the following described property:

Lots 5 through 17, inclusive, Block 9, Plat of Inglewood;

Except that portion lying within the Northern Pacific Right of Way, according to plat recorded in Volume 3 of Plats, page 169, in King County, Washington.

# PARCEL E:

Lots 5, 6, 7 and 8, Block 3 Inglewood Addition, according to the plat thereof recorded in Volume 3 of Plats, page(s) 169, records of King County, Washington;

Except that portion conveyed to King County by quit claim deed recorded September 18, 1998 under Recording No. 9809181252;

Except the Northern Pacific Railway Company right of way; and

Except the East 1 foot of said Lots 5 and 6; and

Except that portion of said lots lying within the following described property:

Beginning at the Southeast corner of that portion of Lot 3, Block 3, of said plat, lying Westerly of the Northern Pacific Railway Company right of way;

Thence North 89°18'04" West along the South line of said Lot 3 a distance of 54.62 feet to the True Point of Beginning;

Thence North 82°20'54" East 53.00 feet;

Thence North 15°06'41" West 65.18 feet;

Thence South 81°22'13" West 57.76 feet;

Thence South 19°22'57" East 64.99 feet to the True Point of Beginning;

Together with that portion of Lot 9, Block 3 of said plat, described as follows:

Beginning at the Southeast corner of said Lot 9 thereof and according to the plat of survey recorded under Recording No. 7404080512, in King County, Washington;

Thence North 89°18'15" West along the South line thereof for a distance of 66.70 feet;

Thence Northeasterly to a point on the East line of said Lot 9, said point bearing North 15°06'41" West a distance of 10.00 feet from said Southeast corner;

Thence South 15°06'41" East a distance of 10.00 feet to the Point of Beginning;

Also together with an undivided 1/3 interest in the following Lots 21 through 37, inclusive, Block 12, of said Plat of Inglewood;

Except the Northern Pacific Railway Company right of way;

And except that portion of said Lots 21 through 26, inclusive, lying Easterly of the Issaquah-Redmond Revision Road No. 2, provided any portion of these lots lies Easterly of said road;

And except that portion conveyed to King County for road purposes by deed recorded under Recording No. 2668512;

Together with an undivided 1/3 interest in the following property:

Lots 5 through 17, inclusive, Block 9, Plat of Inglewood;

Except that portion lying within the Northern Pacific right of way, according to the plat thereof recorded

in Volume 3 of Plats, page(s) 169, Records of King County, Washington;

Situate in the City of Sammamish, County of King, State of Washington.

# PARCEL F:

All of the South 8.0 feet, as measured at right angles to the North line, of the North half of Tract 12, Block 3, Inglewood, according to plat recorded in Volume 3 of Plats, on page 169, and according to plat of survey recorded under Auditor's Receiving No. 7404000512, all records of King County, Washington; Except that portion thereof lying within the Burlington-Northern Railway right of way;

Together with Second Class Shorelands adjoining; and

Lot 11 and the South half of Lot 12, Block 3, Inglewood, according to plat recorded in Volume 3 of Plats, page 169, King County, Washington;

Except that portion thereof lying within the Northern Pacific Railway right of way;

Together with all Second Class Shorelands adjoining; and

Lots 9 and 10, Block 3, Inglewood Addition, Volume 3 of Plats, page 169, records of King County; Except that portion thereof lying within the Burlington-Northern Railway right of way;

Together with Second Class Shorelands adjoining; Except that portion of Lot 9, Block 3, of said plat, described as follows:

Beginning at the Southeast corner of said Lot 9 thereof and according to the plat of survey recorded under Recording No. 7404080512, in King County, Washington;

Thence North 89°18'15" West along the South line thereof for a distance of 66.70 feet;

Thence Northeasterly to a point on the East line of said Lot 9, said point bearing North 15°06'41" West, a distance of 10.00 feet from the said Southeast corner;

Thence South 15°06'41" East, a distance of 10.00 feet to the Point of Beginning;

Situate in the City of Sammamish, County of King, State of Washington.

# PARCEL G:

That portion of Lot(s) 1 through 10, 18 through 21 and 23 through 27, Block 6, Inglewood Tracts, according to the plat thereof recorded in Volume 3 of Plats, Page(s) 169, records of King County, Washington.

Situate in the County of King, State of Washington, lying Westerly of the Westerly margin of East Lake Sammamish Parkway N.E. (Issaquah-Redmond Road Rev. No. 2);

EXCEPT that portion lying Westerly of the Easterly margin of the Northern Pacific Railroad Company Right of Way, as conveyed by deed recorded under Recording Number 305111,

Together with vacated Depot Street adjacent and Together with that portion of Illinois Avenue (202nd Ave NE) per Superior Court Case No. 91-2-20802-6.

## PARCEL H:

Lot(s) 17, Block 6, Inglewood Tracts, according to the plat thereof recorded in Volume 3 of Plats, Page(s) 169, records of King County, Washington;

Together with that portion of vacated NE 16th St. and Depot St adjacent; Also less that portion, if any for E Lake Sammamish Parkway NE;

Situate in the County of King, State of Washington.

## PARCEL I:

Lot(s) 22, Block 6, Inglewood Tracts, according to the plat thereof recorded in Volume 3 of Plats, Page(s) 169, records of King County, Washington.

LESS right of way portion to Northern Pacific Railway

Situate in the County of King, State of Washington.

## PARCEL J:

That portion of Lot(s) 11 through 16, Block 6, Inglewood Tracts, according to the plat thereof recorded in Volume 3 of Plats, Page(s) 169, records of King County, Washington, lying Westerly of the Westerly margin of East Lake Sammamish Parkway N.E. (Issaquah-Redmond Road Rev. No. 2);

EXCEPT those portions conveyed to King County for road purposes by deeds recorded under Recording Numbers 983354 & 983356;

AND EXCEPT that portion reserved for road by King County in deed recorded under Recording Number 769006,

TOGETHER WITH that portion of vacated Ash Street (N.E. 16th Street) adjoining, vacated by King County Superior Court Cause Number 94-2-14451-1, as would attach by operation of law.

Situate in the County of King, State of Washington.

#### PARCEL K:

That portion of Lot(s) 36 through 40, Block 7, Inglewood Tracts, according to the plat thereof recorded in Volume 3 of Plats, Page(s) 169, records of King County, Washington, lying Westerly of the Westerly margin of East Lake Sammamish Parkway N.E. (Issaquah-Redmond Road Rev. No. 2);

EXCEPT that portion lying Westerly of the Easterly margin of the Northern Pacific Railroad Company Right of Way, as conveyed by deed recorded under Recording Number 305111.

Situate in the County of King, State of Washington.

# COMMITMENT FOR TITLE INSURANCE SCHEDULE B Part I

Schedule B of the policy or policies to be issued will contain exceptions to the following matters unless the same are disposed of to the satisfaction of the Company:

#### **GENERAL EXCEPTIONS**

- A. Taxes or assessments which are not shown as existing liens by the public records.
- B. (i) Unpatented mining claims; (ii) reservations or exceptions in patents or in Acts authorizing the issuance thereof; (iii) water rights, claims or title to water; whether or not the matters described (i), (ii) & (iii) are shown in the public records; (iv) Indian tribal codes or regulations, Indian treaty or aboriginal rights, including easements or equitable servitudes.
- C. Extended coverage exceptions as follows:
  - (1) Rights or claims of parties in possession not shown by the public records.
  - (2) Easements, claims of easement or encumbrances which are not shown by the public records.
  - (3) Encroachments, overlaps, boundary line disputes, or other matters which would be disclosed by an accurate survey and inspection of the premises and which are not shown by the public records.
  - (4) Any lien, or right to a lien, for services, labor or material heretofore or hereafter furnished imposed by law and not shown by the public records.
- D. Any service, installation, connection, maintenance, tap, capacity, construction or reimbursement charges for sewer, water, electricity or other utilities, or for garbage collection and disposal.
- E. Defects, liens, encumbrances, adverse claims or other matters, if any, created, first appearing in the public records or attaching subsequent to the effective date hereof but prior to the date the proposed insured acquires of record for value the estate or interest or mortgage thereon covered by this commitment.
- F. Any titles or rights asserted by anyone, including but not limited to persons, corporations, governments, or other entities, to tidelands, or lands comprising the shores or bottoms of navigable rivers, lakes, bays, ocean or gulf, or lands beyond the line of the harbor or bulkhead lines as established or changed by the United States Government, or riparian rights, if any.

#### SPECIAL EXCEPTIONS FOLLOW

# COMMITMENT FOR TITLE INSURANCE SCHEDULE B Part I

## SPECIAL EXCEPTIONS

1. Payment of Real Estate Excise Tax, if required.

The property described herein is situated within the boundaries of local taxing authority of the City of Sammamish.

Present Rate of Real Estate Excise Tax as of the date herein is 1.78% and the levy code is 2195.

2. General taxes: First half delinquent May 1; Second half delinquent November 1:

| Year:              | 2016                                                |
|--------------------|-----------------------------------------------------|
| Amount Billed:     | \$19,615.31                                         |
| Amount Paid:       | \$9,807.66                                          |
| Amount Due:        | \$9,807.65, plus interest and penalty if delinquent |
| Tax Account No.:   | 357530-0020                                         |
| Levy Code:         | 2195                                                |
| Land:              | \$1,207,000.00                                      |
| Improvements:      | \$697,000.00                                        |
| (Affects Parcel A) |                                                     |

3. General taxes: First half delinquent May 1; Second half delinquent November 1:

| Year:              | 2016                                              |
|--------------------|---------------------------------------------------|
| Amount Billed:     | \$978.27                                          |
| Amount Paid:       | \$489.14                                          |
| Amount Due:        | \$489.13, plus interest and penalty if delinquent |
| Tax Account No.:   | 357530-0041                                       |
| Levy Code:         | 2195                                              |
| Land:              | \$95,000.00                                       |
| Improvements:      | \$0.00                                            |
| (Affects Parcel B) |                                                   |

- 4. Liability for supplemental assessments for improvements not presently carried or being taxed on the general tax rolls. (Affects Parcel B)
- 5. General taxes: First half delinquent May 1; Second half delinquent November 1:

| Year:              | 2016                                                |
|--------------------|-----------------------------------------------------|
| Amount Billed:     | \$2,047.50                                          |
| Amount Paid:       | \$1,023.75                                          |
| Amount Due:        | \$1,023.75, plus interest and penalty if delinquent |
| Tax Account No.:   | 357530-0043                                         |
| Levy Code:         | 2195                                                |
| Land:              | \$200,000.00                                        |
| Improvements:      | \$0.00                                              |
| (Affects Parcel C) |                                                     |
|                    |                                                     |

6. Liability for supplemental assessments for improvements not presently carried or being taxed on the general tax rolls. (Affects Parcel C)

7. General taxes: First half delinquent May 1; Second half delinquent November 1:

| Year:            | 2016                                                |
|------------------|-----------------------------------------------------|
| Amount Billed:   | \$16,468.74                                         |
| Amount Paid:     | \$8,234.37                                          |
| Amount Due:      | \$8,234.37, plus interest and penalty if delinquent |
| Tax Account No.: | 357530-0077                                         |
| Levy Code:       | 2195                                                |
| Land:            | \$1,508,000.00                                      |
|                  |                                                     |

Improvements: \$87,000.00 (Affects Parcel E)

8. The property herein described is carried on the tax rolls as exempt. It will become taxable from the date of transfer to a taxable entity.

Tax Account No.: 357530-0260, 357530-0340, 357530-0365, 357530-0370 and 357530-0460

- 9. Rights of the State of Washington in and to that portion of the premises, if any, lying below the line of ordinary high tide or ordinary high water of the Lake Sammamish as said line exists today or may have existed in the past. (Affects Parcels A, B, C, D, E and F)
- 10. Any prohibition or limitation on the use, occupancy, or improvements of the land resulting from the rights of the public or riparian owners to use any waters which may cover the land or to use any portion of the land which is now or may formerly have been covered by water. (Affects Parcels A, B, C, D, E and F)
- 11. The right of use, control, or regulation by the United States of America in exercise of power over commerce, navigation and fisheries. (Affects Parcels A, B, C, D, E and F)
- 12. Any questions that may arise due to shifting or change of the line or ordinary high tide or ordinary high water of the Lake Sammamish or due to the Lake Sammamish having shifted or changed its line of ordinary high tide or ordinary high water. (Affects Parcels A, B, C, D, E and F)

#### THE FOLLOWING EXCEPTIONS AFFECT PARCEL A:

13. Deed of Trust and the terms and conditions thereof:

| Grantor:        | Daniel G. Denton and Susan T. Denton, husband and wife                      |
|-----------------|-----------------------------------------------------------------------------|
| Trustee:        | CW Title                                                                    |
| Beneficiary:    | Mortgage Electronic Registration Systems Inc., acting solely as nominee for |
| Homestreet Bank |                                                                             |
| Amount:         | \$506,000.00                                                                |
| Dated:          | September 19, 2012                                                          |
| Recorded:       | September 26, 2012                                                          |
| Recording No.:  | 20120926000945                                                              |

The amount now secured by said Deed of Trust and the terms upon which the same can be discharged or assumed should be ascertained from the holder of the indebtedness secured.

- The name and address of the taxpayer herein, according to the King County Tax Rolls, is: Daniel G. Denton and Susan T. Denton P.O. Box 2290 Redmond, WA 98073
- 15. The Recording Number of the vesting deed herein is 20051229003223.

| 16. | . Mineral Exceptions and Reservations as contained in instrument: |                                            |
|-----|-------------------------------------------------------------------|--------------------------------------------|
|     | From:                                                             | J. Paul Hutchinson and Alice M. Hutchinson |
|     | Recorded:                                                         | August 7, 1889                             |
|     | Recording No.:                                                    | 35868 and 52167                            |

NOTE: No examination has been made to determine the present record owner of the above rights to determine which may affect the lands or rights so reserved.

17. Easement and the terms and conditions thereof:

| Grantee:       | Puget Sound Energy, Inc., a Washington Corporation |
|----------------|----------------------------------------------------|
| Purpose:       | Electric transmission line                         |
| Affects:       | As located                                         |
| Recorded:      | June 30, 1941                                      |
| Recording No.: | 3174891                                            |

18. Exceptions and Reservations contained in deed from the State of Washington, whereby the Grantor excepts and reserves all oil, gases, coal, ores, minerals, fossils, etc., and the right of entry of opening, developing and working the same and providing that such rights shall not be exercised until provision has been made for full payment of all damages sustained by reason of such entry, recorded under Recording No. 4447982.

Right of State of Washington or its successors, subject to payment of compensation therefore, to acquire rights of way for private railroads, skid roads, flumes, canals, water courses or other easements for transportation and moving timber, stone, minerals and other products from this and other property, as reserved in deed referred to above.

| 19. | 9. Grinder Pump Service Agreement and the terms and conditions the |                                |
|-----|--------------------------------------------------------------------|--------------------------------|
|     | Recorded:                                                          | January 29, 1993               |
|     | Recording No.:                                                     | 9301291140                     |
|     | Regarding:                                                         | Grinder Pump Service Agreement |

 20. Inglewood Beach Club Incorporated Bylaws and the terms and conditions thereof:

 Recorded:
 May 16, 1990

 Recording No.:
 9005161176

 21. Easement and the terms and conditions thereof:

 Grantee:
 Puget Sound Energy, Inc., a Washington Corporation

 Purpose:
 Distribution easement

 Affects:
 As located

 Recorded:
 April 7, 2005

 Recording No.:
 20050407000986

## THE FOLLOWING EXCEPTIONS AFFECT PARCEL B:

22. Please be advised that our search did not disclose any open deeds of trust of record. If you should have knowledge of any outstanding obligation, please contact the title department immediately for further review prior to closing.

 The name and address of the taxpayer herein, according to the King County Tax Rolls, is: Kathleen M. Moodie and John T. Moodie
 921 E. Lake Sammamish Parkway NE Sammamish, WA 98074

24. The Recording Number of the vesting deed herein is 20100507000703.

| 25. | . Mineral Exceptions and Reservations as contained in instrument: |                                            |
|-----|-------------------------------------------------------------------|--------------------------------------------|
|     | From:                                                             | J. Paul Hutchinson and Alice M. Hutchinson |
|     | Recorded:                                                         | August 7, 1889                             |
|     | Recording No.:                                                    | 35868 and 52167                            |

NOTE: No examination has been made to determine the present record owner of the above rights to determine which may affect the lands or rights so reserved.

26. Inglewood Beach Club Incorporated Bylaws and the terms and conditions thereof: Recorded: May 16, 1990 Recording No.: 9005161176

#### THE FOLLOWING EXCEPTIONS AFFECT PARCEL C:

27. Please be advised that our search did not disclose any open deeds of trust of record. If you should have knowledge of any outstanding obligation, please contact the title department immediately for further review prior to closing.

 The name and address of the taxpayer herein, according to the King County Tax Rolls, is: Koele Properties LLC 14150 NE 20th St. Bellevue, WA 98007

- 29. The Recording Number of the vesting deed herein is 20041115002150,
- 30. Mineral Exceptions and Reservations as contained in instrument:

| From:          | J. Paul Hutchinson and Alice M. Hutchinson |
|----------------|--------------------------------------------|
| Recorded:      | August 7, 1889                             |
| Recording No.: | 35868 and 52167                            |

NOTE: No examination has been made to determine the present record owner of the above rights to determine which may affect the lands or rights so reserved.

- 31. Inglewood Beach Club Incorporated Bylaws and the terms and conditions thereof:

   Recorded:
   May 16, 1990

   Recording No.:
   9005161176
- 32. Evidence of the authority of the individual(s) to execute the forthcoming document(s) for Koele Properties, LLC, a Washington limited liability company, and copies of the current operating agreement and any amendments thereto, should be submitted prior to closing. (Said limited liability company has been inactive since 05/01/2015)
- 33. Any conveyance or mortgage by Koele Properties LLC, a Limited Liability Company, must be executed by all of the members or managers as of the date of acquisition or evidence submitted that certain designated members or managers have been authorized to act for the Limited Liability Company.

#### THE FOLLOWING EXCEPTIONS AFFECT PARCEL D:

- 34. Please be advised that our search did not disclose any open deeds of trust of record. If you should have knowledge of any outstanding obligation, please contact the title department immediately for further review prior to closing.
- The name and address of the taxpayer herein, according to the King County Tax Rolls, is: Jim Wolfe 1111 E. Lake Sammamish Parkway NE Sammamish, WA 98074
- 36. The Recording Numbers of the vesting deeds herein are 7802270573 and 9307141708.
- 37. Mineral Exceptions and Reservations as contained in instrument:

| From:          | J. Paul Hutchinson and Alice M. Hutchinson |
|----------------|--------------------------------------------|
| Recorded:      | August 7, 1889                             |
| Recording No.: | 35868 and 52167                            |

NOTE: No examination has been made to determine the present record owner of the above rights to determine which may affect the lands or rights so reserved.

- Water Rights and the terms and conditions thereof: Recorded: January 25, 1941 Recording No.: 3142791
- 39. Agreement and the terms and conditions thereof: Recorded: August 25, 1954 Recording No.: 4479194
- 40. Perpetual Maintenance Agreement and Deed and the terms and conditions thereof: Recorded: February 27, 1978 Recording No.: 7802270809
- 41. Agreement to Remove Encroachment and the terms and conditions thereof: Recorded: February 27, 1978 Recording No.: 7802270812

42. Easement and the terms and conditions thereof:

| Grantee:       | Puget Sound Power & Light Company               |
|----------------|-------------------------------------------------|
| Purpose:       | Electric transmission and/or distribution lines |
| Affects:       | As located                                      |
| Recorded:      | May 23, 1978                                    |
| Recording No.: | 7805230733                                      |

- 43. Joint Use and Mutual Maintenance Agreement and the terms and conditions thereof:<br/>Recorded:March 26, 1985<br/>8503260693
- 44. Inglewood Beach Club Incorporated Bylaws and the terms and conditions thereof: Recorded: May 16, 1990 Recording No.: 9005161176
- 45. Easement and Consent to Setback Violation and the terms and conditions thereof: Recorded:
   September 17, 2010

   Recording No.:
   20100917000524
- 46. If the herein described property consists of the dwelling in which the owner resides, such premises cannot be conveyed or encumbered unless the instrument is executed and acknowledged by both spouses/domestic partners, if said owner is a married person/registered domestic partner, pursuant to RCW 6.13.

If the owner is unmarried the forthcoming instrument should so recite.

## THE FOLLOWING EXCEPTIONS AFFECT PARCEL E:

47. Deed of Trust and the terms and conditions thereof:

| Grantor:       | Ty E. Hill and Cheryl D. Hill, husband and wife                                 |
|----------------|---------------------------------------------------------------------------------|
| Trustee:       | First American Title                                                            |
| Beneficiary:   | Mortgage Electronic Registration Systems Inc., acting solely as nominee for RPM |
| Mortgage, Inc. |                                                                                 |
| Amount:        | \$970,000.00                                                                    |
| Dated:         | December 23, 2014                                                               |
| Recorded:      | December 31, 2014                                                               |
| Recording No.: | 20141231001443                                                                  |

The amount now secured by said Deed of Trust and the terms upon which the same can be discharged or assumed should be ascertained from the holder of the indebtedness secured.

48. Deed of Trust and the terms and conditions thereof:

| ••• | Bood of Haot and the term |                                                 |
|-----|---------------------------|-------------------------------------------------|
|     | Grantor:                  | Ty E. Hill and Cheryl D. Hill, husband and wife |
|     | Trustee:                  | RTS Pacific, Inc.                               |
|     | Beneficiary:              | Boeing Employees' Credit Union                  |
|     | Amount:                   | \$200,000.00                                    |
|     | Dated:                    | February 20, 2015                               |
|     | Recorded:                 | March 2, 2015                                   |
|     | Recording No.:            | 20150302000358                                  |
|     |                           |                                                 |

NOTE: THIS DEED OF TRUST SECURES AN EQUITY LINE OF CREDIT AND/OR REVOLVING LOAN. IN ORDER TO INSURE, THE COMPANY REQUIRES EITHER (A) SATISFACTORY EVIDENCE FROM THE LENDER THAT THE ACCOUNT HAS BEEN FROZEN OR CLOSED OR (B) EVIDENCE THAT ESCROW HAS SUBMITTED TO THE LENDER A LETTER SUBSTANTIALLY SIMILAR TO THE SAMPLE BELOW, SIGNED BY ALL BORROWERS ON THE ACCOUNT. THIS EVIDENCE MUST BE SUBMITTED TO THE COMPANY PRIOR TO THE RECORDING.

REQUEST TO CANCEL REVOLVING CREDIT LOAN

Dear \_\_\_\_\_

Please freeze the loan amount to include only obligations incurred or draws I have made prior to and including the date of this letter under the terms and conditions of the above-numbered loans secured by the above-numbered mortgage or the surety instrument and cancel the revolving credit loan for future advances.

I agree to cease signing all checks and/or credit cards and/or drafts. I enclose all of the above which I have in my possession.

Loan/Account No.

Sincerely,

Borrower/Mortgagor

Borrower/Mortgagor

- The name and address of the taxpayer herein, according to the King County Tax Rolls, is: Ty E. Hill and Cheryl D Hill 1119 East Lake Sammamish Parkway NE Sammamish, WA 98074
- 50. The Recording Number of the vesting deed herein is 20131204000962.
- 51. Mineral Exceptions and Reservations as contained in instrument:<br/>From:J. Paul Hutchinson and Alice M. Hutchinson<br/>August 7, 1889<br/>Recording No.:51. Mineral Exceptions and Reservations as contained in instrument:<br/>J. Paul Hutchinson and Alice M. Hutchinson<br/>August 7, 1889<br/>35868 and 52167

NOTE: No examination has been made to determine the present record owner of the above rights to determine which may affect the lands or rights so reserved.

52. Easement and the terms and conditions thereof:

| Grantee:       | Puget Sound Power & Light Company |
|----------------|-----------------------------------|
| Purpose:       | Distribution easement             |
| Affects:       | As located                        |
| Recorded:      | December 26, 1941                 |
| Recording No.: | 3211968                           |

53. Easement and the terms and conditions thereof:

| Puget Sound Power & Light Company |
|-----------------------------------|
| Distribution easement             |
| As located                        |
| October 28, 1940                  |
| 3128797                           |
|                                   |

- 54. Water Rights and the terms and conditions thereof: Recorded: January 25, 1941 Recording No.: 3142791
- 55. Agreement and the terms and conditions thereof: Recorded: August 25, 1954 Recording No.: 4479194
- 56. Perpetual Maintenance Agreement and Deed and the terms and conditions thereof: Recorded: February 27, 1978 Recording No.: 7802270809
- 57. Agreement to Remove Encroachment and the terms and conditions thereof: Recorded: February 27, 1978 Recording No.: 7802270812

| 58. | Easement and the terms and conditions thereof: |                                                 |
|-----|------------------------------------------------|-------------------------------------------------|
|     | Grantee:                                       | Puget Sound Power & Light Company               |
|     | Purpose:                                       | Electric transmission and/or distribution lines |
|     | Affects:                                       | As located                                      |
|     | Recorded:                                      | May 23, 1978                                    |
|     | Recording No.:                                 | 7805230733                                      |

- 59. Joint Use and Mutual Maintenance Agreement and the terms and conditions thereof:<br/>Recorded:March 26, 1985<br/>8503260693
- 60. Inglewood Beach Club Incorporated Bylaws and the terms and conditions thereof:

   Recorded:
   May 16, 1990

   Recording No.:
   9005161176
- 61. Agreement and the terms and conditions thereof: Recorded: January 29, 1993 Recording No.: 9301291142
- 62. Easement and Consent to Setback Violation and the terms and conditions thereof: Recorded: September 17, 2010 Recording No.: 20100917000524

## THE FOLLOWING EXCEPTIONS AFFECT PARCEL F:

- 63. Please be advised that our search did not disclose any open deeds of trust of record. If you should have knowledge of any outstanding obligation, please contact the title department immediately for further review prior to closing.
- 64. The name and address of the taxpayer herein, according to the King County Tax Rolls, is: Lake Sammamish Enterprises Att: Richard Delie 4122 204th Ave NE Sammamish, WA 98074
- 65. The Recording Number of the vesting deed herein is 20160226000556.

- 66. Mineral Exceptions and Reservations as contained in instrument:
  - From:J. Paul Hutchinson and Alice M. HutchinsonRecorded:August 7, 1889Recording No.:35868

NOTE: No examination has been made to determine the present record owner of the above rights to determine which may affect the lands or rights so reserved.

67. Easement and the terms and conditions thereof:

| Grantee:       | Puget Sound Power & Light Company |
|----------------|-----------------------------------|
| Purpose:       | Distribution easement             |
| Affects:       | As located                        |
| Recorded:      | October 28, 1940                  |
| Recording No.: | 3128797                           |

68. Water Rights and the terms and conditions thereof: Recorded: January 25, 1941 Recording No.: 3142791

 69. Easement and the terms and conditions thereof:

 Grantee:
 Puget Sound Power & Light Company

 Purpose:
 Distribution easement

 Affects:
 As located

 Recorded:
 June 30, 1941

 Recording No.:
 3174891

70. Joint Use and Mutual Maintenance Agreement and the terms and conditions thereof:<br/>Recorded:March 26, 1985<br/>8503260693Recording No.:8503260693

 71. Inglewood Beach Club Incorporated Bylaws and the terms and conditions thereof:

 Recorded:
 May 16, 1990

 Recording No.:
 9005161176

72. Driveway Easement Agreement and the terms and conditions thereof: Recorded: October 29, 1993 Recording No.: 9310291544

- 73. Grinder Pump Service Agreement and the terms and conditions thereof:

   Recorded:
   October 6, 2003

   Recording No.:
   20031006000440
- 74. Terms and conditions of survey recorded November 2, 2011 under Recording Number 20111102900009.
- 75. Evidence of the authority of the individual(s) to execute the forthcoming document(s) for Lakesamm Enterprises, L.L.C., a Washington limited liability company, and copies of the current operating agreement and any amendments thereto, should be submitted prior to closing.
- 76. Any conveyance or mortgage by Lakesamm Enterprises, L.L.C., a Limited Liability Company, must be executed by all of the members or managers as of the date of acquisition or evidence submitted that certain designated members or managers have been authorized to act for the Limited Liability Company.

## THE FOLLOWING EXCEPTIONS AFFECT PARCEL G:

- 77. Please be advised that our search did not disclose any open deeds of trust of record. If you should have knowledge of any outstanding obligation, please contact the title department immediately for further review prior to closing.
- The name and address of the taxpayer herein, according to the King County Tax Rolls, is: King County-Parks 201 S. Jackson St #700

Seattle, WA 98104

- 79. The Recording Number of the vesting deed herein is 20020906000899.
- 80. Inglewood Beach Club Incorporated Bylaws and the terms and conditions thereof: Recorded: May 16, 1990 Recording No.: 9005161176
- 81. Drainage Release Covenant and the terms and conditions thereof: Recorded: December 13, 1991 Recording No.: 9112130857
- 82. Agreement to Reconstruct Driveways and the terms and conditions thereof: Grantee: King County Recorded: November 23, 1993 Recording No.: 9311231438

83. Easement and the terms and conditions thereof:
Grantee: Puget Sound Power & Light Company
Purpose: Electric transmission and/or distribution systems
Affects: As located
Recorded: December 1, 1994
Recording No.: 9412010277

- 84. Access Easement, Option to Acquire Utilities Easement, and Roadway Maintenance Agreement and the terms and conditions thereof: Recorded: June 2, 1999 Recording No.: 9906021961
- 85. Easement and the terms and conditions thereof:

| Utilities        |
|------------------|
| As located       |
| October 28, 1999 |
| 19991028001469   |
|                  |

 86. Deed of Right to Use Land For Public Recreational Purposes and the terms and conditions thereof: Recorded: April 5, 2006
 Recording No.: 20060405001180

#### THE FOLLOWING EXCEPTIONS AFFECT PARCEL H:

- 87. Please be advised that our search did not disclose any open deeds of trust of record. If you should have knowledge of any outstanding obligation, please contact the title department immediately for further review prior to closing.
- The name and address of the taxpayer herein, according to the King County Tax Rolls, is: King County-Parks
   201 S. Jackson St #700 Seattle, WA 98104
- 89. The Recording Number of the vesting deed herein is 20020906000899.

| 90. | Inglewood Beach Club Inc | orporated Bylaws and the terms and conditions thereof: |
|-----|--------------------------|--------------------------------------------------------|
|     | Recorded:                | May 16, 1990                                           |
|     | Recording No.:           | 9005161176                                             |

- 91. Drainage Release Covenant and the terms and conditions thereof:<br/>Recorded:December 13, 1991Recording No.:9112130857
- 92. Access Easement, Option to Acquire Utilities Easement, and Roadway Maintenance Agreement and the terms

and conditions thereof:Recorded:June 2, 1999Recording No.:9906021961

93. Easement and the terms and conditions thereof: Purpose: Utilities Affects: As located

| Anoola.        | ASIOCALCO        |
|----------------|------------------|
| Recorded:      | October 28, 1999 |
| Recording No.: | 19991028001469   |

 94. Deed of Right to Use Land For Public Recreational Purposes and the terms and conditions thereof:

 Recorded:
 April 5, 2006

 Recording No.:
 20060405001180

#### THE FOLLOWING EXCEPTIONS AFFECT PARCEL I:

95. Please be advised that our search did not disclose any open deeds of trust of record. If you should have knowledge of any outstanding obligation, please contact the title department immediately for further review prior to closing.

 The name and address of the taxpayer herein, according to the King County Tax Rolls, is: King County-Parks
 201 S. Jackson St #700 Seattle, WA 98104

97. The Recording Number of the vesting deed herein is 20020906000899.

 98. Inglewood Beach Club Incorporated Bylaws and the terms and conditions thereof: Recorded: May 16, 1990 Recording No.: 9005161176

99. Drainage Release Covenant and the terms and conditions thereof:<br/>Recorded:December 13, 1991Recording No.:9112130857

 100. Easement and the terms and conditions thereof:

 Grantee:
 Puget Sound Power & Light Company

 Purpose:
 Electric transmission and/or distribution systems

 Affects:
 As located

 Recorded:
 December 1, 1994

 Recording No.:
 9412010277

101. Access Easement, Option to Acquire Utilities Easement, and Roadway Maintenance Agreement and the terms and conditions thereof:
 Recorded: June 2, 1999
 Recording No.: 9906021961

102. Easement and the terms and conditions thereof:<br/>Purpose:<br/>Affects:<br/>Recorded:<br/>Recording No.:Utilities<br/>As located<br/>October 28, 1999<br/>19991028001469

 103. Deed of Right to Use Land For Public Recreational Purposes and the terms and conditions thereof: Recorded:
 April 5, 2006

 Recording No.:
 20060405001180

## THE FOLLOWING EXCEPTIONS AFFECT PARCEL J:

104. Please be advised that our search did not disclose any open deeds of trust of record. If you should have knowledge of any outstanding obligation, please contact the title department immediately for further review prior to

closing.

- 105. The name and address of the taxpayer herein, according to the King County Tax Rolls, is: King County-Parks 201 S. Jackson St #700 Seattle, WA 98104
- 106. The Recording Number of the vesting deed herein is 20020906000899.

 107. Inglewood Beach Club Incorporated Bylaws and the terms and conditions thereof: Recorded: May 16, 1990 Recording No.: 9005161176

108. Drainage Release Covenant and the terms and conditions thereof:<br/>Recorded:December 13, 1991Recording No.:9112130857

 109. Easement and the terms and conditions thereof:

 Grantee:
 Puget Sound Power & Light Company

 Purpose:
 Electric transmission and/or distribution systems

 Affects:
 As located

 Recorded:
 December 1, 1994

 Recording No.:
 9412010277

110. Easement and the terms and conditions thereof:<br/>Purpose:Utilities<br/>As located<br/>Recorded:Recorded:October 28, 1999<br/>19991028001469

 111. Deed of Right to Use Land For Public Recreational Purposes and the terms and conditions thereof: Recorded: April 5, 2006
 Recording No.: 20060405001180

#### THE FOLLOWING EXCEPTIONS AFFECT PARCEL K:

- 112. Please be advised that our search did not disclose any open deeds of trust of record. If you should have knowledge of any outstanding obligation, please contact the title department immediately for further review prior to closing.
- The name and address of the taxpayer herein, according to the King County Tax Rolls, is: King County-Parks
   S. Jackson St #700
   Seattle, WA 98104
- 114. The Recording Number of the vesting deed herein is 20020906000899.

| 115. | Inglewood Beach Club II | corporated Bylaws and the terms and conditions thereof: |
|------|-------------------------|---------------------------------------------------------|
|      | Recorded:               | May 16, 1990                                            |
|      | Recording No.:          | 9005161176                                              |

- 116. Drainage Release Covenant and the terms and conditions thereof:<br/>Recorded:December 13, 1991Recording No.:9112130857
- 117. Easement and the terms and conditions thereof:

| Grantee:       | Puget Sound Power & Light Company                 |
|----------------|---------------------------------------------------|
| Purpose:       | Electric transmission and/or distribution systems |
| Affects:       | As located                                        |
| Recorded:      | December 1, 1994                                  |
| Recording No.: | 9412010277                                        |

118. Deed of Right to Use Land For Public Recreational Purposes and the terms and conditions thereof:<br/>Recorded:Recorded:April 5, 2006Recording No.:20060405001180

## END OF SPECIAL EXCEPTIONS

# COMMITMENT FOR TITLE INSURANCE SCHEDULE B Part II

#### The following are the requirements to be complied with:

- Item (a) Payment to or for the account of the grantors or mortgagors of the full consideration for the estate or interest to be insured.
- Item (b) Proper instrument(s) creating the estate or interest to be insured must be executed and duly filed for record.
- Note: Effective January 1, 1997, and pursuant to amendment of Washington state statutes relating to standardization of recorded documents, the following format and content requirements must be met. Failure to comply may result in rejection of the document by the recorder.

#### Format:

Margins to be 3" on top of first page, 1" on sides and bottom, 1" on top, sides and bottom of each succeeding page.

Font size of 8 points or larger and paper size of no more than 8 1/2" by 14".

No attachments on pages such as stapled or taped notary seals, pressure seals must be smudged.

Information which must appear on the first page:

Title or titles of document. If assignment or reconveyance, reference to auditor's file number or subject deed of trust.

Names of grantor(s) and grantee(s) with reference to additional names on following page(s), if any.

Abbreviated legal description (lot, block, plat name or section, township, range and quarter quarter section for unplatted).

Assessor's tax parcel number(s).

Return address which may appear in the upper left hand 3" top margin.

# COMMITMENT FOR TITLE INSURANCE SCHEDULE B Part II

NOTES:

NOTE A: In order to assure timely recording all recording packages should be sent to:

Stewart Title Company 18000 International Blvd, Suite 500, SeaTac, WA 98188 Attn: Recorder

NOTE B: Recording fees charged by the county are billed as follows: Deeds of Trust \$74.00 for the first page and \$1.00 for each additional page. Deeds \$73.00 for the first page and \$1.00 for each additional page. Please add a \$4.00 fee plus applicable sales tax for each document electronically recorded.

NOTE C: The description can be abbreviated as suggested below if necessary to meet standardization requirements. The full text of the description must appear in the document(s) to be insured.

Ptn lot 14, Lots 15 and 16, Blk 1; Lot 11, 14 and 15, Blk 2, Ptn Lot 3, Lots 4-8, Ptn Lot 12, Blk 3; Lots 1-27, Blk 6; Lots 36-40, Blk 7, Inglewood Add

NOTE D: All matters regarding extended coverage have been cleared for the mortgagee's policy. Exceptions C, E and F shown in Schedule B herein will be omitted in said extended coverage mortgagee's policy.

NOTE E: The records of King County and/or our inspection indicate that the address of the improvement located on said land is 1119 East Lake Sammamish Parkway Northeast , Sammamish, WA 98074.

NOTE F: The Loan Policy to issue will contain an 8.1 (Environmental Protection Lien) Endorsement.

NOTE G: In the event of cancellation, a cancellation charge may be made.

NOTE H: There are no deeds affecting said land recorded within 24 months of the date of this report.

NOTE I: General taxes for the year 2016 have been paid in full:

| In the Amount Of:  | \$14,014.58    |
|--------------------|----------------|
| Tax Account No.:   | 357530-0076    |
| Levy Code:         | 2195           |
| Land:              | \$1,047,000.00 |
| Improvements:      | \$307,000.00   |
| (Affects Parcel D) |                |

NOTE J: General taxes for the year 2016 have been paid in full:In the Amount Of:\$16,733.49Tax Account No.:357530-0092Levy Code:2195Land:\$1,620,000.00Improvements:\$1,000.00(Affects Parcel F)\$1,000.00

NOTE K: General taxes for the year 2016 have been paid in full:In the Amount Of:\$703.80Tax Account No.:357530-0026Levy Code:2195(Affects Parcel G)\$703.80

NOTE L: General taxes for the year 2016 have been paid in full:In the Amount Of:\$224.92Tax Account No.:357530-0340Levy Code:2195(Affects Parcel H)

NOTE M: General taxes for the year 2016 have been paid in full:In the Amount Of:\$224.88Tax Account No.:357530-0365Levy Code:2195(Affects Parcel I)

NOTE N: General taxes for the year 2016 have been paid in full:In the Amount Of:\$224.87Tax Account No.:357530-0370Levy Code:2195(Affects Parcel J)

NOTE O: General taxes for the year 2016 have been paid in full:In the Amount Of:\$10.88Tax Account No.:357530-0460Levy Code:2195(Affects Parcel K)

LA

#### **END OF SCHEDULE B**

# STG Privacy Notice Stewart Title Companies

#### WHAT DO THE STEWART TITLE COMPANIES DO WITH YOUR PERSONAL INFORMATION?

Federal and applicable state law and regulations give consumers the right to limit some but not all sharing. Federal and applicable state law regulations also require us to tell you how we collect, share, and protect your personal information. Please read this notice carefully to understand how we use your personal information. This privacy notice is distributed on behalf of the Stewart Title Guaranty Company and its title affiliates (the Stewart Title Companies), pursuant to Title V of the Gramm-Leach-Bliley Act (GLBA).

The types of personal information we collect and share depend on the product or service that you have sought through us. This information can include social security numbers and driver's license number.

All financial companies, such as the Stewart Title Companies, need to share customers' personal information to run their everyday business—to process transactions and maintain customer accounts. In the section below, we list the reasons that we can share customers' personal information; the reasons that we choose to share; and whether you can limit this sharing.

| Reasons we can share your personal information.                                                                                                                                                                                                                                                                                                                         | Do we share | Can you limit this sharing?                                                                                                                                                                                                                        |
|-------------------------------------------------------------------------------------------------------------------------------------------------------------------------------------------------------------------------------------------------------------------------------------------------------------------------------------------------------------------------|-------------|----------------------------------------------------------------------------------------------------------------------------------------------------------------------------------------------------------------------------------------------------|
| For our everyday business purposes— to process your<br>transactions and maintain your account. This may include running the<br>business and managing customer accounts, such as processing<br>transactions, mailing, and auditing services, and responding to court<br>orders and legal investigations.                                                                 | Yes         | No                                                                                                                                                                                                                                                 |
| For our marketing purposes— to offer our products and services to you.                                                                                                                                                                                                                                                                                                  | Yes         | No                                                                                                                                                                                                                                                 |
| For joint marketing with other financial companies                                                                                                                                                                                                                                                                                                                      | No          | We don't share                                                                                                                                                                                                                                     |
| <b>For our affiliates' everyday business purposes</b> — information<br>about your transactions and experiences. Affiliates are companies<br>related by common ownership or control. They can be financial and<br>non-financial companies. <i>Our affiliates may include companies with a</i><br><i>Stewart name; financial companies, such as Stewart Title Company</i> | Yes         | No                                                                                                                                                                                                                                                 |
| For our affiliates' everyday business purposes— information about your creditworthiness.                                                                                                                                                                                                                                                                                | No          | We don't share                                                                                                                                                                                                                                     |
| For our affiliates to market to you — For your convenience,<br>Stewart has developed a means for you to opt out from its affiliates<br>marketing even though such mechanism is not legally required.                                                                                                                                                                    | Yes         | Yes, send your first and last name, the email<br>address used in your transaction, your<br>Stewart file number and the Stewart office<br>location that is handling your transaction by<br>email to optout@stewart.com or fax to<br>1-800-335-9591. |
| For non-affiliates to market to you. Non-affiliates are companies<br>not related by common ownership or control. They can be financial<br>and non-financial companies.                                                                                                                                                                                                  | No          | We don't share                                                                                                                                                                                                                                     |

We may disclose your personal information to our affiliates or to non-affiliates as permitted by law. If you request a transaction with a non-affiliate, such as a third party insurance company, we will disclose your personal information to that non-affiliate. [We do not control their subsequent use of information, and suggest you refer to their privacy notices.]

#### SHARING PRACTICES

| How often do the Stewart Title Companies notify me about their practices? | We must notify you about our sharing practices when you request a transaction.                                                                                                                                                                                                                                                                                                  |
|---------------------------------------------------------------------------|---------------------------------------------------------------------------------------------------------------------------------------------------------------------------------------------------------------------------------------------------------------------------------------------------------------------------------------------------------------------------------|
| How do the Stewart Title Companies protect my personal information?       | To protect your personal information from unauthorized access and use, we use security measures that comply with federal law. These measures include computer, file, and building safeguards.                                                                                                                                                                                   |
| How do the Stewart Title Companies collect my personal information?       | <ul> <li>We collect your personal information, for example, when you <ul> <li>request insurance-related services</li> <li>provide such information to us</li> </ul> </li> <li>We also collect your personal information from others, such as the real estate agent or lender involved in your transaction, credit reporting agencies, affiliates or other companies.</li> </ul> |
| What sharing can I limit?                                                 | Although federal and state law give you the right to limit sharing (e.g., opt out) in certain instances, we do not share your personal information in those instances.                                                                                                                                                                                                          |

*Contact us: If you have any questions about this privacy notice, please contact us at:* Stewart Title Guaranty Company, 1980 Post Oak Blvd., Privacy Officer, Houston, Texas 77056

File No.: 01148-62341