East Lake Sammamish Master Plan Trail – South Sammamish Segment B – Phase 1 Contract KC000121

Project No. 1124791

Volume 3 of 3

Contract Plans

February 2021

CONFORMED DRAWINGS Including Addenda Nos.1 through 6



PLANNING DEPT. APPROVAL

BY: ABaty
DATE: 06/10/2021

CITY OF SAMMAMISI DEVELOPMEN

These drawings have been rowith City of Sammamish Clease Stormwater requirements and the requirements as establish Agreement between King Co Sammamish No. C17-0921 Jammamish No. C17-0921 Jamma

DEVELOPMENT REVIEW

These drawings have been reviewed for compliance with City of Sammamish Clearing and Grading and Stormwater requirements and also in accordance with the requirements as established in the Settlement Agreement between King County vs. City of Sammamish No. C17-0921 JCC and King County vs. City of Sammamish No. 17-2-29922-7 SEA and have been deemed ACCEPTABLE. The reviewer accepts no responsibility for any errors and/or omissions made by the preparer of these drawings.

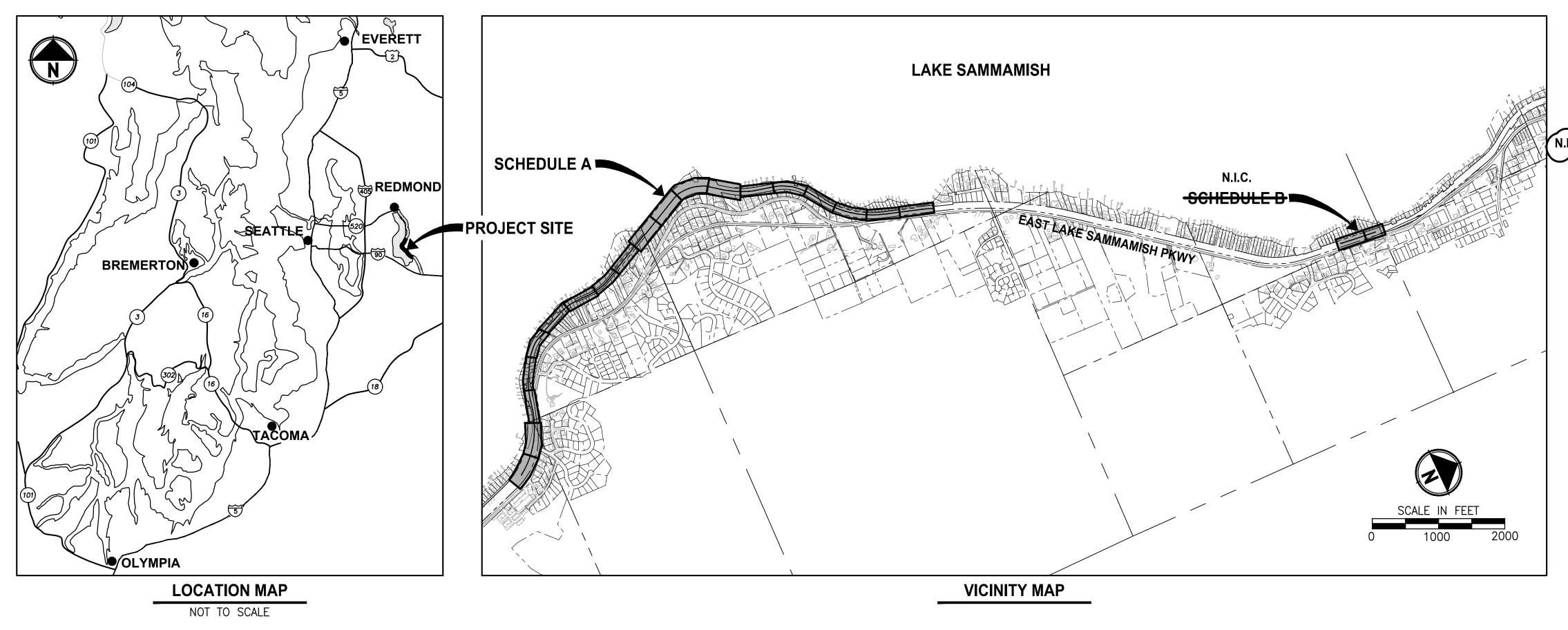
10 June 2021

East Lake Sammamish Master Plan Trail, South Sammamish Segment B

Schedule A: SE 33rd Street to Driveway 9

Schedule B: George Davis Creek NILC.

King County, Washington



MASTER INDEX TO DRAWINGS SE 33RD STREET TO DRIVEWAY 9 | SHEETS 2 TO 160

FROM EACH OTHER

CG2016-03470 SSDP2016-00415

CITY OF SAMMAMISH APPROVAL

10 June 2021

REVISIONS ADDENDUM #1 2/8/21 MT B. PURGANAN CHECKED Y. HO APPROVED

J. BAILEY

ONE INCH AT FULL SCALE IF NOT, SCALE ACCORDINGLY 554-1521-075 P19 T03



CONFORMED DRAWING



EAST LAKE SAMMAMISH MASTER PLAN TRAIL SOUTH SAMMAMISH SEGMENT B - PHASE 1 SAMMAMISH, WA

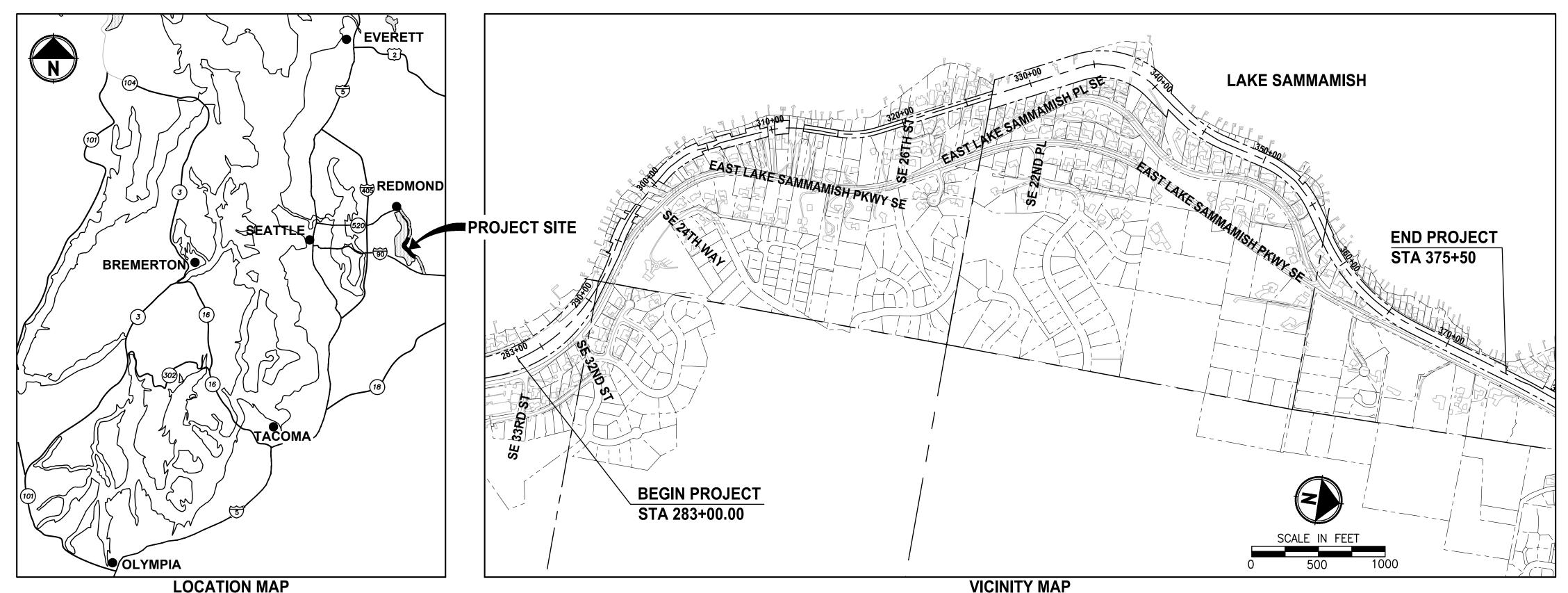
COVER SHEET

1 OF 190

G0

City of Sammamish Page 2 of 191

East Lake Sammamish Master Plan Trail, South Sammamish Segment B - Phase 1 Schedule A: SE 33rd Street to Driveway 9 King County, Washington



VICINITY MAP

RIGHT OF WAY NOTE:

REVISIONS

RIGHT OF WAY LINES SHOWN ARE BASED ON KING COUNTY MAP VAULT SURVEY OF EAST LAKE SAMMAMISH TRAIL, MAP NUMBER 311-99, DATED AUGUST 8TH, 1998, WITH SUBSEQUENT CONVEYANCES AND EASEMENTS BEING UPDATED ACCORDING TO AUDITOR DOCUMENTS OF RECORD.

NOT TO SCALE

PROPERTY INFORMATION:

ONE INCH AT FULL SCALE.

IF NOT, SCALE ACCORDINGLY

554-1521-075 P19 T03

NOVEMBER 2020

PARCEL NUMBERS:

M. TSUN

CHECKED

Y. HO

APPROVED

J. BAILEY

B. PURGANAN

2925069007 (11.13 ACRES) 082406-9214 (9.16 ACRES) 072406-9119 (0.08 ACRE) 072406-9039 (0.22 ACRE) 072406-9040 (0.12 ACRE) 072406-9036 (0.27 ACRE) 406510-0005 (0.48 ACRE) 406510-0011 (0.10 ACRE) 072406-9033 (0.27 ACRE) 322506-9015 (13.79 ACRES) 062406-9013 (15.19 ACRES) 072406-9004 (2.16 ACRES)

PROJECT & SITE INFORMATION:

KING COUNTY PROPOSES TO DEVELOP AN ALTERNATIVE TRANSPORTATION CORRIDOR AND RECREATION TRAIL ALONG 3.5 MILES OF A FORMER RAILROAD CORRIDOR IN THE CITY OF SAMMAMISH, LOCATED BETWEEN SE 33RD ST AND INGLEWOOD HILL ROAD. A GRAVEL INTERIM TRAIL IS CURRENTLY IN OPERATION. PHASE 1 INCLUDES THE SEGMENT FROM SE 33RD STREET TO DRIVEWAY 9.

DISTURBED AREA = 8.0 AC EXISTING IMPERVIOUS AREA = 2.6 AC PROPOSED IMPERVIOUS AREA = 4.3 AC VOLUME OF ESTIMATED FILL = 4.125 CY VOLUME OF ESTIMATED EXCAVATION = 5,110 CY

WRITTEN DESCRIPTION OF THE PROJECT:

THE EXISTING GRAVEL TRAIL WILL BE WIDENED TO 12 FEET AND PAVED WITH 2-FOOT GRAVEL SHOULDERS ON BOTH SIDES.

THE PROPOSED IMPROVEMENTS INCLUDE RETAINING WALLS, DRAINAGE IMPROVEMENTS, FENCE, SIGNS AND MITIGATION FOR IMPACTS TO WETLANDS AND WETLAND AND STREAM BUFFERS.

EXISTING ZONE CLASSIFICATION:

COMMUNITY FACILITIES CF-F

EXISTING SHORELINE ENVIRONMENT DESIGNATION:

CITY OF SAMMAMISH DESIGNATION: SHORELINE RESIDENTIAL

GENERAL PURPOSE OF THIS PROJECT

TO DEVELOP AN ALTERNATIVE TRANSPORTATION CORRIDOR IN A FORMER RAILROAD CORRIDOR.

CONTACT INFORMATION:

KING COUNTY PARKS AND RECREATION DIVISION 201 S. JACKSON, 7TH FLR

719 2ND AVENUE SUITE 200 (206) 394-3700CONTACT: YAMMIE HO, P.E.

ONE-CALL 1 (800) 424-5555

CONTACT: KYLE WONG

(425) 263-5348/(425) 319-4968 CONTACT: JOSEPH FORDON FRONTIER COMMUNICATIONS NW INC.

(425) 261-6342/(425) 210-2870 CONTACT: THOMAS PACEY

(425) 417-9188 CONTACT: DENNIS BOOTH PUGET SOUND ENERGY (GAS)

PUGET SOUND ENERGY (POWER AND POLE)

(425) 449-7410/(425) 463-6550 CONTACT: JEANNÉ COLÉMAN EASTSIDE FIRE/RESCUE

(425) 313-3203

CONTACT: GREG TRYON

CG2016-03470 SSDP2016-00415

PARAMETRIX

SUITE 200

719 2ND AVENUE

SEATTLE, WA 98104

AMERICAN FOREST MANAGEMENT, INC

CITY OF SAMMAMISH APPROVAL CITY OF SAMMAMISH PUBLIC WORKS

DEVELOPMENT REVIEW with City of Sammamish Clearing and Grading and tormwater requirements and also in accordance wi the requirements as established in the Settlement Community Deve Agreement between King County vs. City of mmamish No. C17-0921 JCC and King County v City of Sammamish No. 17-2-29922-7 SEA and have een deemed ACCEPTABLE. The reviewer accepts no responsibility for any errors and/or omissions made by the preparer of these drawings.

10 June 2021

CONFORMED DRAWING



Parametrix ENGINEERING . PLANNING . ENVIRONMENTAL SCIENCES 719 2ND AVENUE, SUITE 200 | SEATTLE, WA 98104 P 206.394.3700 WWW.PARAMETRIX.COM

EAST LAKE SAMMAMISH MASTER PLAN TRAIL SOUTH SAMMAMISH SEGMENT B - PHASE 1 SAMMAMISH, WA

COVER SHEEET

SHEET NO. 2 OF 190

G1

City of Sammamish Page 3 of 191

ABBREVIATIONS:

LOW POINT

MATCH EXISTING

LEFT

LT

REVISIONS

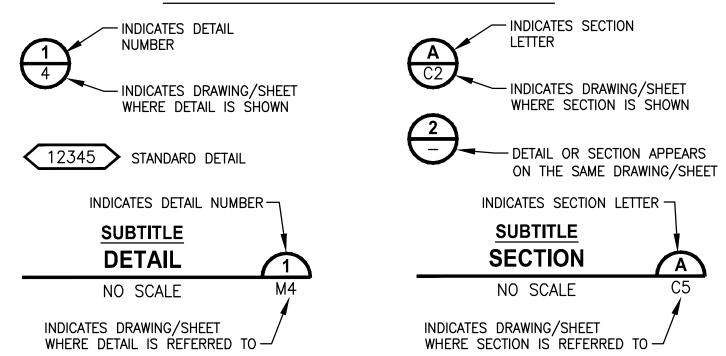
AC	ASBESTOS CEMENT PIPE	MIN	MINIMUM
ACP	ASPHALT CONCRETE PAVEMENT	MON	MONUMENT
ADS	ADVANCED DRAINAGE SYSTEMS	MPE	MEDIUM DENSITY POLYETHYLENE PIPE
APPROX	APPROXIMATE	N	NORTH, NORTHING
BOC	BACK OF CURB	N.I.C.	NOT IN CONTRACT
BTM	ВОТТОМ	NST	NOT STEEPER THAN
BOW	BOTTOM OF WALL	PC	POINT OF CURVE
BVCE	BEGIN VERTICAL CURVE ELEVATION	PE, PEP	POLYETHYLENE PIPE
BVCS	BEGIN VERTICAL CURVE STATION	PT	POINT OF TANGENT
СВ	CATCH BASIN	P/L	PROPERTY LINE
C&G	CURB AND GUTTER	, PRO	PROPOSED
C/L, CL	CENTERLINE	PUD	PUBLIC UTILITY DISTRICT
СО	CLEANOUT	PVC	POLYVINYL CHLORIDE PIPE
СОМ	COMMUNICATION	PVI	POINT OF VERTICAL INTERSECTION
CONC	CONCRETE	PWR	POWER
CORR	CORRUGATED	RCP	REINFORCED CONCRETE PIPE
COS	CITY OF SAMMAMISH	REINF	REINFORCED
CONST	CONSTRUCTION	ROW, R/W	RIGHT-OF-WAY
CMP	CORRUGATED METAL PIPE	RT RT	RIGHT
СР	CONCRETE PIPE	SD	STORM DRAIN
CSTC	CRUSHED SURFACING TOP COURSE	SDMH	STORMWATER MANHOLE
DIA	DIAMETER	SIM	SIMILAR
DI, DIP	DUCTILE IRON PIPE	SEW	STRUCTURAL EARTH RETAINING WALL
Е	EAST, EASTING	SPECS	SPECIFICATIONS
EL	ELEVATION	SPWSD	SAMMAMISH PLATEAU
EOA	EDGE OF ASPHALT	SI WSD	WATER & SEWER DISTRICT
EVCE	END VERTICAL CURB ELEVATION	SS	SANITARY SEWER
EVCS	END VERTICAL CURB STATION	SSFM	SANITARY SEWER FORCE MAIN
EOG	EDGE OF GRAVEL	ST	STEEL
EOP	EDGE OF PAVEMENT	STA	STATION
EX, EXIST	EXISTING	STD	STANDARD
FOC	FACE OF CURB	TEL	TELEPHONE
FL	FLANGE, FLOWLINE	TESC	TEMPORARY EROSION AND SEDIMENT CONTROL
G	GAS	TOW	TOP OF WALL
GB	GRADE BREAK	UD	UNDERDRAIN
GT	GRAVEL TRENCH	TYP	TYPICAL
HDPE	HIGH DENSITY POLYETHYLENE PIPE	W, WTR	WATER
НМА	HOT MIX ASPHALT	WS	WATER SERVICE
ΙE	INVERT ELEVATION	WSDOT	WASHINGTON STATE DEPARTMENT
LF	LINEAR FEET		OF TRANSPORTATION

INDEX TO DRAWINGS				
DWG NO.	SHT NO.	SHEET TITLE		
GENERAL 2 3 4 5 6 7	G1 G2 G3 G4 G5 G6 G7	COVER SHEEET ABBREVIATIONS AND SHEET LIST SHEET INDEX LEGEND SURVEY CONTROL PLAN SURVEY CONTROL PLAN SURVEY CONTROL SCHEDULE		
9 10 11 12 13 14 15 16 17 18 19 20	EX1 EX2 EX3 EX4 EX5 EX6 EX7 EX8 EX9 EX10 EX11 EX12	EXISTING CONDITIONS PLAN		
TYPICAL CROSS SECTIONS 21 22	CS1 CS2	TYPICAL CROSS SECTIONS TYPICAL CROSS SECTIONS		
SITE PREPARATION 23 24 25 26 27 28 29 30 31 32 33 34	SP1 SP2 SP3 SP4 SP5 SP6 SP7 SP8 SP9 SP10 SP11 SP12	SITE PREPARATION PLAN		
TESC 35 36 37 38 39 40 41 42 43 44 45	TE1 TE2 TE3 TE4 TE5 TE6 TE7 TE8 TE9 TE10 TE11 TE12	TESC PLAN		
TESC DETAILS 47	TD1	TESC DETAILS		
TRAIL PLAN & PROFILE 48 49 50 51 52 53 54 55 56 57 58 59 60 61 62 63 64 65 66	AL1 AL2 AL3 AL4 AL5 AL6 AL7 AL8 AL9 AL10 AL11 AL12 AL13 AL14 AL15 AL14 AL15 AL16 AL17 AL18 AL19	PLAN AND PROFILE		

INDEX TO DRAWINGS (CONTINUED)				
DWG NO.	SHT NO.	SHEET TITLE		
UTILITY AND DRAINAGE 67 68 69 70 71 72 73 74 75 76 77 88 79 80 81	UT1 UT2 UT3 UT4 UT5 UT6 UT7 UT8 UT9 UT10 UT11 UT12 UT13 UT14 UD1	UTILITY AND DRAINAGE PLAN UTILITY DETAILS		
STORM DRAIN PROFILES 82 83 84 85 86 87 88 89 90	SD1 SD2 SD3 SD4 SD5 SD6 SD7 SD8 SD9	STORM DRAIN PROFILES AND SECTIONS		
DRAINAGE DETAILS 91 92 93	DD1 DD2 DD3	DRAINAGE DETAILS DRAINAGE DETAILS DRAINAGE DETAILS		
DRIVEWAY PLAN AND PROFILE 94 95 96 97 98 99 100 101	DP1 DP2 DP3 DP4 DP5 DP6 DP7 DP8	DRIVEWAY PLAN AND PROFILE		
WALL PROFILES 102 103 104 105 106 107	WP1 WP2 WP3 WP4 WP5 WP6	WALL PROFILES WALL PROFILES WALL PROFILES WALL PROFILES WALL PROFILES WALL PROFILES		
WALL DETAILS 108 109 110	WD1 WD2 WD3	STRUCTURAL EARTH WALL DETAILS STRUCTURAL EARTH WALL DETAILS STRUCTURAL EARTH WALL SCHEDULE		
STRUCTURE 111 112 113 114 115 116 117 118 119 120 121	S1 S2 S3 S4 S5 S6 S7 S8 S9 S10 S11	WALL #3A SOLDIER PILE WALL WALL #3A SOLDIER PILE WALL WALL #3C SOLDIER PILE WALL WALL #6 SOLDIER PILE WALL WALL #6 SOLDIER PILE WALL SOLDIER PILE WALL DETAILS SOLDIER PILE WALL DETAILS SOLDIER PILE WALL DETAILS SOLDIER PILE WALL DETAILS CIP CONCRETE STAIR DETAILS CIP CONCRETE STAIR DETAILS		

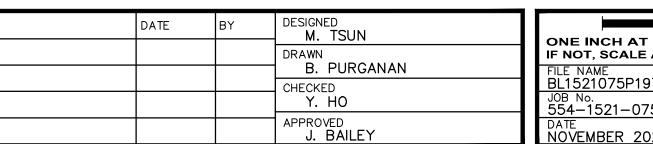
INDEX TO DRAWINGS (CONTINUED)			
DWG NO.	SHT NO.	SHEET TITLE	
PAVEMENT MARKING & SIGNING 122 123 124 125 126 127 128 129 130 131 132 133	PS1 PS2 PS3 PS4 PS5 PS6 PS7 PS8 PS9 PS10 PS11 PS12 PS13	PAVEMENT MARKING AND SIGNING PLAN SI	
MISCELLANEOUS DETAILS 135 136 137 138 139 140 141 142 143	MD1 MD2 MD3 MD4 MD5 MD6 MD7 MD8 MD9	MISCELLANEOUS DETAILS	
LANDSCAPE 144 145 146 147 148 149 150 151 152 153 154 155 156	LA1 LA2 LA3 LA4 LA5 LA6 LA7 LA8 LA9 LA10 LA11 LA12 LA13	LANDSCAPE PLAN	
MITIGATION DETAILS AND NOTES 157 158 159 160	LD1 LD2 LD3 LD4	PLANTING DETAILS PLANTING SCHEDULE MITIGATION NOTES MITIGATION NOTES	

DETAIL AND SECTION DESIGNATION



	CITY OF SAMMAMISH APPROVAL				
		CITY OF SAMMAMISH PUBLIC WORKS DEVELOPMENT REVIEW			
PLANNING DEPT. APPROVAL		These drawings have been reviewed for compliance			
BY: ABaty DATE: 06/10/2021		with City of Sammamish Clearing and Grading and Stormwater requirements and also in accordance with the requirements as established in the Settlement			
	Community Deve	Agreement between King County vs. City of Sammamish No. C17-0921 JCC and King County vs. City of Sammamish No. 17-2-29922-7 SEA and have			
,		been deemed ACCEPTABLE. The reviewer accepts no responsibility for any errors and/or omissions made by the preparer of these drawings.			
		10 June 2021			
		I COULD LOLI			

CONFORMED DRAWING



WELDED WIRE MESH

ONE INCH AT FULL SCALE. IF NOT, SCALE ACCORDINGLY FILE NAME BL1521075P19T03G-02 JOB No. 554-1521-075 P19 T03 NOVEMBER 2020





PROJECT NAME EAST LAKE SAMMAMISH **MASTER PLAN TRAIL** SOUTH SAMMAMISH SEGMENT B - PHASE 1 SAMMAMISH, WA

ABBREVIATIONS AND SHEET LIST

SHEET NO. 3 OF 190

