



April 2010

NEPA/SEPA Final Environmental Impact Statement

VOLUME II: Plan Sheets

East Lake Sammamish Master Plan Trail

Prepared for:

Federal Highway Administration, Washington State Department of Transportation, and King County Facilities Management Division







Volume II Contents

Corridor Alternative Plan Sheet Cross-reference

Portions of East B Alternative Closed to the Public

Index Map

Corridor Alternative Plan Sheets

East Alternatives Plan Sheets

Typical Trail Cross-sections

Corridor Alternative Plan Sheet Cross-reference

Corridor Alternative Plan Sheet Cross-reference

Feature	Sheet Number	
Streets		
• SR 520	39	
• I-90	1	
NE 70 th Street	38	
NE 65 th Street	37	
Inglewood Hill Road	25	
Louis Thompson Road	23	
East Lake Sammamish Place	16, 17, 18	
• SE 33 rd Street	13	
• 212 th Way SE	10	
• SE 43 rd Way	8	
• SE 51 st Street	5	
 NW Sammamish Road/SE 56th Street 	4	
• SE 62 nd Street	2, 3	
NW Gilman Boulevard	1	
Streams		
Bear Creek	39	
Ebright Creek	22	
George Davis Creek	24	
Laughing Jacobs Creek	8	
Many Springs Creek	9	
North Fork Issaquah Creek	2	
Pine Lake Creek	19	
• Tributary #0143A	34	
• Tributary #0143B	31	
• Tributary #0143D, Tributary #0143E	30	
• Tributary #0143F, Tributary #0143G	29	
Tributary #0143H	28	
• Tributary #0143I, Tributary #0143J	27	
• Tributary #0143K	26	
• Tributary #0143L	25	
• Tributary #0143M	28	
• Tributary #0150A	21	

	Feature	Sheet Number	
Strea	Streams (continued)		
•	Tributary #0155	20	
•	Tributary #0163	10	
•	Zaccuse Creek	22	
Wetla	Wetlands		
•	1A	8	
•	2A	8	
•	3A, 3C	8	
•	3B, 3D, 3E	8, 9	
•	4A, 4G	5, 6	
•	4B	6	
•	4D	6, 7	
•	4E	6, 7, 8	
•	4F	8	
•	5A, 5B	4, 5	
•	6A, 6B	4	
•	7A	3	
•	8A	2, 3	
•	8B, 8C	3	
•	9A, 9B	2	
•	10A, 10B	2	
•	12A	10, 11	
•	13A	9, 10	
•	14A, 14B, 14C	9	
•	15A, 15C	15, 16	
•	15B	15	
•	18C	16	
•	19A, 19B	17	
•	20B	18	
•	21A, 21B, 21C, 21D	18	
•	22A	19	
•	22B	18	
•	22C/D	19	
•	23A, 23B, 23C	19	
•	24A, 24B	19, 20	
•	24C, 24D	20	

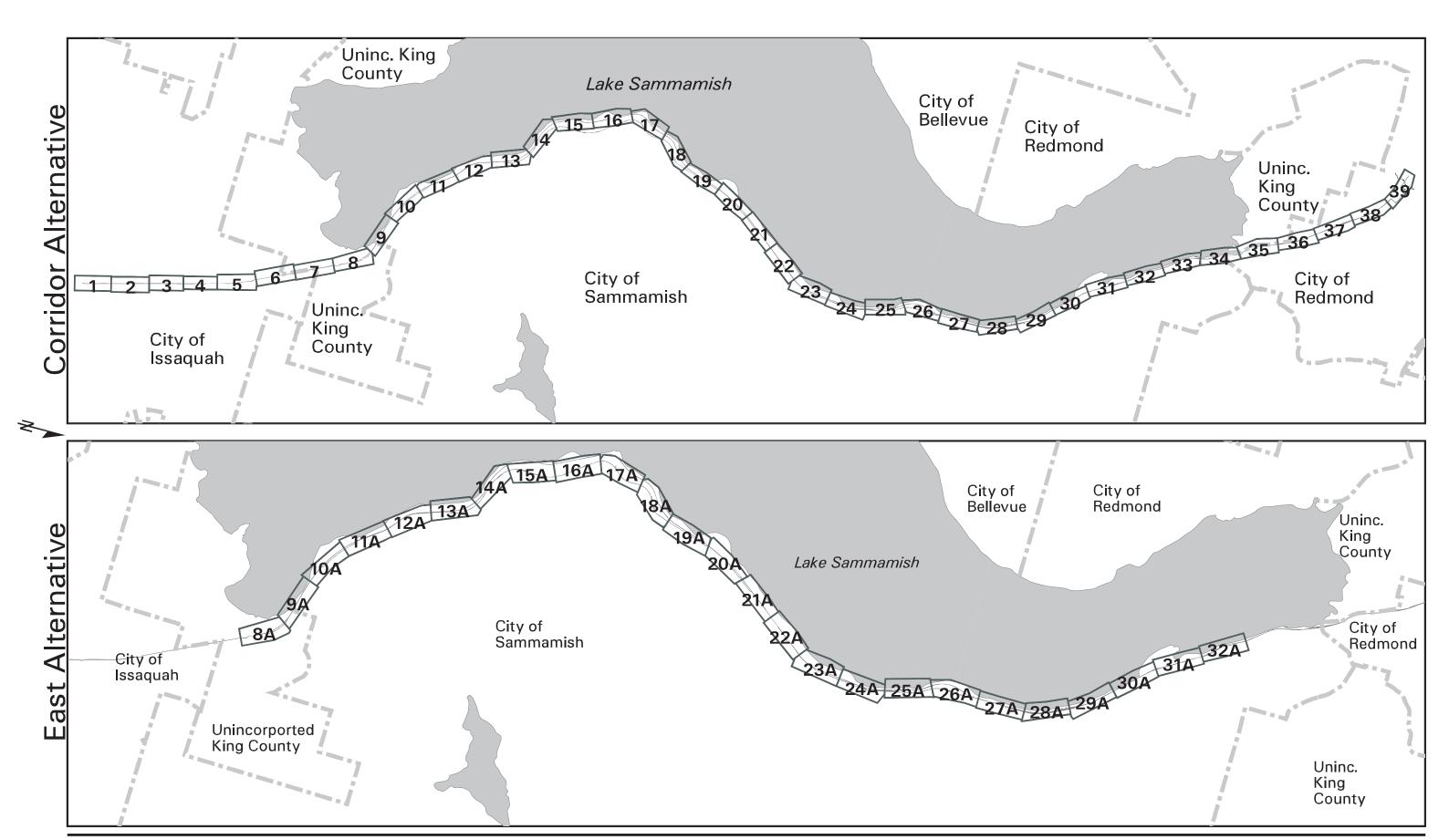
Feature	Sheet Number		
Wetlands (continued)			
• 25A, 25B	21		
• 25C, 25D	21, 22		
• 25F	22		
• 26A	22		
• 26B	23		
• 26C	22, 23		
• 27A	23		
• 28A	24		
• 28B	23		
• 29B	24		
• 29C	24		
• 30B	25		
• 31A, 31C	27		
• 31D	26		
• 32A, 32B	30		
• 33A, 33B	31, 32		
• 34A	34, 35, 36		
• 34B	34, 35		
• 34D	35		
• 34E	34		
• 34F, 34G	33		
• 34H	33, 34		
Restrooms/Parking			
• East Lake Sammamish Parkway and SE 33 rd Street	13		
East Lake Sammamish Parkway and Inglewood Hill Road	25, 26		
 Parking between NE 65th and NE 70th Streets 	37, 38		

Portions of East B Alternative Closed to the Public

East B Alternative Portions of the Interim Use Trail to be Closed to the Public

Approximate Stations (Sta _{EAST})		Figure	
From	То	Figure	
204	212	8A, 9A	
232	245	10A, 11A	
276	376	13A, 14A, 15A, 16A, 17A, 18A, 19A	
385	396	20A, 21A	
428	479	23A, 24A, 25A, 26A	
550	567	31A, 32A	






Corridor Alternative Plan Sheets

CERTIFICATION

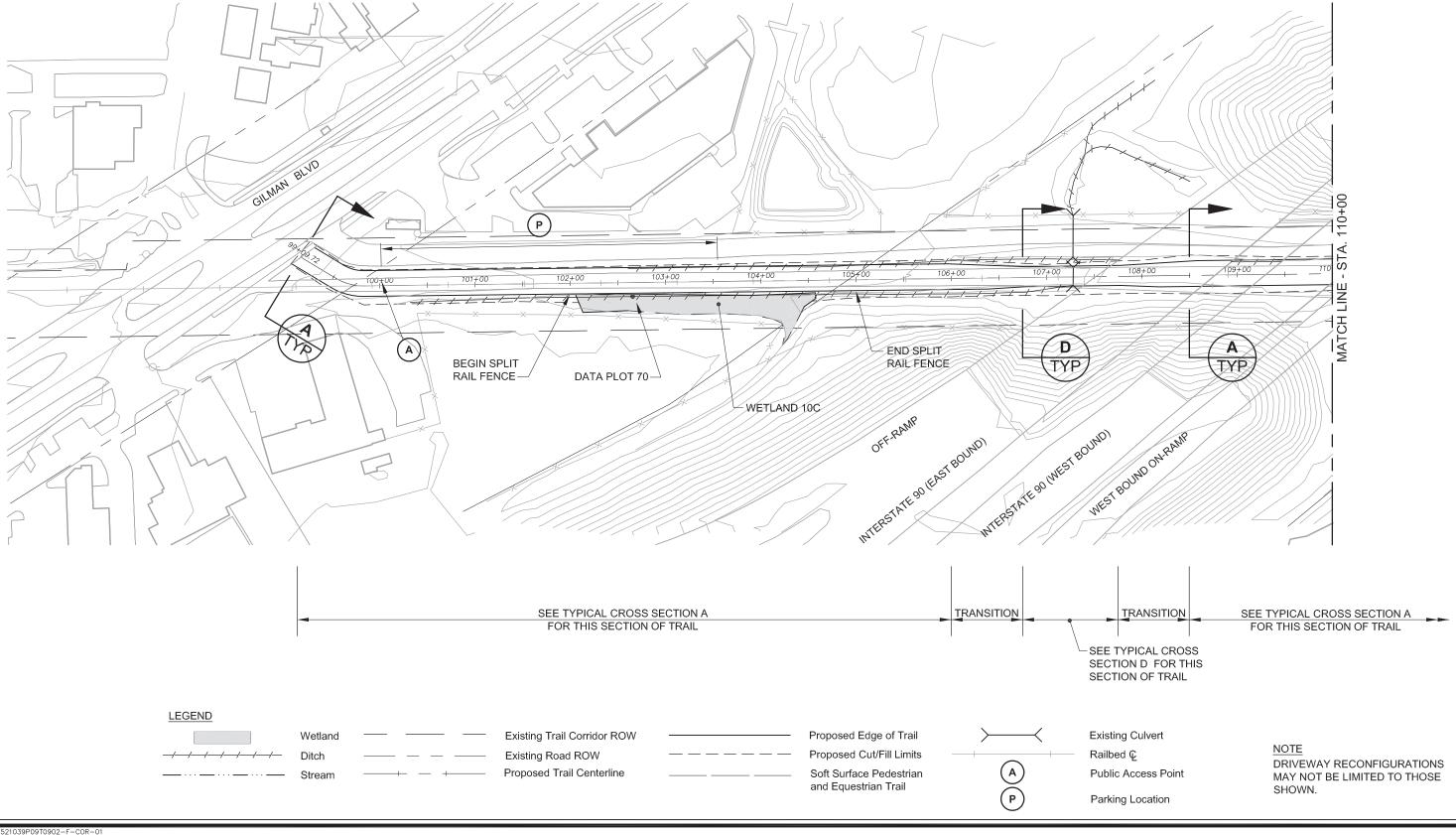
The technical material and data contained in this document were prepared under the supervision and direction of the undersigned, whose seal, as a professional engineer licensed to practice as such, is affixed below.



Prepared by Yammie Ho, P.E.

Checked by Happy Longfellow, P.E.

Approved by Jenny Bailey



FILE: K1521039P09T0902-F-COR-0 DATE: 05/27/05 10:51am

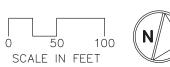
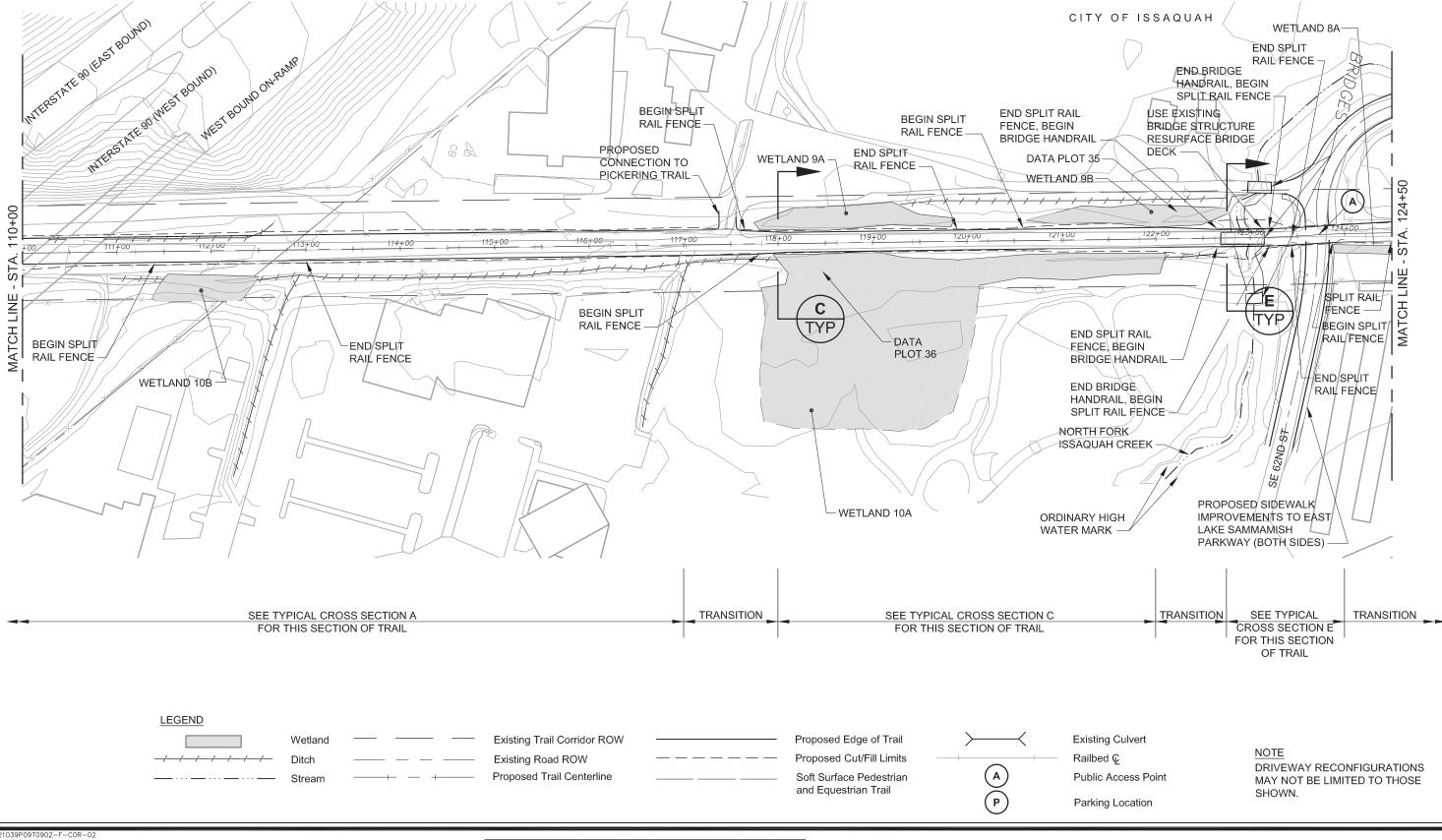


Figure 1
Corridor Alternative
East Lake Sammamish Trail Master Plan



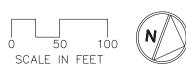
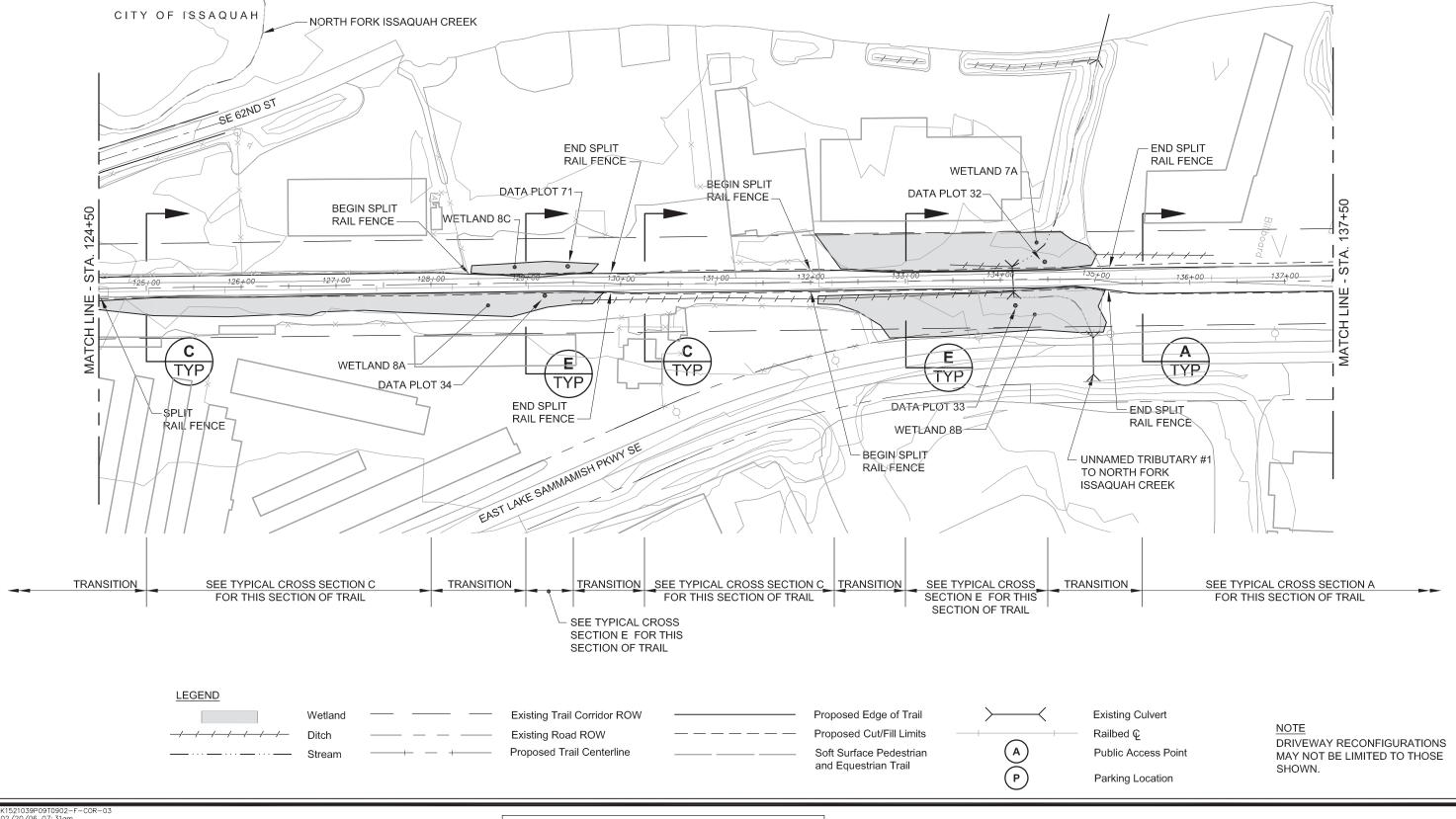


Figure 2 **Corridor Alternative** East Lake Sammamish Trail Master Plan



DATE: 02/20/06 07:31am

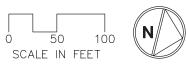
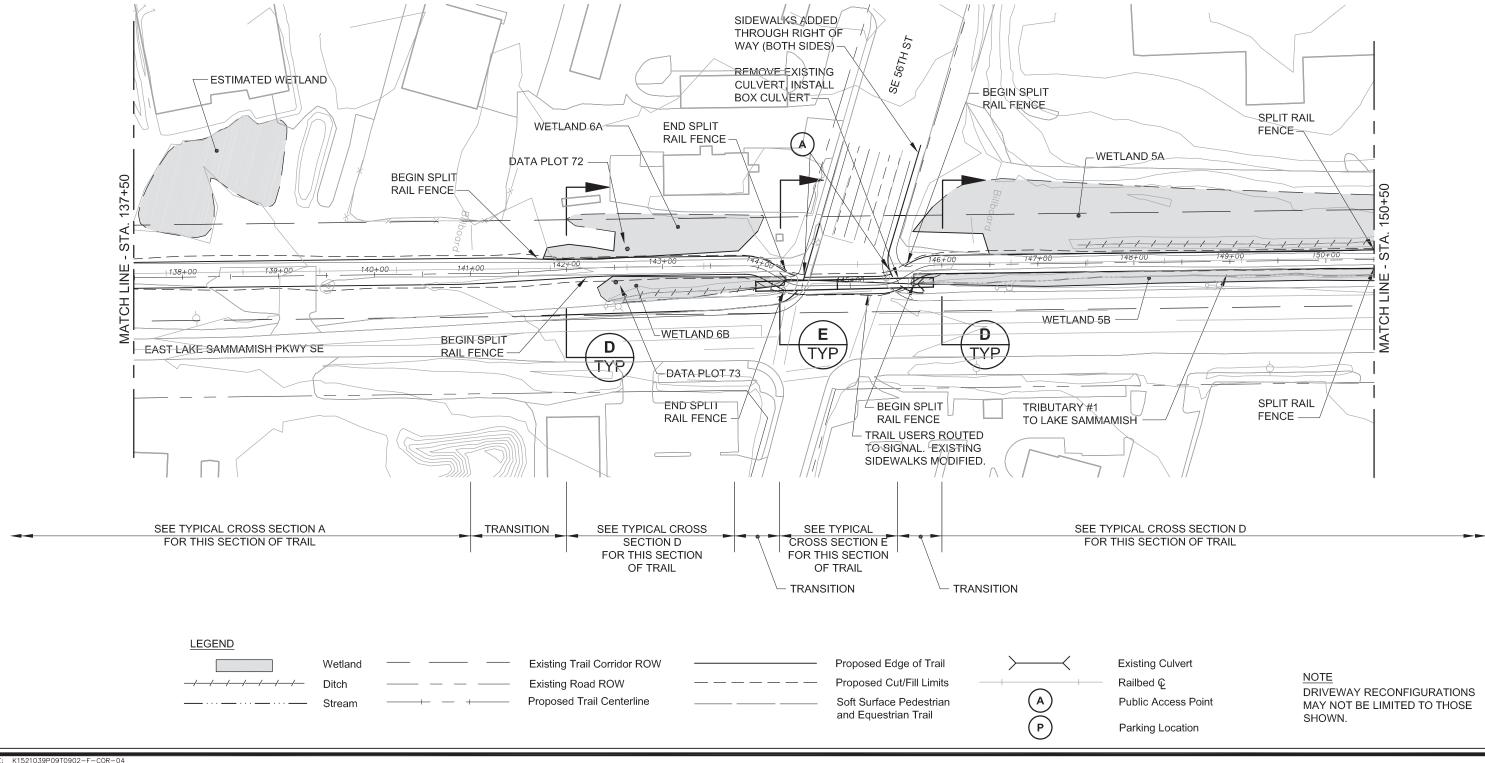


Figure 3
Corridor Alternative
East Lake Sammamish Trail Master Plan



DATE: 02/20/06 07:35am

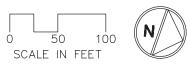
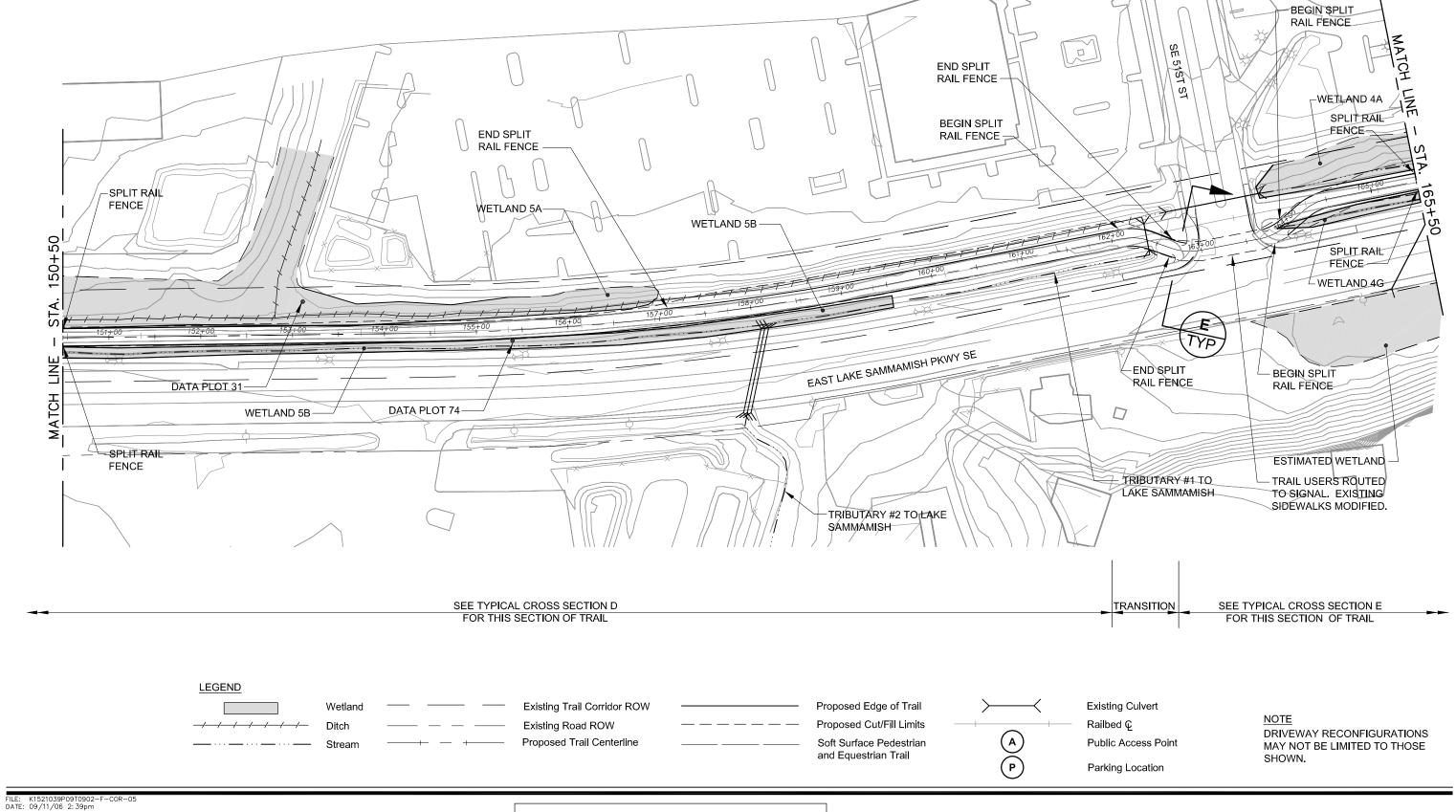


Figure 4
Corridor Alternative
East Lake Sammamish Trail Master Plan



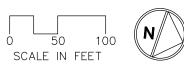
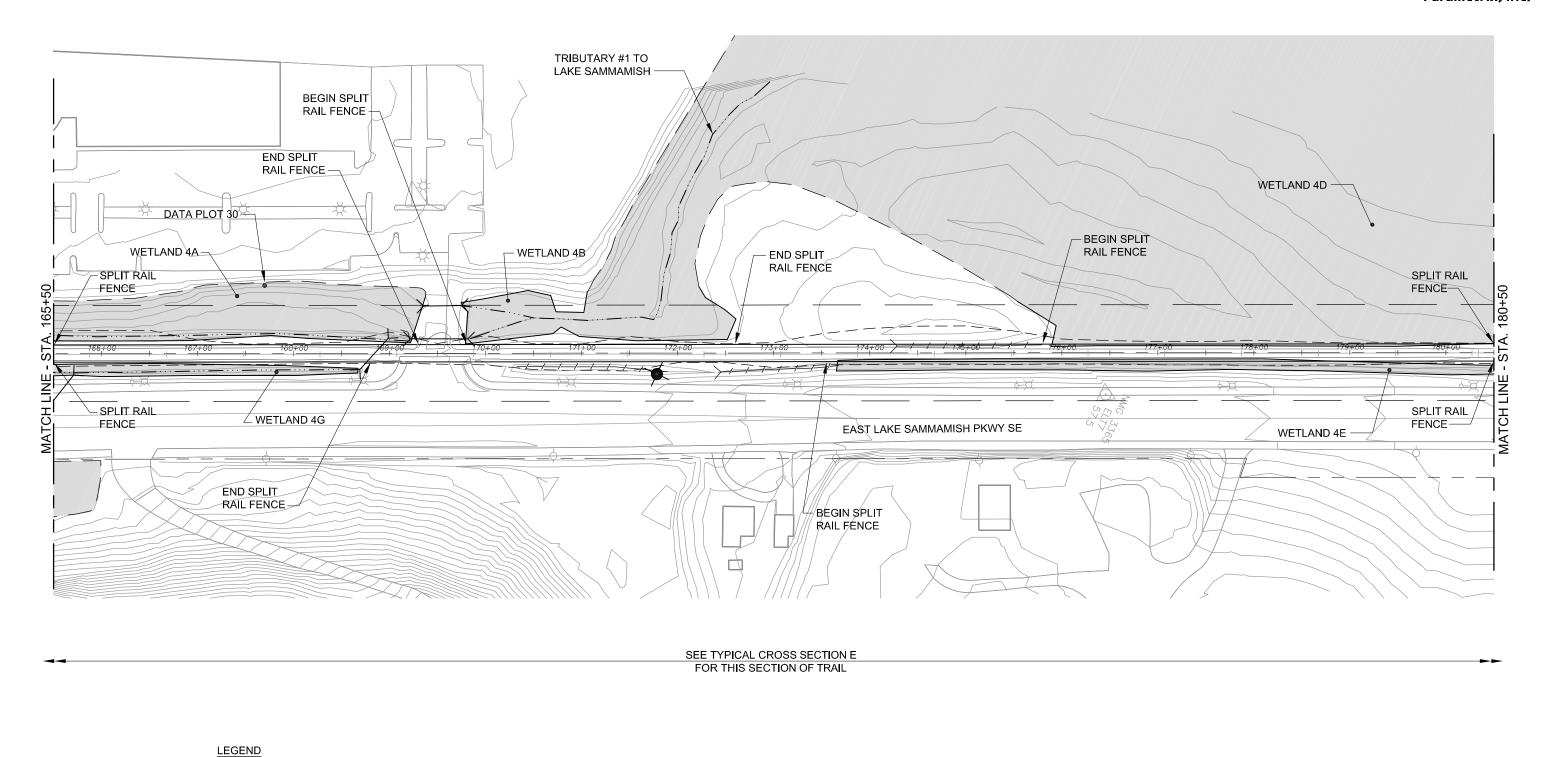


Figure 5 **Corridor Alternative** East Lake Sammamish Trail Master Plan



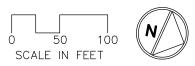
Proposed Edge of Trail

Proposed Cut/Fill Limits

Soft Surface Pedestrian

and Equestrian Trail

FILE: K1521039P09T0902-F-COR-06 DATE: 09/11/06 3:00pm



Wetland

Stream

DRAFT Alignment DRAFT EIS October 2006

Existing Trail Corridor ROW

Proposed Trail Centerline

Existing Road ROW

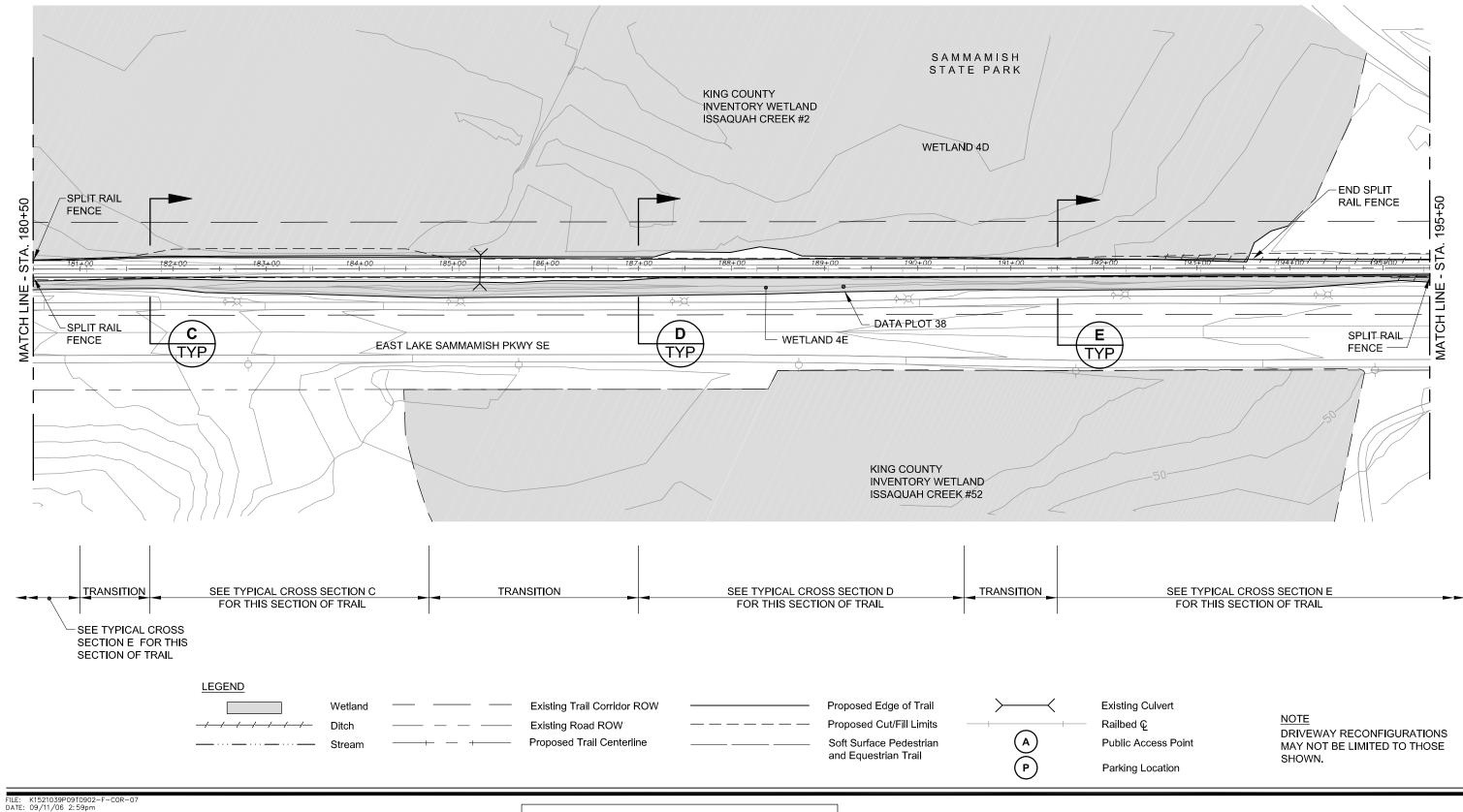
DRIVEWAY RECONFIGURATIONS MAY NOT BE LIMITED TO THOSE SHOWN.

Existing Culvert

Public Access Point

Parking Location

Railbed ©




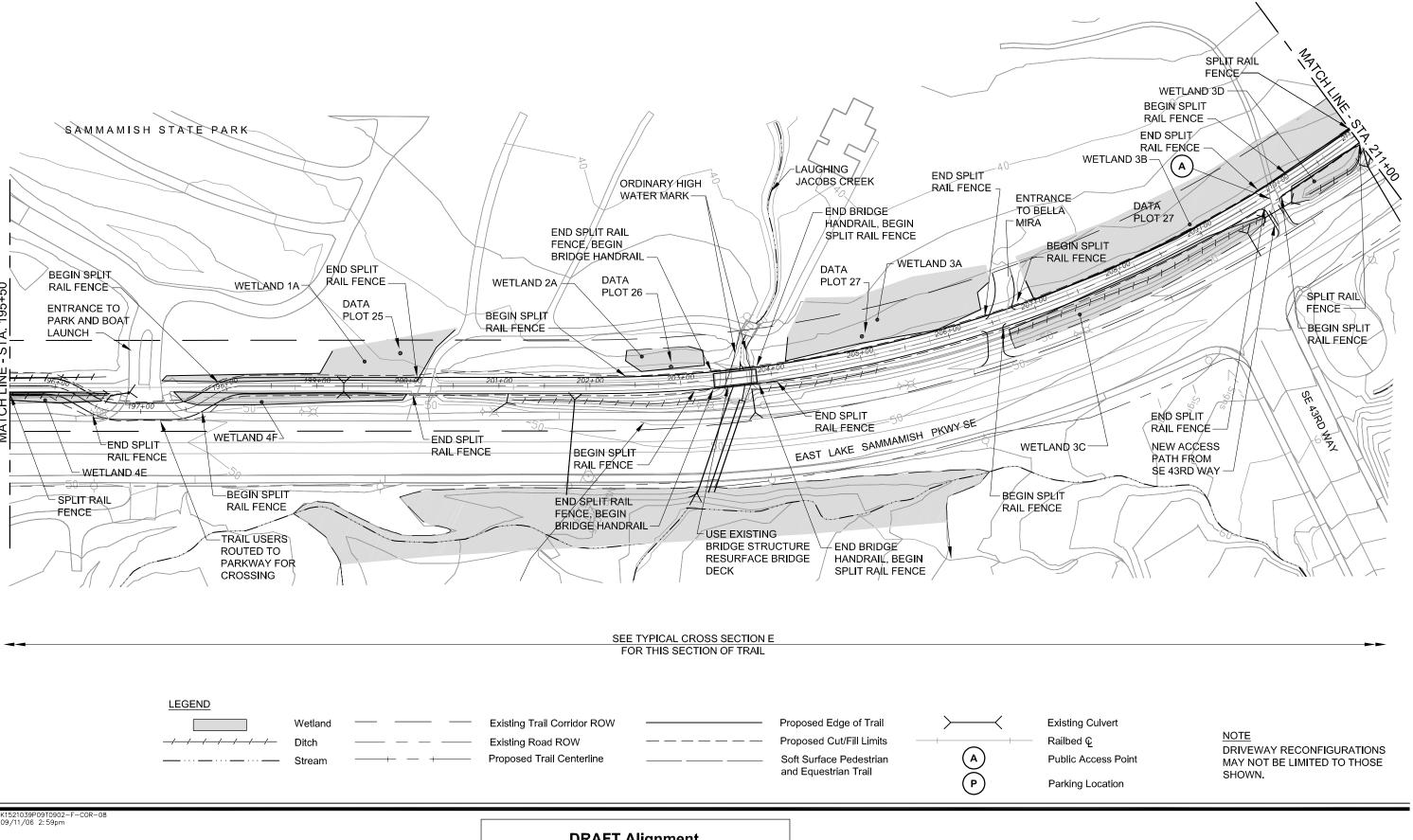
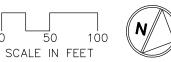


Figure 7 **Corridor Alternative** East Lake Sammamish Trail Master Plan



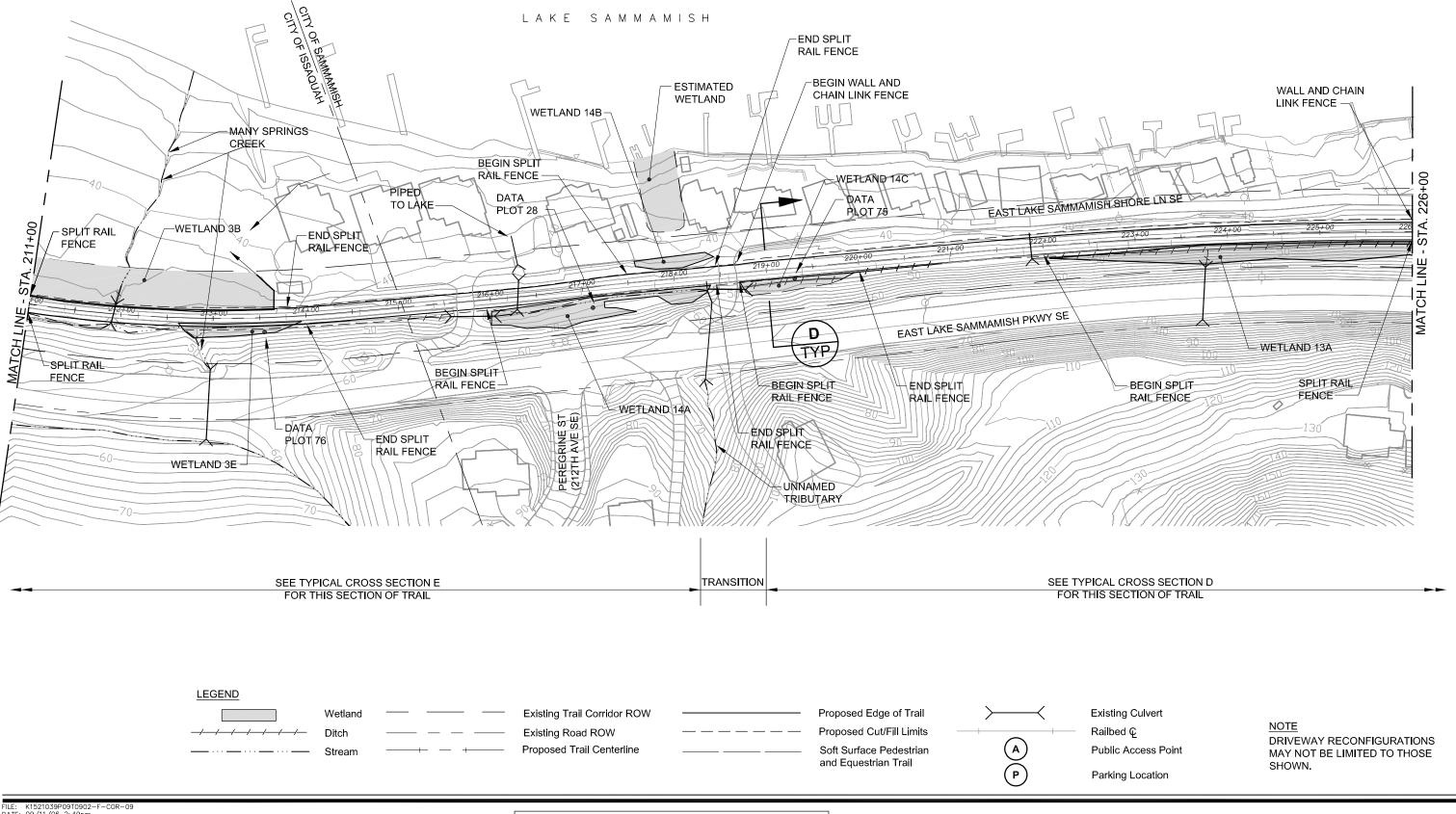
FILE: K1521039P09T0902-F-COR-08 DATE: 09/11/06 2:59pm



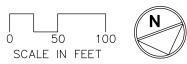
DRAFT Alignment DRAFT EIS October 2006

Figure 8 **Corridor Alternative** East Lake Sammamish Trail Master Plan

Parametrix, Inc.



FILE: K1521039P09T0902-F-COR-09 DATE: 09/11/06 2:49pm



DRAFT Alignment DRAFT EIS October 2006

Figure 9 **Corridor Alternative** East Lake Sammamish Trail Master Plan

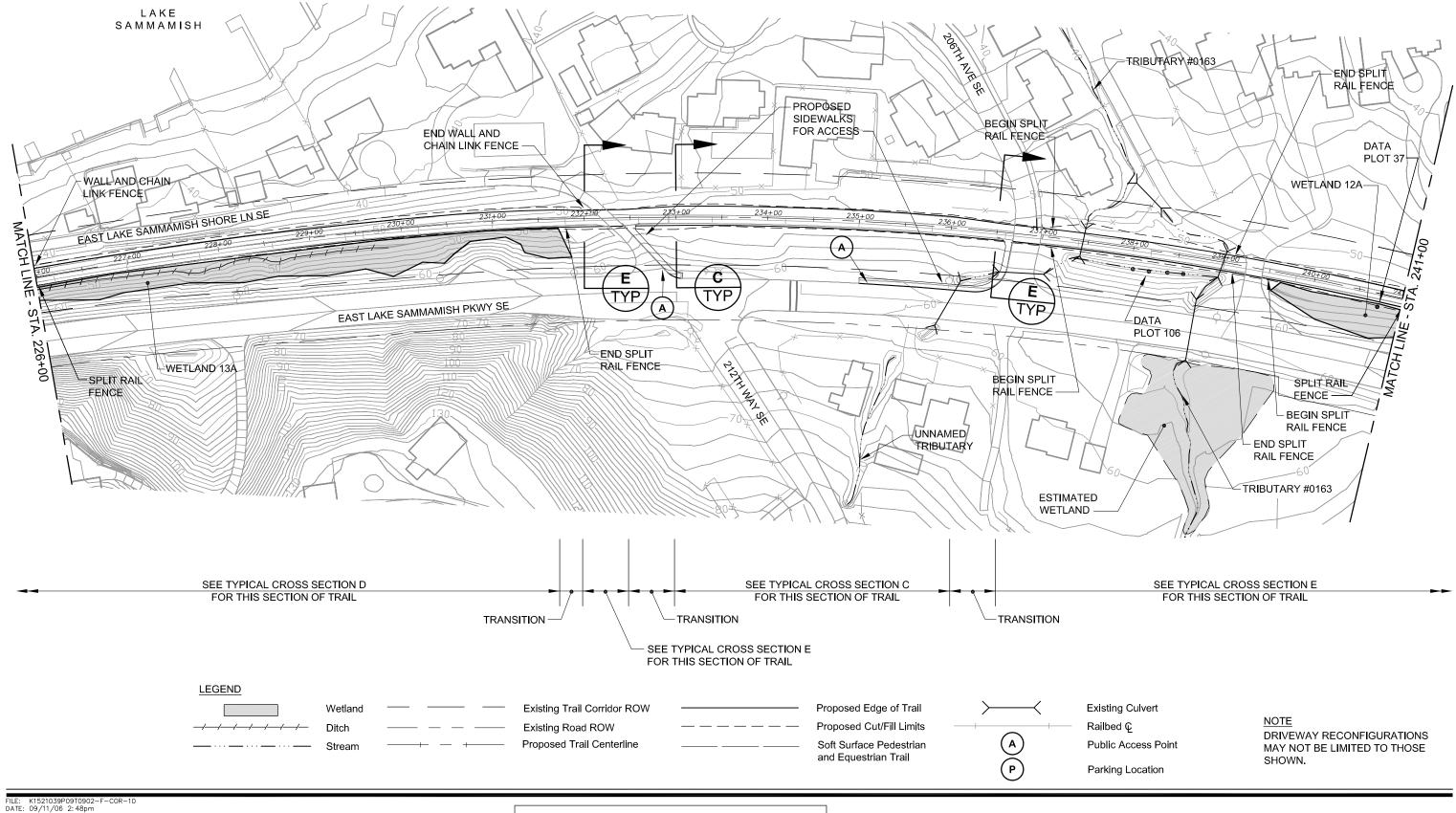
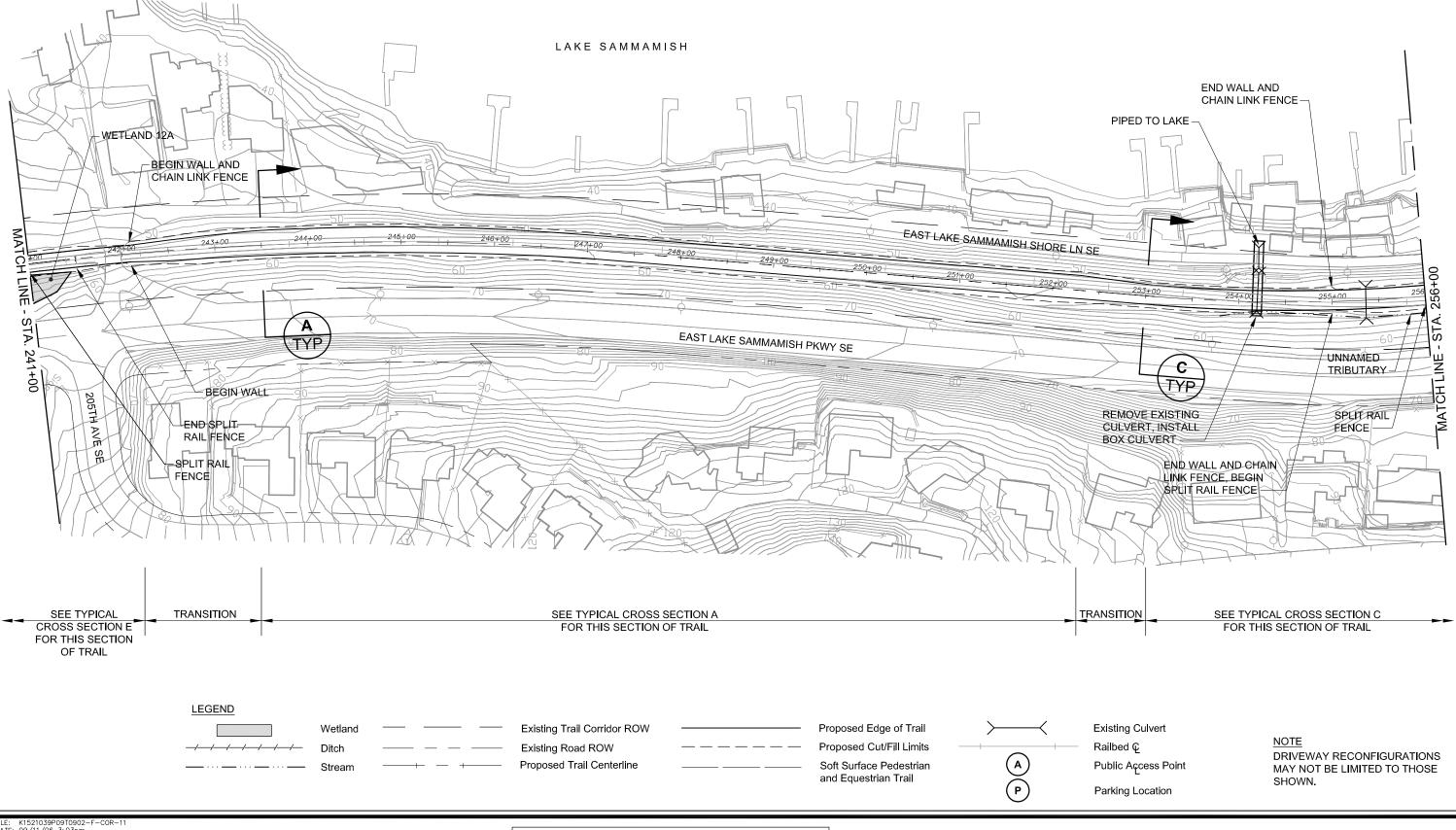




Figure 10 **Corridor Alternative** East Lake Sammamish Trail Master Plan




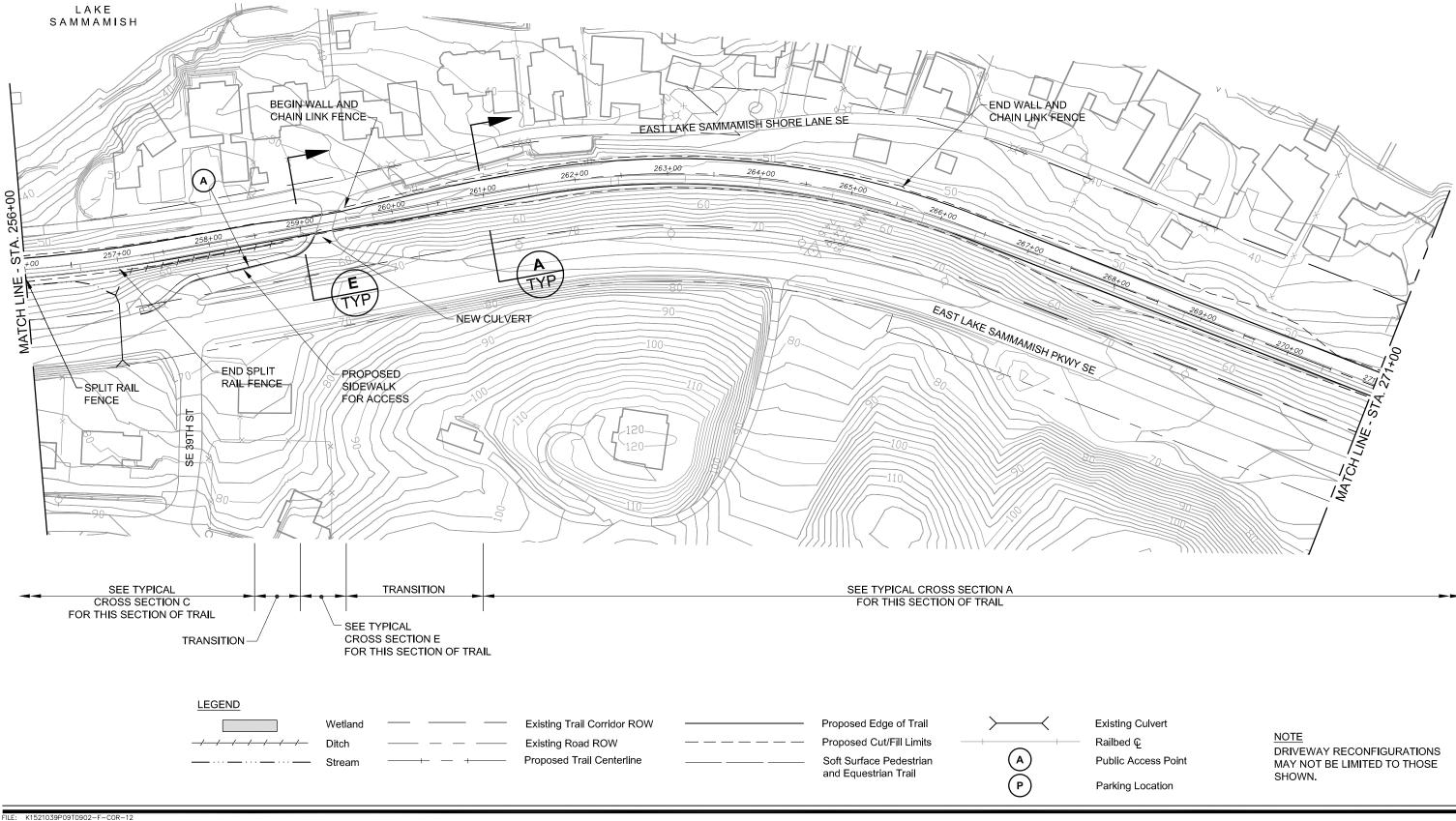


Figure 11 **Corridor Alternative** East Lake Sammamish Trail Master Plan



FILE: K1521039P09T0902-F-COR-DATE: 09/11/06 3:07pm

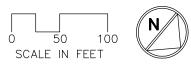
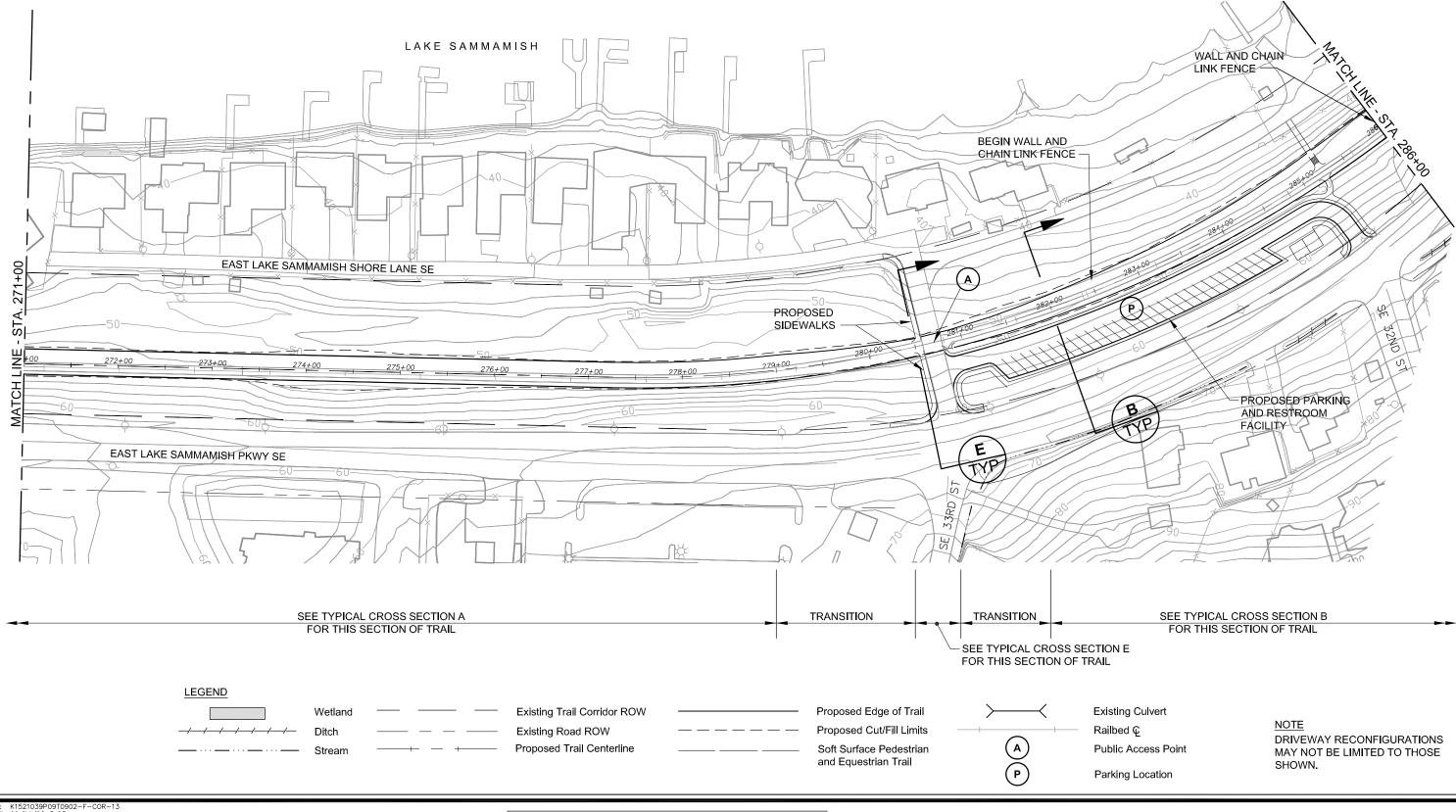


Figure 12 Corridor Alternative East Lake Sammamish Trail Master Plan



FILE: K1521039P09T0902-F-COR-13 DATE: 09/11/06 3:05pm

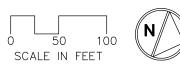
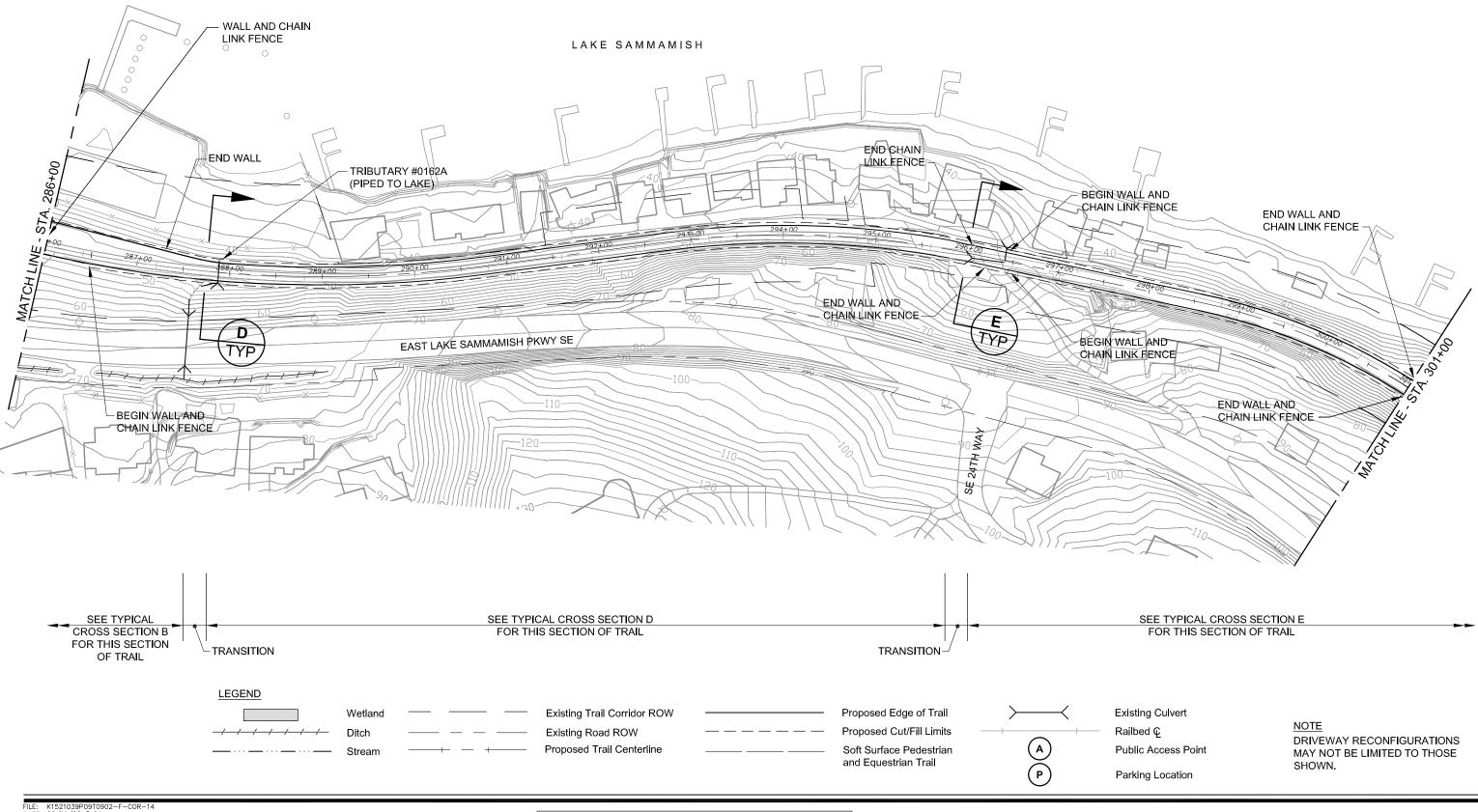


Figure 13 **Corridor Alternative** East Lake Sammamish Trail Master Plan



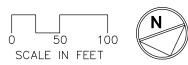
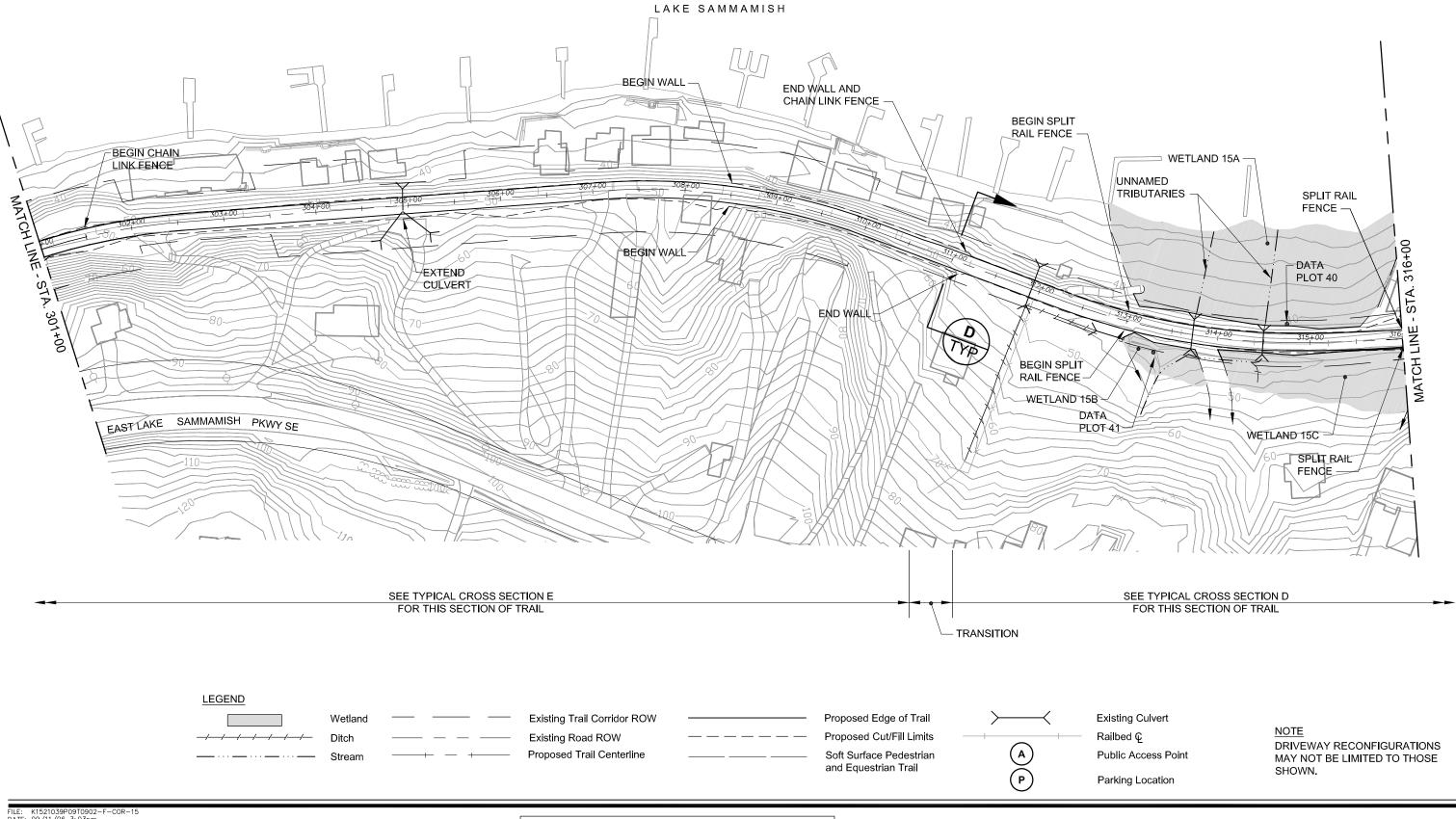


Figure 14 **Corridor Alternative** East Lake Sammamish Trail Master Plan




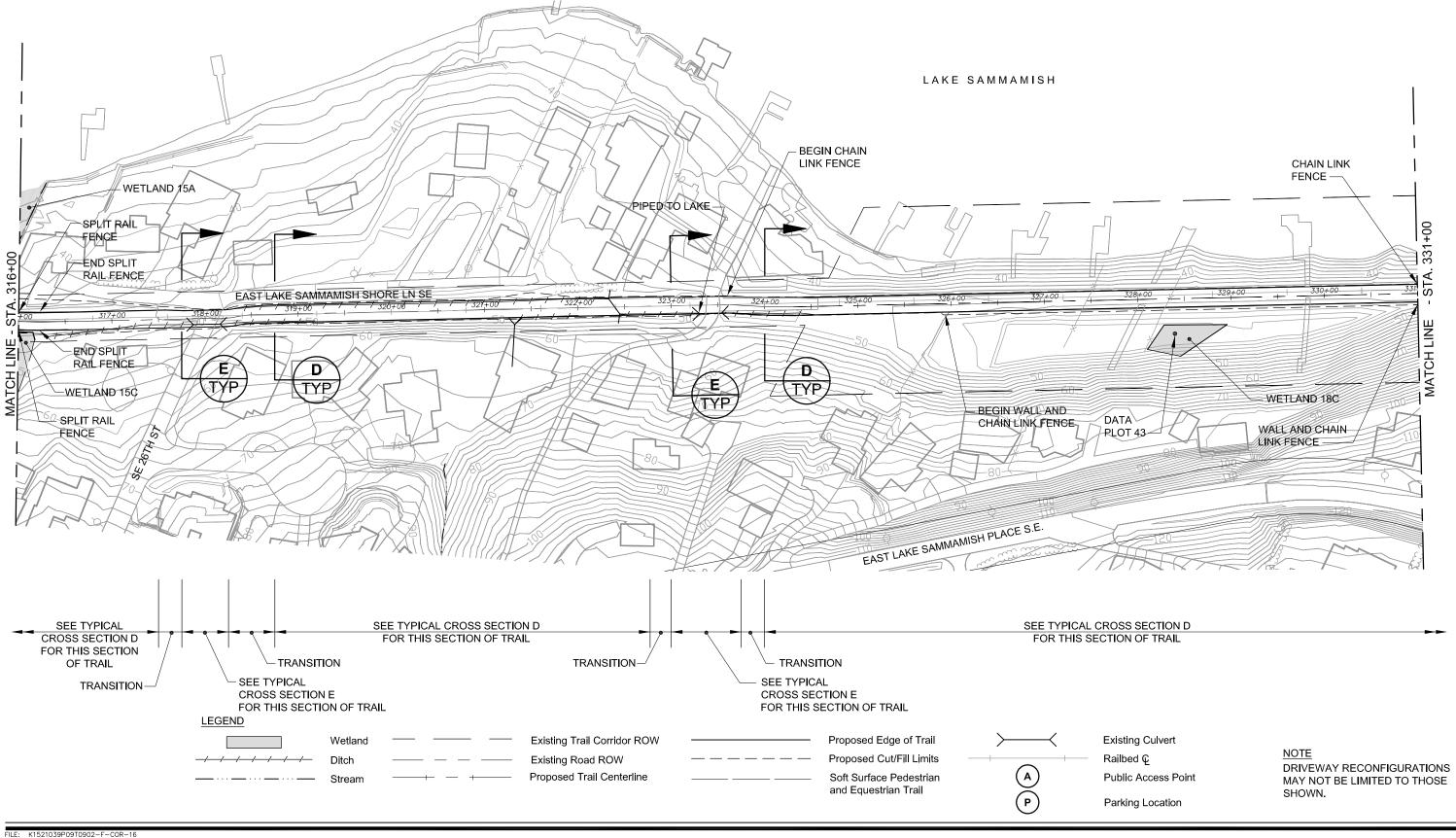


Figure 15 **Corridor Alternative** East Lake Sammamish Trail Master Plan



FILE: K1521039P09T0902-F-COR-16 DATE: 09/11/06 3:12pm

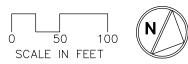
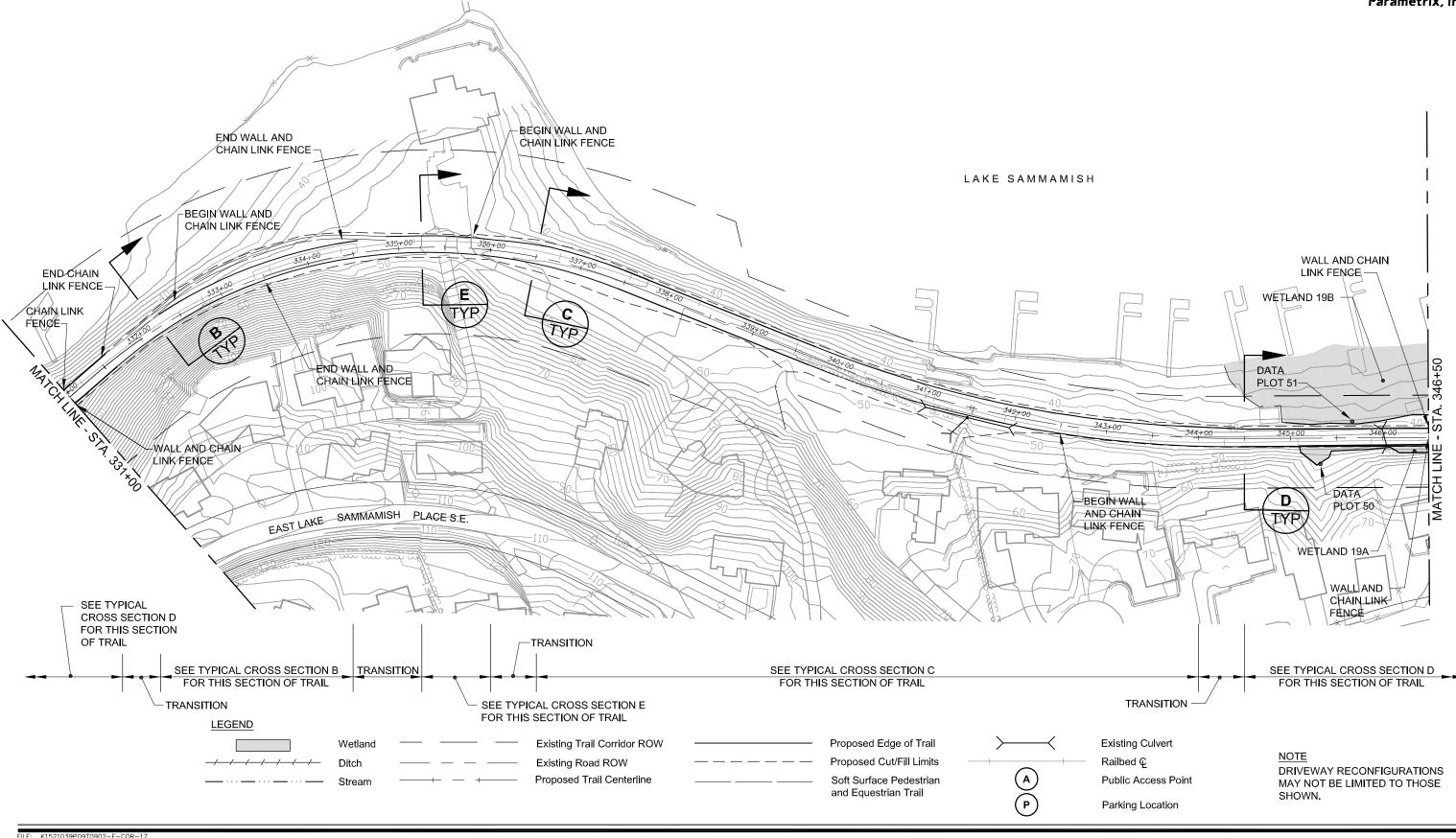
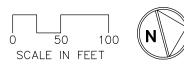


Figure 16 **Corridor Alternative** East Lake Sammamish Trail Master Plan

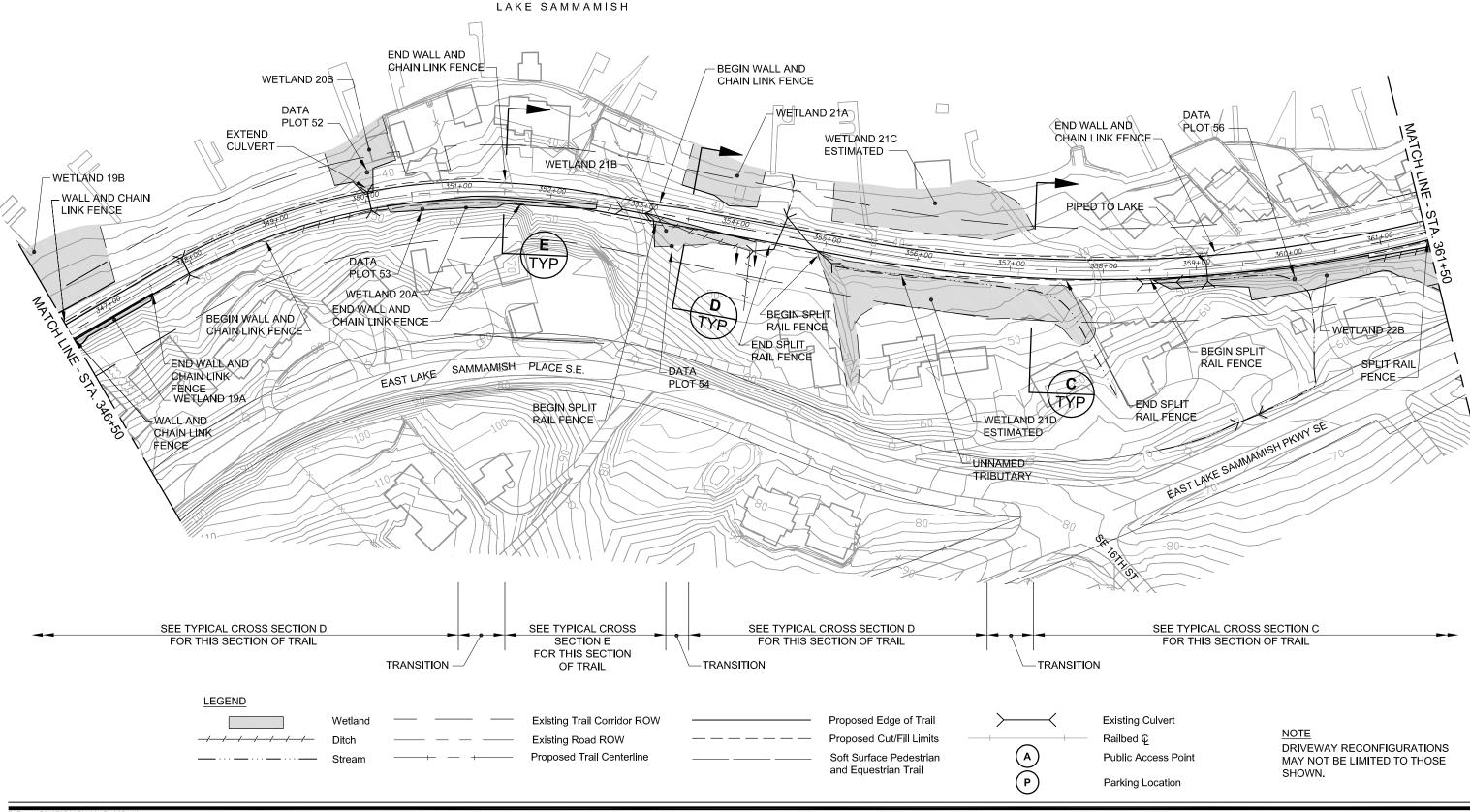


FILE: K1521039P09T0902-F-COR-17 DATE: 09/11/06 3:11pm



DRAFT Alignment DRAFT EIS October 2006

Figure 17 Corridor Alternative East Lake Sammamish Trail Master Plan



FILE: K1521039P09T0902-F-COR-18 DATE: 09/11/06 3:10pm

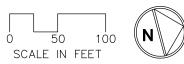
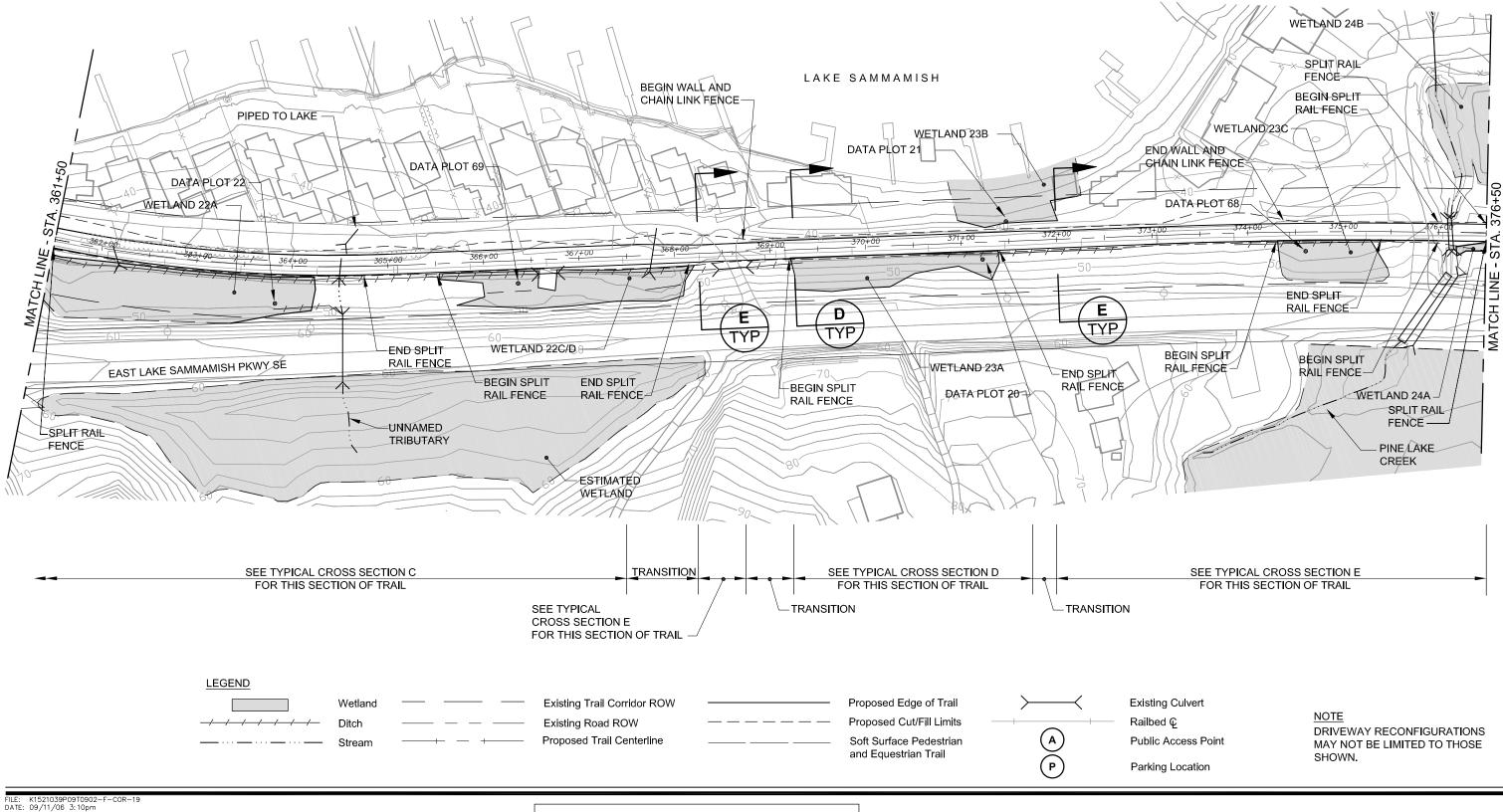


Figure 18 Corridor Alternative East Lake Sammamish Trail Master Plan



DATE: 09/11/06 3:10pm

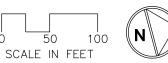
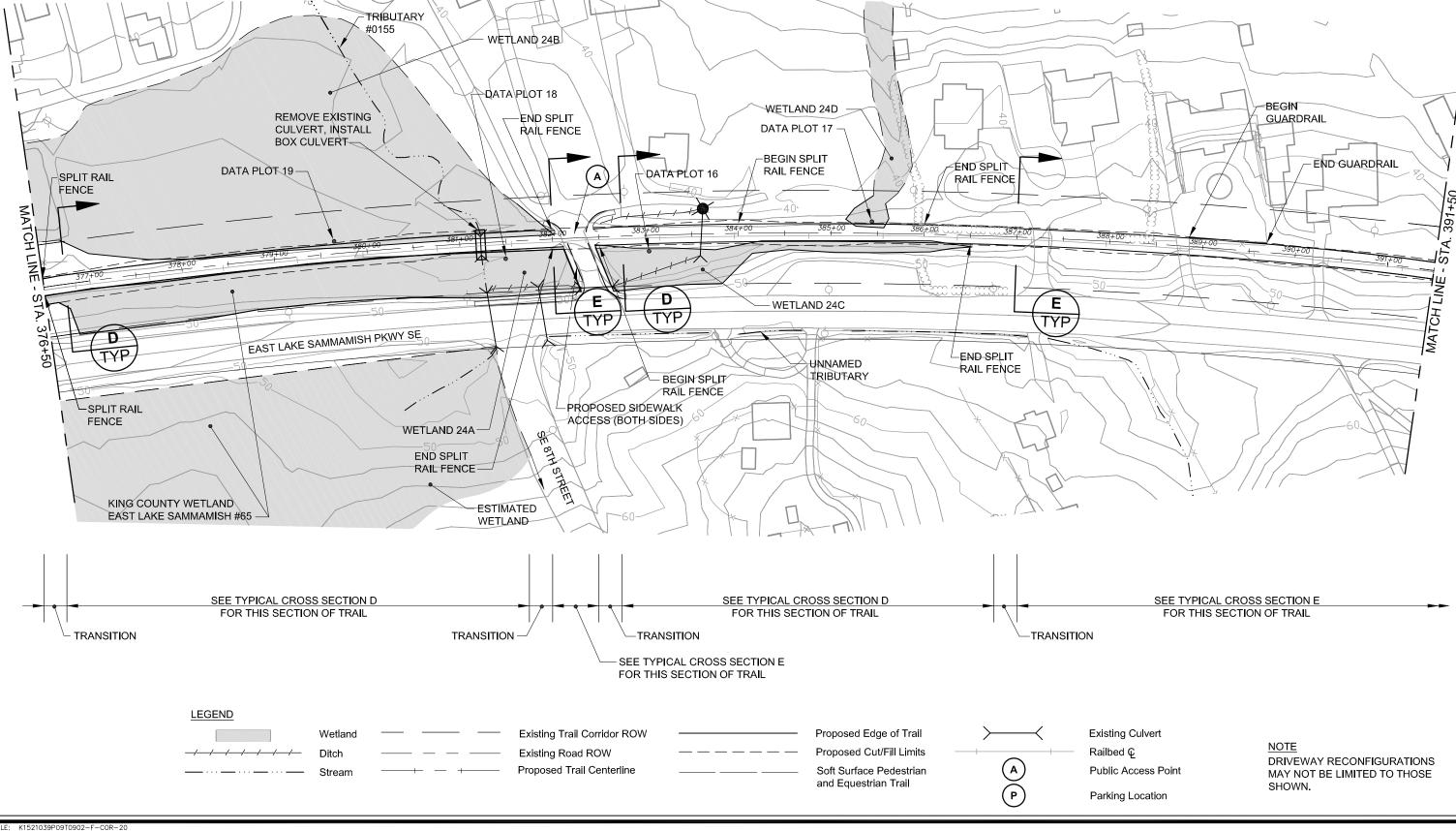
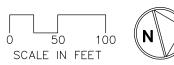


Figure 19 Corridor Alternative East Lake Sammamish Trail Master Plan

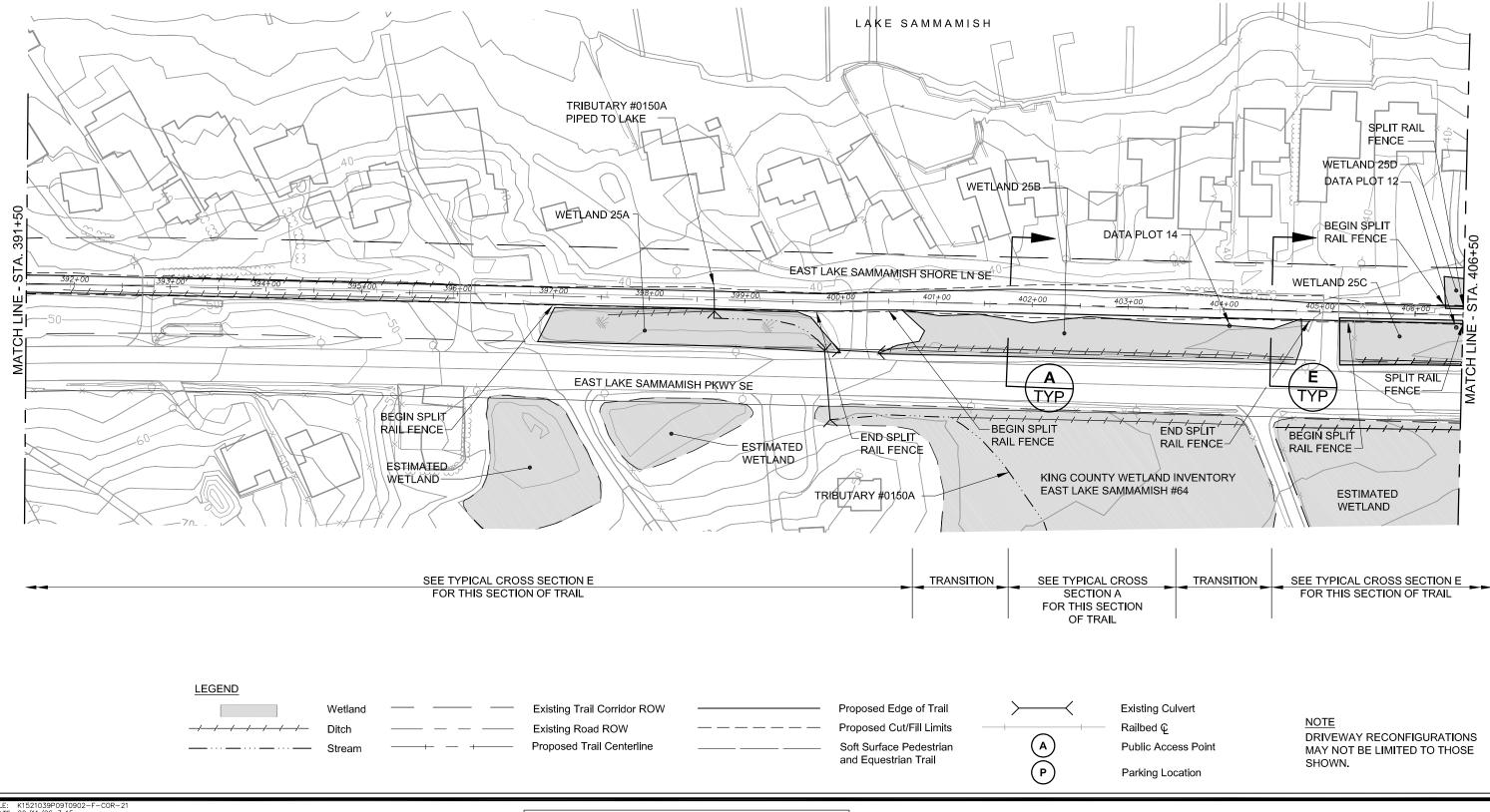


FILE: K1521039P09T0902-F-COR-20 DATE: 09/11/06 3:13pm



DRAFT Alignment DRAFT EIS October 2006

Figure 20 Corridor Alternative East Lake Sammamish Trail Master Plan



DATE: 09/11/06 3:15pm

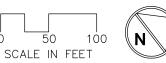
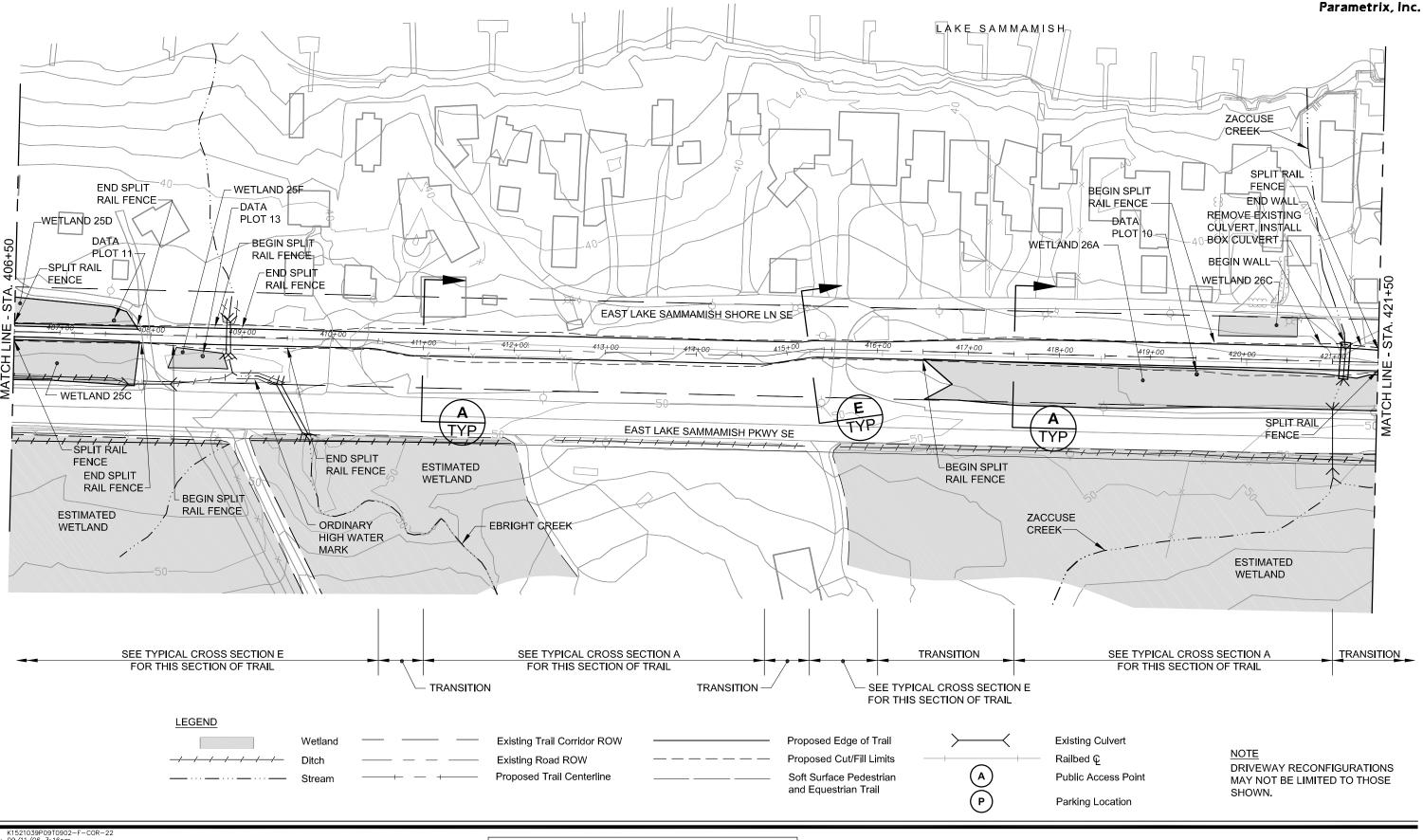


Figure 21 Corridor Alternative East Lake Sammamish Trail Master Plan



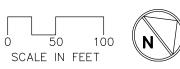
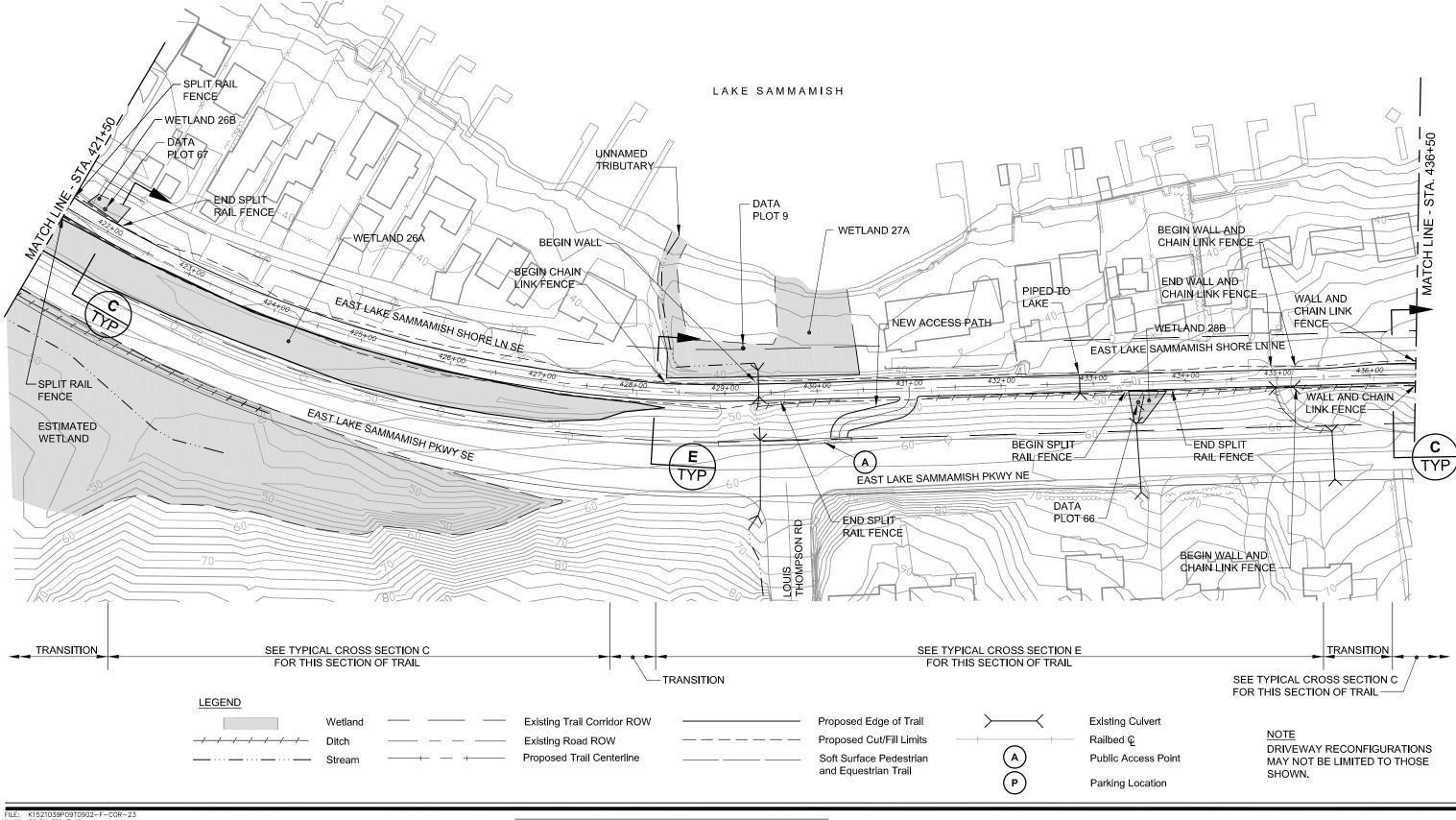


Figure 22 **Corridor Alternative** East Lake Sammamish Trail Master Plan



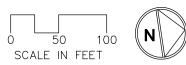
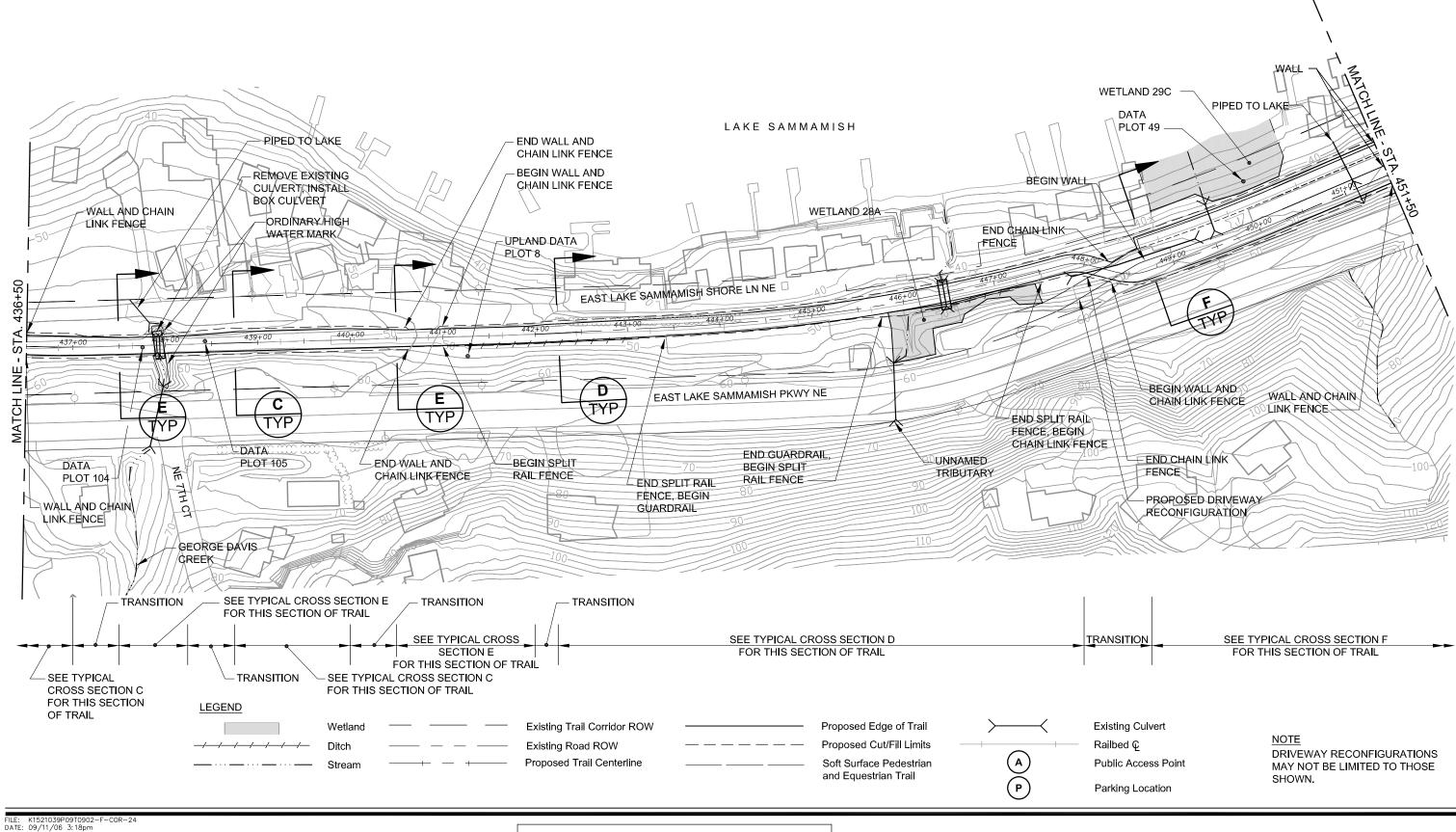


Figure 23 **Corridor Alternative** East Lake Sammamish Trail Master Plan



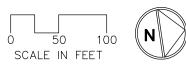
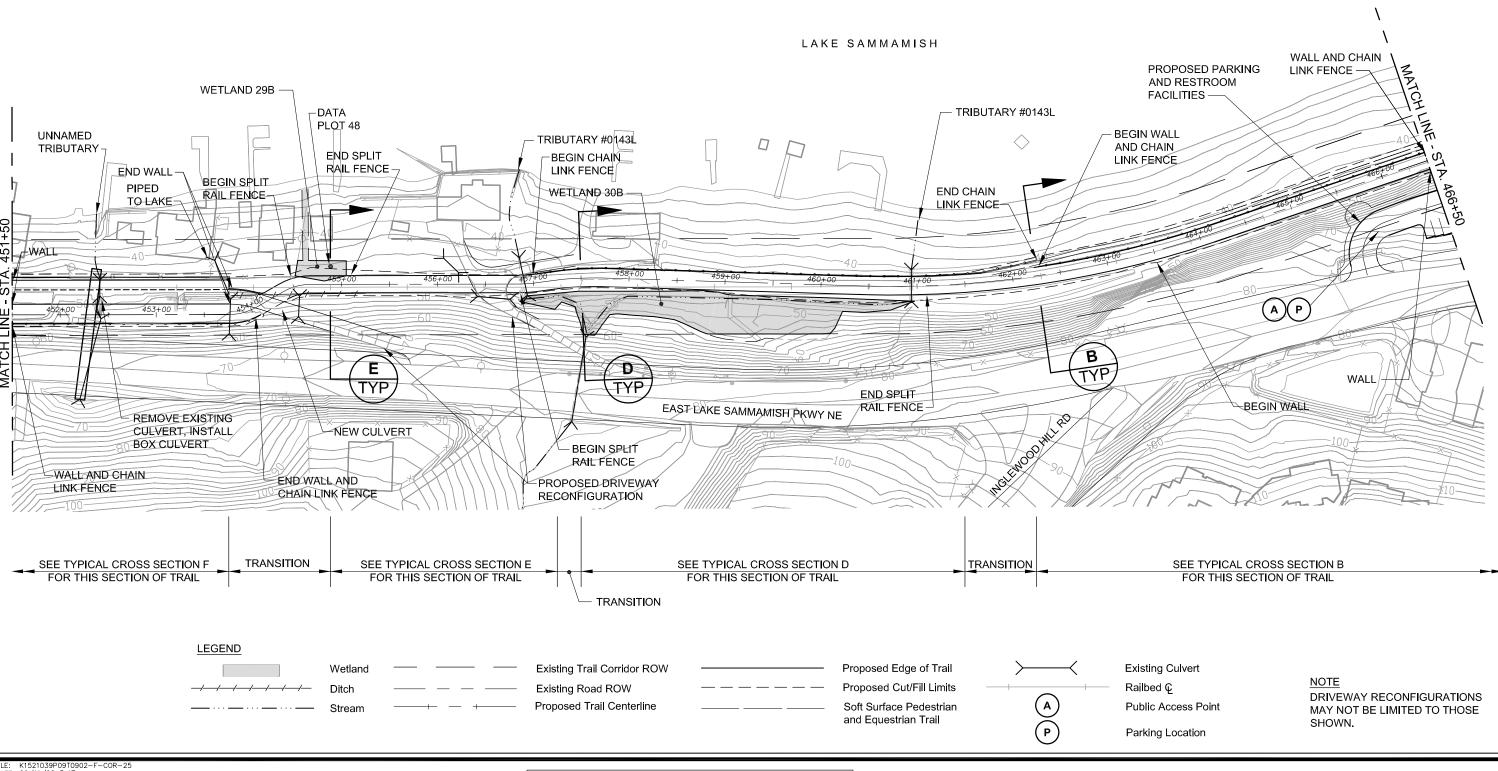


Figure 24 **Corridor Alternative** East Lake Sammamish Trail Master Plan

Parametrix, Inc.



FILE: K1521039P09T0902-F-COR-25 DATE: 09/11/06 3:17pm


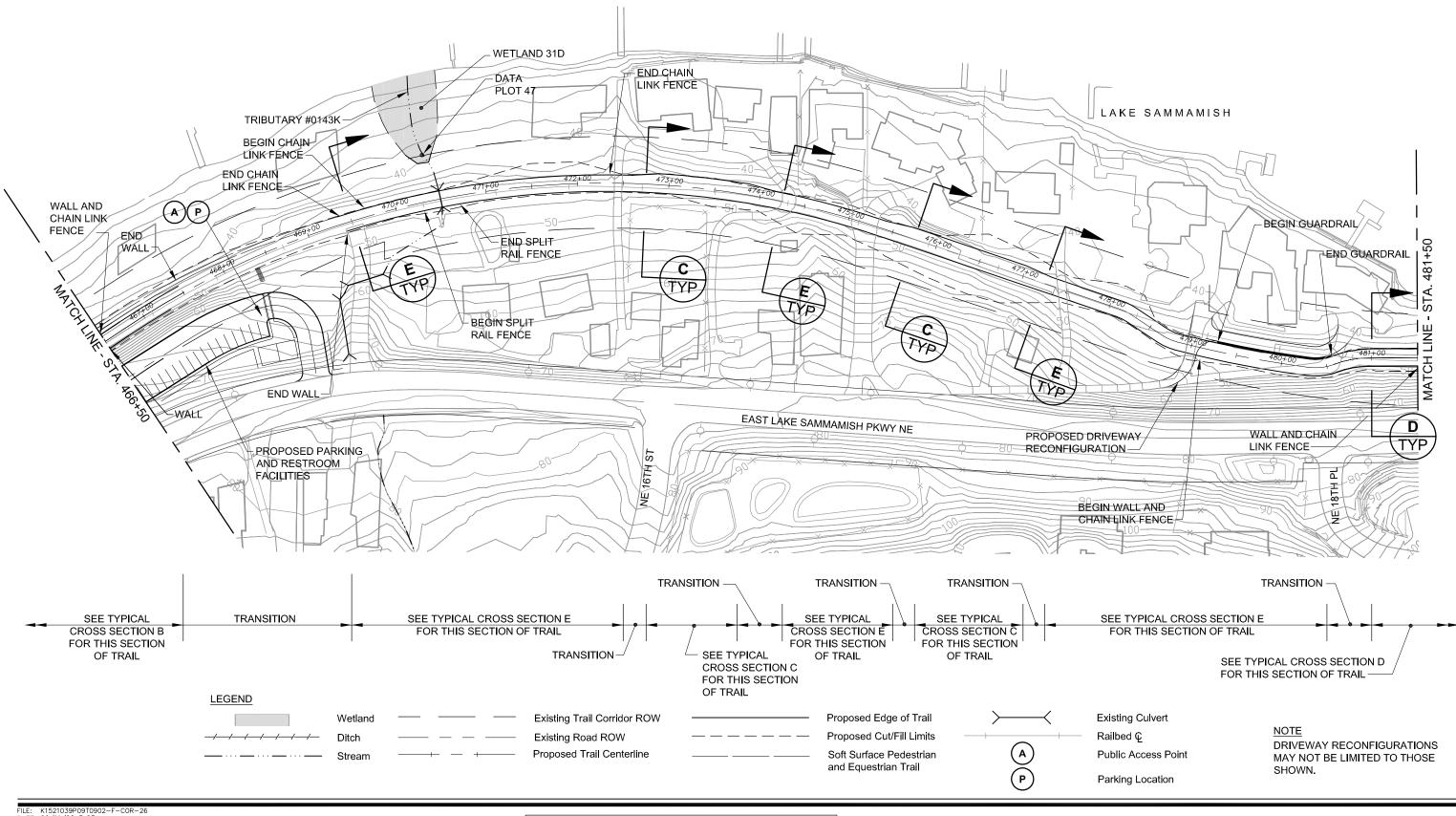
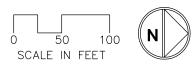


Figure 25 **Corridor Alternative** East Lake Sammamish Trail Master Plan

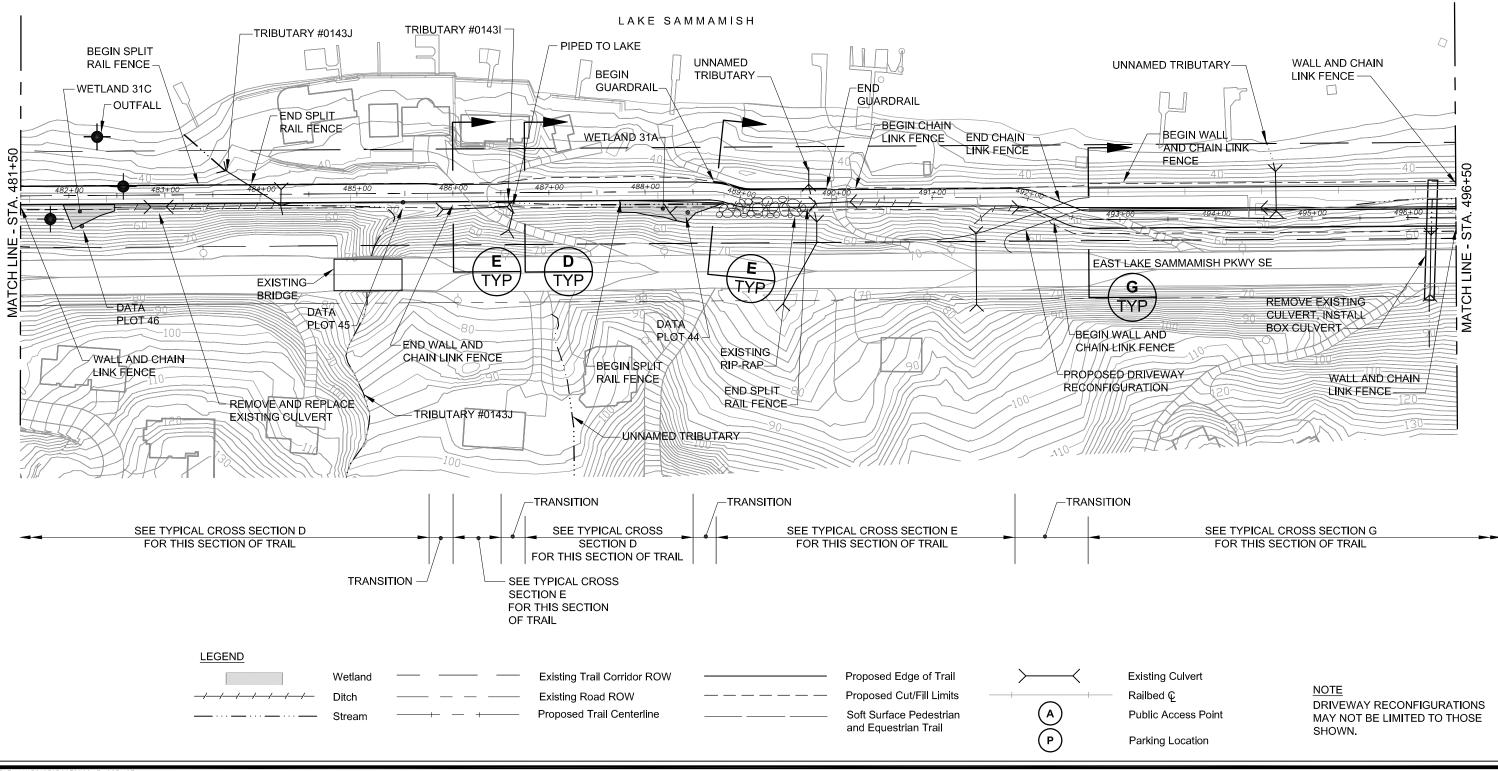


FILE: K1521039P09T0902-F-COR-26 DATE: 09/11/06 3:23pm




DRAFT Alignment DRAFT EIS October 2006

Figure 26 **Corridor Alternative** East Lake Sammamish Trail Master Plan

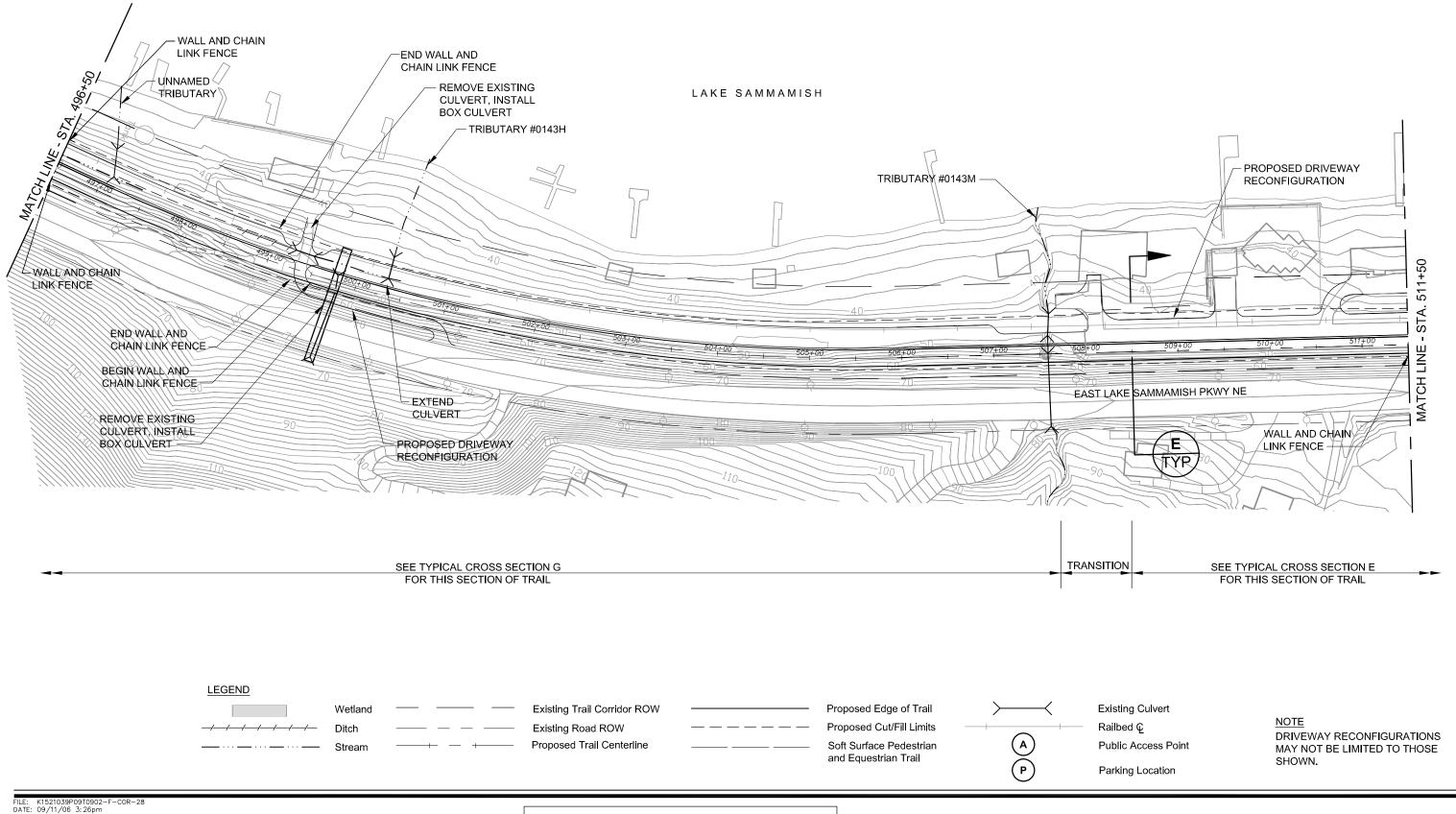


FILE: K1521039P09T0902-F-COR-27 DATE: 09/11/06 3:22pm



DRAFT Alignment DRAFT EIS October 2006

Figure 27
Corridor Alternative
East Lake Sammamish Trail Master Plan



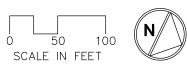
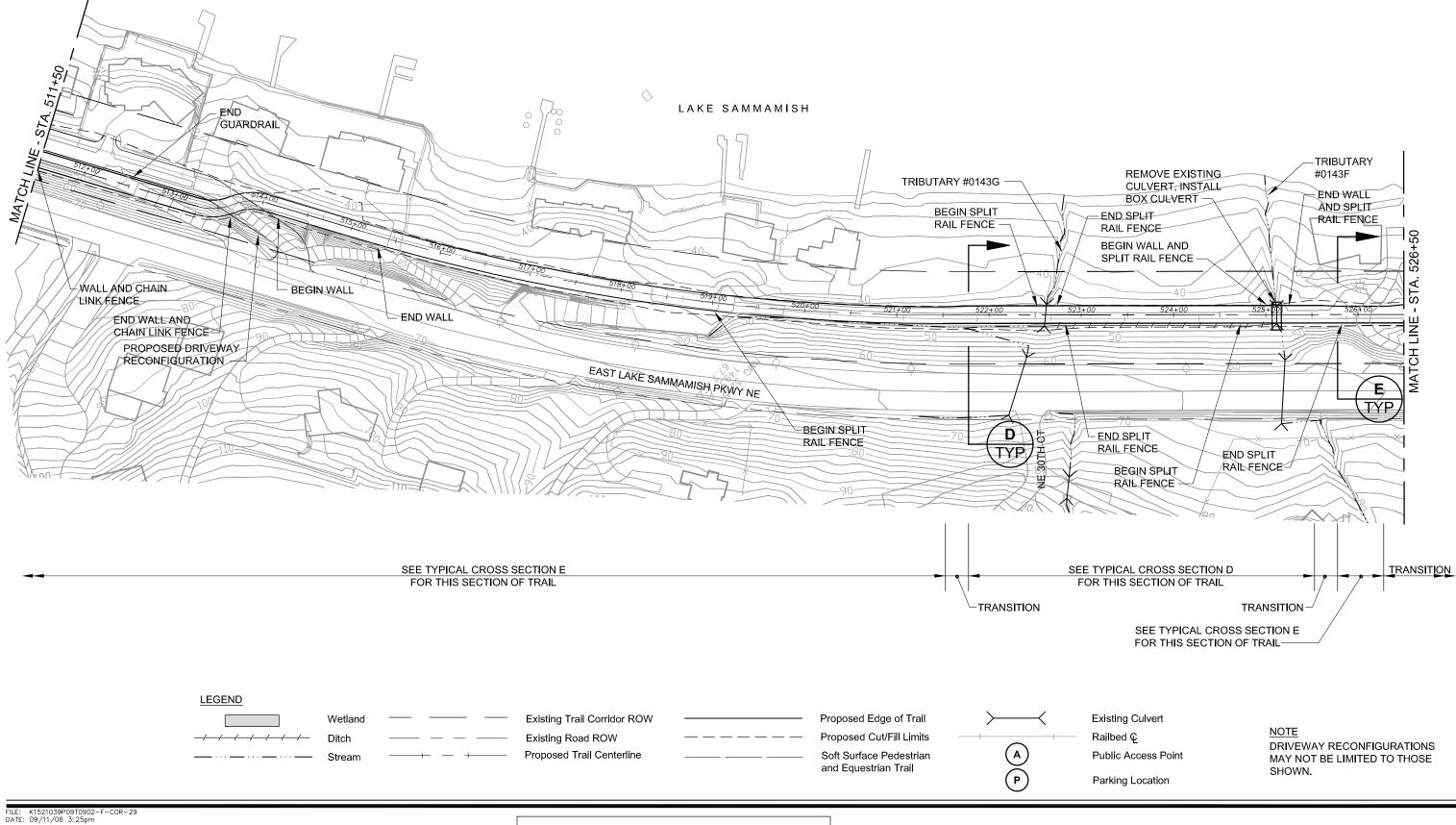


Figure 28 **Corridor Alternative** East Lake Sammamish Trail Master Plan



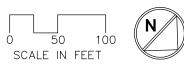
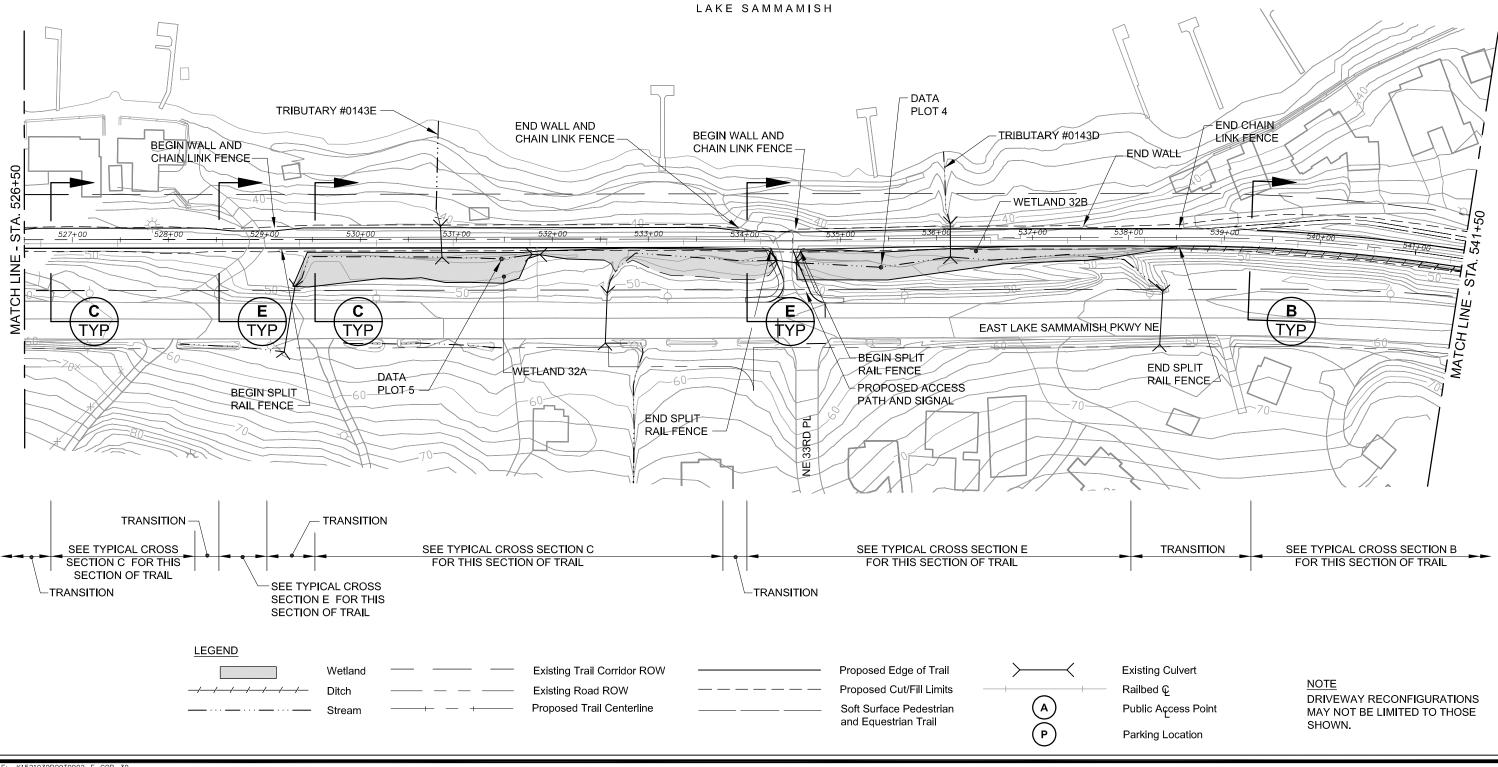


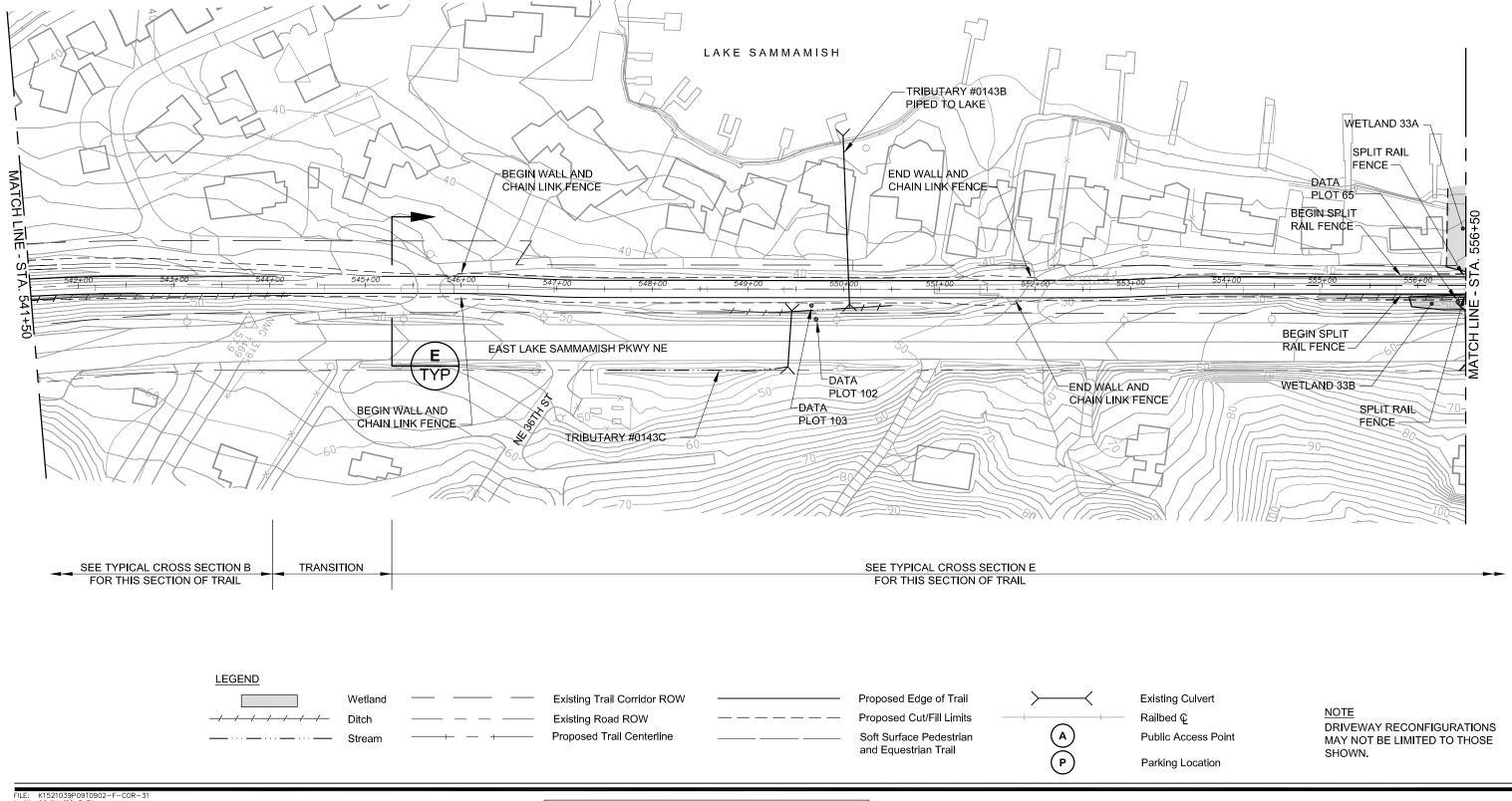
Figure 29 **Corridor Alternative** East Lake Sammamish Trail Master Plan



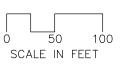
FILE: K1521039P09T0902-F-COR-30 DATE: 09/11/06 3:24pm



Figure 30 Corridor Alternative East Lake Sammamish Trail Master Plan



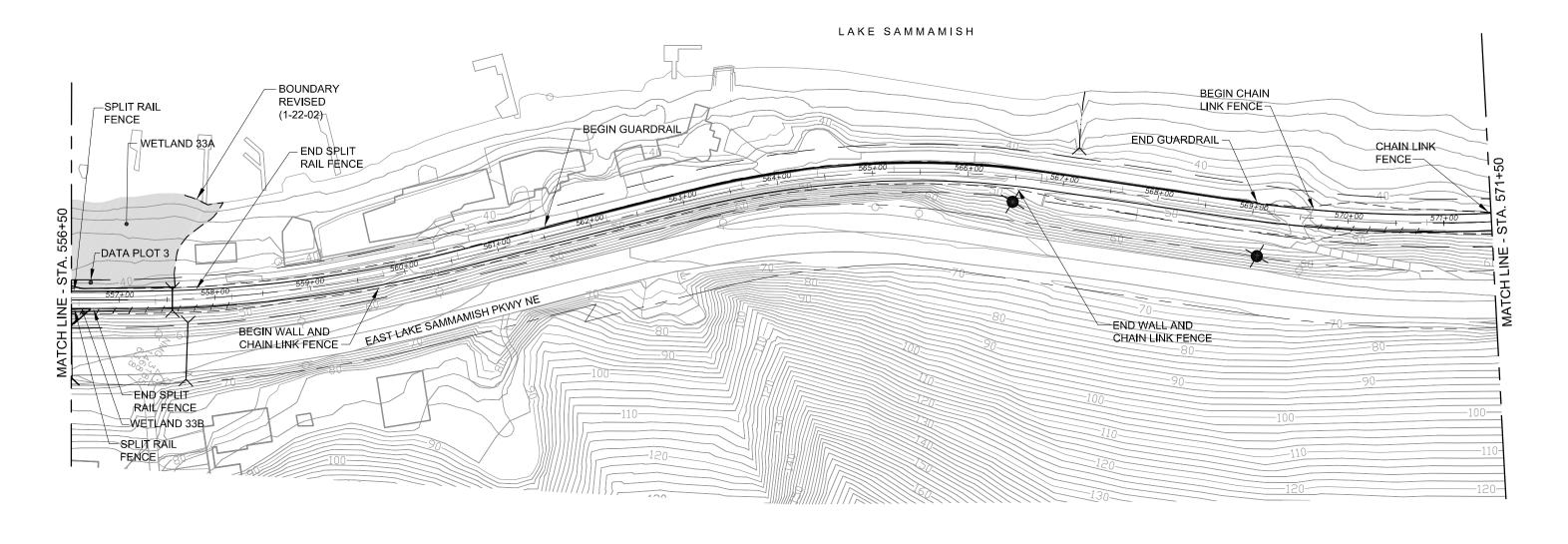
FILE: K1521039P09T0902-F-COR-31 DATE: 09/11/06 3:31pm

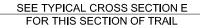


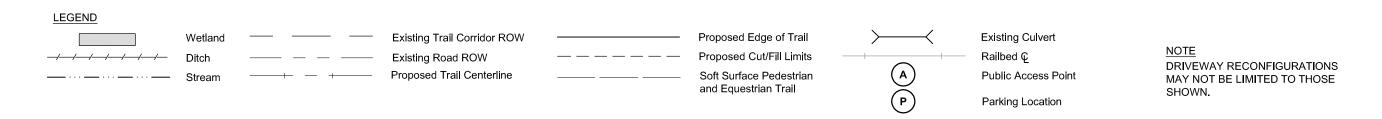


DRAFT Alignment DRAFT EIS October 2006

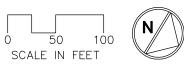
Figure 31 **Corridor Alternative** East Lake Sammamish Trail Master Plan





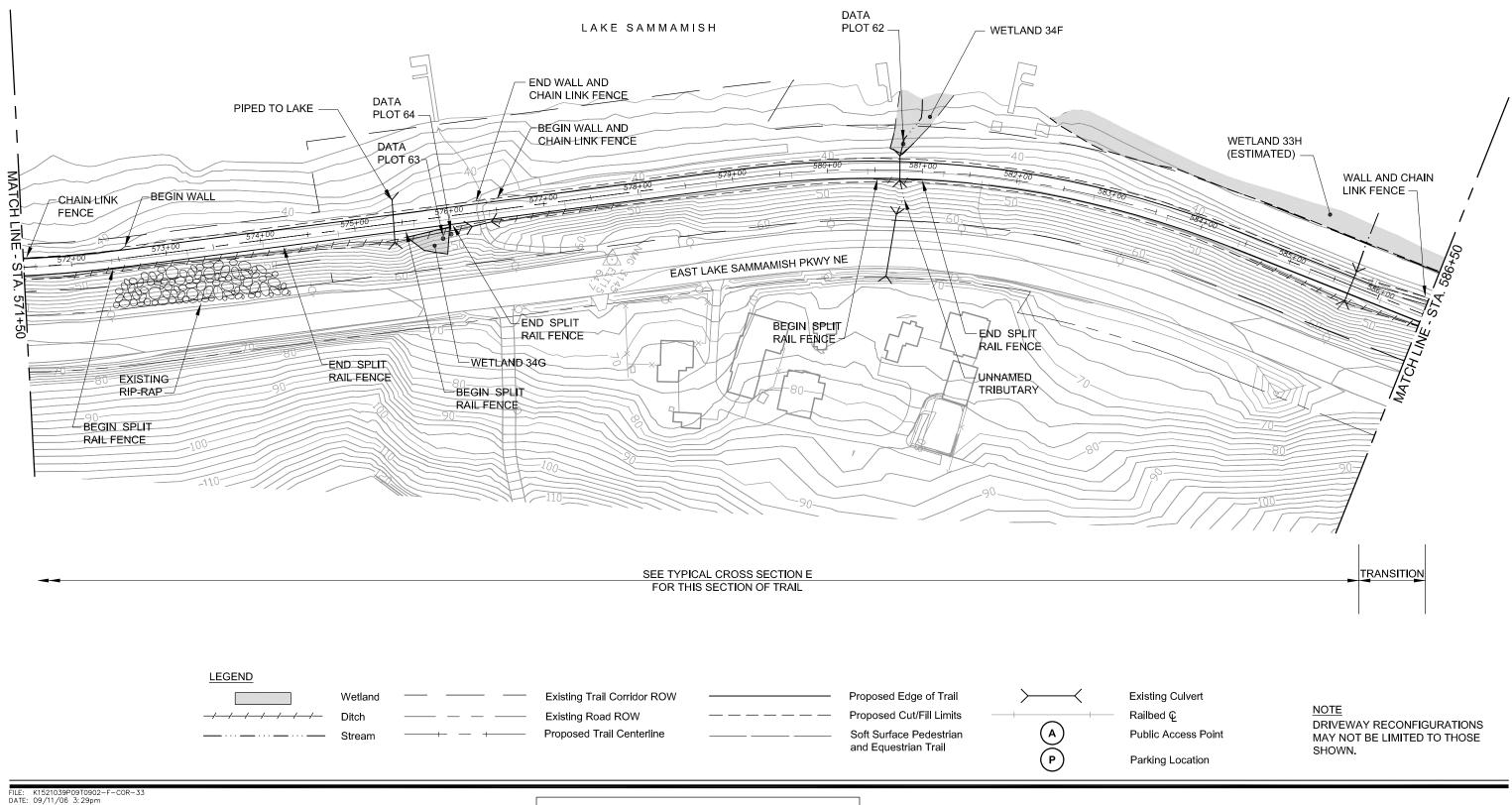


FILE: K1521039P09T0902-F-COR-32 DATE: 09/11/06 3:30pm

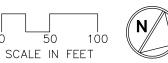


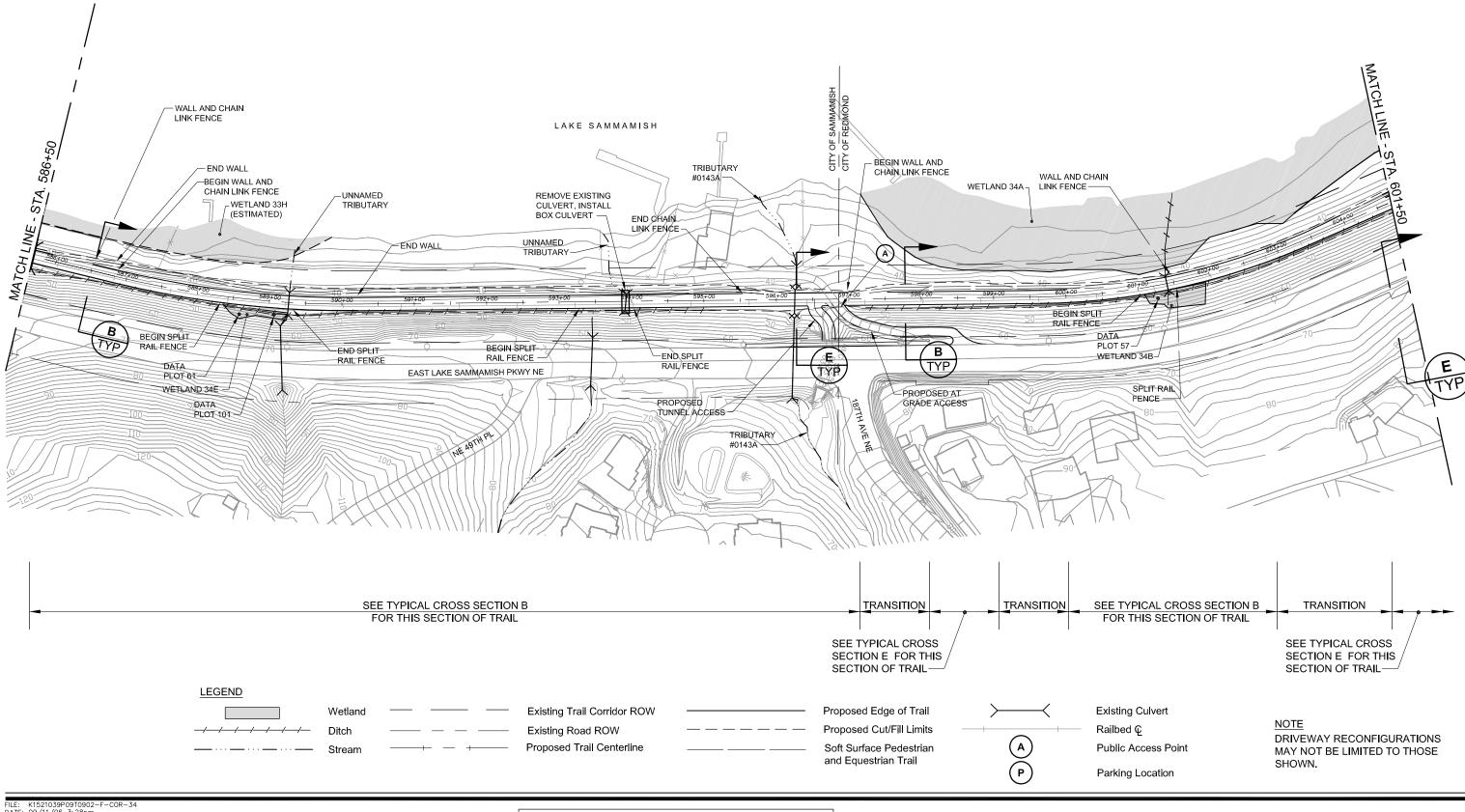
DRAFT Alignment DRAFT EIS October 2006

Figure 32
Corridor Alternative
East Lake Sammamish Trail Master Plan

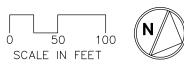


AIE: 09/11/06 3:29pm



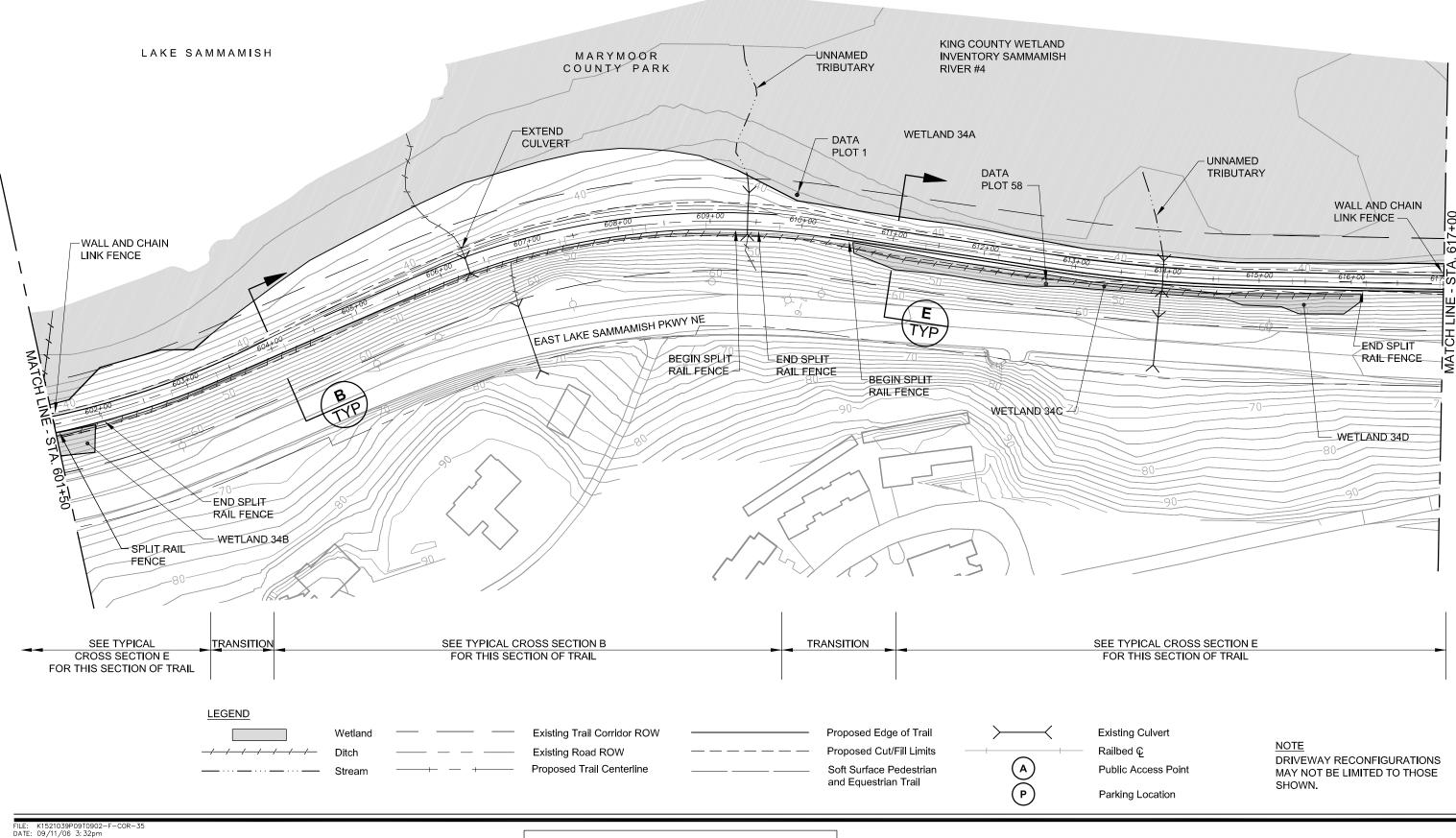


FILE: K1521039P09T0902-F-COR-34 DATE: 09/11/06 3:28pm



DRAFT Alignment DRAFT EIS October 2006

Figure 34 **Corridor Alternative** East Lake Sammamish Trail Master Plan



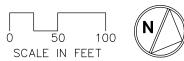
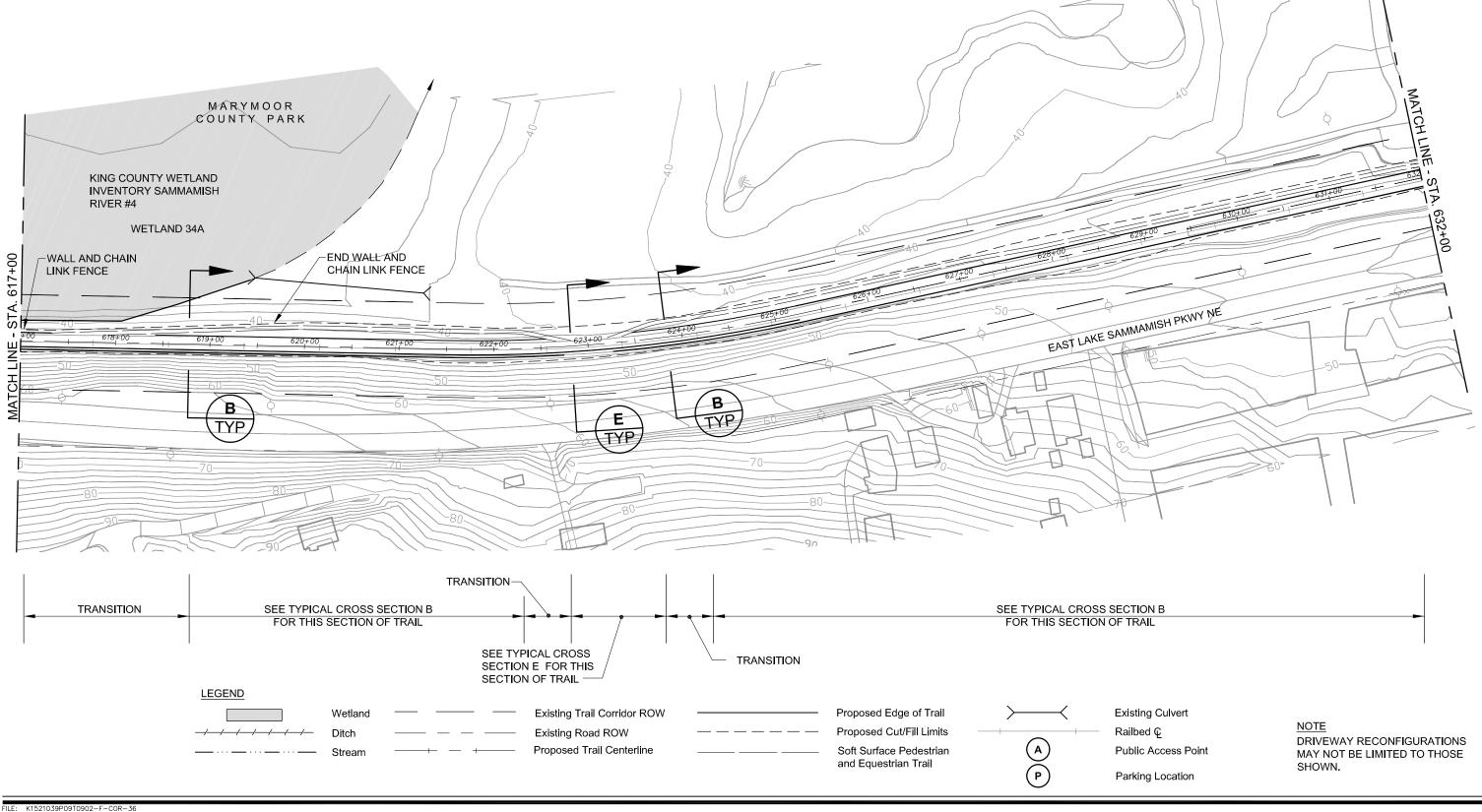


Figure 35 **Corridor Alternative** East Lake Sammamish Trail Master Plan



FILE: K1521039P09T0902-F-COR-36 DATE: 09/11/06 3:36pm

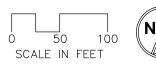
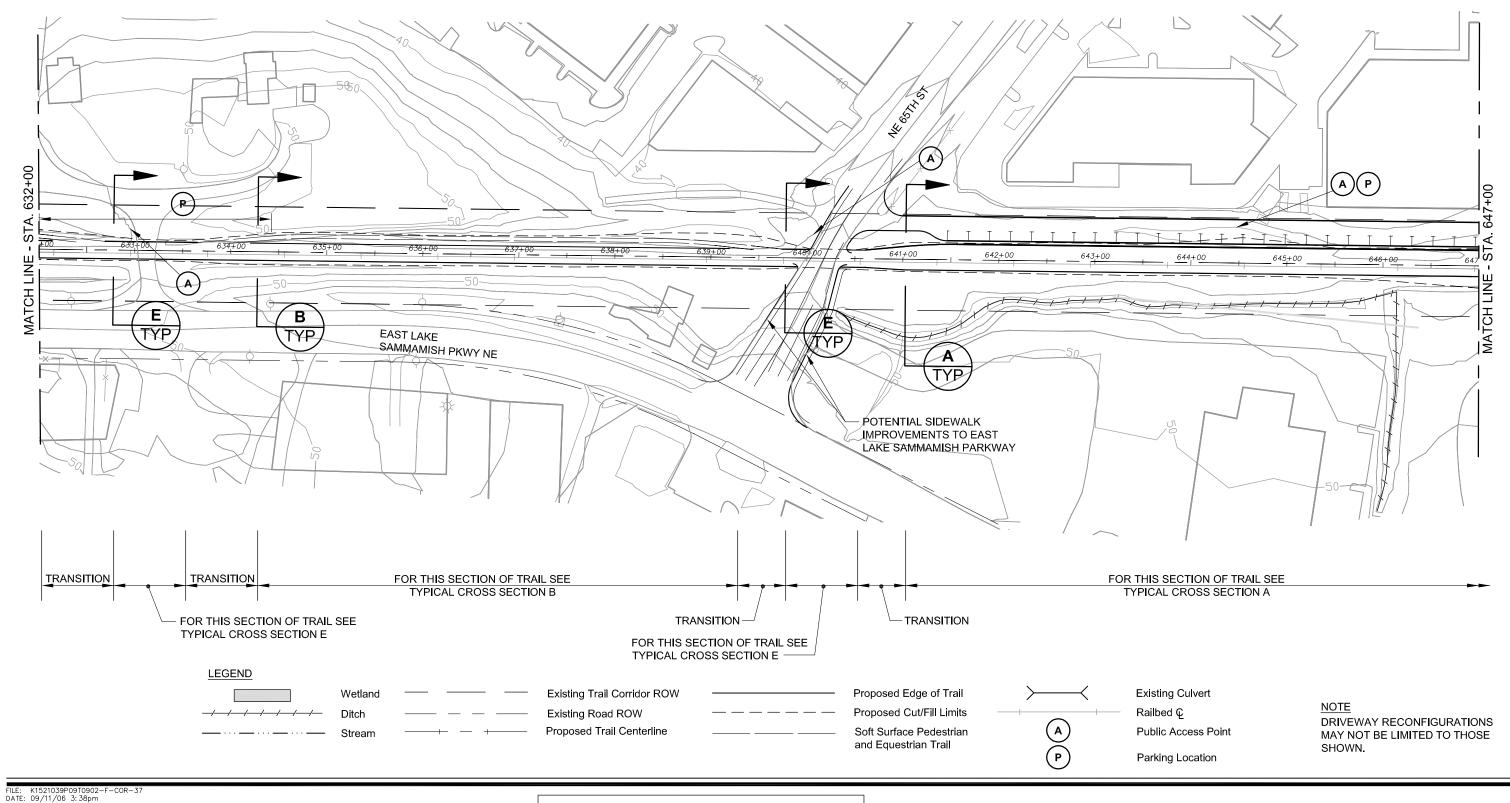


Figure 36 **Corridor Alternative** East Lake Sammamish Trail Master Plan



ATE: 09/11/06 3:38pm

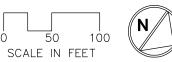
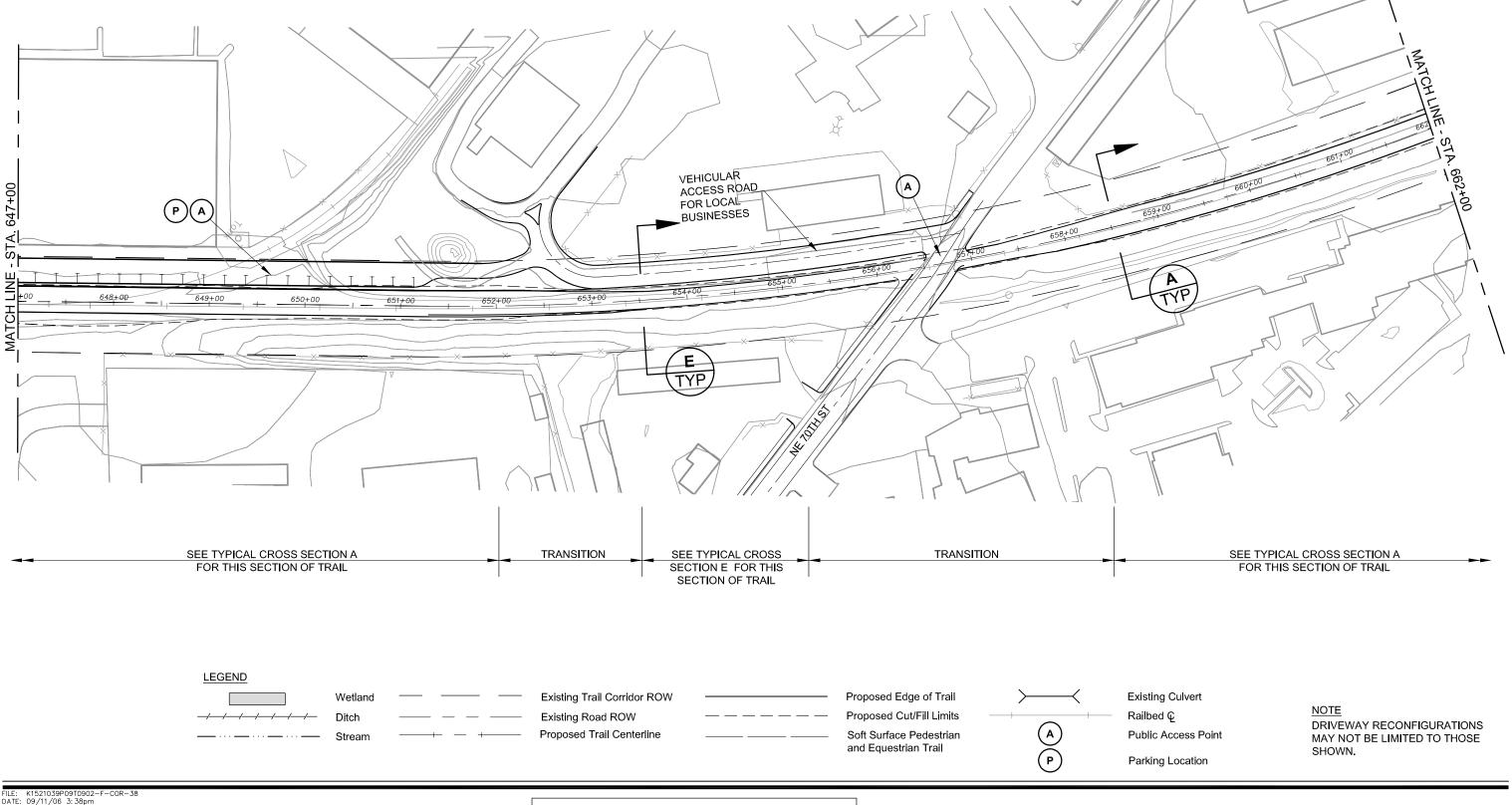
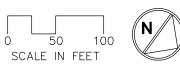
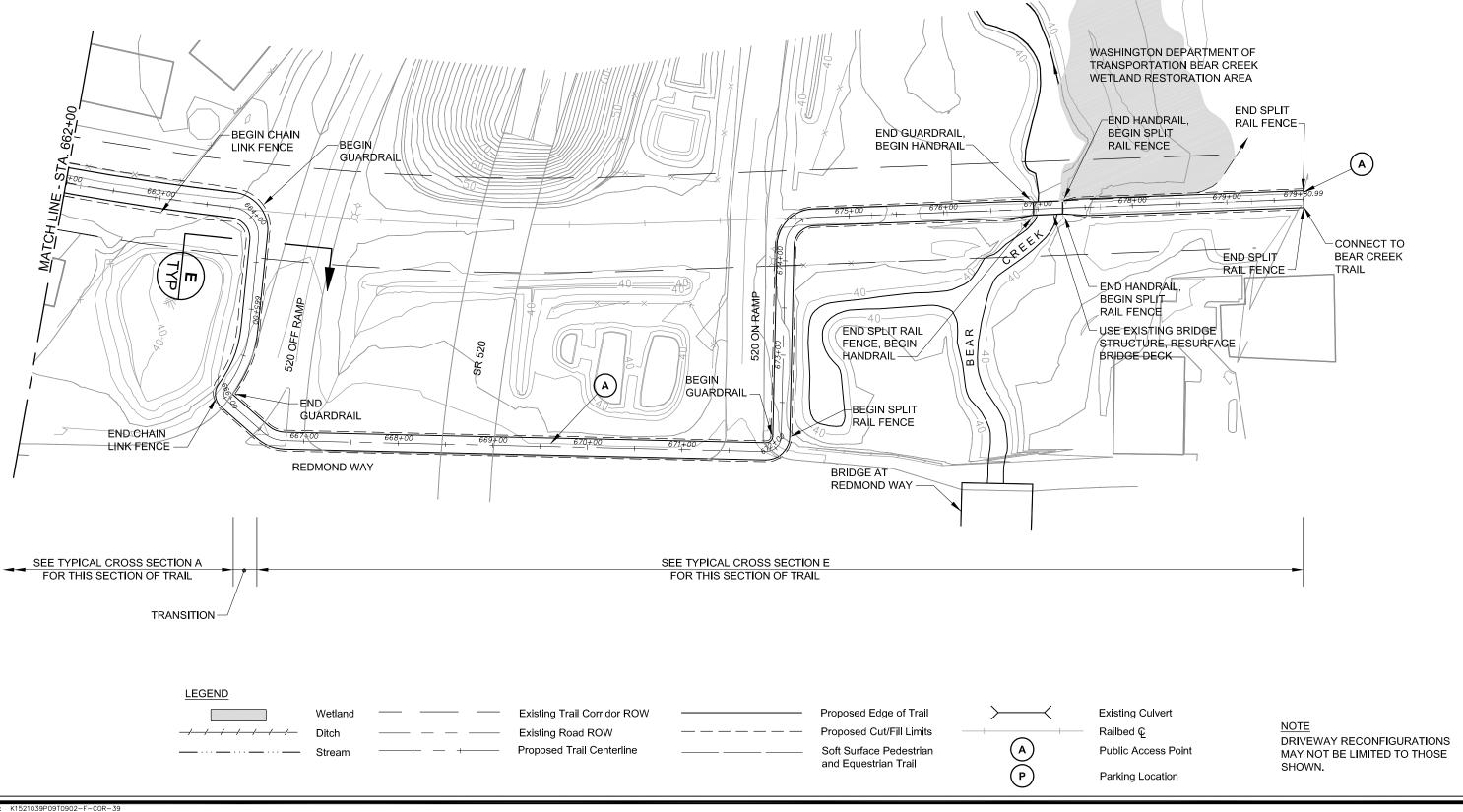


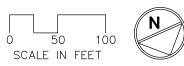
Figure 37 Corridor Alternative East Lake Sammamish Trail Master Plan





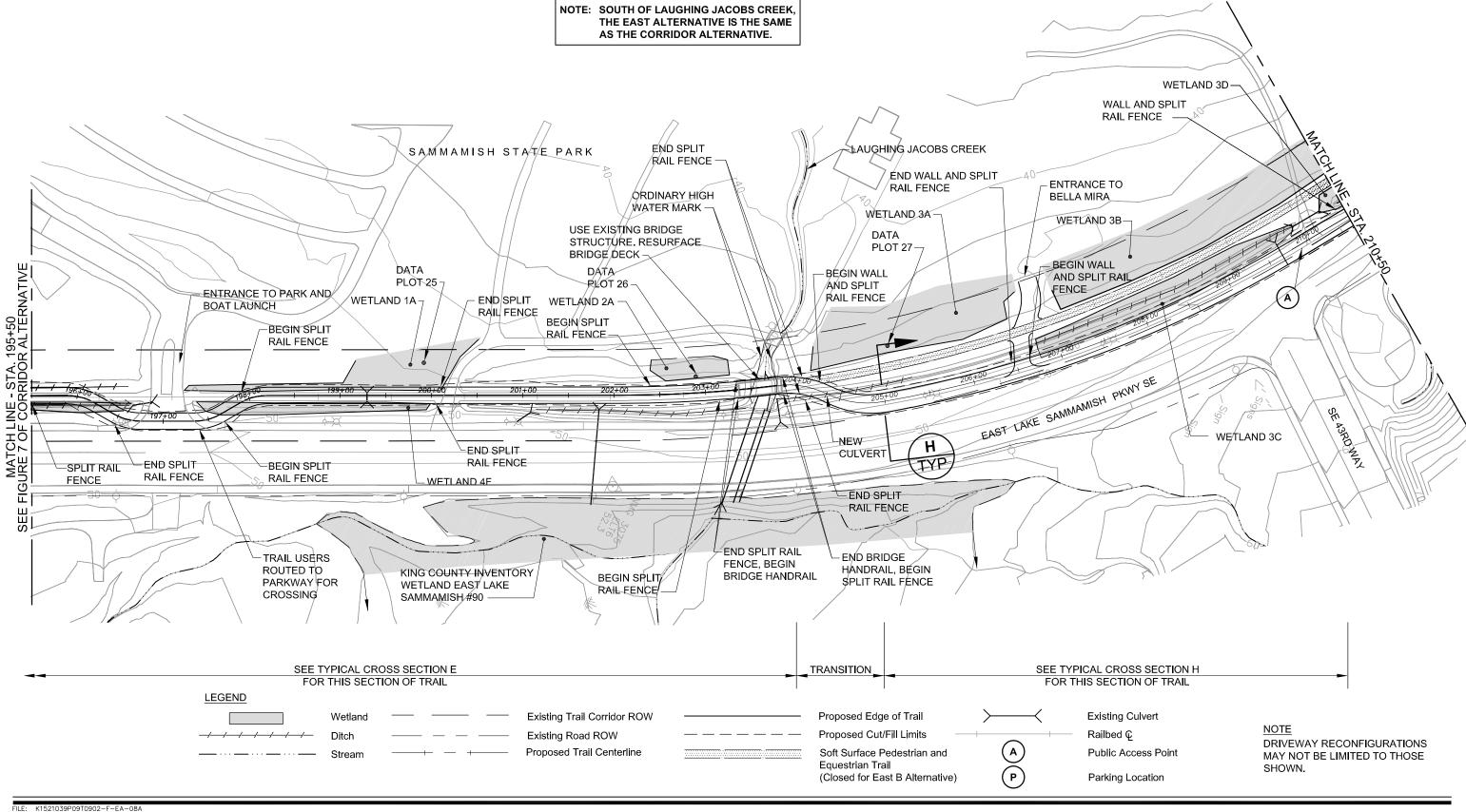


FILE: K1521039P09T0902-F-COR-39 DATE: 09/11/06 3:37pm




East Alternatives Plan Sheets

NOTE: Sheets 1 through 7 and 33 through 39 are the same as the Corridor Alternative and are not repeated in this section

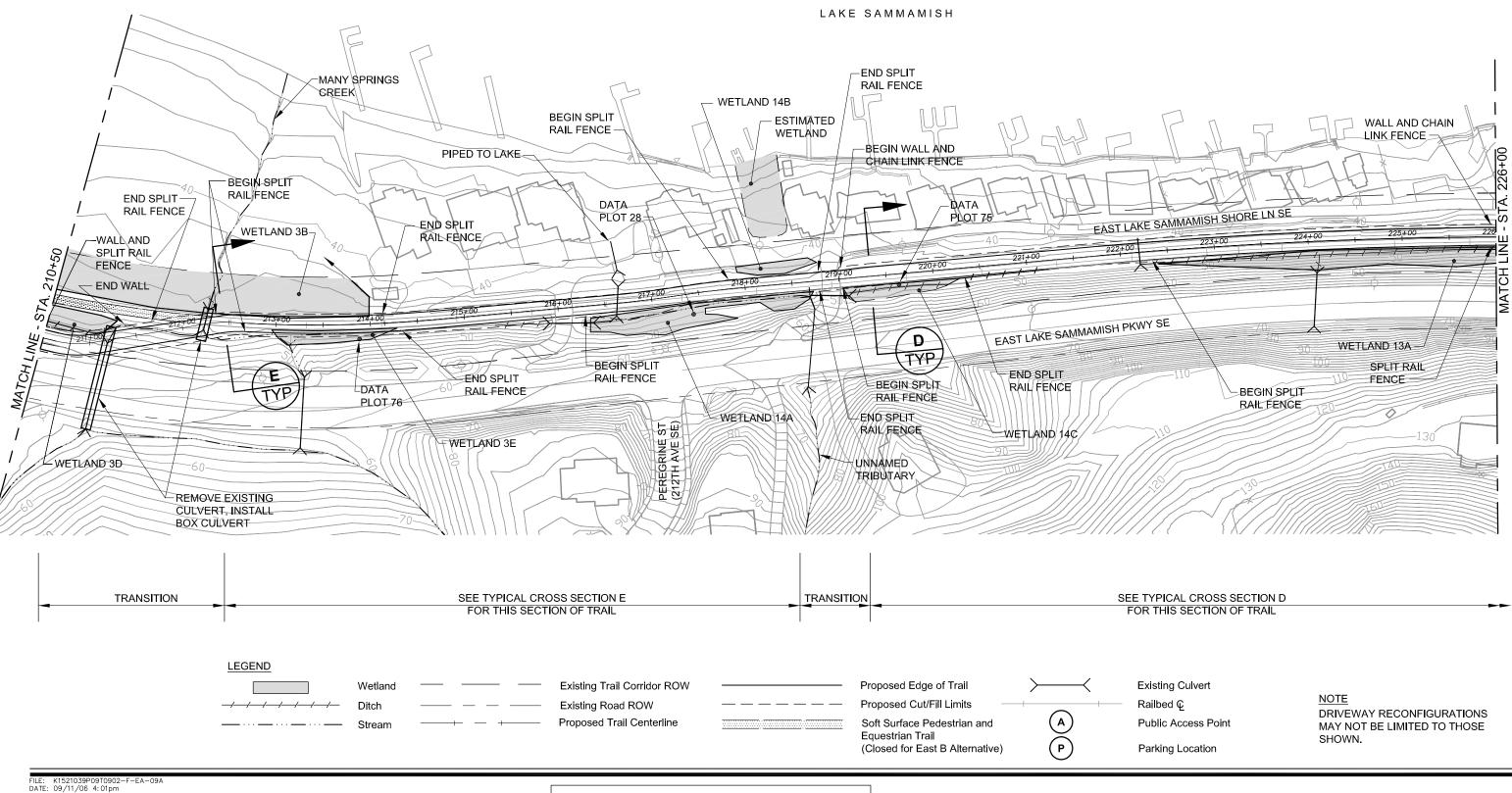


FILE: K1521039P09T0902-F-EA-08A DATE: 09/11/06 3:57pm



DRAFT Alignment DRAFT EIS October 2006

Figure 8A **East A Alternative** East Lake Sammamish Trail Master Plan



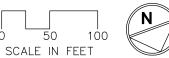
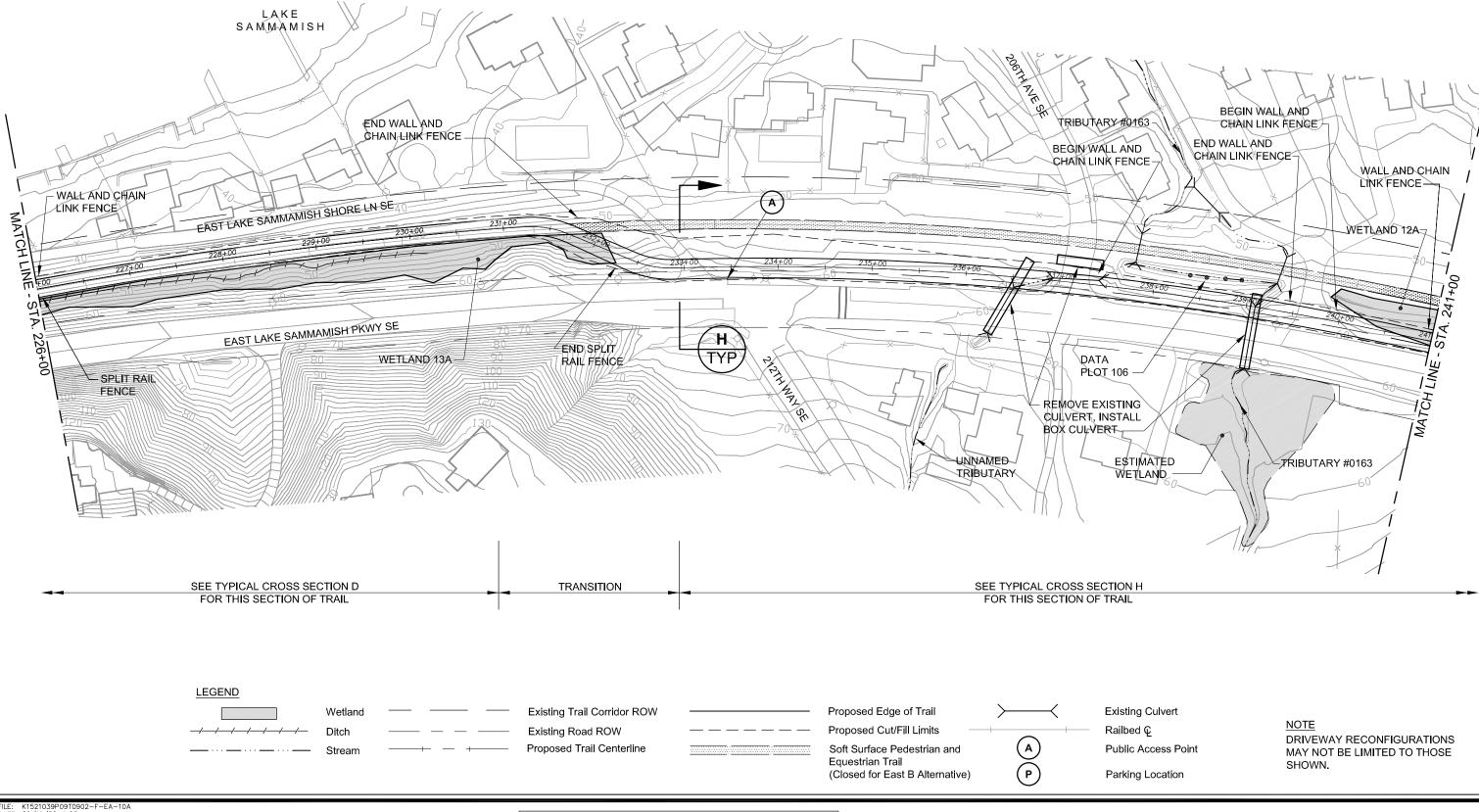
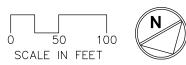




Figure 9A **East A Alternative** East Lake Sammamish Trail Master Plan

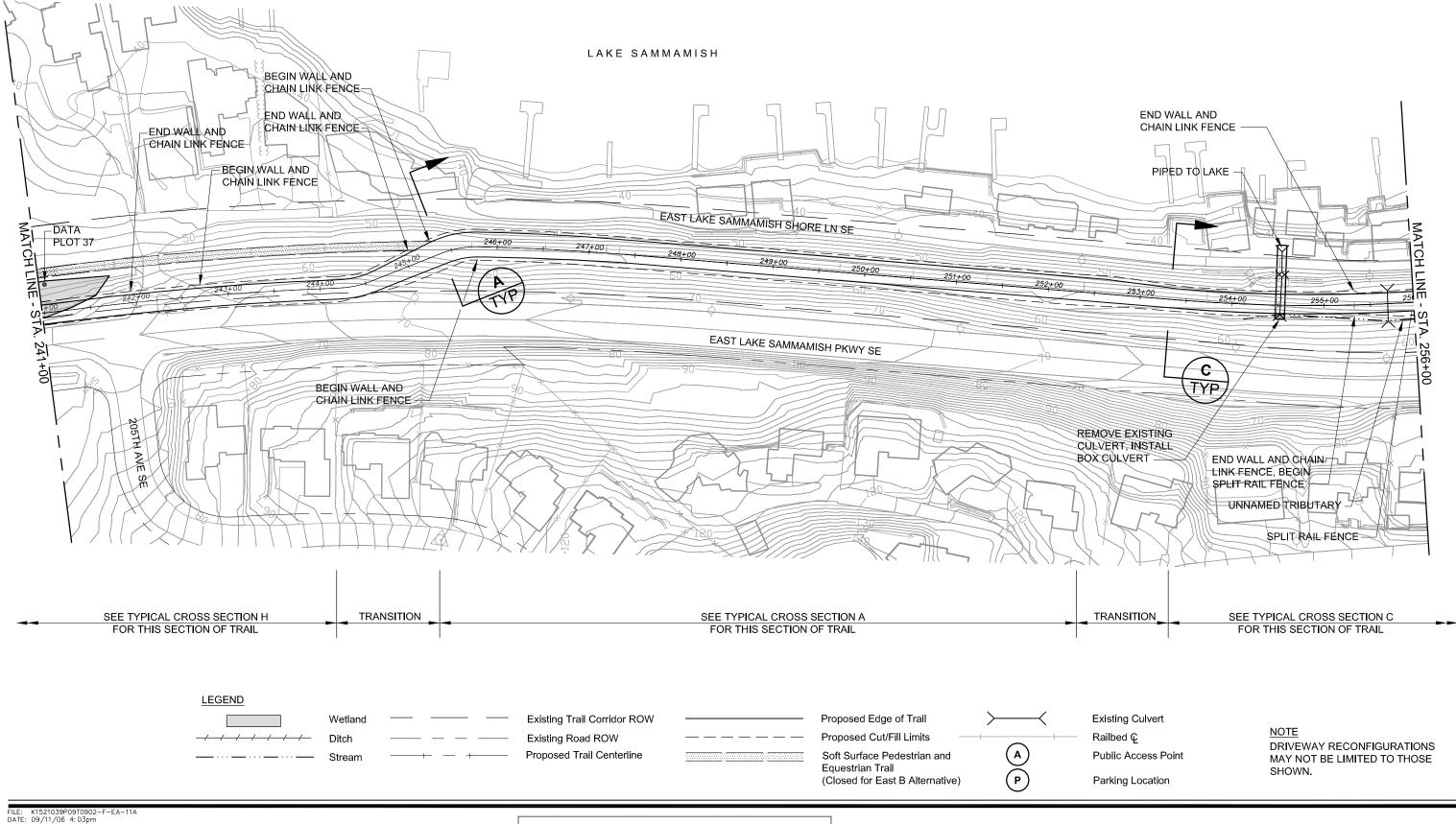


FILE: K1521039P09T0902-F-EA-10A DATE: 09/11/06 4:00pm



DRAFT Alignment DRAFT EIS October 2006

Figure 10A East A Alternative East Lake Sammamish Trail Master Plan



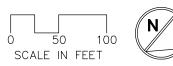
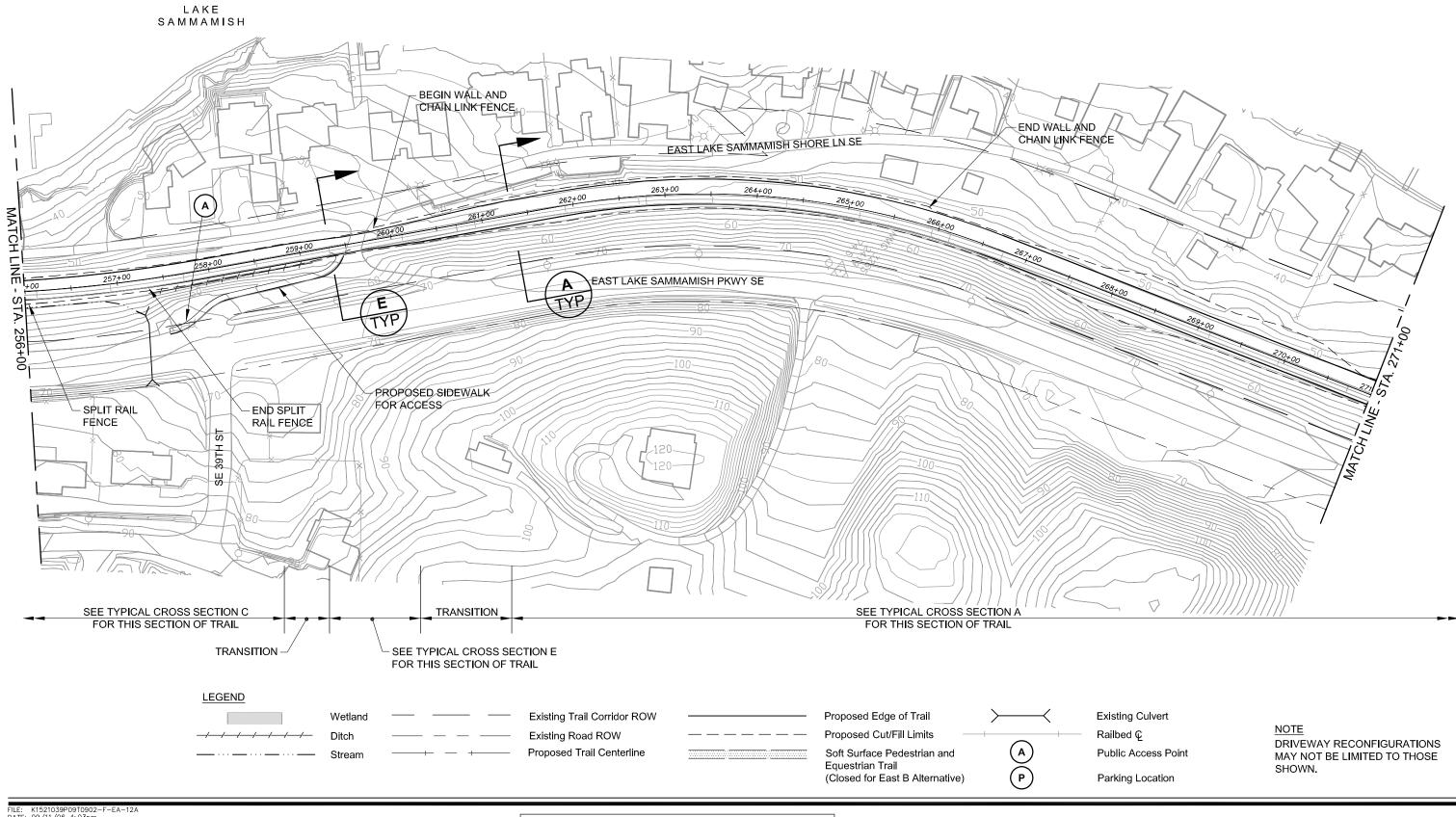


Figure 11A East A Alternative East Lake Sammamish Trail Master Plan




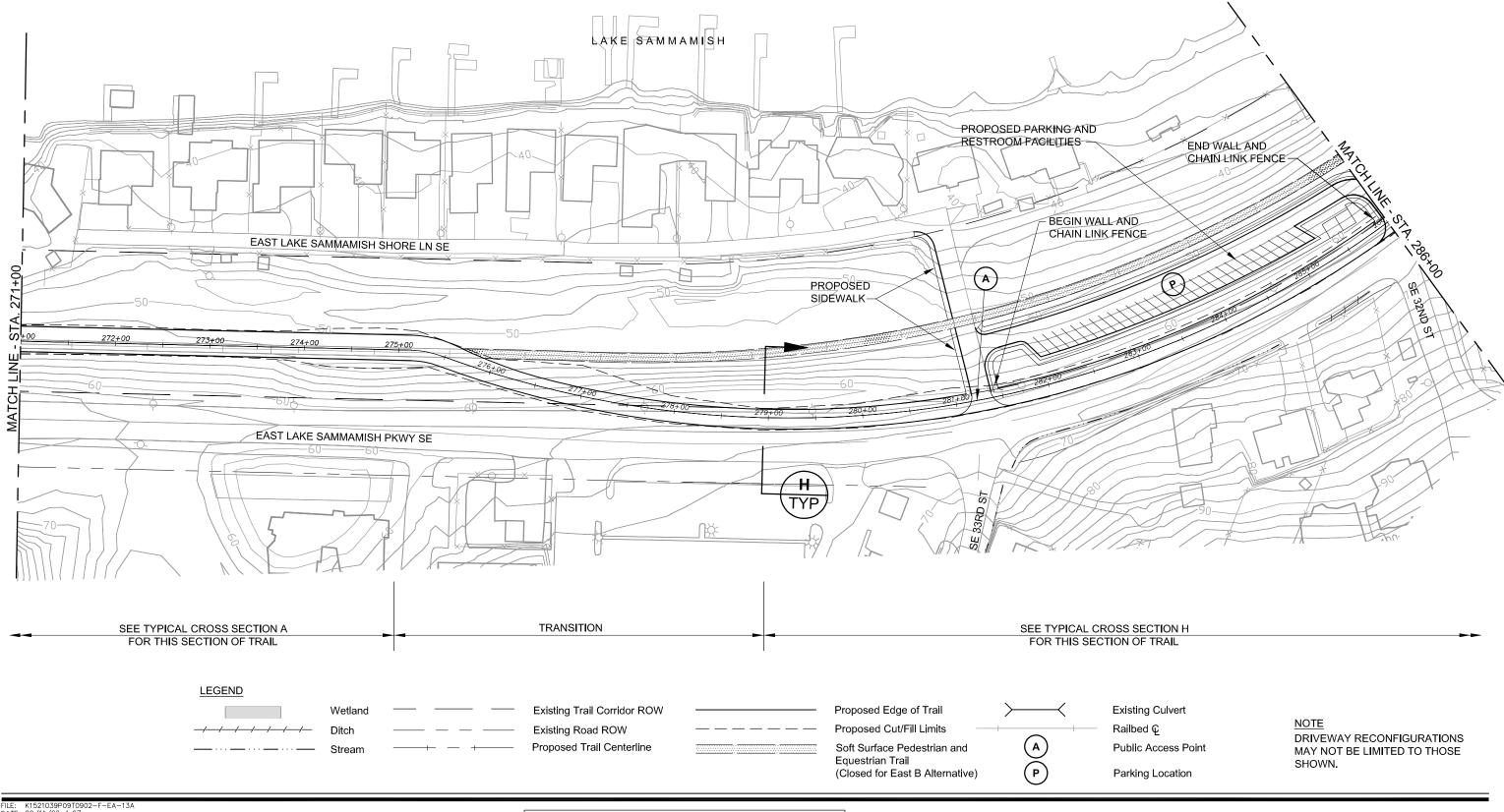


Figure 12A **East A Alternative** East Lake Sammamish Trail Master Plan



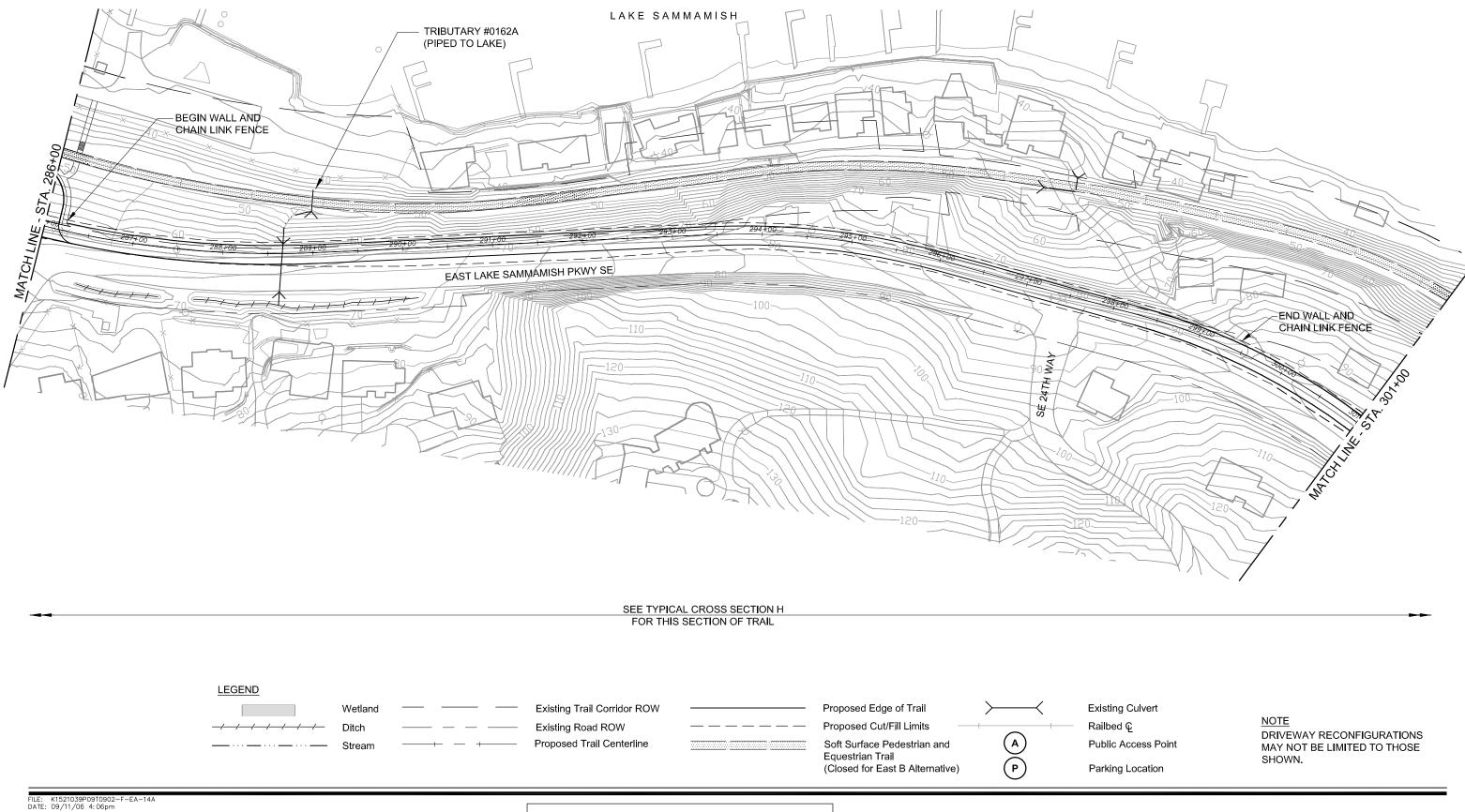
AIE: 09/11/06 4:0/pm





DRAFT Alignment DRAFT EIS October 2006

Figure 13A
East A Alternative
East Lake Sammamish Trail Master Plan



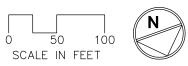
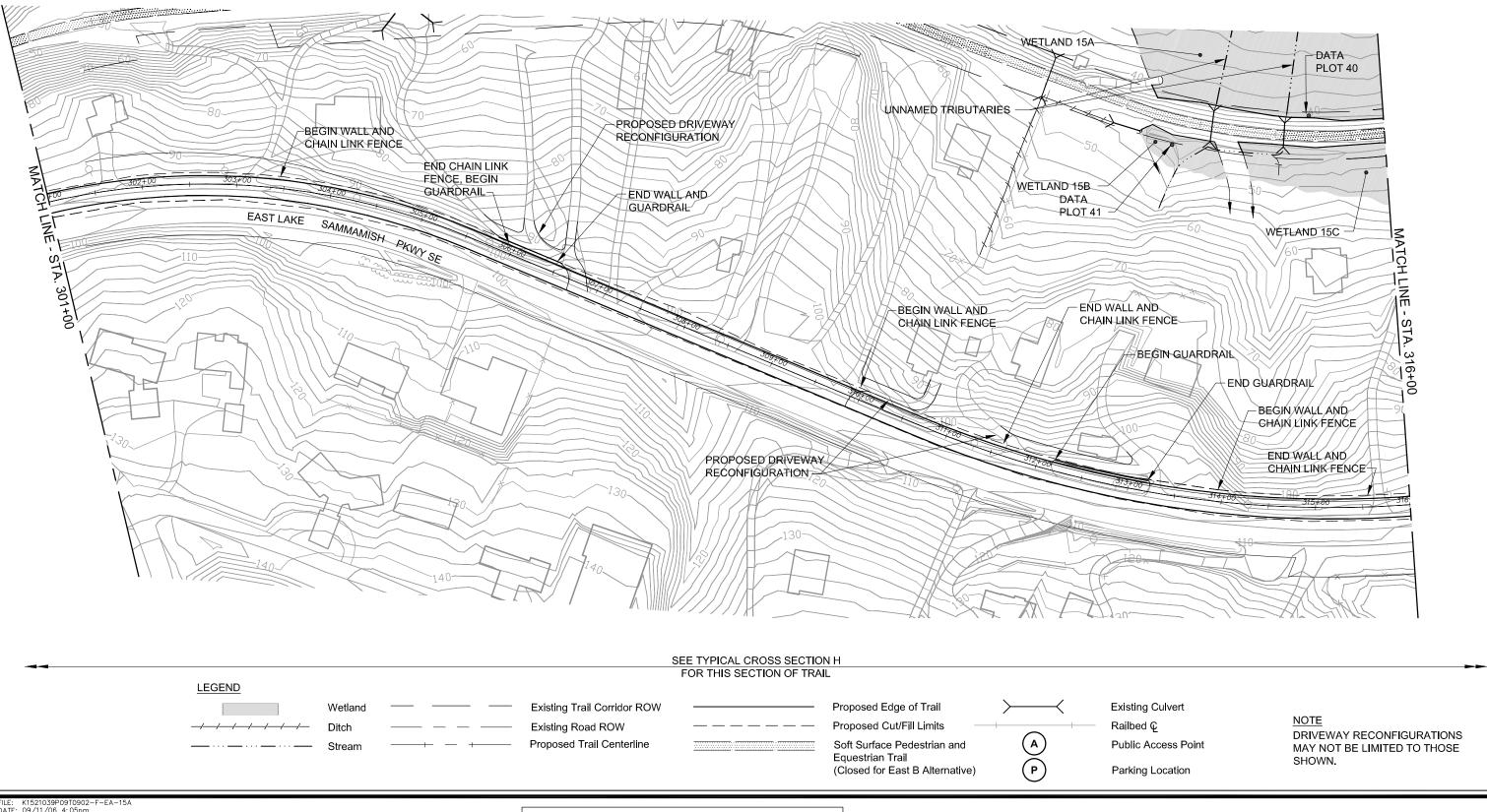
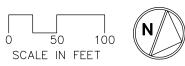


Figure 14A **East A Alternative East Lake Sammamish Trail Master Plan**

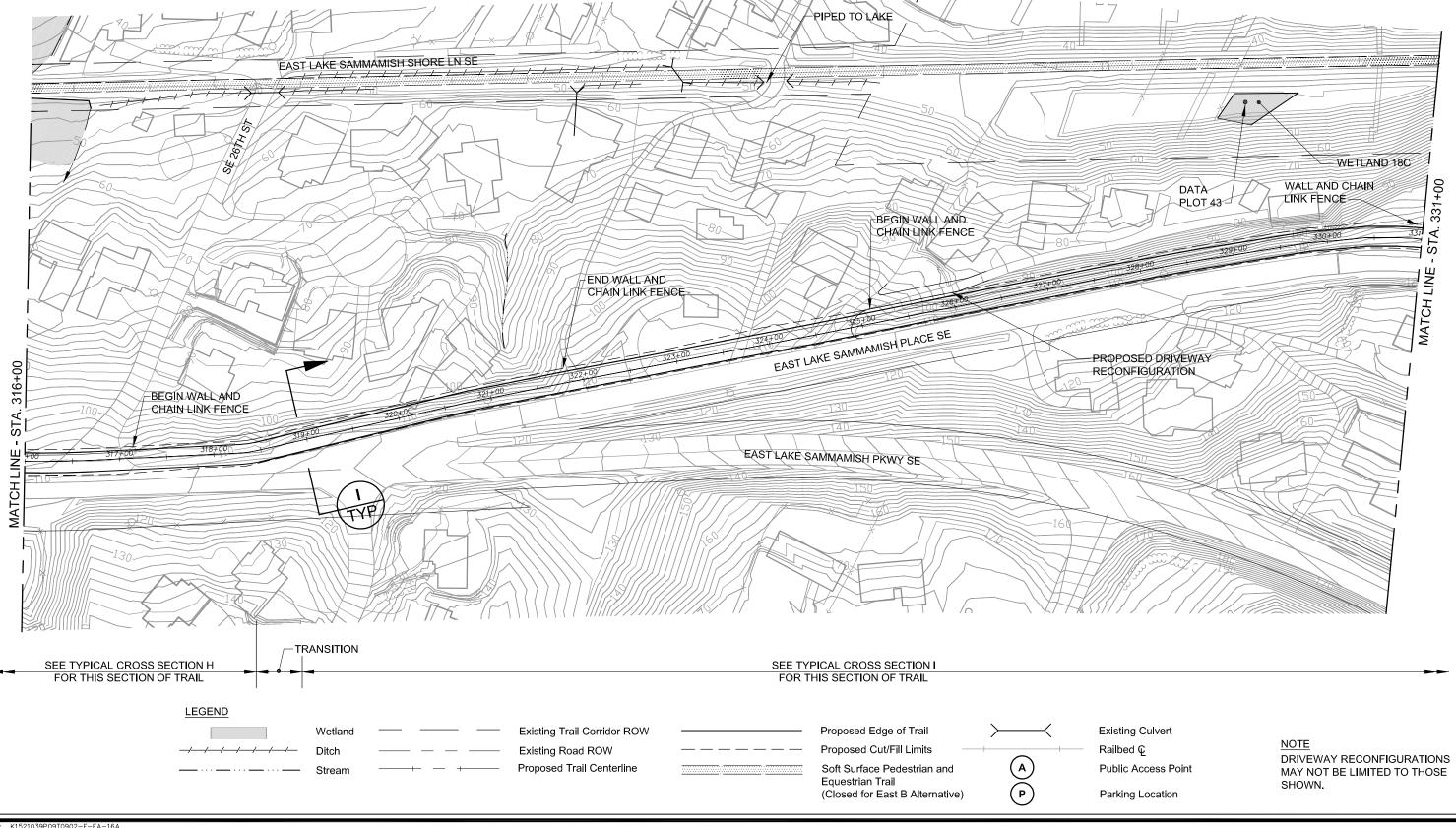


DATE: 09/11/06 4:05pm

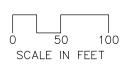


DRAFT Alignment DRAFT EIS October 2006

Figure 15A
East A Alternative
East Lake Sammamish Trail Master Plan



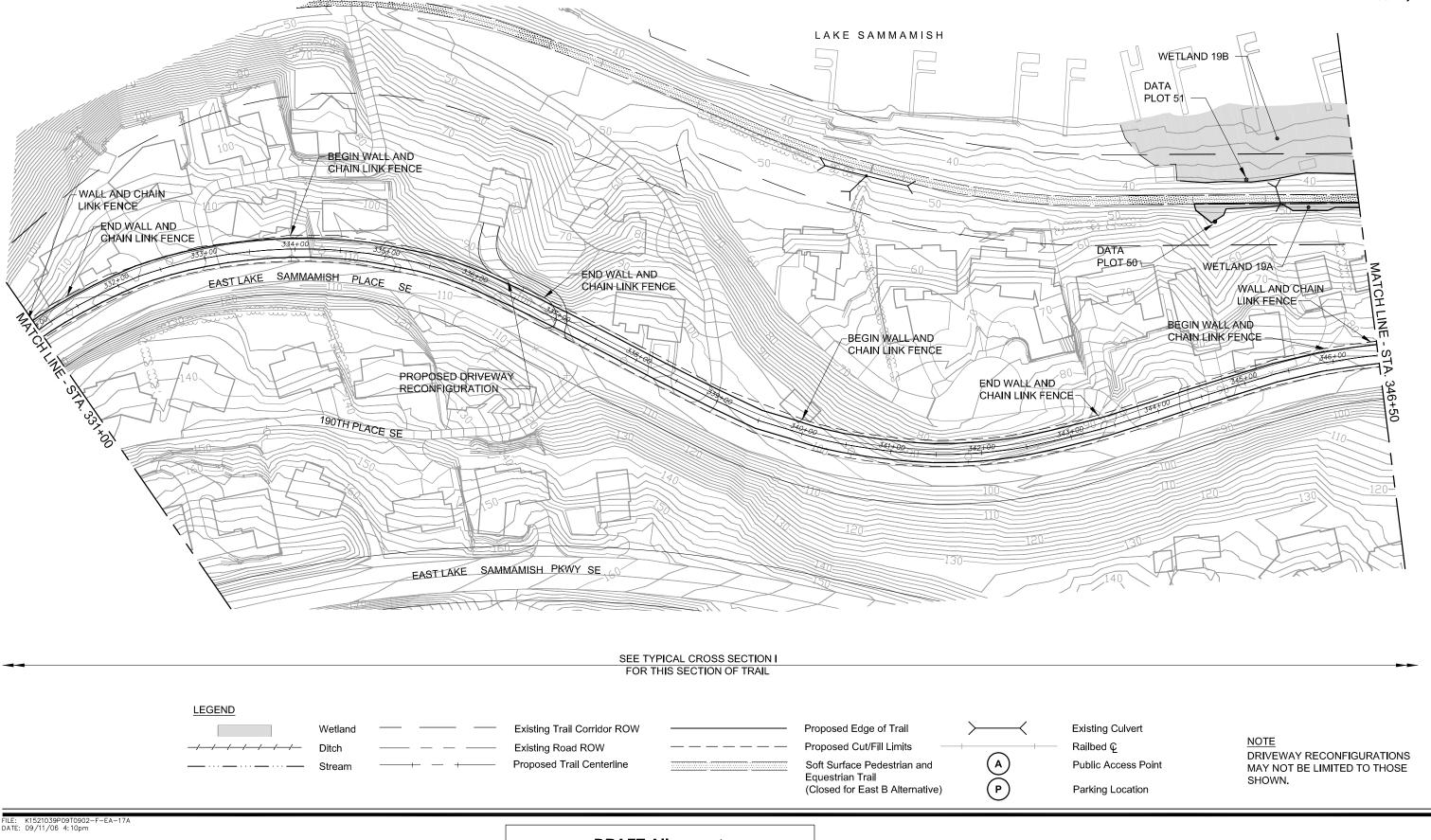
FILE: K1521039P09T0902-F-EA-16 DATE: 09/11/06 4:09pm





DRAFT Alignment DRAFT EIS October 2006

Figure 16A
East A Alternative
East Lake Sammamish Trail Master Plan



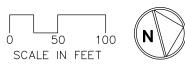
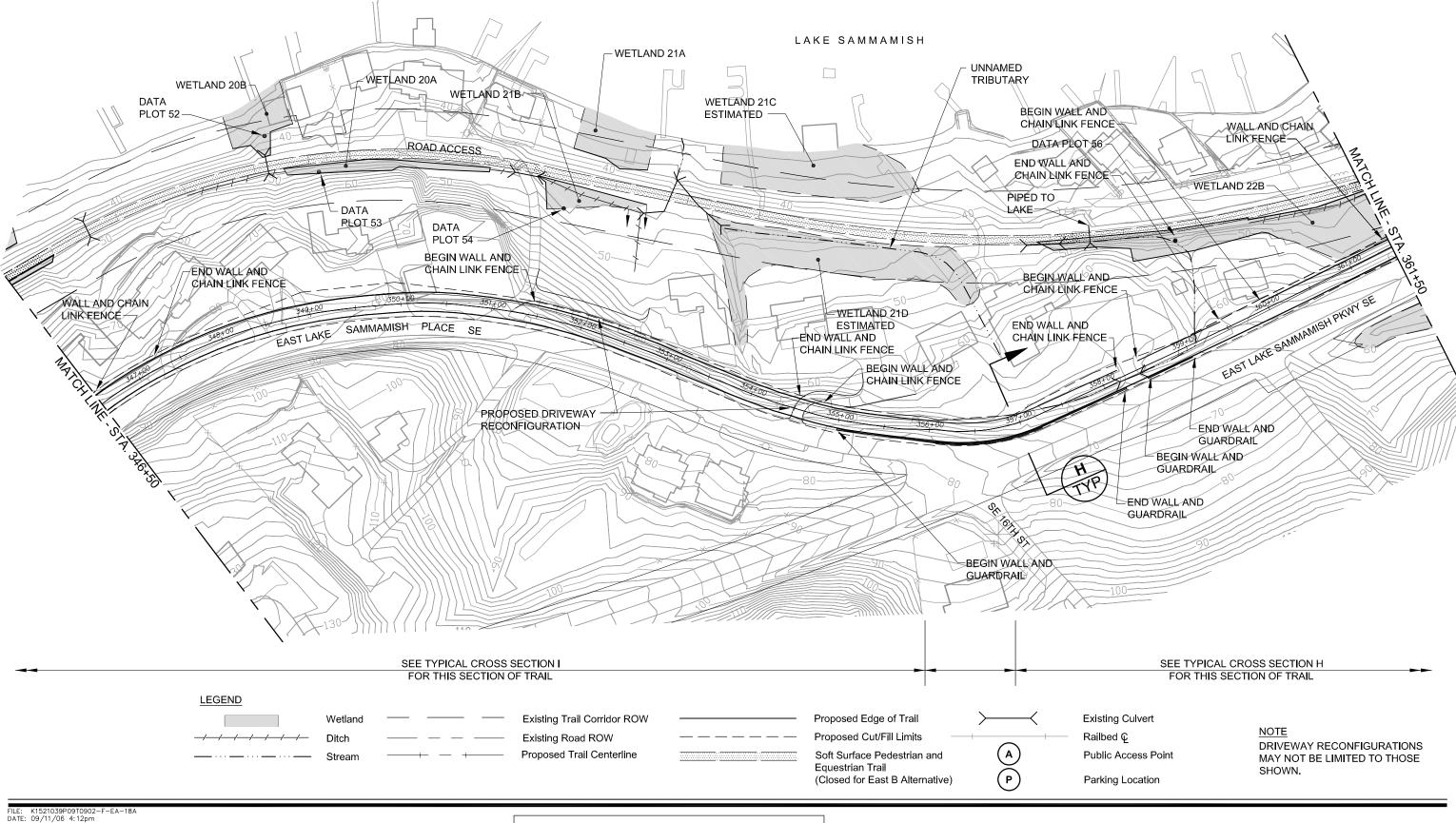


Figure 17A
East A Alternative
East Lake Sammamish Trail Master Plan



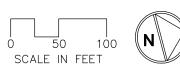
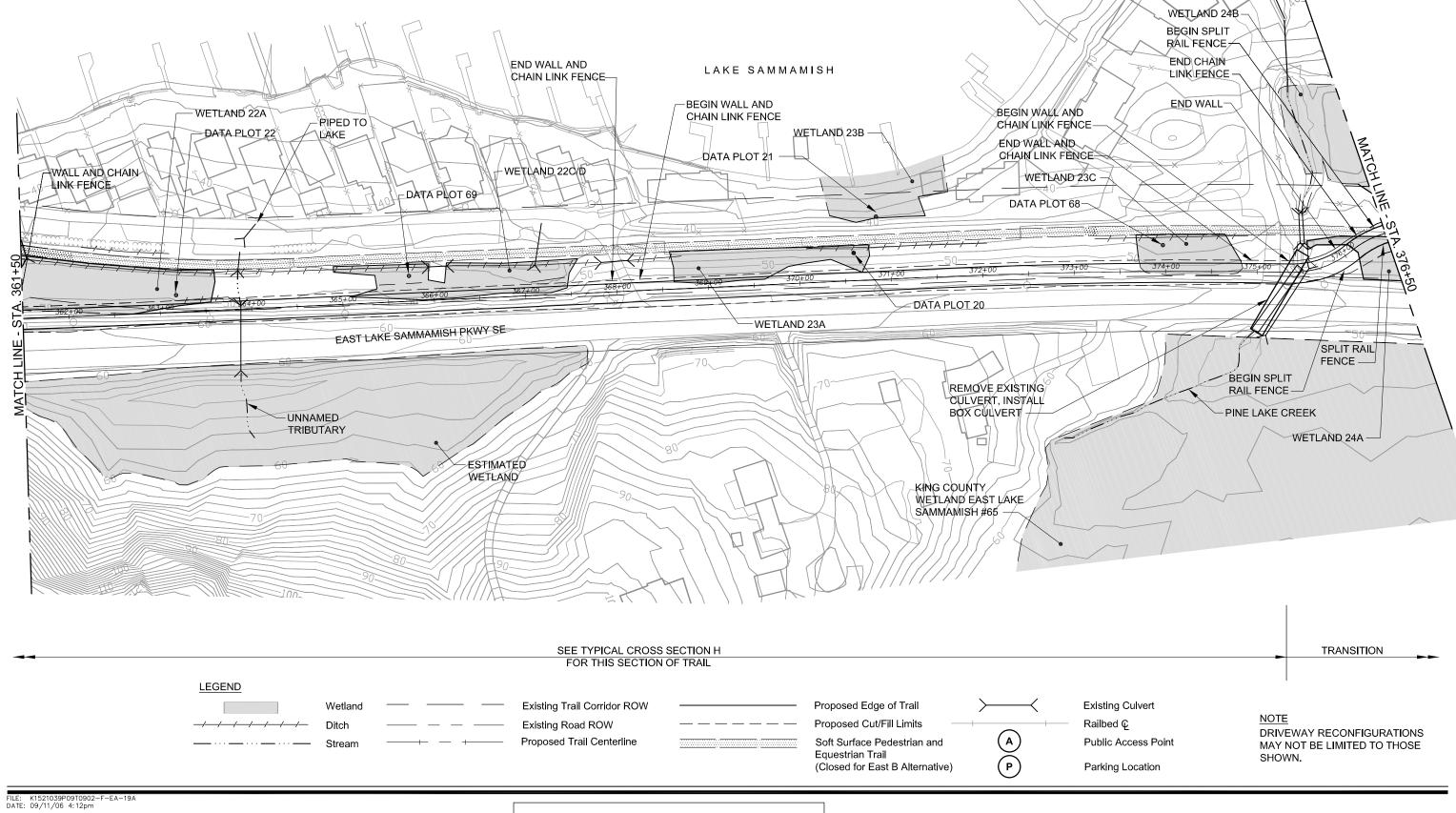


Figure 18A **East A Alternative** East Lake Sammamish Trail Master Plan



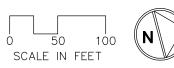
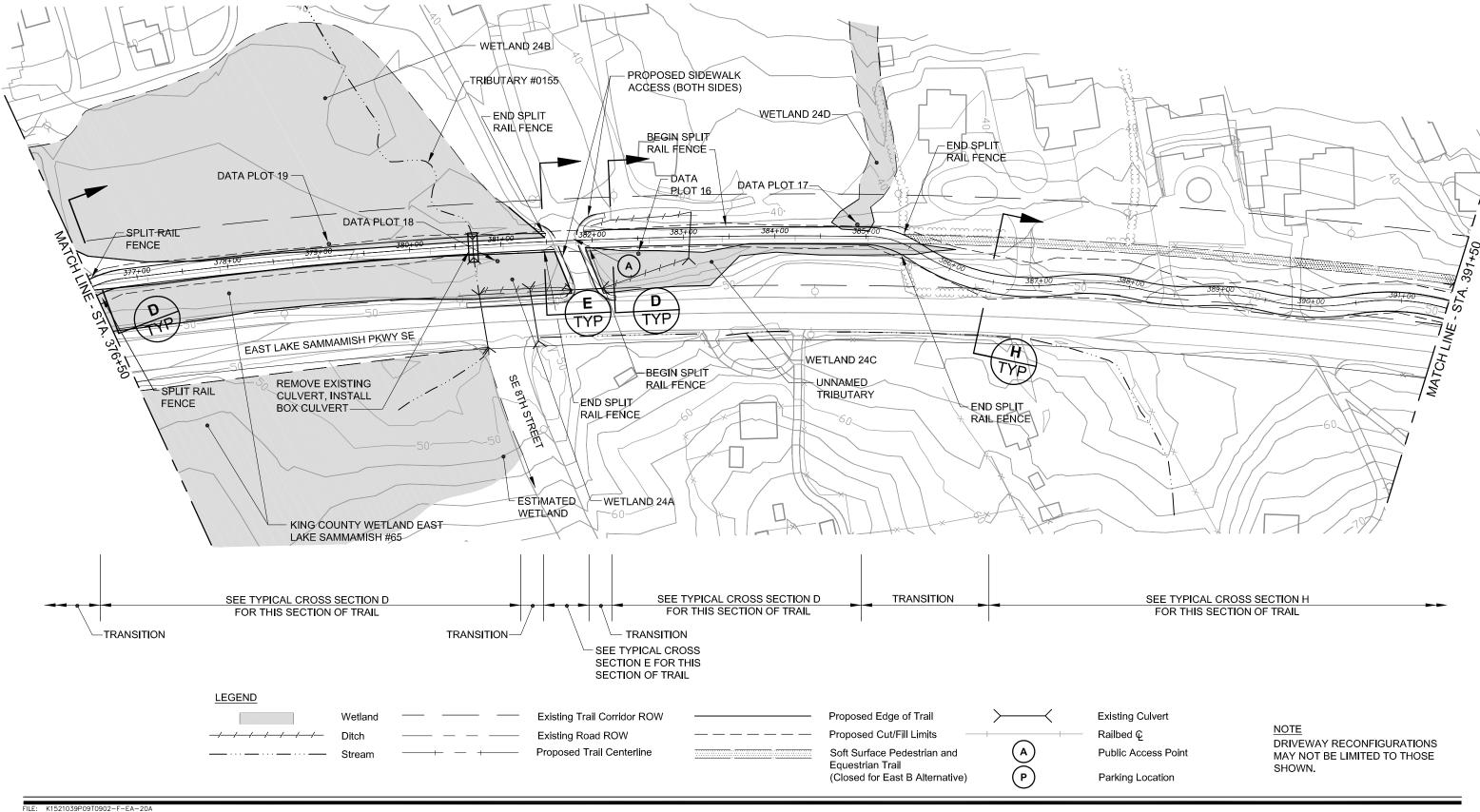
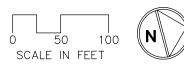


Figure 19A
East A Alternative
East Lake Sammamish Trail Master Plan

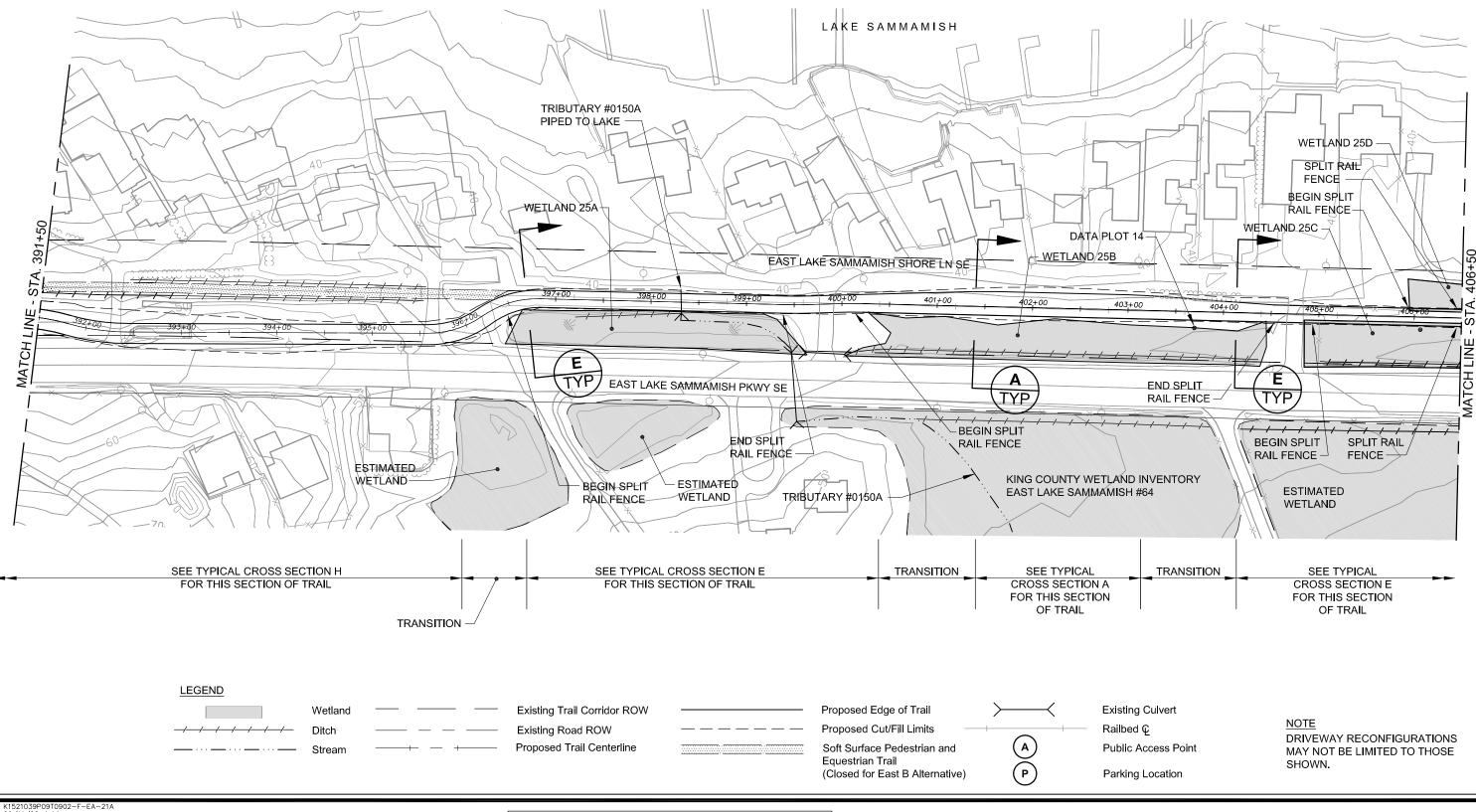


FILE: K1521039P09T0902-F-EA-20A DATE: 09/11/06 4:14pm



DRAFT Alignment DRAFT EIS October 2006

Figure 20A **East A Alternative** East Lake Sammamish Trail Master Plan



DATE: 09/11/06 4:14pm

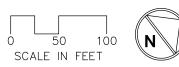
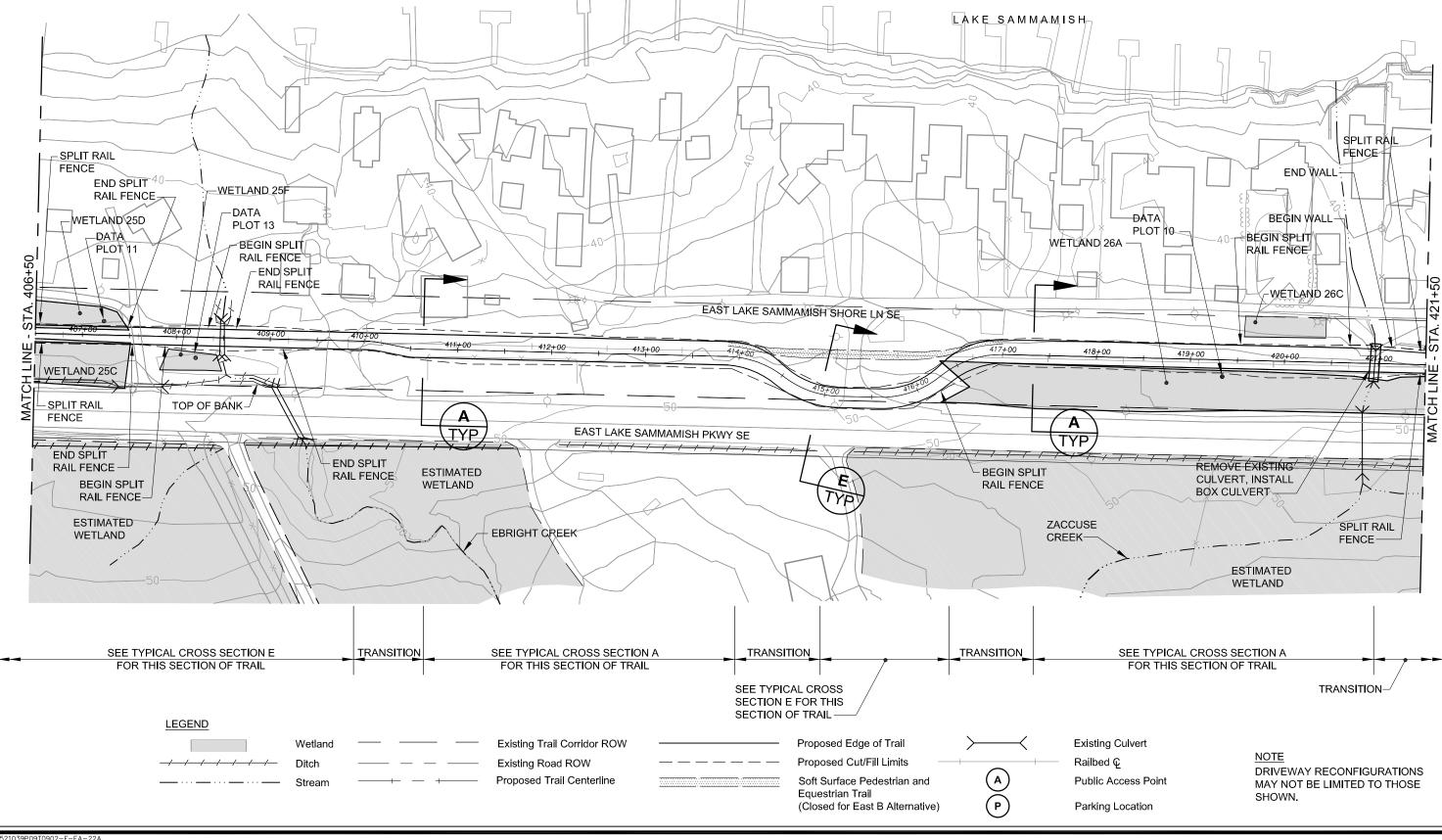
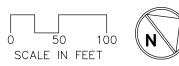


Figure 21A
East A Alternative
East Lake Sammamish Trail Master Plan

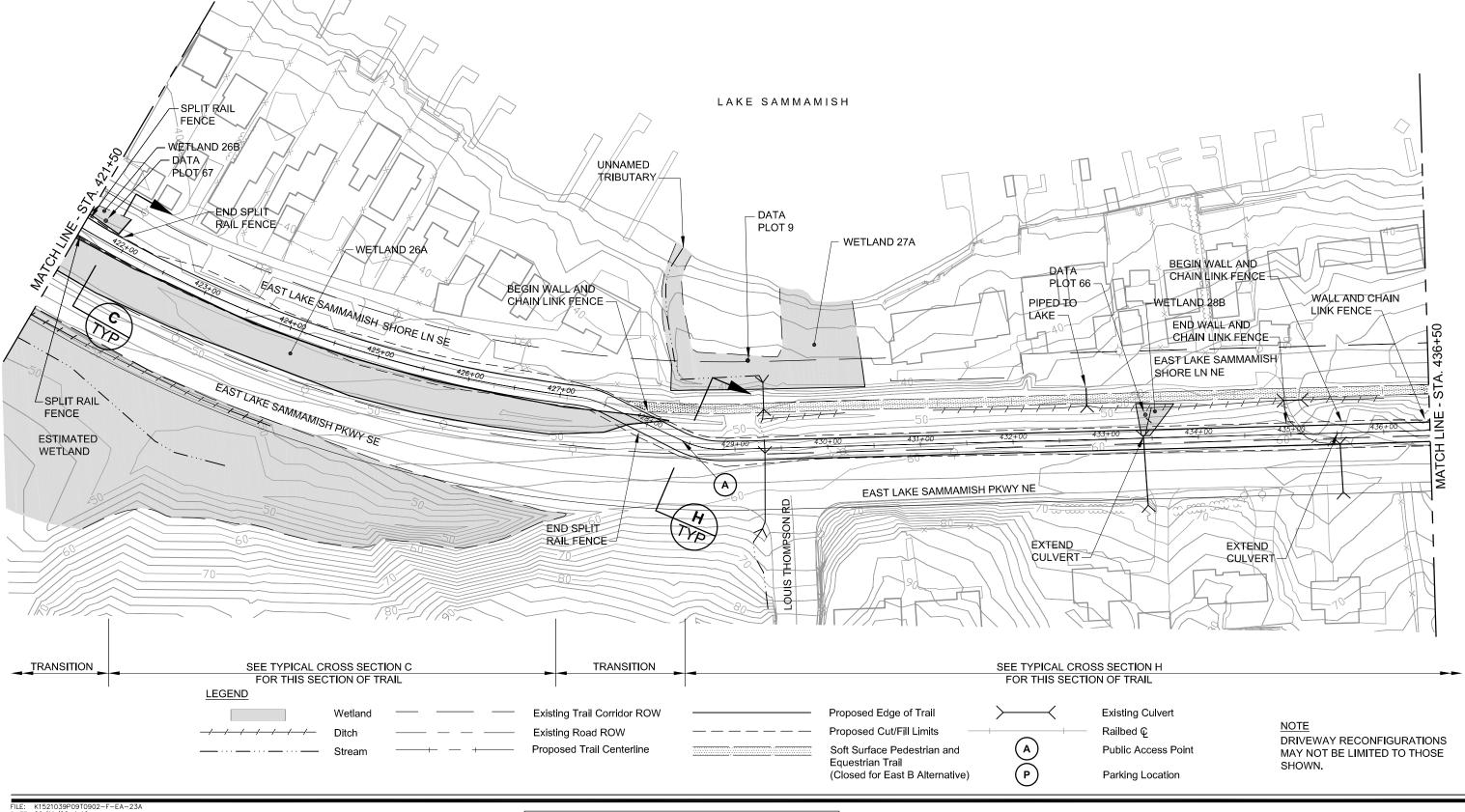


FILE: K1521039P09T0902-F-EA-22



DRAFT Alignment DRAFT EIS October 2006

Figure 22A
East A Alternative
East Lake Sammamish Trail Master Plan



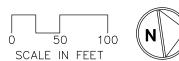
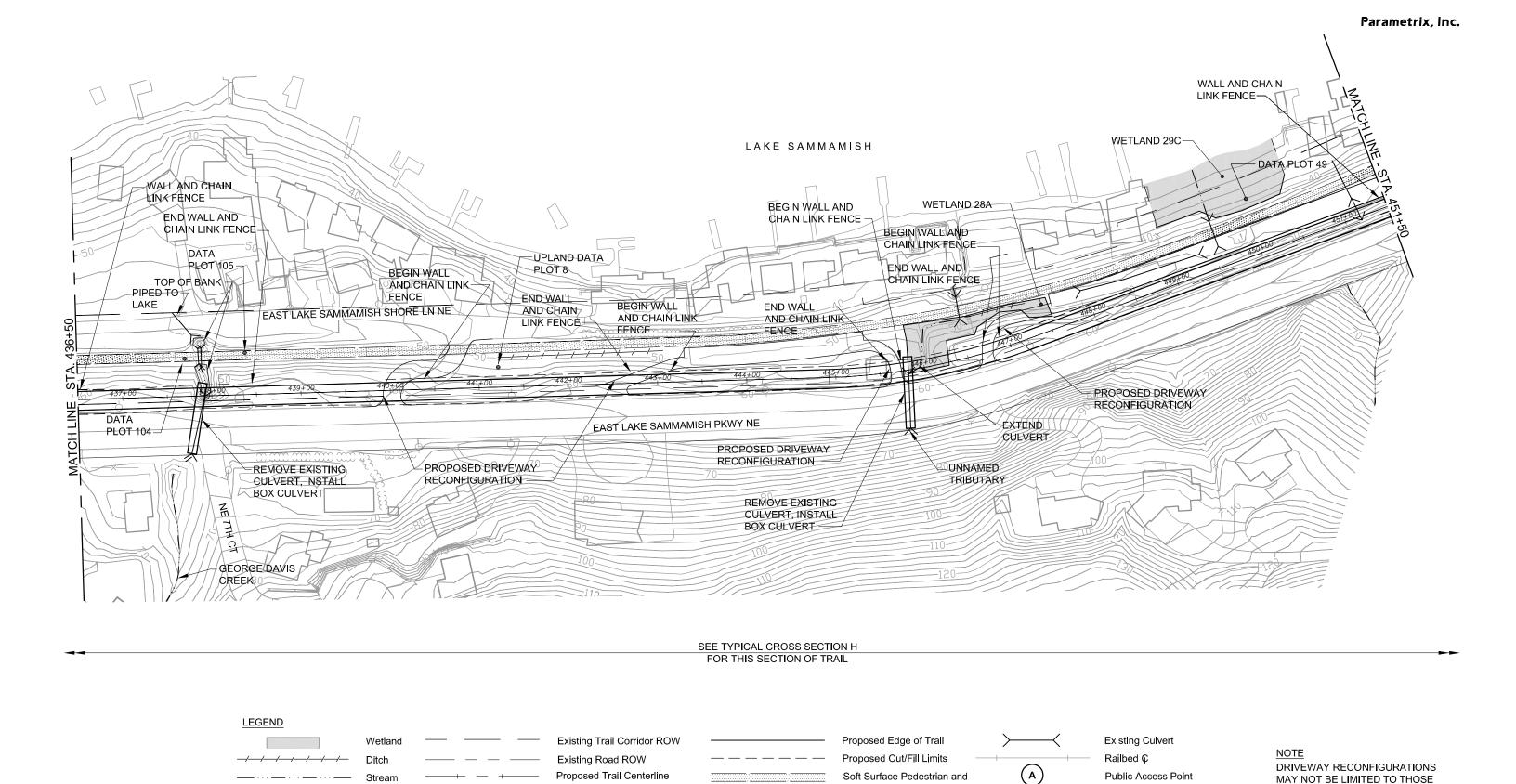
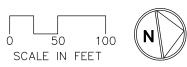


Figure 23A East A Alternative East Lake Sammamish Trail Master Plan



FILE: K1521039P09T0902-F-EA-24A DATE: 09/11/06 4:18pm



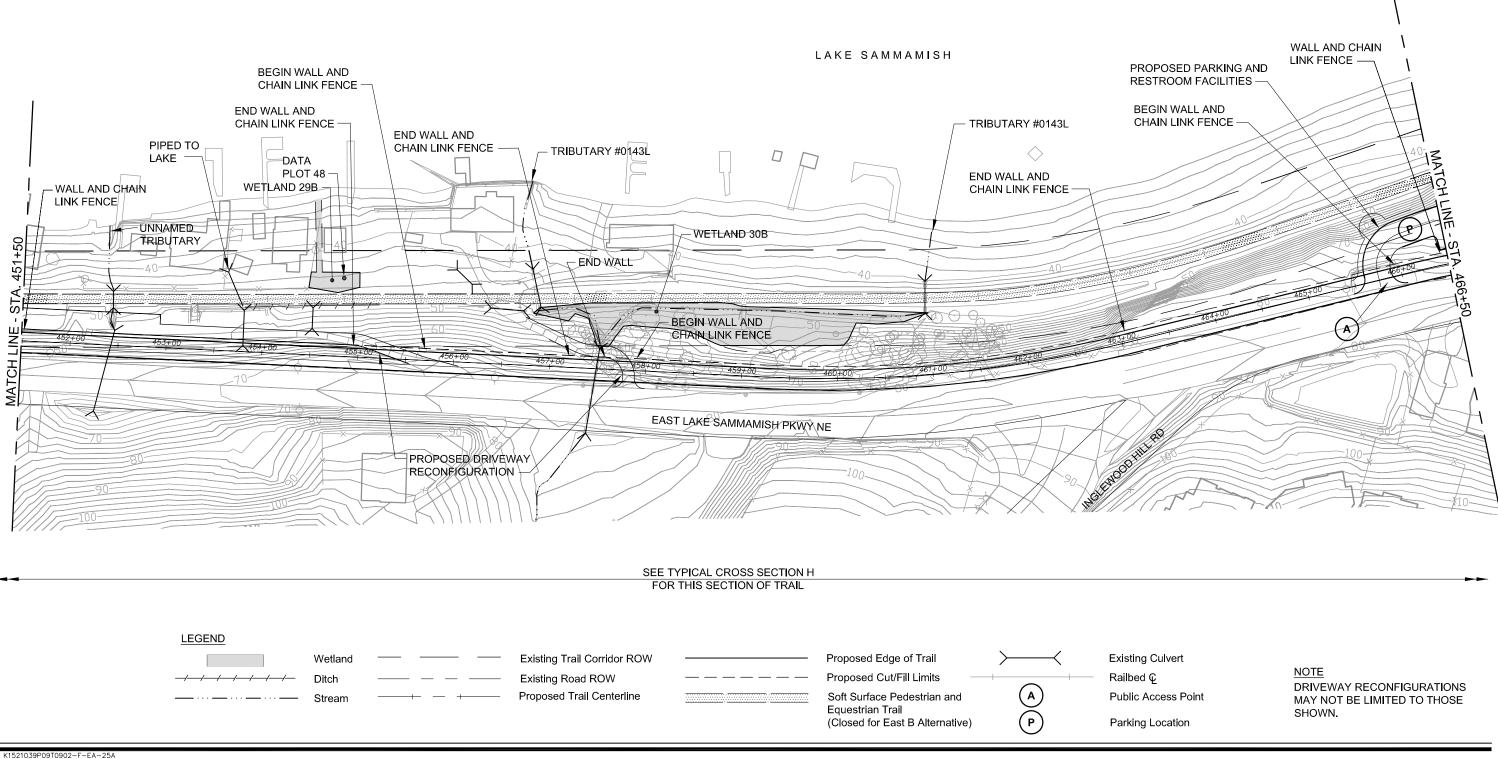
DRAFT Alignment DRAFT EIS October 2006 Equestrian Trail

(Closed for East B Alternative)

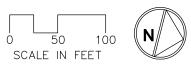
Figure 24A
East A Alternative
East Lake Sammamish Trail Master Plan

SHOWN.

Parking Location

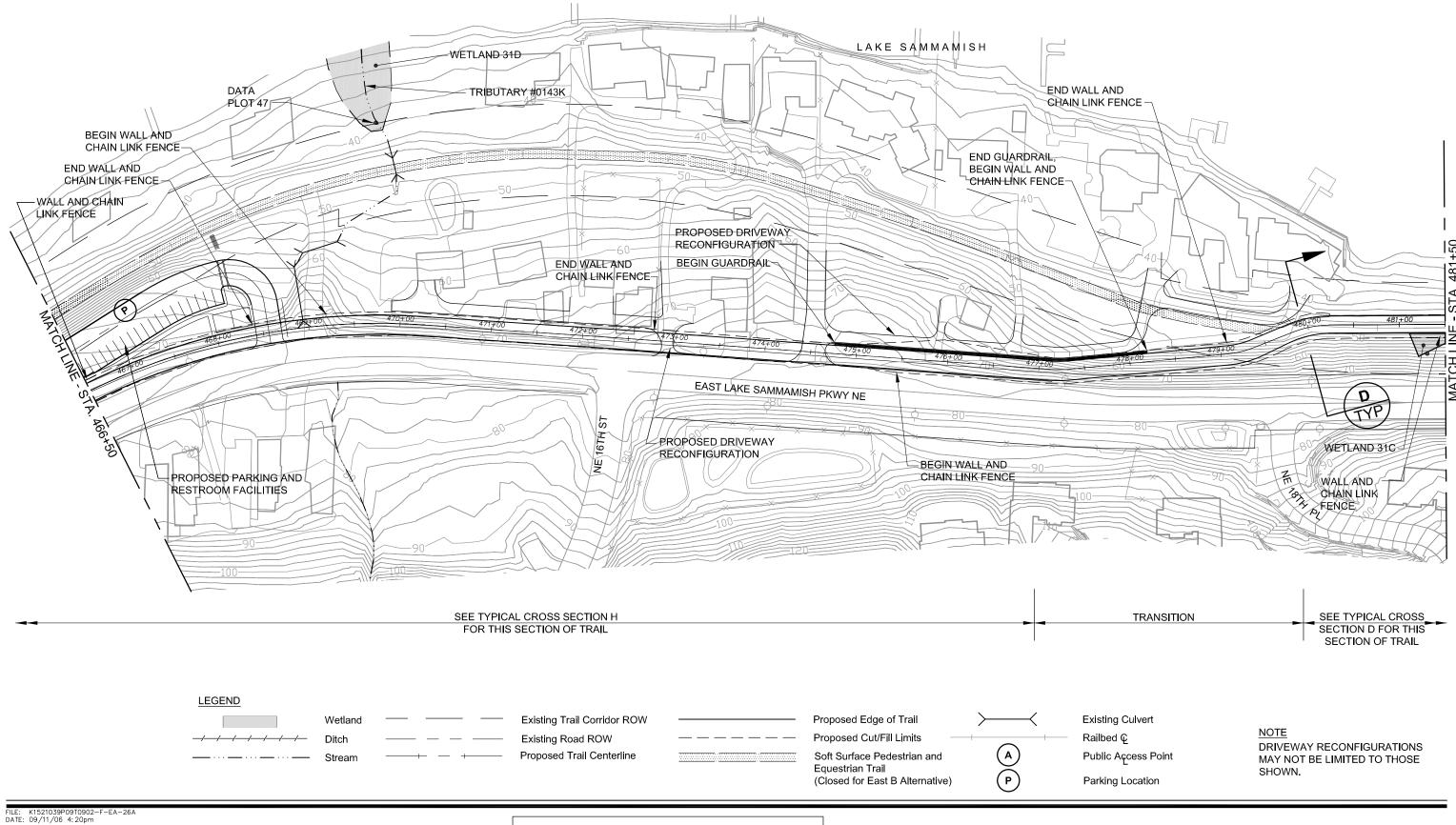


FILE: K1521039P09T0902-F-EA-25A DATE: 09/11/06 4:18pm



DRAFT Alignment DRAFT EIS October 2006

Figure 25A
East A Alternative
East Lake Sammamish Trail Master Plan



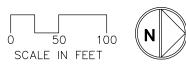
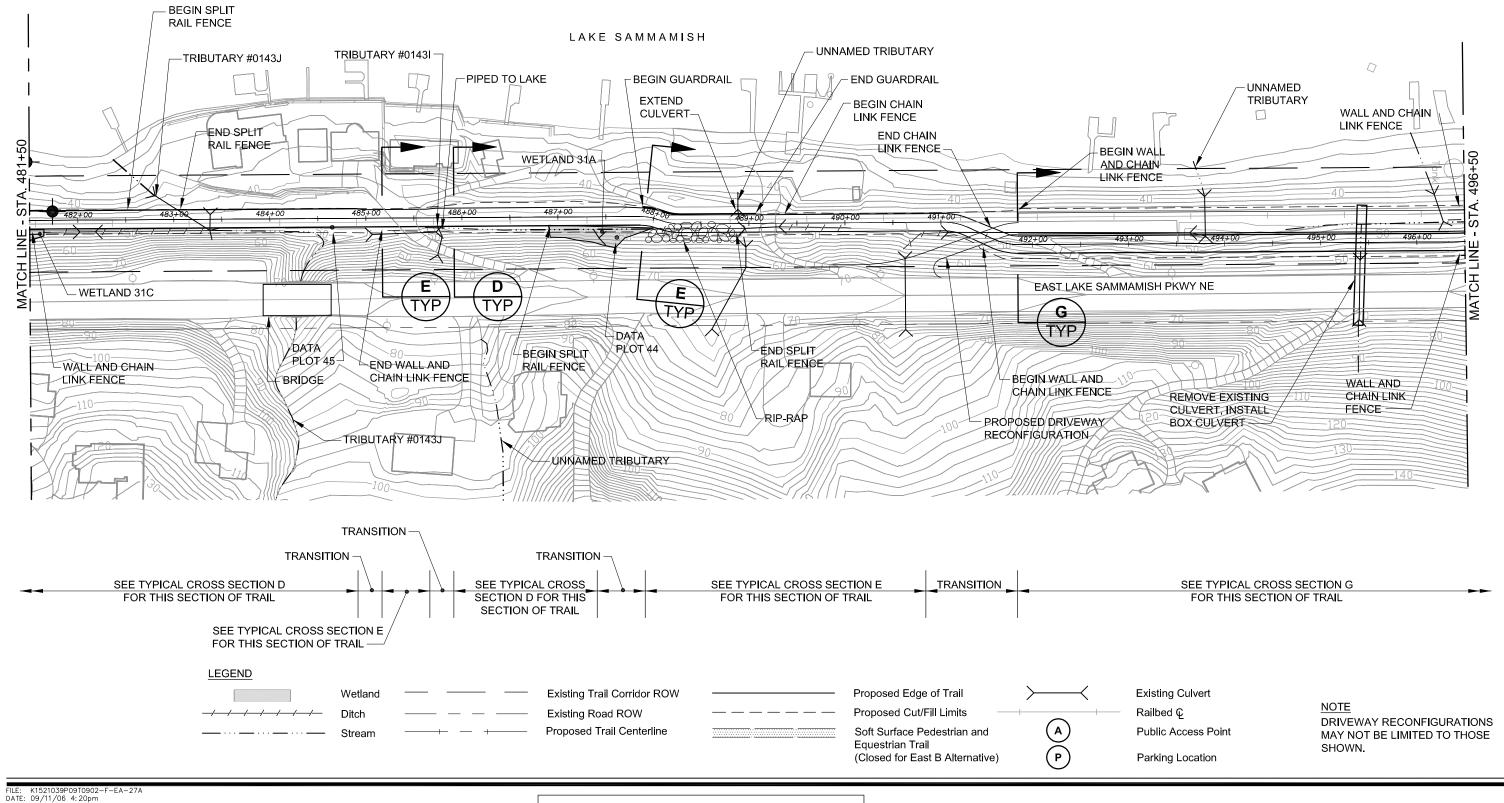
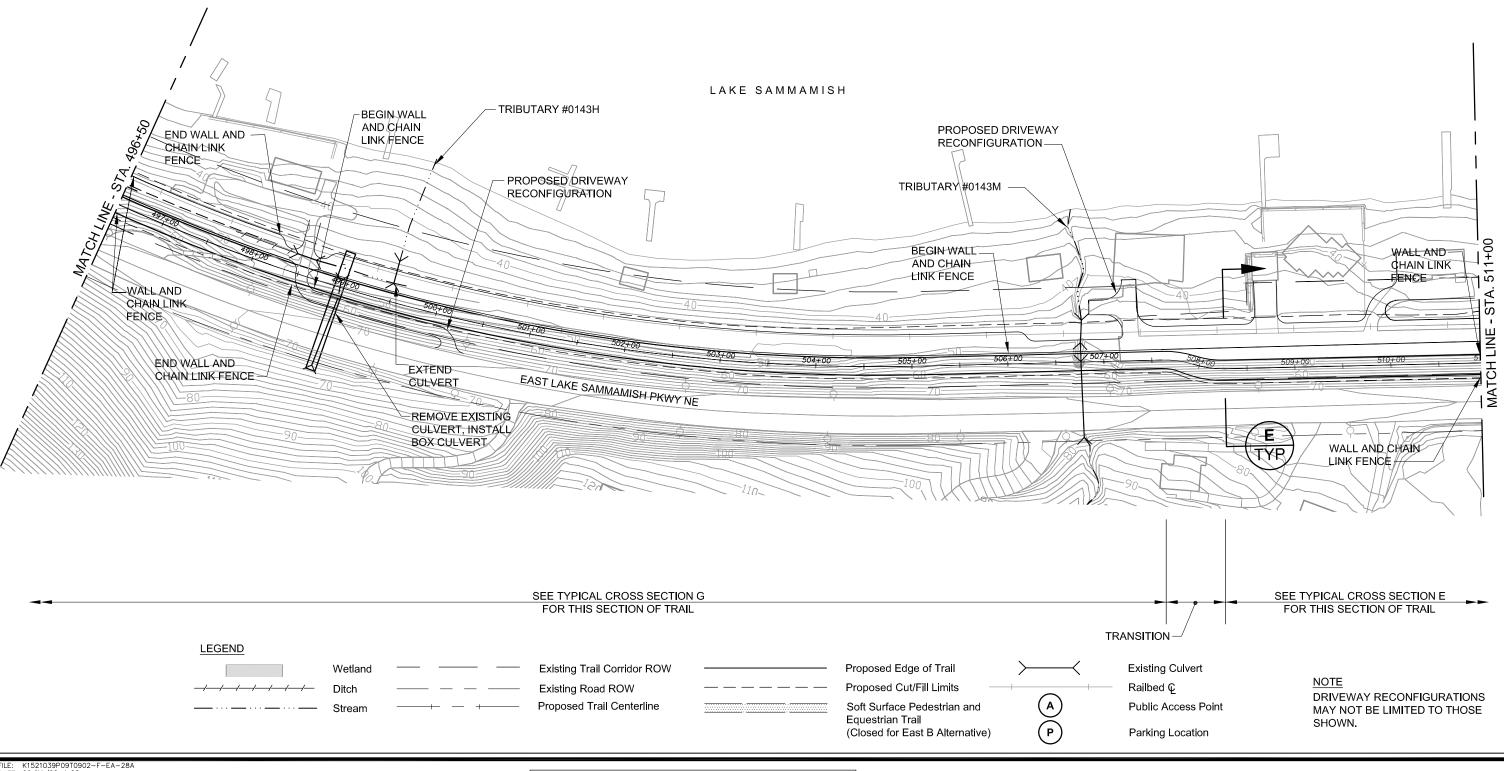


Figure 26A **East A Alternative** East Lake Sammamish Trail Master Plan

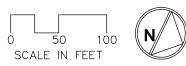


AIE: 09/11/06 4:20pm



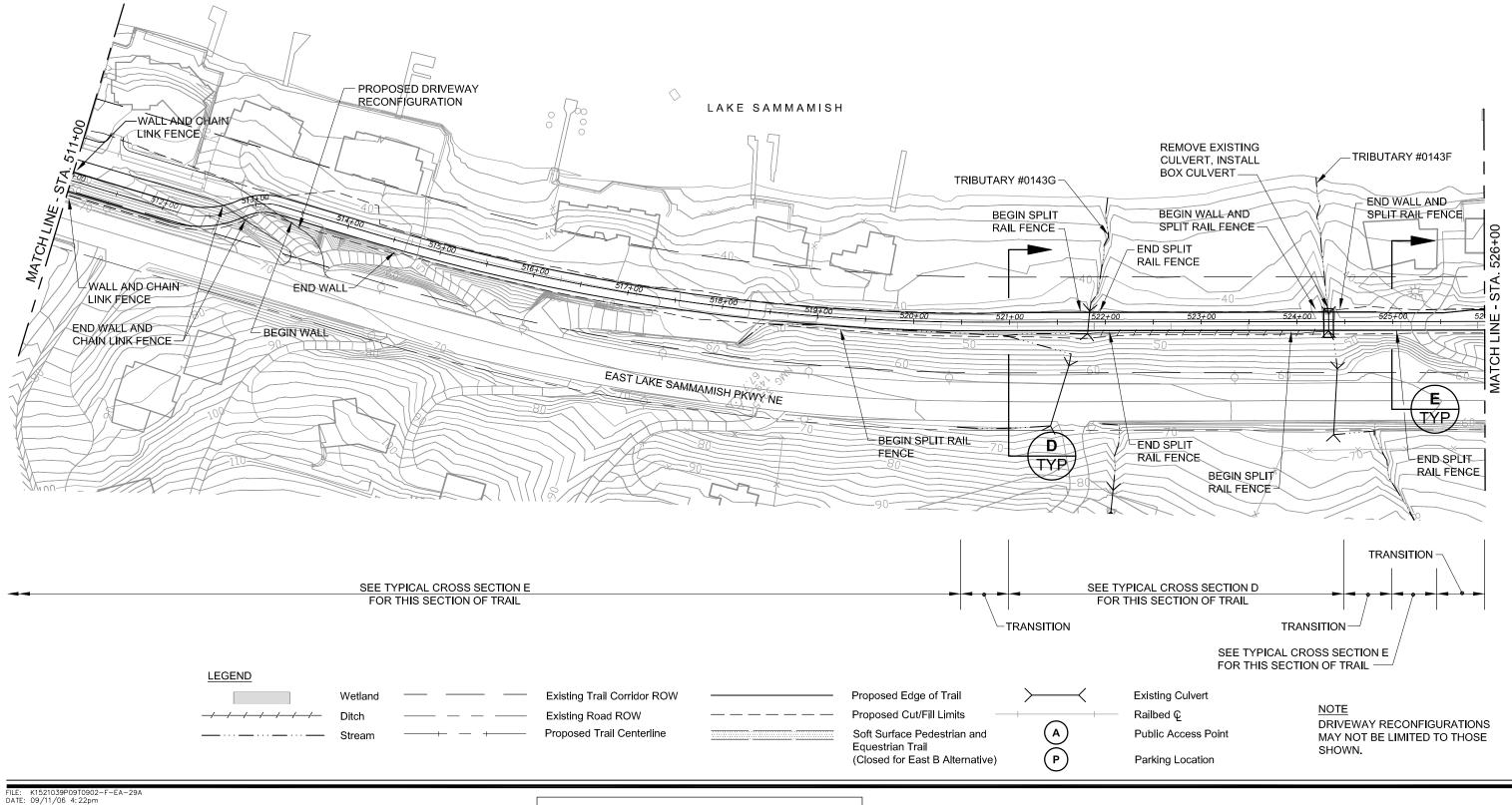


FILE: K1521039P09T0902-F-EA-28A DATE: 09/11/06 4:22pm



DRAFT Alignment DRAFT EIS October 2006

Figure 28A East A Alternative East Lake Sammamish Trail Master Plan

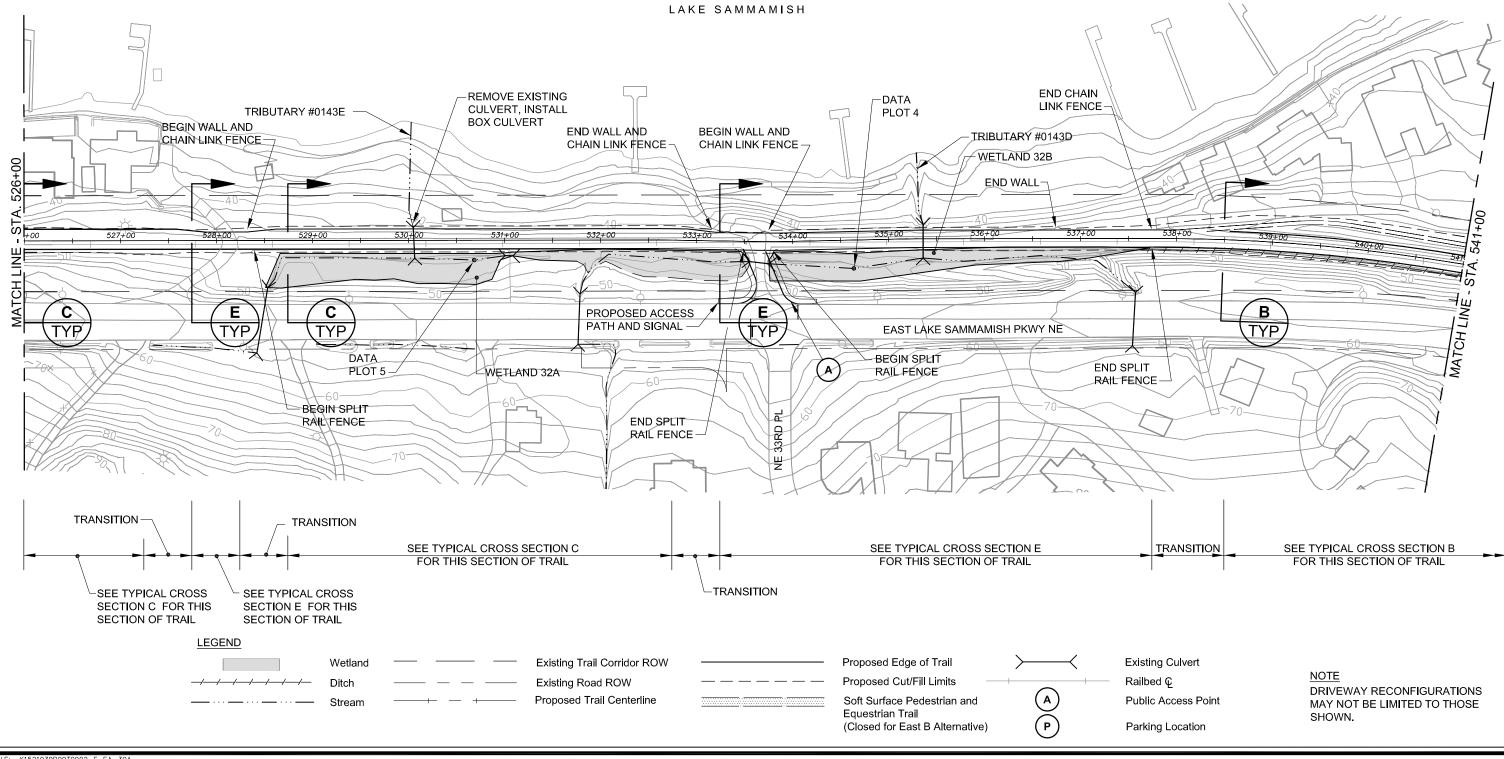


AIE: 09/11/06 4:22pm



DRAFT Alignment DRAFT EIS October 2006

Figure 29A
East A Alternative
East Lake Sammamish Trail Master Plan



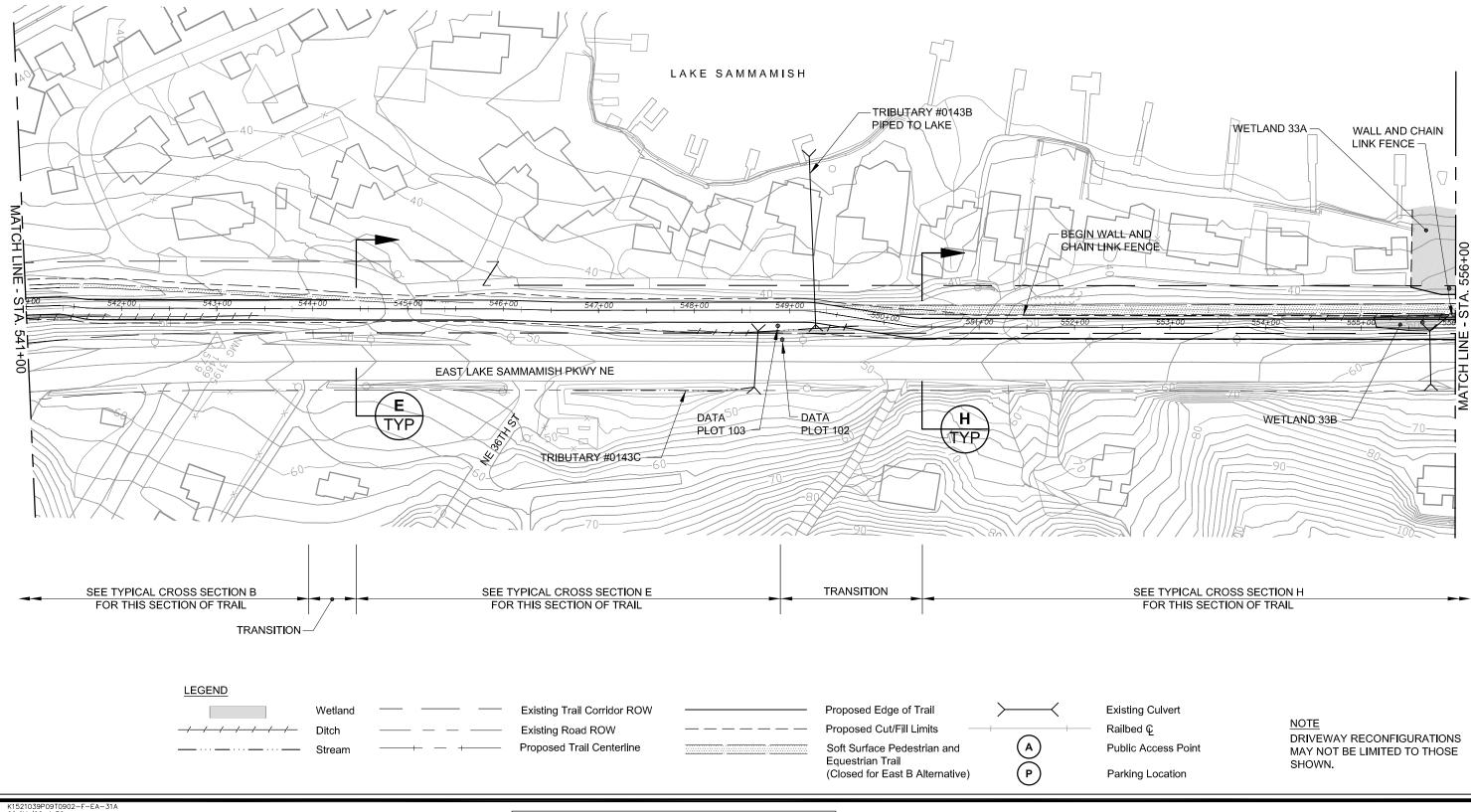
FILE: K1521039P09T0902-F-EA-30A DATE: 09/11/06 4:27pm

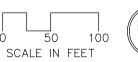




DRAFT Alignment DRAFT EIS October 2006

Figure 30A **East A Alternative** East Lake Sammamish Trail Master Plan



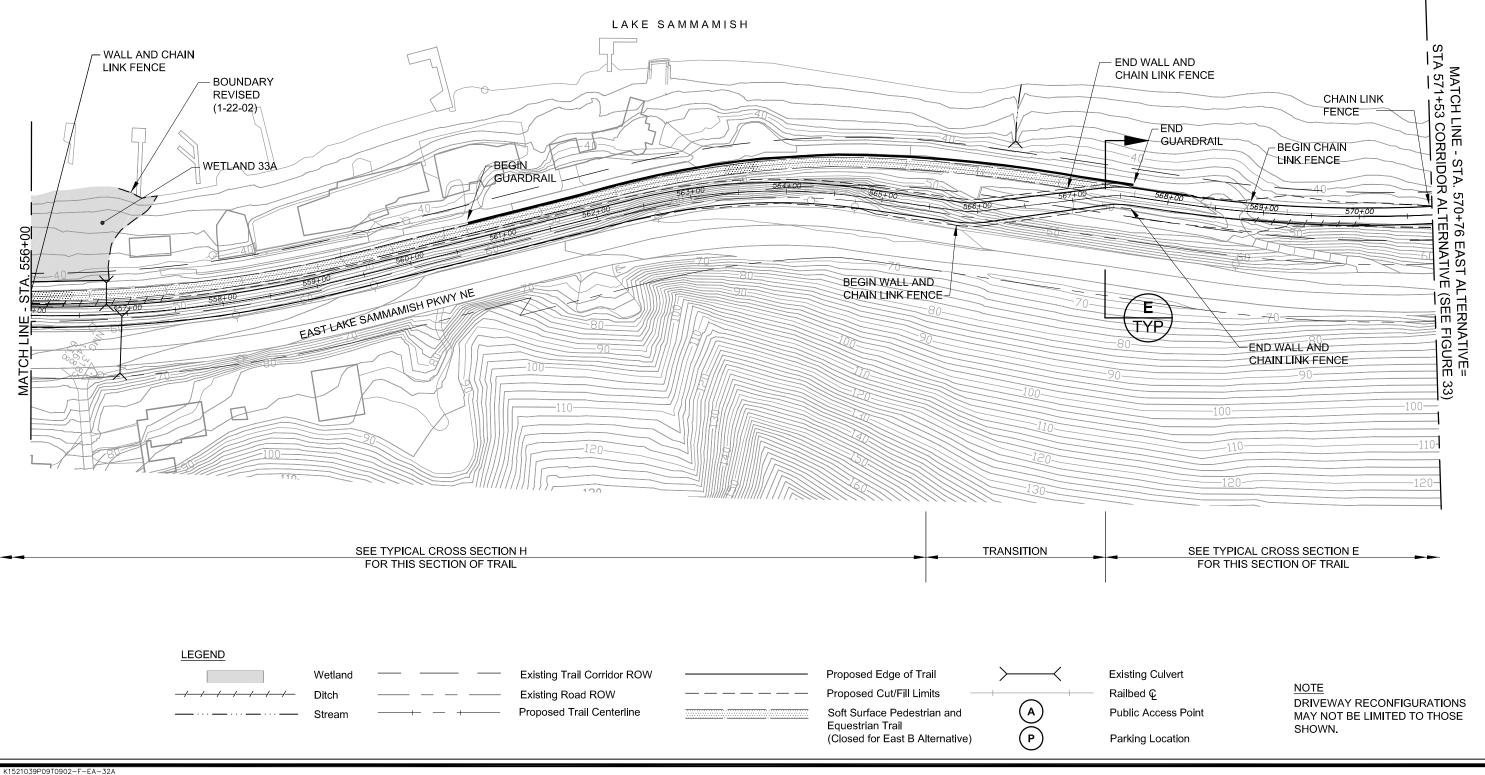




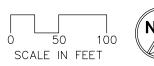
DRAFT Alignment DRAFT EIS October 2006

Figure 31A **East A Alternative** East Lake Sammamish Trail Master Plan

NOTE: NORTH OF APPROXIMATELY STATION 567, THE EAST ALTERNATIVE IS THE SAME AS THE CORRIDOR ALTERNATIVE.



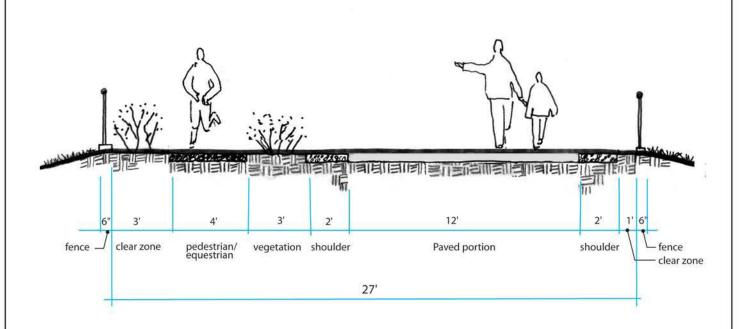
FILE: K1521039P09T0902-F-EA-32A DATE: 09/11/06 4:31pm



DRAFT Alignment DRAFT EIS October 2006

Figure 32A
East A Alternative
East Lake Sammamish Trail Master Plan

Typical Trail Cross-sections





LEGEND



EXISTING SOIL, BALLAST, OR FILL MATERIAL



PROPOSED GRAVEL



Notes

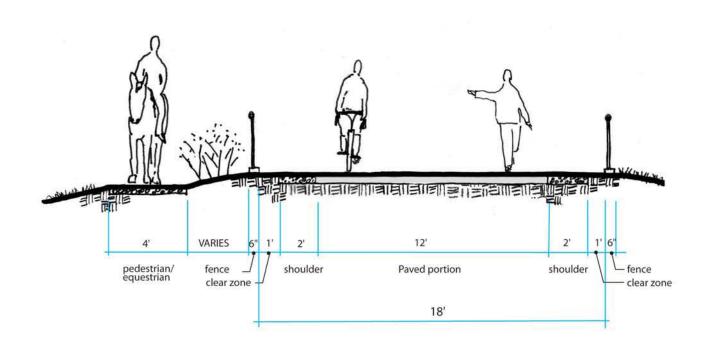
This section applies to the East Alternatives where they occur on the railbed.
Fences, guardrails and retaining walls are shown in all illustrations, however these will be installed where needed but not in all locations.



Capital Improvement Projects Facilities Management Division, DES FILE NAME: PMX P:\CLIENTS\1521 King Co
\2_New 554-1521-039 ELST
\Phase 10 Master Plan NEPA and SEPA\Crosssections
\Jul 04 Illustratives\EIS Typ Sec A-2-1.pdf



IDEAL TRAIL WIDTH, CROSS SECTION A EAST LAKE SAMMAMISH TRAIL MASTER PLAN KING COUNTY, WASHINGTON





LEGEND



EXISTING SOIL, BALLAST, OR FILL MATERIAL



PROPOSED GRAVEL

PAVEMENT

Notes

This section applies to the East Alternatives where they occur on the railbed. Fences, guardrails and retaining walls are

shown in all illustrations, however these will be installed where needed but not in all locations.

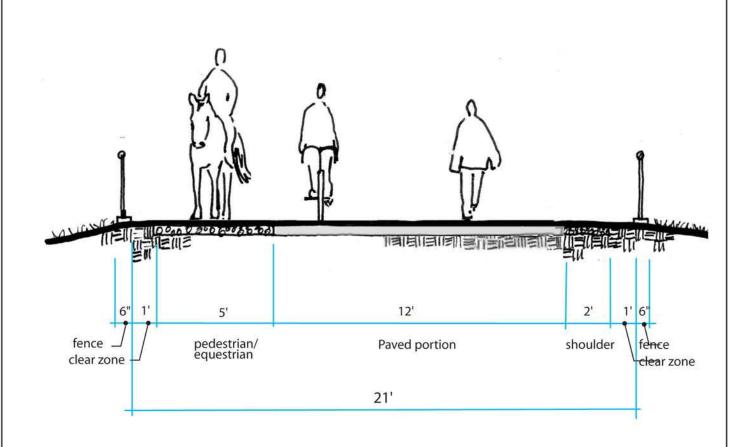


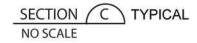
Capital Improvement Projects **Facilities Management** Division, DES

FILE NAME: PMX P:\CLIENTS\1521 King Co \2_New 554-1521-039 ELST \Phase 10 Master Plan NEPA and SEPA\Crosssections \Jul 04 Illustratives\EIS Typ Sec B - 2-2.pdf



VARIED WIDTH DUE TO TOPOGRAPHY, CROSS SECTION B EAST LAKE SAMMAMISH TRAIL MASTER PLAN KING COUNTY, WASHINGTON





LEGEND



EXISTING SOIL, BALLAST, OR FILL MATERIAL



PROPOSED GRAVEL

PAVEMENT

Notes

This section applies to the East Alternatives where they occur on the railbed.

Fences, guardrails and retaining walls are shown in all illustrations, however these will be installed where needed but not in all locations.

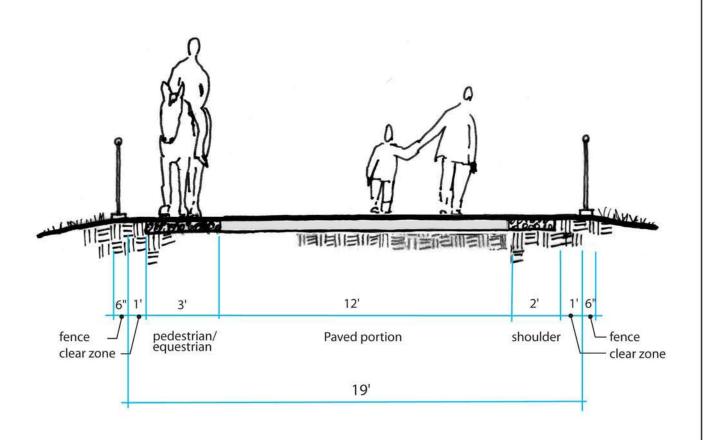


Capital Improvement Projects
Facilities Management
Division, DES

FILE NAME: PMX P:\CLIENTS\1521 King Co \2. New 554-1521-039 ELST \Phase 10 Master Plan NEPA and SEPA\Crosssections \Jul 04 Illustratives\EIS Typ Sec C - 2-3.pdf



NARROWED TRAIL WIDTH, CROSS SECTION C EAST LAKE SAMMAMISH TRAIL MASTER PLAN KING COUNTY, WASHINGTON





LEGEND



EXISTING SOIL, BALLAST, OR FILL MATERIAL



PROPOSED GRAVEL



PAVEMENT

Notes

This section applies to the East Alternatives where they occur on the railbed.

The safety concerns regarding equestrian use of a relatively narrow shoulder are considered in this EIS.

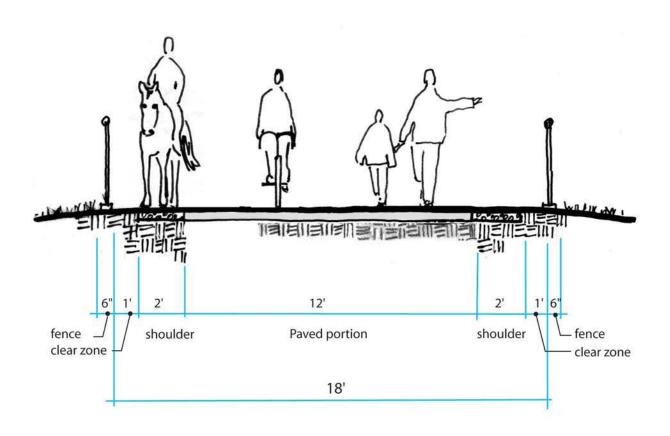
Fences, guardrails and retaining walls are shown in all illustrations, however these will be installed where needed but not in all locations.



Capital Improvement Projects Facilities Management Division, DES FILE NAME: PMX P:\CLIENTS\1521 King Co \2. New 554-1521-039 ELST \Phase 10 Master Plan NEPA and SEPA\Crosssections \Jul 04 Illustratives\EIS Typ Sec D - 2-4.pdf



NARROWED TRAIL WIDTH, CROSS SECTION D EAST LAKE SAMMAMISH TRAIL MASTER PLAN KING COUNTY, WASHINGTON





LEGEND



EXISTING SOIL, BALLAST, OR FILL MATERIAL



PROPOSED GRAVEL

PAVEMENT

Notes

This section applies to the East Alternatives where they occur on the railbed.
The safety concerns regarding equestrian use of a relatively narrow shoulder are considered in this EIS.

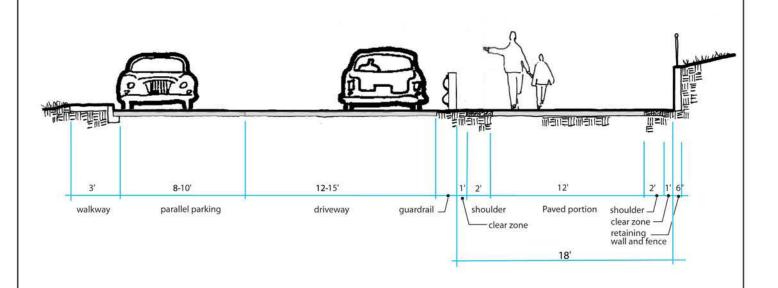
Fences, guardrails and retaining walls are shown in all illustrations, however these will be installed where needed but not in all locations.



Capital Improvement Projects Facilities Management Division, DES FILE NAME: PMX P:\CLIENTS\\1521 King Co \2_New 554-1521-039 ELST \Phase 10 Master Plan NEPA and SEPA\Crosssections \Jul 04 Illustratives\EIS Typ Sec E - 2-5.pdf



NARROWED TRAIL WIDTH, CROSS SECTION E EAST LAKE SAMMAMISH TRAIL MASTER PLAN KING COUNTY, WASHINGTON





LEGEND



EXISTING SOIL, BALLAST, OR FILL MATERIAL



PROPOSED GRAVEL



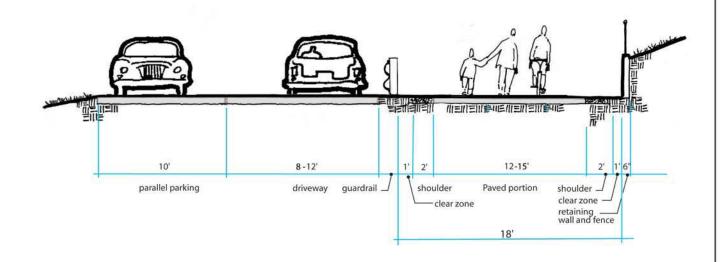
Fences, guardrails and retaining walls are shown in all illustrations, however these will be installed where needed but not in all locations.



Capital Improvement Projects Facilities Management Division, DES FILE NAME: PMX P:\CLIENTS\1521 King Co \2_New 554-1521-039 ELST \Phase 10 Master Plan NEPA and SEPA\Crosssections \Jul 04 Illustratives\EIS Typ Sec F-2-6.pdf



ADJACENT PARKING, CROSS SECTION F EAST LAKE SAMMAMISH TRAIL MASTER PLAN KING COUNTY, WASHINGTON





LEGEND



EXISTING SOIL, BALLAST, OR FILL MATERIAL



PROPOSED GRAVEL



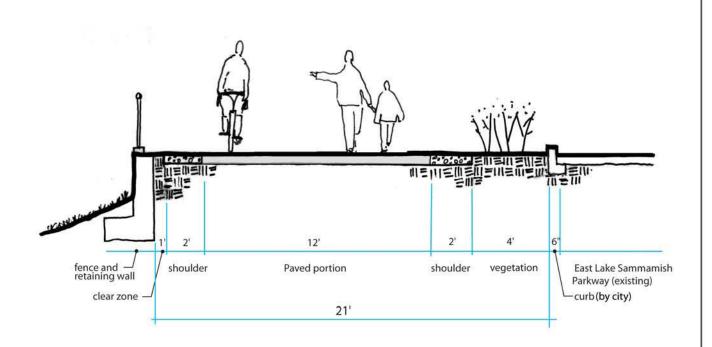
Fences, guardrails and retaining walls are shown in all illustrations, however these will be installed where needed but not in all locations.



Capital Improvement Projects Facilities Management Division, DES FILE NAME: PMX P:\CLIENTS\1521 King Co
\(\rm \)\ New 554-1521-039 ELST
\\rm \)\ Phase 10 Master Plan NEPA and SEPA\\\rm \)\ Crosssections
\\\\Jul 04 Illustratives\\\EIS Typ Sec A-2-1.pdf



ADJACENT PARKING, CROSS SECTION G EAST LAKE SAMMAMISH TRAIL MASTER PLAN KING COUNTY, WASHINGTON





East Alternative

LEGEND



EXISTING SOIL, BALLAST, OR FILL MATERIAL



PROPOSED GRAVEL



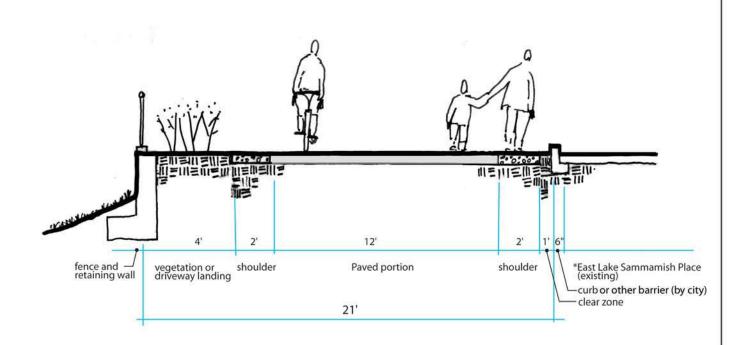
Fences, guardrails and retaining walls are shown in all illustrations, however these will be installed where needed but not in all locations.



Capital Improvement Projects Facilities Management Division, DES FILE NAME: PMX P:\CLIENTS\1521 King Co \2_New 554-1521-039 ELST \Phase 10 Master Plan NEPA and SEPA\Crosssections \Jul 04 Illustratives\EIS Typ Sec H - 2-8.pdf



ADJACENT TO PARKWAY, CROSS SECTION H
EAST LAKE SAMMAMISH TRAIL MASTER PLAN
KING COUNTY, WASHINGTON





East Alternative

*Future road improvements by the City of Sammamish would incorporate some type of buffer or barrier between the trail and roadway.

LEGEND



EXISTING SOIL, BALLAST, OR FILL MATERIAL



PROPOSED GRAVEL



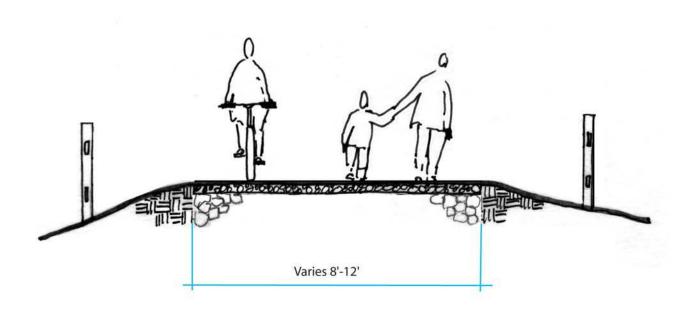
Fences, guardrails and retaining walls are shown in all illustrations, however these will be installed where needed but not in all locations.

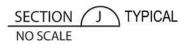


Capital Improvement Projects Facilities Management Division, DES FILE NAME: PMX P:\CLIENTS\1521 King Co \2. New 554-1521-039 ELST \Phase 10 Master Plan NEPA and SEPA\Crosssections \Jul 04 Illustratives\EIS Typ Sec I - 2-9.pdf



ADJACENT TO THE PLACE, CROSS SECTION I EAST LAKE SAMMAMISH TRAIL MASTER PLAN KING COUNTY, WASHINGTON





Interim Use Trail

LEGEND



EXISTING RAILROAD BALLAST

PROPOSED GRAVEL



EXISTING SOIL OR FILL MATERIAL

PAVEMENT

Fences, guardrails and retaining walls are shown in all illustrations, however these will be installed where needed but not in all locations.



King County
Capital Improvement Projects
Facilities Management
Division, DES

FILE NAME: PMX P:\CLIENTS\1521 King Co
\2_New 554-1521-039 ELST
\Phase 10 Master Plan NEPA and SEPA\Crosssections
\Jul 04 Illustratives\EIS Typ Sec J - 2-10.pdf



INTERIM USE TRAIL, CROSS SECTION J
EAST LAKE SAMMAMISH TRAIL MASTER PLAN
KING COUNTY, WASHINGTON